


ENVIRONMENTAL RESOURCE INVENTORY





SALEM COUNTY, NEW JERSEY







prepared by:



Delaware Valley Regional Planning Commission

with:

The Environmental Commission of **Mannington Township**





ENVIRONMENTAL RESOURCE INVENTORY





SALEM COUNTY, NEW JERSEY







prepared by:



Delaware Valley Regional Planning Commission

The Environmental Commission of **Mannington Township**



Created in 1965, the Delaware Valley Regional Planning Commission (DVRPC) is an interstate, intercounty, and intercity agency that provides continuing, comprehensive, and coordinated planning to shape a vision for the future growth of the Delaware Valley region. The region includes Bucks, Chester, Delaware, and Montgomery counties, as well as the City of Philadelphia in Pennsylvania; and Burlington, Camden, Gloucester, and Mercer counties in New Jersey. DVRPC provides technical assistance and services; conducts high priority studies that respond to the requests and demands of member state and local governments; fosters cooperation among various constituents to forge a consensus on diverse regional issues; determines and meets the needs of the private sector; and practices public outreach efforts to promote two-way communication and public awareness of regional issues and the Commission.



The DVRPC logo is adapted from the official seal of the Commission and is designed as a stylized image of the Delaware Valley. The outer ring symbolizes the region as a whole while the diagonal bar signifies the Delaware River flowing through it. The two adjoining crescents represent the Commonwealth of Pennsylvania and the State of New Jersey. The logo combines these elements to depict the areas served by DVRPC.

DVRPC is funded by a variety of funding sources including federal grants from the U.S. Department of Transportation's Federal Highway Administration (FHWA) and Federal Transit Administration (FTA) The Pennsylvania and New Jersey departments of transportation, as well as by DVRPC's state and local member governments. The authors, however, are solely responsible for this report's findings and conclusions, which may not represent the official views of policies of the funding agencies.

DVRPC fully complies with Title VI of the Civil Rights Act of 1964 and related statutes and regulations in all programs and activities. DVRPC's website may be translated into Spanish, Russian, and Traditional Chinese online by visiting www.dvrpc.org. Publications and other public documents can be made available in alternative languages or formats, if requested. For more information, please call (215) 238-2871.

This report was funded by the Association of New Jersey Environmental Commissions (ANJEC) Smart Growth Assistance Grant Program, funded by the Geraldine R. Dodge Foundation, and by the Township of Mannington. The authors are solely responsible for the report's findings and conclusions, which may not represent the official views or policies of the non-township funding agency.

Cover Photos: Waldac Farm by Ted Krohn; Combine with Cornhead Reel by Nicholas Culver; Heron by Nathaniel Culver; Mannington Marsh by S. McCarthy

TABLE OF CONTENTS

Pc	age
ACKNOWLEDGEMENTS	V
INTRODUCTION	1
BRIEF HISTORY	3
MANNINGTON TOWNSHIP: LOCATION, SIZE, & LAND USE	5
NATURAL RESOURCES	
PHYSIOGRAPHY TOPOGRAPHY AND SURFACE LANDSCAPES	
SOILS	
Soil Quality Classification	
Hydric Soils	
Soil Series.	
CLIMATE	
Precipitation and Storm Events	24
Growing Seasons	25
SURFACE WATER RESOURCES	
Watersheds	
Streams	
Lakes and Ponds	
Wetlands	
Agricultural Wetlands	
Vernal Pools	
Floodplains	
Tidelands	
Causes of Water Quality Impairments	
GROUNDWATER	
Aquifers	
Groundwater Recharge	
Water Supply Wells	
BIOLOGICAL RESOURCES	
NATURAL VEGETATION	
Wetlands	
Upland Forests	
Grasslands and Agricultural Lands	
Landscape Project Data on Wetland Habitat	
Landscape Project Data on Upland Forest Habitat	
Landscape Project Data on Grassland-Species Habitat	

TABLE OF CONTENTS (Continued)

ANIMAL COMMUNITIES	68
Invertebrates	68
Vertebrates	69
Mannington Meadows Important Bird Area	70
NATURAL HERITAGE DATABASE AND NATURAL HERITAGE	
PRIORITY SITES	76
THE BUILT ENVIRONMENT	79
POPULATION	79
TRANSPORTATION	79
UTILITIES AND SERVICES	80
Drinking Water	80
Sewer	80
Municipal Services	81
HISTORIC RESOURCES	
Historic Homes in Mannington	86
ENVIRONMENTAL ISSUES	91
KNOWN CONTAMINATED SITES	91
RADON	91
OTHER ENVIRONMENTAL CONCERNS	92
Toxic Releases	92
PSE&G Salem Nuclear Generating Station	92
Historic Pesticides	92
SOURCES OF INFORMATION	95
CITATIONS	101
APPENDICES	103
A: Possible Vernal Pools in Mannington Township, Salem County	
B: Total Maximum Daily Loads Supplementary Information C: Private Well Testing Act	
C	
D: Federal and State Conservation Programs for Farmers E: Mannington Meadows Important Bird Area	
F: Vertebrate Fauna of Mannington Township	
G: A List of Wild Plants Likely Occurring in Mannington Township	
H: Threatened and Endangered Species in Mannington	
I: Mannington Historical Site Inventory	
J: Known Contaminated Sites	
U. IIII COMMINIMO DIVO	

TABLE OF CONTENTS (Continued)

TAF	BLES	
1.	Mannington General Land Use/Land Cover Classes (2002)	Page O
2.	Mannington Township Detailed Land Use/Land Cover (2002)	
3.	Agricultural Values for Mannington Soils	
<i>4</i> .	Mannington Township Soils	
5:	Soil Limitations for Development	
6.	Watersheds and Subwatersheds in Mannington	
7.	Mannington Township Streams	
8.	Flood Hazard Area Acreage	
9.	Water Quality Classifications of Streams in Mannington	
10.	New Jersey ASWM Sampling Locations for Mannington Waterways	
11.	New Jersey AMNET Sampling Locations Mannington Waterways	
12.	2006 Integrated List of Waterbodies by Subwatershed, Mannington Township	43
13.	New Jersey's 303(d) List of Impaired Waters with Priority Ranking, December 200	0644
14.	Mannington NJPDES Permits	49
15.	Public Water Supply Wells	56
16.	Public Non-Community Wells	56
17.	Mannington Township Natural Vegetation	
18.	Landscape Project Habitat Rankings – Acreage in Mannington	
19.	Sites Listed on the National & State Registers of Historic Places in Mannington and	d
	Sites with State Historic Preservation Officer Opinions or Certificates of	
	Eligibility	85
MA	PS	
14171		Page
1A.	Base Map	6
1B.	Aerial (2002)	
2.	NJDEP Land Use/Land Cover (2002)	
3.	Mannington Soils	
4.	Agricultural Quality of Soils	
5.	Surface Water, Wetlands and Vernal Pools	
6.	Watersheds	
7.	Flood Hazard Areas, CAFRA Boundary, and Steep Slopes	
8.	Water Quality – Non-Tidal Waters	
9.	Geologic Outcrops	
10.	Groundwater Recharge	
11.	Public Water Supply Wells	
12.	Natural Vegetation (2002)	
13.	Landscape Project Habitat Priorities (2004)	
14.	Mannington Meadows Important Bird Area	
15. 16.	Approved Sewer Service Areas (2004)	
10. 17.	Preserved Farmland, Open Space, and ADA (June 2006)	
18.	Known Contaminated Sites (2005)	

TABLE OF CONTENTS (Continued)

FIGURES

1.	Location of Mannington Township	<i>Page</i> 5
2.		
3.	Map of the Salem River Watershed	29
4.	Wetlands	32
5.	Parts of a Flood Hazard Area	35
6.	Stormwater Management Basic Requirements	46
7.	Aquifers of Southern New Jersey along a line from Camden to Atlantic City	50
8.	Water Supply Critical Area Number 2	51
9.	Mannington Meadows Description	72

ACKNOWLEDGEMENTS

Many thanks are due to the organizations that provided funding for this *Environmental Resource Inventory for Mannington Township*. They are:

- The Association of New Jersey Environmental Commissions (ANJEC) Smart Growth Assistance Grant Program, funded by the Geraldine R. Dodge Foundation.
- The Township of Mannington

Township Committee, Township of Mannington

Mayor Donald C. Asay Ernest F. Tark, Jr., Committeeperson George B. Wright, Committeeperson

The impetus for the creation of this document, and its guidance and review, came from the Mannington Township Environmental Commission.

The Mannington Township Environmental Commission

Suzanne Culver, Chairperson John Cameron William Dolbow Timothy Mangold Russell Oakes, Secretary William Wilson

Members of the Mannington Township Environmental Commission, Mayor Donald Asay, and Planning Consultant Linda Weber of Clarke Caton Hintz provided information and reviewed the Inventory in detail. Elizabeth Ciuzio of the New Jersey Audubon Society gave detailed information on the Mannington Meadows Important Bird Area. Both Clarke Caton Hintz and NJ Audubon Society provided maps that are included in the Inventory. Mary Hancock, Clerk of Mannington Township, was very helpful to the project at all times, as was Dominick J. Sassi of the Association of New Jersey Environmental Commissions (ANJEC).

David Culver created the outstanding Historical Sites Inventory, including researching and writing all the individual entries and photographing the majority of the sites. Some of the photographs were provided by the Salem County Historical Society and have been reprinted with the Society's permission. The section on Historic Homes in Mannington in the main text was also written by David Culver. Nicholas and Nathaniel Culver provided numerous additional photographs that were used in illustrating the ERI, along with those taken by DVRPC staff. David and Suzanne Culver also provided the driving tour to introduce DVRPC staff to Mannington Township.

Special thanks to Joseph Arsenault for reviewing and amending the List of Plants for Mannington Township based on his expertise as a botanist and his extensive experience in the township. Thanks also to Francis Rapa for generating the basic lists of flora and fauna in Salem County, which have been modified to show existing data relevant to Mannington Township. Fran Rapa also researched and wrote the sections on "Climate" and "Other Environmental Concerns," for the *Environmental Resource Inventory for Woodstown Borough and Pilesgrove Township*. Those sections were adapted for the Mannington ERI.

Beth Ciuzio of the New Jersey Audubon Society provided a wealth of information on the Mannington Meadows Important Bird Area and shared the Conservation Plan for this IBA that has been developed by New Jersey Audubon Society. That plan is included here as an Appendix. An excellent write-up on Important Bird Areas, written by Francis Rapa, is included in the text.

Much appreciation goes to Laura Ottoson, DVRPC intern and graduate student at the University of Pennsylvania, for outstanding work researching and preparing the basic draft document during her three-month internship with DVRPC.

The following DVRPC staff members made significant contributions to this report:

Suzanne McCarthy –Manager, Office of Environmental Planning – Writer and editor Laura Ottoson, DVRPC Regional Planning Intern.

Kenneth Thompson – GIS Analyst
Becky Maule – Cover Design
Carl Barbee – Printing & Production

INTRODUCTION

The purpose of an Environmental Resource Inventory is to identify and describe the natural resources of a community. A community's natural resources – its soil, water, air, forests, fields, and waterways – are fundamental to its character. They are the foundation for its economic success and its quality of life. The protection and wise use of those resources is essential to the public health, safety, and welfare of current and future residents. The Environmental Resource Inventory provides the basis for the development of methods and steps to preserve, conserve, and utilize those resources.

Natural resources have influenced the lives of Mannington's inhabitants since early times. Long before European settlement, the area's streams and upland forests provided fishing and hunting grounds for the Native Americans that lived in Salem County. Native American villages also made good use of the region's rich agricultural soils, farming indigenous corn, tomatoes and peaches. European settlers took advantage of the area's high-quality agricultural soils, clearing the forest and cultivating grain, fruits and vegetables.

As development increases in and around Mannington, documentation of its natural resources has become a necessity, especially if it is to support future residents. Resources such as surface and ground water will become increasingly important to the residents of Mannington and neighboring communities. Mannington's water, wetlands, forests, and grasslands provide significant habitat for a wide variety of plants and animals. The quality of these areas is important in maintaining the health and vitality of the township. With a detailed knowledge of these resources, Mannington's citizens will be able to balance the pressures of growth with conservation, maintaining and shaping their community's identity and the sense of place it provides.

Preparing an Environmental Resource Inventory requires gathering all the existing information that can be found about a township's resources, and presenting it in a form that is useful to a broad audience. The inventory reflects a particular moment in time, and it is assumed that it will be updated as new data becomes available.

Several documents and reports were utilized in preparing the *Environmental Resource Inventory* for Mannington Township. These reports and a number of reference works are listed at the end of this document.

The maps and data relating to natural resources are derived from the New Jersey Department of Environmental Protection's (NJDEP's) Geographic Information System mapping, from *The Landscape Project* produced by the Endangered and Nongame Species Program of the New Jersey Fish and Wildlife Division, from New Jersey Audubon Society data, and from mapping data compiled and prepared by the Delaware Valley Regional Planning Commission (DVRPC).



Source: DVRPC

Mannington Township's Municipal Building with the Elementary School in the background

BRIEF HISTORY

Humans have been present in the Mannington area for about ten thousand years. The Ware archeological site on the banks of the Salem River in Mannington, which was occupied by early people even in late prehistoric times, has produced thousands of artifacts. Some of the artifacts found at this location also indicate that Native Americans still inhabited the site when Europeans arrived in the area.

At the time of European arrival, the American Indian name for the region extending from southeastern New York and western Long Island to southeastern Pennsylvania and northern Delaware was Lenapehoking. Those who inhabited that land are today referred to as the Lenape. The native residents formed not one, but many tribes in the land that would become the state of New Jersey.

American Indians were hunting, fishing, and growing crops in southern New Jersey when Swedish and Finnish settlers arrived in the Delaware Valley. (Finland was at that time part of Sweden.) In 1638 the Swedes established a colony at the confluence of the Delaware River and Raccoon Creek and then settled throughout the region.

English Quakers, led by John Fenwick, arrived in the Mannington area in November of 1675. Fenwick founded Fenwick Colony, which today is known as Salem and Cumberland counties. He intended it to be a democratic colony based on Quaker beliefs, and actually planned several towns. Mannington was originally called East Fenwick, a name that appears on a 1679 deed. East Fenwick was renamed Maneton by 1701. In 1798 the township was formally incorporated. Mannington borders changed in 1873 when a portion of the township was transferred to Quinton.

Less than a quarter century after Fenwick's arrival, various infrastructure projects were ongoing in the colony. King's Highway, running from Salem to Burlington, was under construction in 1682. The road originally followed ridges and other high ground in order to avoid swamps and marshes. Later the road was rebuilt and straightened. Salem's first water-powered gristmill was built in 1692, and other such mills were built in the township over the next two centuries. In 1697 legislation authorized the construction of tide banks. Residents spent much time repairing ditches and banks that were damaged by tides and muskrats. Another water project in the township's early history was the construction of Denn's Canal in 1820, which shortened travel on the Salem River by two miles. By the 1890s, Denn's Canal was no longer in use due to silting problems. An alternative to water transportation arrived in 1863 when the railroad came through Mannington, providing service from Salem City to Camden. With the twentieth century expansion of automotive travel, the need for passenger rail service declined. Consequently, the Salem passenger depot was torn down in 1944. Today, trains in Mannington move only freight.

Before the arrival of European settlers, Mannington was almost entirely an oak-hickory forest. By 1880, 207 farms covered the landscape. Crops were often transported by water, loaded onto boats from river landings at each farm. According to the 1820 census, farms in the township produced wheat, corn, oats, potatoes, and flax. In the middle of the nineteenth century, three nurseries also operated in Mannington, supplying fruit and shade trees as well as plants.

Other industries also operated in the township. Marl, a valuable fertilizer rich in calcium and carbonated lime, was discovered in Mannington in 1836. One marl pit produced an exciting find when a marl worker unearthed a mastodon skeleton near Swedes' Bridge in 1869. This skeleton is now housed in Rutgers University's Geology Hall. In addition, phosphate was manufactured in Quaker Neck in the 1880s, and limekilns operated at the back of Hedgefield, on Fenwick Creek in Claysville, and in other locations. Mannington was also home to several distilleries that manufactured liquors from apple cider. After a fire destroyed the Mannington Mills plant in Salem City, the company opened a new facility in Mannington in the 1920s. By 1964 the company employed about 600 people. Currently Mannington Mills operates plants in three other states, in addition to New Jersey. Workers manufacture resilient flooring at the Mannington facility.

Twentieth century developments brought county services and new transportation options to Mannington as the township continued agricultural traditions. Salem County opened several facilities in the township, including the Memorial Hospital of Salem County and the Salem County Nursing Home. In 1951, the completion of the New Jersey Turnpike and the Delaware Memorial Bridge increased access to and from the township.

Today Mannington remains a rural community. Modern highways provide residents and visitors with routes to and from the township. Mannington Mills still manufactures flooring products and transports freight via rail through the township. Residents can access county health and education services located in the municipality. While educational, health and social services industries employ the greatest number of Mannington residents (25%), agriculture continues to dominate the township's landscape and remains the primary land use in the township.



Photo by David Culver

Mount Zion African Methodist Episcopal Church.
The congregation was founded in 1807 and became part of the African Methodist Espiscopal (AME) movement around 1815. This is the third church building used by the congregation and dates from approximately 1921.

MANNINGTON TOWNSHIP: LOCATION, SIZE, & LAND USE

Mannington, an incorporated township, is located in the middle of Salem County, New Jersey. The township is bounded by six Salem County municipalities: Pilesgrove and Carneys Point townships to the north, Pennsville Township to the west, Salem City to the south, Quinton Township to the southeast, and Alloway Township to the east. The Salem River forms a large portion of Mannington's northern and western borders. See Map 1A: Base Map and Map 1B: Aerial (2002).

The 1990 U.S. Census lists a population of 1,693 residents for Mannington Township. By the 2000 Census, Mannington's population had decreased by 7.9 percent to 1,559 residents. The largest population drop between 1990 and 2000 was in the group-quarters population, which

decreased from 258 to 140 persons within the decade. The household population of the township declined by only 16 persons, or 1.1 percent of the 1990 population.

Mannington Township occupies 24,427 acres or 38 square miles. It lies on the coastal plain of New Jersey. Mannington's land use reflects its natural setting and its long agricultural past. Most of the township remains rural today. Residential development is scattered throughout Mannington, with a concentration of residences along State Route 45 near Salem City.

Before European settlement, an oak-hickory forest covered most of Mannington. Although large portions of that forest are now gone, 7.1 percent of Mannington Township remains forested. Given the good soils in Mannington, it is not surprising that as of 2002, 55.5 percent of the township's land area was dedicated to agricultural uses. Water and wetlands constitute 30.2 percent of the township land.

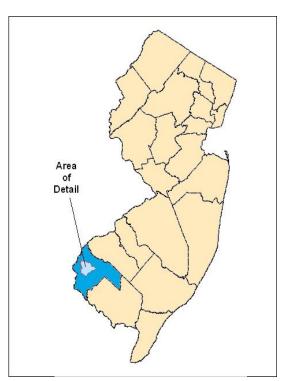
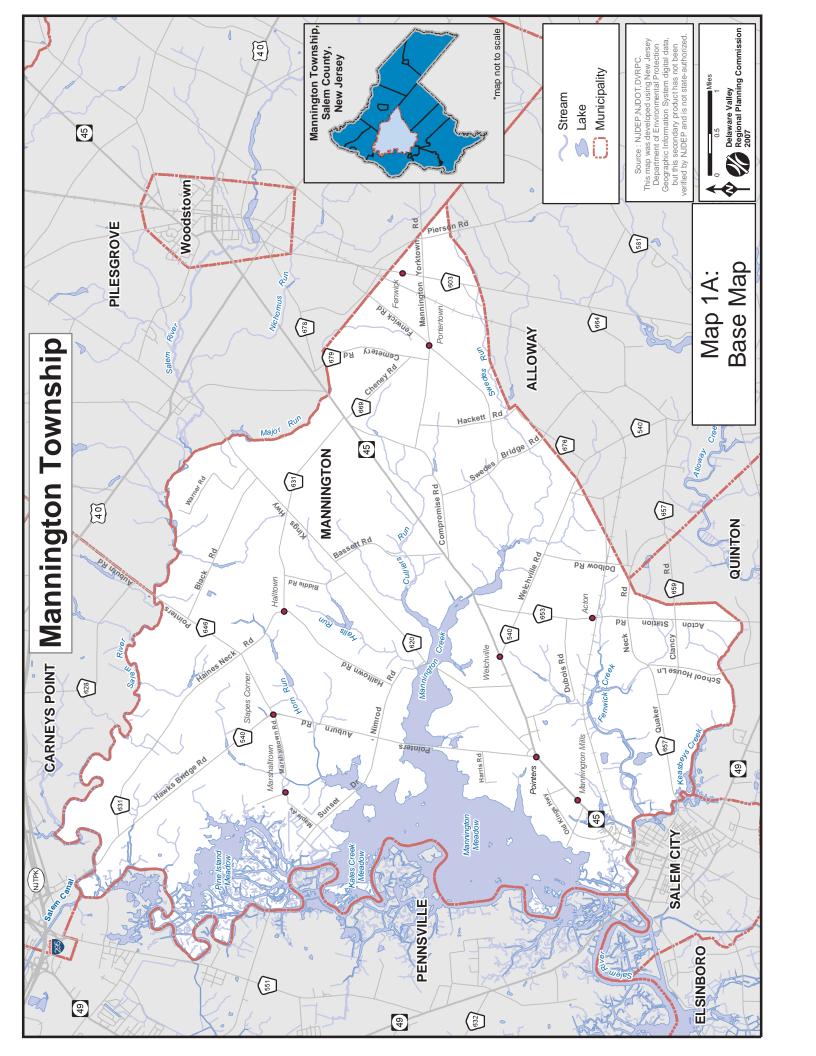


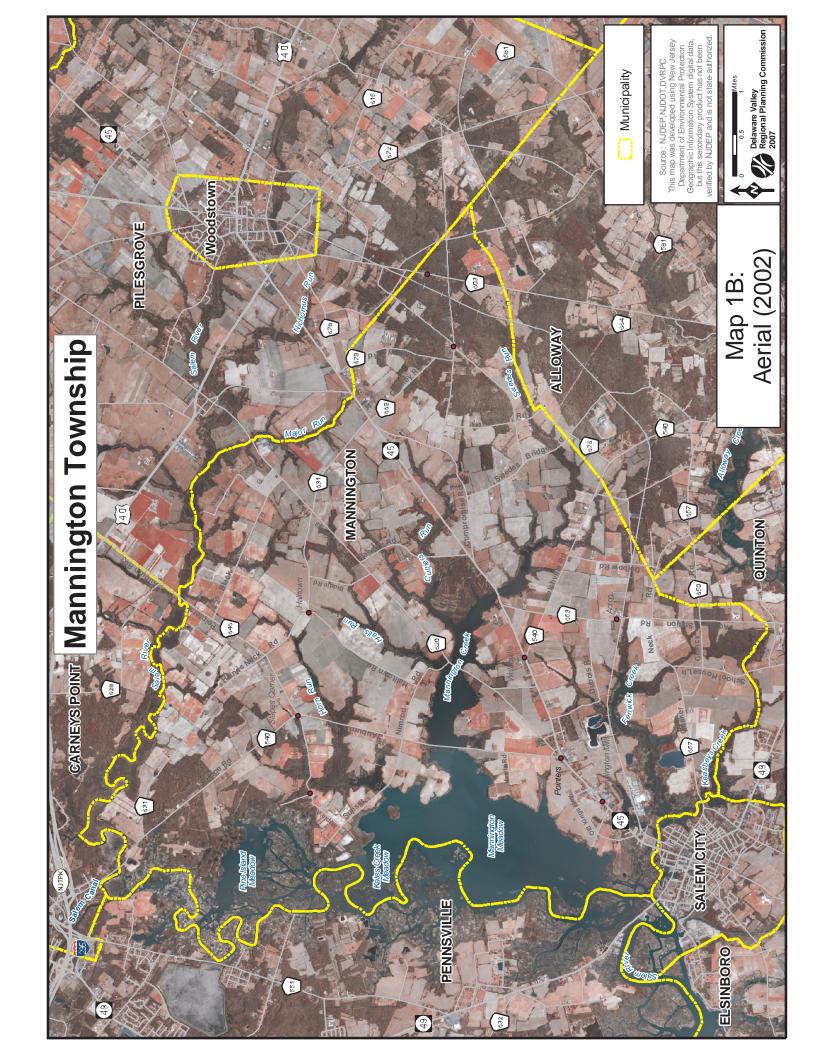
Figure 1. Location of Mannington Township

Table 1. shows Mannington's land use/land cover grouped into general categories. The categories are based on data collected from the New Jersey Department of Environmental Protection's (NJDEP's) 2002 color infrared digital imagery.

5

¹ The U.S. Census Bureau defines the group-quarters population as those people not living in housing units. The bureau further categorizes those living in group quarters as institutionalized and noninstitutionalized. The institutionalized population includes people classified as patients or inmates who are generally under the supervision of trained staff and have restricted interaction with the surrounding community. Hospitals and prisons are examples of facilities that house institutionalized group-quarters populations. The noninstitutionalized group-quarters population includes people living in group homes, convents, college dormitories, and military barracks, as well as the staff residents of institutions.





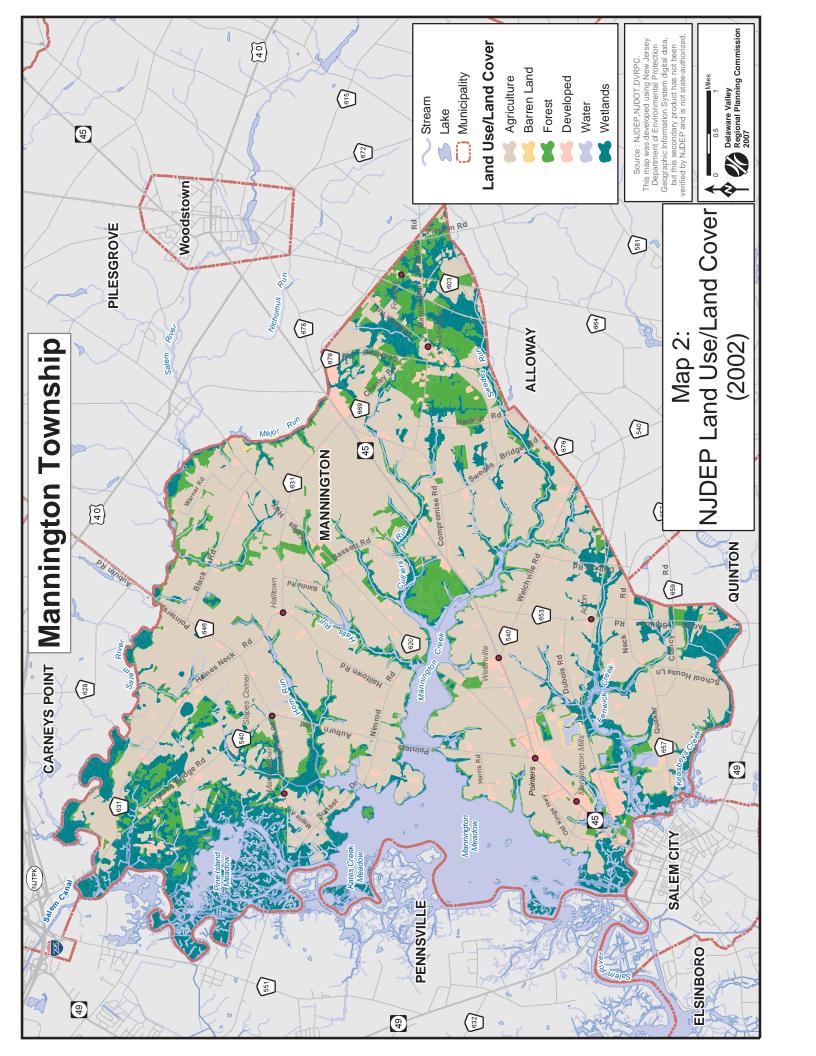


Table 2. breaks down the 2002 general land use/land cover categories into detailed land cover categories. See also **Map 2: Mannington NJDEP Land Use/Land Cover (2002)**

Table 1: Mannington General Land Use/Land Cover Classes (2002)

General Land Use/ Land Cover Class	Acres	Percent
Agriculture	13,557.7	55.50%
Wetlands	4,012.6	16.43%
Water	3,362.8	13.77%
Forest & brushland	2,334.9	9.56%
Urban	1,132.7	4.64%
Barren Land	26.6	0.11%
TOTAL	24,427.3	100.00%

Source: NJDEP, Bureau of Geographic Information System

Table 2: Mannington Township Detailed Land Use/Land Cover (2002)

Table 2: Wallington Township Detailed La		<u> </u>	
Land Use Categories	Acres	Percent (%) of Total Land	
	Acres	Area	
Agriculture - Confined feeding operations	27.84	0.11	
<u> </u>		51.93	
Agriculture - Cropland and pastureland	12,684.98		
Agriculture - Other	301.49	1.23	
Agriculture Wetlands (modified/drained wetlands)	465.41	1.91	
Altered Lands	1.32	0.01	
Artificial Lakes	163.16	0.01	
Athletic Fields (schools)	6.46	0.03	
Brush/Shrubland - Coniferous	33.60	0.14	
Brush/Shrubland - Deciduous	85.20	0.35	
Brush/Shrubland - Mixed	325.20	1.33	
Commercial/Services	101.02	0.41	
Extractive Mining	26.64	0.11	
Forest - Coniferous	27.98	0.11	
Forest - Deciduous	1,620.68	6.63	
Forest - Mixed (> 50% deciduous)	31.03	0.13	
Forest - Mixed (> 50% coniferous)	55.34	0.23	
Industrial	65.72	0.27	
Modified Wetlands (disturbed wetlands)	15.00	0.06	
Modified Wetlands (former agricultural)	12.67	0.05	
Modified Wetlands (right-of-way)	42.70	0.17	
Modified Wetlands (managed in maintained lawn)	14.06	0.06	
Old Field (< 25% brush covered)	155.85	0.64	
Orchards/vineyards/nurseries/horticultural areas	62.59	0.26	
Plantation	15.38	0.06	
Recreational Land	32.34	0.13	

Land Use Categories	Acres	Percent (%) of Total Land Area
Residential (rural, single unit)	594.90	2.44
Residential (single unit, low density)	141.21	0.58
Residential (single unit, medium density)	20.75	0.08
Streams and Canals	2.64	0.01
Tidal Waters	3,196.96	13.09
Transport/Communication/Utilities	66.13	0.27
Urban	87.83	0.36
Urban or Built-Up Land - Other	14.91	0.06
Wetlands - Herbaceous	1,055.59	4.32
Wetlands (coniferous wooded)	0.62	0.00
Wetlands (deciduous wooded)	1,886.63	7.72
Wetlands (freshwater tidal marsh)	589.99	2.42
Wetlands (mixed scrub/shrub, coniferous dominated)	3.83	0.02
Wetlands (mixed scrub/shrub, deciduous		
dominated)	32.21	0.13
Wetlands (scrub/shrub, coniferous dominated)	2.77	0.01
Wetlands (scrub/shrub, deciduous dominated)	356.57	1.46
Totals	24,427.21	100.00

Source: NJDEP, Bureau of Geographic Information System



Source: Brian Marsh

Land in Mannington Township along Mannington Meadows

10

NATURAL RESOURCES

PHYSIOGRAPHY

Physiography is the study of a location in relation to its underlying geology. New Jersey is characterized by four physiographic provinces. The rocky terrain of the Appalachian Province is at one extreme and the sands of the coast are at the other.

Mannington is located in the Coastal Plain, the southernmost of these four provinces in New Jersey.

The Atlantic Coastal Plain landscape extends from Massachusetts to Texas and is divided into Inner and Outer sections. In New Jersey, the Inner Coastal Plain is made up of interbedded sand and clay. Deposits originating in the breakdown of Appalachian and Catskill sedimentary, metamorphic, and igneous rocks are interbedded with layers formed by oceanic (marine) deposition, which occurred as the ocean shoreline advanced and receded over geologic time. The Inner Plain layers date from the Cretaceous Period, 135 to 65 million years ago. Generally, soils of the Inner Coastal Plain are quite fertile.

The Outer Coastal Plain was formed more recently than the Inner Coastal Plain. It was laid down by the ocean and developed during the mid-to-late part of the Cenozoic Period, 65 million years ago to the present. Outer Coastal Plain soils are sandier and less fertile than those of the Inner Plain and do not hold water as well.

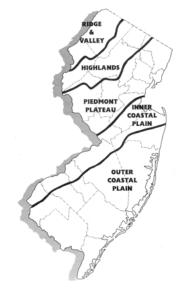


Figure 2. The Physiographic Regions of New Jersey

In the general vicinity of the dividing line between the two segments of the Coastal Plain is a belt of low hills, which runs northeast and southwest through the southern half of New Jersey. These hills are the youngest of the Cretaceous formations and are largely made up of sand and marl formations. The hills taper to fairly low elevations in Gloucester County but are visible in the Mullica Hill area. They are less visible in Salem County but do contribute to the slightly rolling landscape. The Inner Coastal Plain lies to the west of this band of hilly formations and the Outer Coastal Plain lies to the east.

Mannington straddles the divide of the Inner and Outer coastal plains. Although portions of Mannington are in the Outer Coastal Plain, most of the township's soils are generally regarded as highly productive agriculturally. This is because the drop in soil fertility between the Inner and Outer coastal plains is not immediate, but changes gradually moving from west to east across the Outer Coastal Plain.

TOPOGRAPHY AND SURFACE LANDSCAPES

Mannington Township is dominated by wetlands, water, and quality agricultural soils. Most wetlands occur adjacent to the Salem River and its tributaries that flow across the township. Deciduous wooded wetlands flank streams throughout Mannington, and freshwater tidal marshes border meadows and streams in the western portion of the township. Mannington's upland areas are characterized by rich soils that once supported extensive oak forests. Today, deciduous upland forests grow mainly in the eastern corner of the township, and agriculture dominates the landscape.

A few steep slopes are found along streams and rivers, particularly around the Salem River and a few of its tributaries in the north. Steep slopes are also associated with streams such as Mannington Creek and an unnamed tributary of Culliers Run, as well as rises like Big Mannington Hill. River channels are, in general, relatively flat (as in all of southern New Jersey). The valleys of some of these creeks are as low as sea level as they enter Mannington Meadows.

The western half of Mannington Township is fairly flat and low in altitude. Elevations range from zero to about 35 feet above sea level. Moving east, Mannington's topography increases in elevation. Land is generally between 50 and 75 feet in elevation in the northeast, with hilltops over 100 feet above sea level; Big Mannington Hill reaches over 120 feet above sea level. The southeastern section of Mannington, generally below Compromise Road, is lower in elevation than the northeastern portion and only occasionally does land reach elevations above 50 feet.

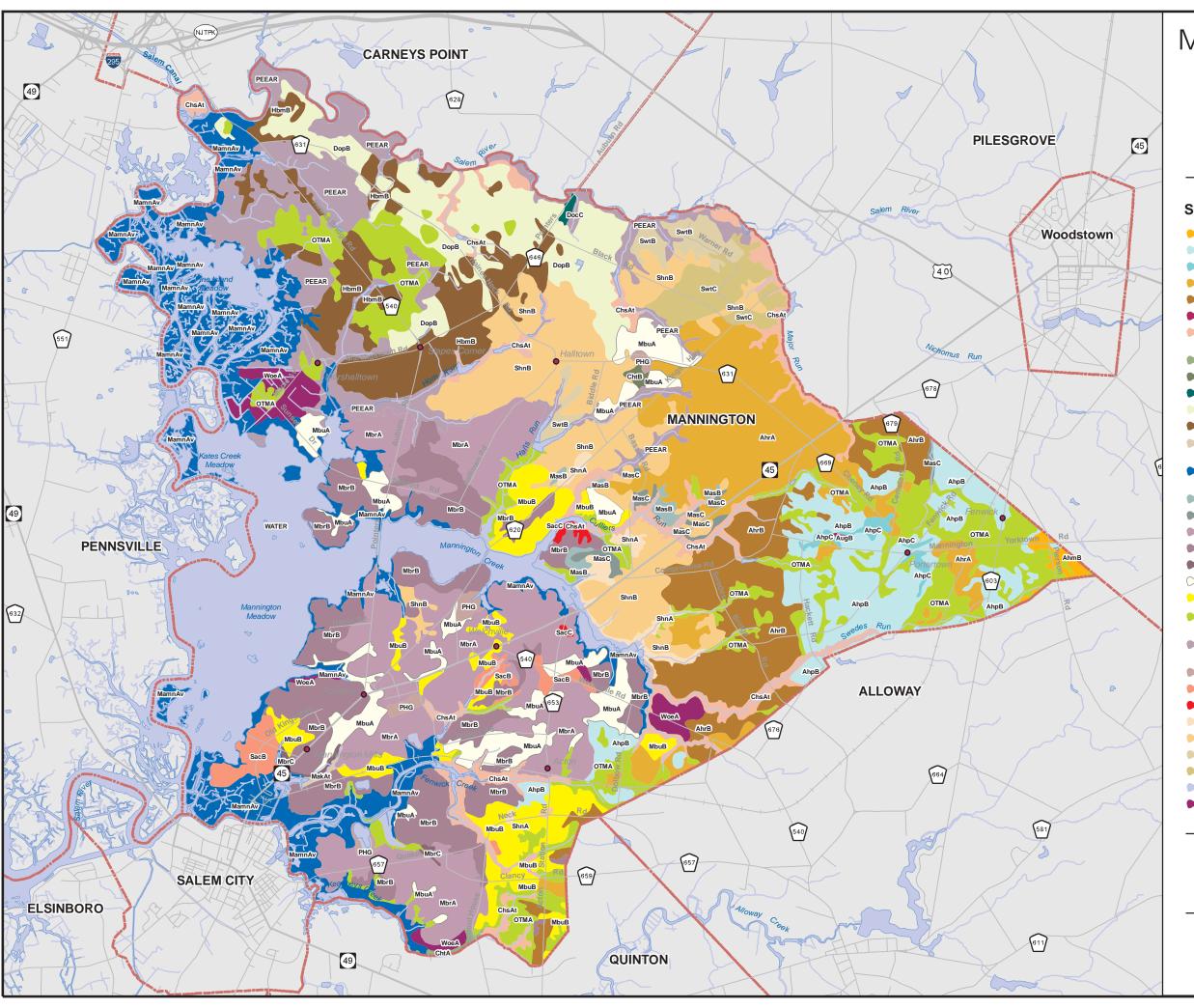
SOILS

Soil is the foundation for all land uses. A region's soil defines what vegetation is possible, influencing agricultural uses. It also determines how land can be developed for other purposes. Soil is also a natural resource that cannot be replenished on the human time scale.

Mannington Township soils consist of 18 series types and 30 variations within those series as identified by the U.S. Department of Agriculture's Natural Resources Conservation Service. These are listed in **Table 4: Mannington Township Soils** (page 21and shown on **Map 3: Mannington Soils**.

Soil Quality Classification

State and national agricultural agencies classify farmland soils into several categories. Mannington contains Prime Farmland soils, Soils of Statewide Importance, and Unique Farmland soils. The majority of Mannington's land, 62.9 percent, is rich, arable, and valuable soil. Each category of farmland is explained on the following pages. See **Table 3: Mannington Soils** for the acreage in each category and **Map 4: Agricultural Quality of Soils.**



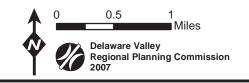
Mannington Township Map 3: Mannington Soils

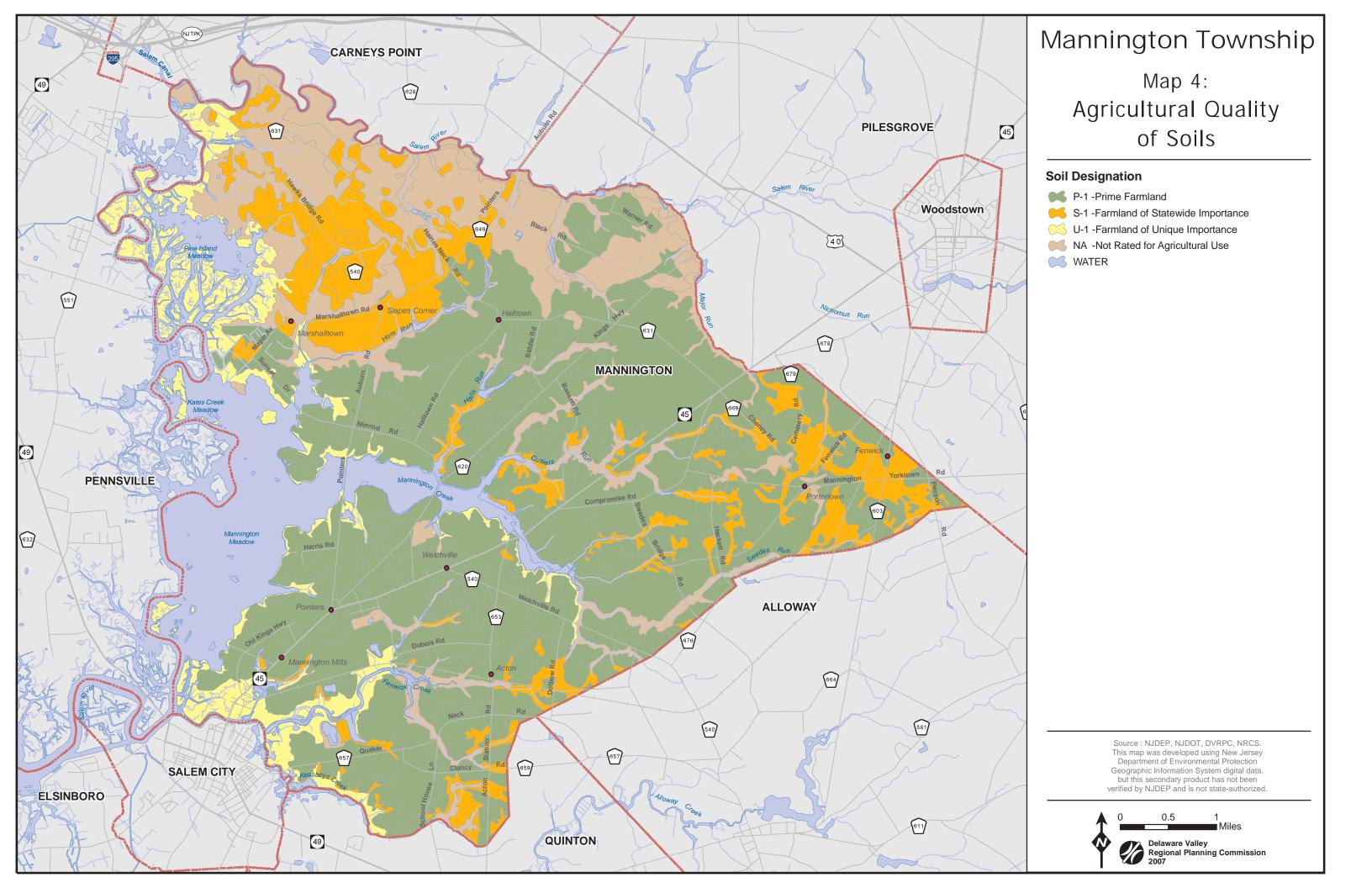
Soil Type

- AhmB, Alloway sandy loam, 2 to 5 percent slopes
- AhpB, Alloway loam, 2 to 5 percent slopes
- AhpC, Alloway loam, 5 to 10 percent slopes
- AhrA, Alloway silt loam, 0 to 2 percent slopes
- AhrB, Alloway silt loam, 2 to 5 percent slopes
- AugB, Aura sandy loam, 2 to 5 percent slopes
- ChsAt, Chicone silt loam, 0 to 1 percent slopes, frequently flooded
- ChtA, Chillum silt loam, 0 to 2 percent slopes
- ChtB, Chillum silt loam, 2 to 5 percent slopes
- DocC, Downer loamy sand, 5 to 10 percent slopesDopB, Downer-Galestown complex, 0 to 5 percent slopes
- MakAt, Manahawkin muck, 0 to 1 percent slopes, frequently flooded
- MamnAv, Mannington-Nanticoke complex, 0 to 1 percent slopes, very frequently flooded
- MasB, Marlton silt loam, 2 to 5 percent slopes
- MasC, Marlton silt loam, 5 to 10 percent slopes
- MbrA, Matapeake silt loam, 0 to 2 percent slopes
- MbrB, Matapeake silt loam, 2 to 5 percent slopes
- MbrC, Matapeake silt loam, 5 to 10 percent slopes
- MbuA, Mattapex silt loam, 0 to 2 percent slopes
- MbuB, Mattapex silt loam, 2 to 5 percent slopes
- OTMA, Othello, Fallsington, and Trussum soils,
- 0 to 2 percent slopes

 PEEAR, Pedricktown, Askecksy, and Mullica soils,
- 0 to 2 percent slopes, rarely flooded
- PHG, Pits, sand and gravel, ; PHG, Pits, sand and gravel
- SacB, Sassafras sandy loam, 2 to 5 percent slopes
- SacC, Sassafras sandy loam, 5 to 10 percent slopes
- ShnA, Sharptown silt loam, 0 to 2 percent slopes
- ShnB, Sharptown silt loam, 2 to 5 percent slopes
- SwtB, Swedesboro loamy sand, 0 to 5 percent slopes
- SwtC, Swedesboro loamy sand, 5 to 10 percent slopes
- WATER, Water
- WoeA, Woodstown sandy loam, 0 to 2 percent slopes

Source: NJDEP, NJDO1, DVRPC, NRCS.
This map was developed using New Jersey
Department of Environmental Protection
Geographic Information System digital data,
but this secondary product has not been
verified by NJDEP and is not state-authorized.





Prime Farmland Soils

The most abundant of all soils in Mannington are those classified as Prime Farmland soils. About 50 percent (12,245 acres) of Mannington's soils are considered Prime Farmland (P-1) soils. Prime Farmlands are lands that have the best combination of physical and chemical characteristics for producing food, feed, forage, fiber, and oilseed crops. They can sustain high yields of crops when managed with correct farming methods. Prime Farmlands are not excessively erodible or saturated with water for long periods of time and do not flood frequently.

The USDA outlines specific criteria for Prime Farmland classification. For example, according to Prime and Unique Farmlands federal regulations (7 CFR Part 657), soil horizons within a depth of 40 inches (or within the root zone if the root zone is less than 40 inches) must have a pH between 4.5 and 8.4. The soils must have a mean average temperature above 32 degrees Fahrenheit at a depth of 20 inches. The USDA outlines additional Prime Farmland requirements for mean summer soil-temperature, erodibility factor, water table depth, permeability rate, and more. When identifying qualifying prime soil mapping units within a state, state conservationists are allowed to deviate from the permeability standard or to adopt more stringent criteria for the other requirements.

Land classified as Prime Farmland does not have to be farmed but does have to be available for such use. Thus, water or urban or built-up land does not qualify as Prime Farmland.

Soils of Statewide Importance

Almost 13 percent (3,118 acres) of Mannington's soils are classified as Soils of Statewide Importance (S-1). These soils are close in quality to Prime Farmland and can sustain high yields of crops when correctly managed under favorable conditions. Under such favorable conditions, these yields may be as high as Prime Farmland yields.

Criteria for establishing Soils of Statewide Importance are determined by state agencies. In New Jersey, soils with a capacity class of II or III that do not meet prime farmland criteria are rated as Soils of Statewide Importance.

Unique Farmland Soils

Eight percent (1,954 acres) of Mannington's soils are ranked as Unique Farmland (U-1) soils. Certain soil qualities, locations, growing seasons, and moisture supplies allow Unique Farmland to support specific specialized crops when properly managed. The USDA outlines specific Unique Farmland criteria: Unique Farmland exhibits specific conditions, including temperature, humidity, air drainage, elevation, aspect, or nearness to market, that support a particular food or fiber crop. In order for lands to be classified as Unique Farmland, the land must also be used for a specific high-value food or fiber crop and have an adequate moisture supply for that crop.

Soils Not Rated

Several of the soils that are present in Mannington have not been rated for agricultural use by the Natural Resource Conservation Service (NRCS) and are labeled "NR." These soils may be best suited for uses other than agricultural crops or they may simply not yet have been assessed for quality by NRCS. NRCS created all the Soil Quality Classifications in 1990 but in 2005 the agency created several new subtypes of soils, which are not yet rated for agricultural use. Soils

that are not rated are not necessarily limited. Each soil's land capability class and subclass describe how the soil is limited with respect to different uses, and for what reasons the soil is limited. (See inset box on page 17.)

Table 3: Agricultural Values for Mannington Soils

Designation	Туре	Acres	Percent	
P-1	Prime Farmland	12,244.6	50.1%	
S-1	Statewide Importance	3,118.4	12.8%	
U-1	Unique Farmland	1,954.1	8.0%	
NR	Soils not classified for farmland use: wet soils, pits, steep slopes, made land, etc.	3,987.2	16.3%	
Water	Water	3,123.0	12.8%	
Totals		24,427.2	100.0%	

Source: NJ Important Farmlands Inventory, USDA Natural Resources Conservation Service



Photo by Nicholas Culver

Mannington Township has some of the richest soils in New Jersey

Hydric Soils

More than 25 percent of Mannington's soils are considered hydric soils. Hydric soils, as defined by the National Technical Committee of Hydric Soils, are soils that formed under conditions of saturation, flooding, or ponding long enough during the growing season to develop anaerobic conditions in their subsurface, and they support the development of hydrophytic vegetation only. Hydric soils have unique soil properties, and they are an important element to wetland areas. If a soil is classified as "hydric," land use may be restricted due to the relationship of hydric soils to the definition of wetlands and laws regarding wetland preservation. More detailed descriptions of Mannington's wetland areas are found in the *Natural Resources* section, under "Wetlands" and "Agricultural Wetlands," page 31-33, and the *Biological Resources* section, under "Wetlands," pages 60-62.

Soil Series

Several soil series appear more frequently in Mannington than others, and are briefly described as follows according to the Salem County Soil Survey and NCRS soil database.

Alloway Series

The Alloway soil series, previously mapped in Salem County as the Keyport series, accounts for about 17 percent of all soils in Mannington (4,100 acres). The soil series consists of very deep, moderately well drained soils on uplands. These soils formed in Coastal Plain sediments. Typically, Alloway soils can be found in the form of cultivated silt loams. The permeability of Alloway soils is slow. Depth to the seasonal high water table for the Alloway series is between 1.5 and 3.5 feet. Most Alloway soils have been cleared for farming or general crops, hay, and pasture. However, the natural vegetation that still exists consists mostly of oaks, beech, hickory, sweet gum, and yellow poplar.

Alloway soils in Salem County are classified as Prime Farmland depending on slope. (Capability Class II or III depending on slope and other variables)

Matapeake Series

The Matapeake soil series accounts for about 16 percent of all soils in Mannington (3,990 acres). The series consists of very deep, well-drained soils on upland interfluves and side slopes. The permeability of Matapeake soils ranges from moderate to moderately slow. Depth to the seasonal water table is usually greater than 6 feet, although in soils below 25 feet of elevation the water table depth may be between 4 and 6 feet. Typically, Matapeake soils are cultivated with such crops as corn, soybeans and small grains. Occasionally the soils are irrigated. Native vegetation includes oaks. Loblolly, Virginia, or shortleaf pine may also grow in cutover areas.

Matapeake silt loam in Salem County is classified as Prime Farmland or Soil of Statewide Importance depending on slope. (Capability Class I, II, or III depending on slope)

Mannington-Nanicoke Complex Series
The Mannington-Nanicoke Complex soil series
accounts for about 8 percent of all soils in
Mannington (1,939 acres). Mannington soils are
very deep, very poorly drained, hydric soils.
Typically, Mannington soils can be found in
freshwater tidal marshes by rivers and streams

Capability Class

- ${f I}-{f Soils}$ have few limitations that restrict their use.
- II Soils have moderate limitations that reduce the choice of plants or that require moderate conservation practices.
- III Soils have severe limitations that reduce the choice of plants, require very careful management, or both.
- IV Soils have very severe limitations that reduce the choice of plants, require very careful management, or both.
- **V** Soils are not likely to erode but have other limitations, impractical to remove, that limit their use largely to pasture, woodland, or wildlife habitat.
- **VI** Soils have severe limitations that make them generally unsuited to cultivation and limit their use largely to pasture, woodland, or wildlife habitat.
- VII Soils have very severe limitations that make them unsuited to cultivation and that restrict their use largely to pasture, woodland, or wildlife habitat.
- VIII Soils and landforms have limitations that preclude their use for commercial plants and restrict their use to recreation, wildlife, water supply, or to aesthetic purposes.

affected by the tide. The permeability of the Mannington series is classified as moderately slow or moderately rapid to rapid depending on the soil layer. Depth to the seasonal high water table is half a foot or less. The soil is primarily used as wetland wildlife habitat. Native vegetation includes sweet flag, arrow arum, splatterdock, and pickerelweed. If farmed, the soil is Unique Farmland. (Capability Class VIII)

Nanicoke soils consist of very deep, very poorly drained, hydric soils on tidal marshes and floodplains. The permeability of Nanicoke soils is moderately slow. Depth to the seasonal high water table is 0 to 6 inches. Nanicoke soils, like the Mannington series, are used as wetland wildlife habitat. Natural vegetation includes splatterdock, arrow arum, arrowhead, and pickerelweed. The soil is classed as Unique Farmland, if farmed. (Capability Class VIII)

Othello, Fallsington, and Trussum Series

The Othello, Fallsington, and Trussum series soils comprise about 8 percent of all soils found in Mannington (1,899 acres). The complex is considered Soil of Statewide Importance, and the soils have a capability class of III.

Othello soils, located extensively along the western side of Salem County, are very deep, poorly drained hydric soils. Typically, Othello soils can be found in the form of cultivated silt loams. The permeability of the Othello series can be classified as moderately slow and, consequently, these soils have a high water-holding capacity. The seasonal high water table is less than one foot deep. Much of Othello acreage is idle or woodland, supporting natural vegetation consisting mostly of wetland oak, red maple, and sweetgum. Othello soils are wet in the springtime when crops are planted and are also usually wet in the fall when harvesting occurs. However, with adequate drainage, some is used to grow hay, corn, and soybeans or used for pasture. Othello soils are very suitable for ponds – irrigation, recreation, or wildlife habitat.

Fallsington soils are also very deep, poorly drained hydric soils. These soils were formed from loamy marine and old alluvial sediments. The permeability of Fallsington soils ranges from moderate to moderately slow. The depth to the seasonal high water table is 0 to 12 inches. Fallsington soils are mainly used for cultivation of crops such as corn, soybeans, or small grains, as well as for pasture. White oak, water oak, willow oak, swamp or red maple, sweet gum, holly, greenbriar, and pond pine dominate in wooded areas, and loblolly pine does grow in areas no longer in cultivation.

Trussum soils are very deep, poorly drained, hydric soils. These soils were formed from clayey marine sediments and are found in low-lying uplands, interfluves, terraces, and shallow depressions. Trussum soils have slow permeability. Like Othello and Fallsington soils, depth to the seasonal high water table is less than a foot. Trussum soils are mainly woodlands: red maple, sweetgum, blackgum, and willow oak dominate the upperstory, while American holly, sweetbay, greenbriar and highbush blueberry occupy the understory. Crops such as corn and soybeans are grown on a few artificially drained locales.

Sharptown Series

The Sharptown soil series makes up almost 8 percent of all soils in Mannington (1,858 acres). Sharptown soils are very deep, moderately well drained soils. These soils were formed from silty eolian deposits that were underlain by loamy marine sediments containing glauconite.

Typically, Sharptown soils can be found on marine terraces. The permeability of Sharptown soils ranges from moderate in the subsoil to moderately slow in the underlying material. Depth to the seasonal high water table is 1.5 to 3.5 feet. Most Sharptown soils have been used for cultivating corn, soybeans, or small grains, and for pasture. The Sharptown series supports natural vegetation consisting of mixed hardwoods such as oaks, sweet gum, red maple, and holly. These soils are classified as Prime Farmland. (Capability Class II)

Mattapex Series

Mattapex soils comprise over 6 percent of all soils in Mannington (1,596 acres). The soils are very deep and moderately well-drained with a moderate to moderately slow rate of permeability. The seasonal high water table is 1.5 to 3 feet deep. Mattapex soils were formed from silty eolian deposits that were underlain by coarser fluvial or marine sediments, and are found on marine terraces and uplands. While most Mattapex soils are used for growing crops such as corn, soybeans and small grains, some sections are in urban areas or are used to grow vegetables or hay, or used as pasture. When wooded, the soils support mixed hardwoods, including oaks, sweetgum, red maple, and holly. Second growth areas sometimes sustain loblolly pines. Mattapex soils are classified as Prime Farmland. (Capability Class II)

Pedricktown, Askecksy, and Mullica Series

Pedricktown, Askecksy, and Mullica soils comprise about 6 percent of all soils in Mannington (1,462 acres). Pedricktown soils are very deep, very poorly drained, hydric soils. These soils were formed from loamy and sandy alluvial sediments. Typically, Pedricktown soils can be found on broad flats and depressions along major streams and floodplains. They can also be found in backswamp areas of small rivers and streams. The permeability of Pedricktown soils ranges from moderately slow to slow. Depth to the seasonal high water table is half a foot or less. Most Pedricktown soils have been used for woodland, and the series supports natural vegetation dominated by red maple, American holly, and sweet gum. (Capability Class IV)

Askecksy soils are very deep, poorly drained, hydric soils. These soils were formed from sandy alluvial and marine sediments, and can be found on low-lying uplands, broad depressions, floodplains, and stream terraces. The permeability of Askecksy soils is rapid, and depth to the seasonal high water table is 0 to 6 inches. Cleared areas were mostly drained by open ditches in

the first half of the twentieth century and are used to grow crops such as corn, soybeans and small grains. In wooded areas, red maple, sweet gum, white oak, willow oak, and loblolly pine dominate the upperstory, and greenbriar, American holly, sweetbay, and lowbush blueberry dominate the understory. (Capability Class IV)

Mullica soils are very deep, very poorly drained, hydric soils formed from loamy siliceous marine sediments. Mullica soils can be found on broad flats along streams in low headwater areas as well as in dispersed, small, low-lying places. The permeability of Mullica soils is moderate in the solum and rapid in the substrata, and the seasonal high water table is less than a foot from



Source: DVRPC

Mute Swans in marshland that is underlain by the Pedricktown-Askecksy-Mullica soil complex the surface. Most Mullica soils have been used for woodland, and natural vegetation includes pin oak, white oak, willow oak, red maple, bay magnolia, sweet gum, black gum, and black birch. Drained soils are used to grow truck crops and blueberries, as well as for pastureland. (Capability Class IV)

Downer-Galestown Series

The Downer-Galestown complex soil series makes up over 4 percent of all Mannington soils (1,141 acres). Downer soils are very deep, well drained soils with a moderate to moderately rapid rate of permeability. Depth to the seasonal high water table is greater than six feet. Formed from fluviomarine deposits, Downer soils are found on broad influves, hills, and ridges. Field crops, vegetables, flowers, and fruit trees grow on much of the soil area. The soil supports native vegetation including various oaks, Virginia pine, pitch pine, hickory, sassafras, dogwood, greenbriar, American holly, low bush blueberry, and mountain laurel. Downer sandy loam is classified as Prime Farmland while Downer loamy sand is classified as a Soil of Statewide Importance, meaning these soils are moderately to highly suitable for cultivated crops. (Capability Class II)

The Galestown soils are very deep and somewhat excessively drained with rapid permeability. The soils formed from deposits of sandy marine sediments and glacial outwash on glacial terminal moraine, and they are found on marine terraces, uplands, and end moraines. The seasonal high water table is usually greater than six feet below the surface. Galestown soils are often irrigated and are used to grow corn, soybeans, and truck crops. Wooded soils in the Coastal Plain feature black oak and white oak, as well as shortleaf, Virginia and loblolly pines, while on the glacial terminal moraine, eastern white pine, black oak and northern red oak are the native vegetation. Galestown sand is classified as Unique Farmland. (Capability Class III)

Hammonton Series

Hammonton soils comprise about 4 percent of all soils in Mannington (1,073 acres). Hammonton soils are very deep, moderately well drained soils. These soils formed from fluviomarine deposits. Typically, Hammonton soils can be found on low hills, on flats, and in depressions. The permeability of Hammonton soils ranges from moderate to moderately rapid, and the depth to the seasonal high water table is 1.5 to 3.5 feet. Hammonton soils support a native mixed hardwood forest with pitch pine, shortleaf pine, and Virginia pine. When cleared, the soils may be used to grow fruit, vegetables, row crops, and nursery crops. Hammonton loamy sand is a Soil of Statewide Importance. (Capability Class II)



An irrigation hose reel

Photo by Nicholas Culver

Table 4: Mannington Township Soils

G •1	1 able 4: Mannington 1 ownship Soils				
Soil Code	Soil Description	Acres	Percentage of all Acres	Designation	Hydric Soil
AhpB	Alloway loam, 2 to 5 percent slopes	1,141.1	4.7%	P-1	No
AhpC	Alloway loam, 5 to 10 percent slopes	73.1	0.3%	NR	No
AhmB	Alloway sandy loam, 2 to 5 percent slopes	57.2	0.2%	P-1	No
AhrA	Alloway silt loam, 0 to 2 percent slopes	1,617.4	6.6%	P-1	No
AhrB	Alloway silt loam, 2 to 5 percent slopes	1,211.3	5.0%	P-1	No
AugB	Aura sandy loam, 2 to 5 percent slopes	2.5	0.0%	P-1	No
ChsAt	Chicone silt loam, 0 to 1 percent slopes, frequently flooded	919.2	3.8%	NR	Yes
ChtA	Chillum silt loam, 0 to 2 percent slopes	19.5	0.1%	P-1	No
ChtB	Chillum silt loam, 2 to 5 percent slopes	17.9	0.1%	P-1	No
DocC	Downer loamy sand, 5 to 10 percent slopes	13.0	0.1%	S-1	No
DopB	Downer-Galestown complex, 0 to 5 percent slopes	1,141.2	4.7%	NR	No
HbmB	Hammonton loamy sand, 0 to 5 percent slopes	1,073.4	4.4%	S-1	No
MakAt	Manahawkin muck, 0 to 1 percent slopes, frequently flooded	15.1	0.1%	U-1	Yes
MamnAv	Mannington-Nanticoke complex, 0 to 1 percent slopes, very frequently flooded	1,938.9	7.9%	U-1	Yes
MasB	Marlton silt loam, 2 to 5 percent slopes	74.6	0.3%	P-1	No
MasC	Marlton silt loam, 5 to 10 percent slopes	83.2	0.3%	S-1	No
MbrA	Matapeake silt loam, 0 to 2 percent slopes	2,279.0	9.3%	P-1	No
MbrB	Matapeake silt loam, 2 to 5 percent slopes	1,686.1	6.9%	P-1	No
MbrC	Matapeake silt loam, 5 to 10 percent slopes	24.5	0.1%	S-1	No
MbuA	Mattapex silt loam, 0 to 2 percent slopes	806.2	3.3%	P-1	No
MbuB	Mattapex silt loam, 2 to 5 percent slopes	790.2	3.2%	P-1	No
OTMA	Othello, Fallsington, and Trussum soils, 0 to 2 percent slopes	1,899.3	7.8%	S-1	Yes
PEEAR	Pedricktown, Askecksy, and Mullica soils, 0 to 2 percent slopes, rarely flooded	1,462.2	6.0%	NR	Yes
PHG	Pits, sand and gravel	79.4	0.3%	NR	
SacB	Sassafras sandy loam, 2 to 5 percent slopes	201.2	0.8%	P-1	No
SacC	Sassafras sandy loam, 5 to 10 percent slopes	25.0	0.1%	S-1	No
ShnA	Sharptown silt loam, 0 to 2 percent slopes	147.6	0.6%	P-1	No
ShnB	Sharptown silt loam, 2 to 5 percent slopes	1,710.7	7.0%	P-1	No
SwtB	Swedesboro loamy sand, 0 to 5 percent slopes	208.3	0.9%	P-1	No
SwtC	Swedesboro loamy sand, 5 to 10 percent slopes	312.0	1.3%	NR	No
WATER	Water	3,123.0	12.8%	WATER	
WoeA	Woodstown sandy loam, 0 to 2 percent slopes	274.0	1.1%	P-1	No
/D 4 3		24 427 2	100.007		
Total	1 14	24,427.2	100.0%		
	mland Acreage	15,362.9	62.9%		
	Total Non-Farmland Acreage 9,064.3 37.1%				

Source: USDA-Natural Resources Conservation Service (2002)

*Explanation of Designations

Explanation of Designations				
P-1	Prime Farmland			
S-1	Statewide Importance			
U-1	Unique Farmland			
NR	Soils not classified for farmland use: wet soils, pits, steep slopes, made land, etc.			

21

Soil characteristics can severely restrict the use of sites for construction and development. **Table 5: Soil Limitations for Development** records the soils and their possible limitations for building foundations and septic systems. As indicated in the table, the township has some soils that are severely limited for onsite disposal fields for septic systems. Septic system disposal fields require soils that have a low water table (over five feet below the surface) and high permeability to allow for proper drainage of wastewater. Soils with high water tables (five feet or less from the surface) create a potential for erosion, wet basements, and low permeability, often allowing wastewater to collect near the surface. This table is a summary of a report on building suitability available from the NRCS 2006 database for Salem County soils. It is included here as a general guide and is not intended to eliminate the need for site analysis.

Table 5: Soil Limitations for Development

Soil Description	Soil Code	Acres	Building without Basement	Building with Basement	Disposal Field
Alloway loam, 2 to 5 percent slopes	AhpB	1,141.1	В	С	С
Alloway loam, 5 to 10 percent slopes	AhpC	73.1	В	С	С
Alloway sandy loam, 2 to 5 percent slopes	AhmB	57.2	В	С	С
Alloway silt loam, 0 to 2 percent slopes	AhrA	1,617.4	В	С	С
Alloway silt loam, 2 to 5 percent slopes	AhrB	1,211.3	В	С	С
Aura sandy loam, 2 to 5 percent slopes	AugB	2.5	A	A	С
Chicone silt loam, 0 to 1 percent slopes, frequently flooded	ChsAt	919.2	С	С	С
Chillum silt loam, 0 to 2 percent slopes	ChtA	19.5	A	A	A
Chillum silt loam, 2 to 5 percent slopes	ChtB	17.9	A	A	A
Downer loamy sand, 5 to 10 percent slopes	DocC	13.0	В	В	A
Downer-Galestown complex, 0 to 5 percent slopes	DopB	1,141.2	A	A	A
Hammonton loamy sand, 0 to 5 percent slopes	HbmB	1,073.4	В	С	С
Manahawkin muck, 0 to 1 percent slopes, frequently flooded	MakAt	15.1	С	С	С
Mannington-Nanticoke complex, 0 to 1 percent slopes, very frequently flooded	MamnAv	1,938.9	С	С	С
Marlton silt loam, 2 to 5 percent slopes	MasB	74.6	В	В	С
Marlton silt loam, 5 to 10 percent slopes	MasC	83.2	В	В	С
Matapeake silt loam, 0 to 2 percent slopes	MbrA	2,279.0	A	A	A
Matapeake silt loam, 2 to 5 percent slopes	MbrB	1,686.1	A	A	A
Matapeake silt loam, 5 to 10 percent slopes	MbrC	24.5	В	В	A
Mattapex silt loam, 0 to 2 percent slopes	MbuA	806.2	В	С	С
Mattapex silt loam, 2 to 5 percent slopes	MbuB	790.2	В	С	С
Othello, Fallsington, and Trussum soils, 0 to 2 percent slopes	OTMA	1,899.3	С	С	С
Pedricktown, Askecksy, and Mullica soils, 0 to 2 percent slopes, rarely flooded	PEEAR	1,462.2	С	С	С
Pits, sand and gravel	PHG	79.4	N/R	N/R	N/R
Sassafras sandy loam, 2 to 5 percent slopes	SacB	201.2	A	A	A
Sassafras sandy loam, 5 to 10 percent slopes	SacC	25.0	A	A	A
Sharptown silt loam, 0 to 2 percent slopes	ShnA	147.6	В	С	С
Sharptown silt loam, 2 to 5 percent slopes	ShnB	1,710.7	В	С	С
Swedesboro loamy sand, 0 to 5 percent slopes	SwtB	208.3	A	A	A

Soil Description	Soil Code	Acres	Building without Basement	Building with Basement	Disposal Field
Swedesboro loamy sand, 5 to 10 percent slopes	SwtC	312.0	В	В	A
Water	WATER	3,123.0	N/R	N/R	N/R
Woodstown sandy loam, 0 to 2 percent slopes	WoeA	274.0	A	С	В
Total Acres		24,427.2			

Key to Land Use Implications					
A = Not Limited	Little or no limitation(s) or easily corrected by use of normal equipment and design techniques.				
B = Somewhat Limited	Presence of some limitation, which normally can be overcome by careful design and management at somewhat greater cost.				
C = Very Limited	Limitations that, normally, cannot be overcome without exceptional, complex, or costly measures.				
N/R = Not Rated	Limations are not rated.				

Source: US Department of Agriculture, Natural Resource Conservation Service



Photo by Nicholas Culver

Farmland with Mannington Meadows in the distance

CLIMATE

Situated midway between the North Pole and Equator, New Jersey is influenced by hot, cold, dry and humid airstreams that create highly changeable local weather. From May through September, New Jersey is dominated by moist, tropical air, originating in the Gulf of Mexico and carried by prevailing winds from the southwest. In winter, winds generally prevail from the west and northwest bringing cold, polar air masses from subarctic Canada. In March and April, the Mannington area experiences the highest average wind speeds of the year, about 11 miles per hour.

The climate in New Jersey varies within five regions: North, Central, Southwest, Pine Barrens, and Coastal. Mannington is in the Southwest zone, a region that registers some of the highest average daily and evening temperatures. The moderating effect of the nearby Delaware Bay is responsible in part for these higher temperatures. In addition, the area's soils retain the day's warmth into the night while Pine Barrens soils are sandy and exhibit a strong radiational cooling after sunset. Evening temperatures can be as much as 20 degrees lower in the Pine Barrens than in neighboring climate zones. In contrast, the Coastal Zone is generally warmer in the autumn and winter, and cooler in the spring and summer (coinciding with ocean water temperatures) than Mannington.

Detailed weather data from stations in nearby Woodstown is available from the Office of the New Jersey State Climatologist. The Mannington area experiences a normal maximum temperature of 88.1°F in July and a normal minimum temperature in January of 24.3°F. The extreme temperatures recorded at the nearby Woodstown station are a low of -13°F on January 22, 1984 and a high of 103°F on July 3, 1966.

The region's annual mean temperature is 55.2°F. This compares with a statewide mean temperature of 52.3°F. Of 36 stations located throughout the state, only one – the Atlantic City Marina (55.3°F) – has a higher annual average mean temperature. The mean temperature in the Mannington area for July is 76.9°F, surpassed only by Newark (77.2°F), an area which experiences the urban heat island effect. The monthly mean temperature for January is 32.9°F, exceeded only by three southern, coastal stations – Atlantic City Marina (35.2°F), Cape May Point (34.3°F), and Belleplain (33.2°F).

Precipitation and Storm Events

The Southwest climate zone, where Mannington is located, receives less precipitation than the North, Central and Coastal regions. The normal average annual precipitation for the area (1971 through 2000) was 45.76 inches compared to a statewide normal annual precipitation of 47.87 inches. The region's lack of orthographic features and greater distance from the Great Lakes-St. Lawrence storm track may explain lower precipitation. Mannington's location, approximately 60 miles inland, is also less susceptible to heavy rains associated with coastal storms. The Mannington area receives the most precipitation in July, normally 4.41 inches, and the least precipitation in February, normally 2.89 inches.

Snowfall typically occurs in New Jersey when moist air from the south converges with cold air from the north. In Mannington snowfall may occur from mid-October to mid-April, but is most likely to occur from December to March. Snow is on the ground an average of 17 days each year.

Severe storm events, including thunderstorms, tropical storms, blizzards, ice storms, hail storms and tornadoes, occur in Salem County. Tornadoes are infrequent; about five, generally weak, occur in New Jersey each year. Thunderstorms occur in the Mannington area about 30 days each year, mainly in June, July, and August. In modern history, only hurricanes passing offshore of New Jersey or the remnants of hurricanes have impacted the state. Nevertheless, some of these have been severe. For example, on September 16, 1999, Hurricane Floyd was downgraded to a tropical storm as it passed east of Atlantic City. Floyd caused torrential rains, high winds, and flooding across New Jersey.

While not climate-related, earthquakes are another natural hazard that warrants a brief discussion. Five earthquakes have occurred with epicenters located in Salem County and are listed below:

- November 15, 1939 3.4 magnitude centered east of Elmer on the Upper Pittsgrove/Franklin border
- February 28, 1973 3.5 magnitude centered east of Deepwater, Carneys Point Township
- July 10, 1973 2.6 magnitude centered south of Auburn, Oldmans Township
- October 23, 1990 2.9 magnitude centered north of Hancocks Bridge in Elsinboro Township, and
- March 25, 1998 1.9 magnitude centered at Artificial Island, Lower Alloways Creek Township.

Growing Seasons

Mannington is within U.S. Department of Agriculture (USDA) Plant Hardiness Zone 7, where annual minimum temperatures are typically between 0°F and 5°F. In New Jersey, all of Salem County, adjacent portions of Cumberland and Gloucester counties, and areas along the Atlantic coastline are designated as Zone 7, the warmest USDA Plant Hardiness Zone in New Jersey.

Mannington's agricultural growing season is approximately six months, or 180 days, from mid-April to mid-October. This is the period between the last spring frost and first autumn frost. However, harvesting of grain crops typically continues throughout November, and winter crops such as broccoli, cauliflower, and cabbage are grown until the first hard freeze, usually in early January. The frost-free growing season in Mannington is about 60 days longer than in northern New Jersey, where frosts generally end in May and begin in October.



Photo by Nicholas Culver

Preparing a field for planting in early spring

SURFACE WATER RESOURCES

All of Mannington's land drains to the Delaware River by way of the Salem River. Five subwatersheds within the Salem watershed drain Mannington land. In the north and west, three of the subwatersheds drain directly to the Salem River. One subwatershed drains to the Salem River between County Home Road and Courses Landing, another drains to the Salem River between Courses Landing and the dam south of the Salem Canal, and the third drains to the Salem River between the dam and the Fenwick Creek outlet. Water in a fourth subwatershed flows to Mannington Creek. Finally, land in the southernmost subwatershed of Mannington drains to the Fenwick and Keasbey creeks.

Watersheds

A watershed is all the land that drains to a particular waterway such as a river, stream, lake, or wetland. A watershed's boundaries are defined by the high points in the terrain, such as hills and ridges. Large watersheds are made up of smaller ones, down to the catchment level of a local site. So, for example, the Delaware River watershed is made up of many smaller watersheds, such as the Salem River watershed. The Salem River watershed, in turn, is formed of several subwatersheds, consisting of the land that drains to a major tributary or branch of the river, such as the Mannington Creek subwatershed. These subwatersheds can be further subdivided into smaller ones, each surrounding the smaller tributaries that flow to the larger channel, and so on down to the catchment level. Watersheds are natural ecological units, where soil, water, air, plants, and animals interact in a complex relationship. Mannington contains two HUC -11² watersheds – the Salem River above Route 540 and Salem River below Route 540. NJDEP has separated the watershed into these two areas and given them separate HUC-11 numbers because the Salem River watershed is so large.

The percentage of land that is within the Salem River watershed in Mannington is listed in the following table. See also **Map 6: Watersheds**, and **Map 5: Surface Water, Wetlands, and Vernal Pools**.

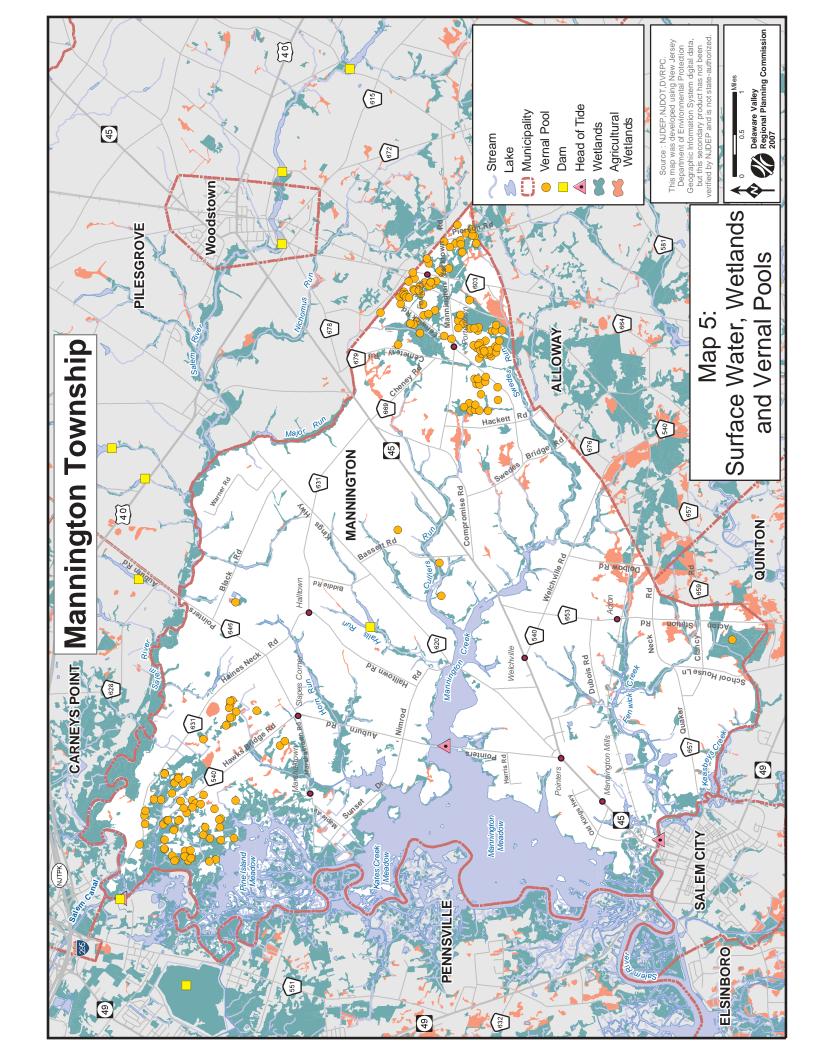
Table 6: Watersheds and Subwatersheds in Mannington

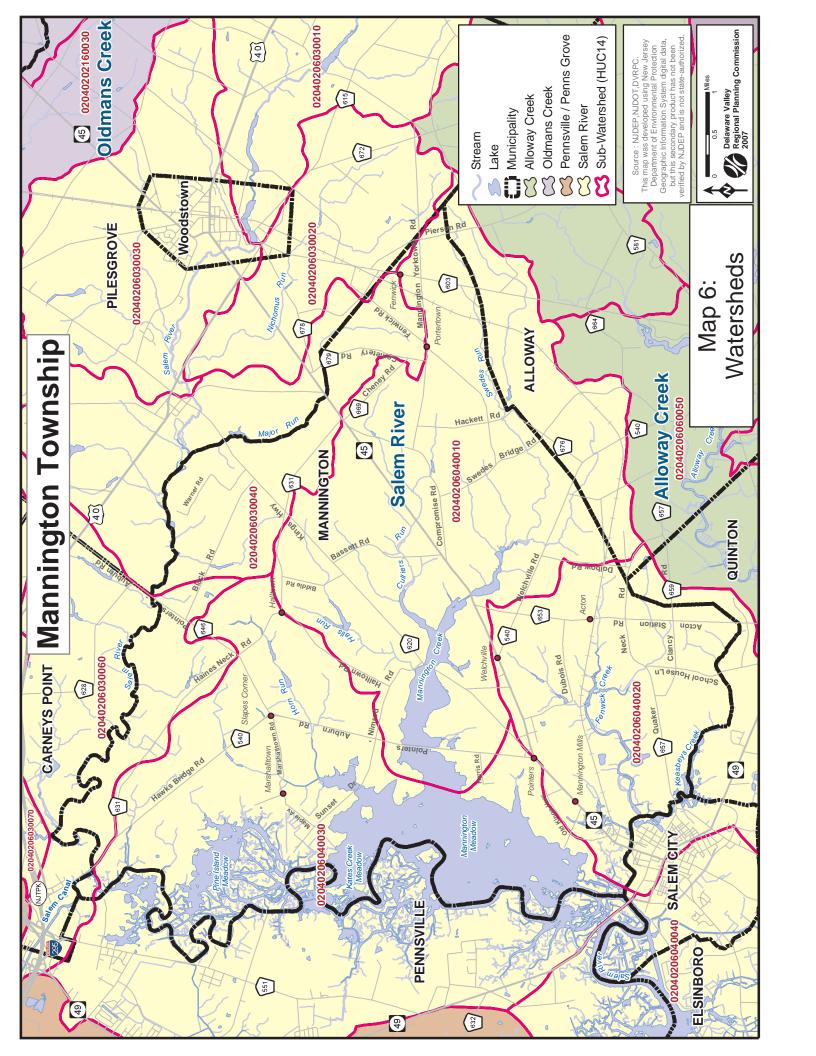
Watershed	USGS Watershed Code (HUC- 11 Number)	Stream Classification	Acreage within Municipality	% of Municipal Land	Subwatersheds (HUC-14 Numbers) within Mannington
Salem River	02040206030 02040206040	FW2-NT/SE1	24,446	100%	02040206030040 02040206030060 02040206040010 02040206040020 02040206040030

Source: NJDEP, Bureau of Geographic Information Systems

_

² "HUC" stands for Hydrological Unit Code, which is a numerical identification number given to every drainage system in the United States by the US Geological Survey. HUC-11 codes are the 11-digit numbers applied to a part of a drainage area that is approximately 40 square miles in size. HUC-11 areas are further subdivided into HUC-14 subwatersheds, with the identification number for each one having 14 digits.





Salem River Watershed

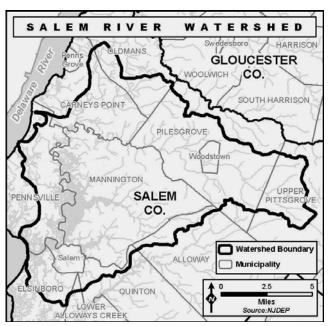
The Salem River watershed drains an area of 117 square miles, covering about one-third of Salem County, making it the largest watershed within the county. One hundred percent of the land in Mannington drains to the Salem River.

The Salem River flows 32 miles west from the area of Pole Tavern in Upper Pittsgrove Township, through Pilesgrove, to an extensive marshland in Carneys Point Township. From there a cut channel runs to the Delaware River just below Deepwater. This channel conveys water to the DuPont facility located on the Delaware River where the river water is used in industrial processing. DuPont holds the water rights to the Salem River through this channel. The river's flow originally turned south to become part of the large Mannington Meadow body of shallow water, which is also fed by smaller streams coming in from the east. A dam with no spillway now blocks movement of water between the channel and the meadow. From the meadow, which is tidal throughout its extent, water moves southward. Just above the City of Salem, it turns west and flows into the Delaware River just below the Supawna Meadows National Wildlife Refuge.

Major tributaries of the Salem River (considered as a whole) within Mannington include Mannington Creek, Major Run, and Fenwick Creek. Major Run starts in Mannington Township and forms part of the border between Pilesgrove and Mannington. Mannington Creek flows from the middle of the township into Mannington Meadow. Fenwick Creek is joined by Keasbeys Creek and then flows into the Salem River near Salem City. Keasbeys Creek forms

part of Mannington's border with Salem City and Quinton. Other streams in the Salem River watershed in Mannington are Swedes Run, Culliers Run, Halls Run, and Horn Run.

The Salem River watershed provides critical habitat for many rare, threatened, and endangered species, due to its extensive freshwater and tidal wetlands and marshes. Several wildlife management areas have been established by the state along the river and around the Mannington meadow, in addition to the very large federal Supawna Meadows National Wildlife Refuge near its mouth. Four of these state wildlife management areas are located in Mannington Township. The Mannington Marsh and surrounding lands are also designated as an Internationally Important Bird Area (see Appendix E: Mannington Meadows Important Bird Area).



Source: NJDEP, Bureau of Geographic Information Systems

Fig. 3: Map of the Salem River Watershed

Additionally, the National Park Service has designated 17 miles of the Salem River, from its mouth to its junction with Major Run, as part of the Nationwide Rivers Inventory (NRI),³ based on its remarkable scenic and recreational opportunities as well as outstanding habitat for fish and wildlife. The NRI is a register of river segments that potentially qualify as national wild, scenic or recreational river areas. See *Sources of Information*, p. 97, for the National Park Service/NRI website for more details.

Streams

About 110 stream miles cross Mannington Township. Of these, 81 miles are first order or second order (headwater) streams. That is, they are the initial sections of stream channels with no contributing tributaries (first order streams), or they are stream channels formed from only one branching section of tributaries above them (second order streams). The headwaters are where a stream is "born," and actually begins to flow.

Table 7: Mannington Township Streams

Stream Order	Miles
First Order Streams (smallest)	58.5
Second Order Streams	22.6
Third Order Streams	16.0
Fourth Order Streams	3.6
Fifth Order Streams	9.7
Total Stream Miles	110.3

Source: NJDEP, Bureau of Geographic Information Systems

Headwaters are of particular importance because they tend to contain a diversity of aquatic species and their condition affects downstream water quality. Because of their small size, they are highly susceptible to impairment by human activities on the land. First and second order streams are narrow and often shallow, and are characterized by relatively small base flows. This makes them subject to greater temperature fluctuations, especially when forested buffers on their banks are removed. They are also easily over-silted by sediment-laden runoff and their water quality can be rapidly degraded. In addition, first order streams are greatly affected by changes

in the local water table because they are fed by groundwater sources. Headwaters are important sites for the aquatic life that is at the base of the food chain, and often serve as spawning or nursery areas for fish.

Tidal flows bring Delaware River water into the streams twice a day. Tidal flows both help and hinder maintenance of good water quality in affected streams. The flood

³ It is a requirement that each federal agency, as part of its normal planning and environmental review processes, take care to avoid or mitigate adverse effects on rivers identified in the Nationwide Rivers Inventory. Further, all agencies are required to consult with the National Park Service prior to taking actions that could effectively foreclose wild, scenic or recreational status for rivers on the inventory.



Source: DVRPC

A tidal stream

(incoming) tide carries leaves and nutrients that are beneficial to aquatic organisms, but it also limits the regular flushing out of silt and pollutant-laden waters coming from upstream. Silt deposition within a stream tends to increase during flood tides, although deposition is also a function of stream shape, the presence of specific flow barriers, and the quantity of silt (the load) being carried by the stream. See **Map 5: Surface Water, Wetlands, and Vernal Pools**.

Lakes and Ponds

There are 139 acres of artificial ponds and small lakes in Mannington and no large lakes. All lakes in Mannington are classified as artificial waterbodies by NJDEP. Naturally occurring lakes and ponds do not exist in southern New Jersey. Artificial lakes and ponds are man-made impoundments of water that are one acre or larger, formed by damming. They are often used for irrigation and flood control. Artificial ponds and lakes may also be the result of an active extractive operation. See **Map 5: Surface Water, Wetlands, and Vernal Pools**.

Wetlands

Wetlands support unique communities that serve as natural water filters and as incubators for many beneficial species. The term "wetland" is applied to areas where water meets the soil surface and supports a particular biological community. The source of water for a wetland can be an estuary, river, stream, lake edge, or groundwater that rises close to the land surface. Under normal circumstances, wetlands are those areas that support a prevalence of defined wetland plants on a wetland soil. The US Fish & Wildlife Service designates all large vascular plants as wetland (hydric), non-wetland (non-hydric) or in-between (facultative). Wetland soils, also known as hydric soils, are areas where the land is saturated for at least seven consecutive days during the growing season.



Source: DVRPC

The American egret is a wading bird that feeds in both fresh and tidal wetlands

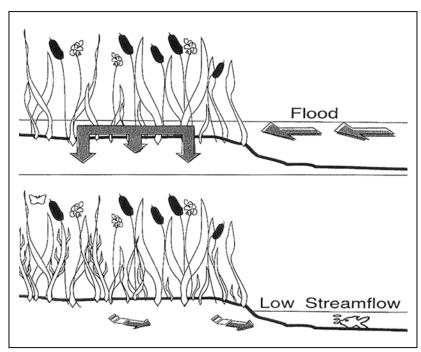
Wetlands are classified as either tidal or nontidal. Tidal wetlands can be either saline or freshwater. There are also special wetland categories to denote saturated areas that have been altered by human activities. For legal definitions of wetlands, ANJEC's publication *Freshwater Wetlands Protection in New Jersey*, listed in the **Sources of Information** section, is recommended.

New Jersey protects freshwater (interior) wetlands under the New Jersey Freshwater Wetlands Protection Act Rules: N.J.A.C. A 7:7A. The law also protects transition areas or "buffers" around freshwater wetlands. The New Jersey freshwater wetlands maps provide guidance on where wetlands are found in New Jersey, but they are not the final word. Only an official determination from DEP, called a "letter of interpretation," can determine for sure if there are freshwater wetlands on a property. An LOI verifies the presence, absence, or boundaries of freshwater wetlands and transition areas on a site. Activities permitted to occur within wetlands are very limited and permits are required for most of them. Additional information on wetlands

rules and permits is available through NJDEP and on its website under "land use." See *Sources of Information*, page 97.

Natural wetlands of all types in Mannington total 4,013 acres, of which 1,887 acres are forested wetlands, 1,451 acres are low-growing scrub/shrub or herbaceous wetlands, and 590 acres are tidal wetlands. The tidal wetlands are primarily located along Fenwick Creek and in Pine Island and Kate's Creek Meadows. See Map 5: Surface Water, Wetlands, and Vernal Pools.

Mannington also includes 84 acres of wetland areas that have been altered by human activities and no longer support typical wetland vegetation, or are not vegetated at all. These modified wetland areas do, however, show obvious signs of soil saturation and exist in areas shown to have hydric soils on US Soil Conservation Service soil surveys. Modified wetlands fall into categories defined by the *Anderson Land Use Classification* system, as follows: there are 13 acres of former agricultural wetlands, 15 acres of disturbed wetlands, 43 acres of wetland right-of-ways, and 14 acres of wetlands found in maintained greenspace or lawn. A more detailed description of all Mannington's wetland areas is found in the *Biological Resources* section, under "Wetlands," page 60.



Source: The Streams of Washington Township, with permission.

Figure 4. Wetlands.

Wetlands vegetation traps and holds flood waters, allowing it to percolate into the ground

Agricultural Wetlands

Agricultural wetlands occupy 465 acres of Mannington Township. These "quasi-wetlands" are found scattered as small sites primarily in the northwest and southeast portions of the township. These wetlands tend to border natural wetlands or streams. Agricultural wetlands are modified, former wetland areas that are under cultivation. These areas still exhibit evidence of soil

saturation in aerial infrared photo surveys, but they do not support natural wetland vegetation. See Map 5: Surface Water, Wetlands, and Vernal Pools.

As long as agricultural wetland areas remain in agricultural use, they are exempt from New Jersey's Freshwater Wetlands Rules *N.J.A.C.* 7:7A. However, if an agricultural area is removed from agricultural production for more than five years, any wetlands located within that area lose their exempt status. Also, according to *N.J.A.C.* 7:7A-2.8(b)2, "the exemptions apply only as long as the area is used for the exempted activity." Therefore, if the area is used for anything other than farming, the exemption no longer applies.

In addition, if hydric soils are present, certain activities on drained farmland may be regulated by the state of New Jersey. While the Freshwater Wetlands Protection Rules set forth several specific farming, ranching, and silviculture exemptions, those exemptions are subject to another limitation:

If an area with hydric soils has been drained for farming purposes through the use of drainage structures such as tiles or ditches, the Department shall presume that the area has wetlands hydrology for the purpose of identifying a freshwater wetland under N.J.A.C. 7:7A-2.3. To rebut this presumption of wetlands hydrology, all drainage structures shall be removed or completely disabled and the area shall be left undisturbed for at least one normal rainfall year, after which the presence or absence of wetlands hydrology shall be determined through use of technical criteria, field indicators, and other information, in accordance with the 1989 Federal manual. [7:7A-2.8(b)5]

Historically, Salem County farmers employed several methods to drain land, including the use of tile drains. Tile drains still exist, and function, in the area.

The Natural Resources Conservation Service sponsors the Wetlands Reserve Program (www.nrcs.usda.gov/programs/wrp), a voluntary program that offers landowners an opportunity to receive payments for restoring and protecting wetlands on their property, including agricultural wetlands. Restoring agricultural wetlands requires removing them from agricultural use and restoring them to their natural state. This program provides technical and financial assistance to eligible landowners who can enroll eligible lands through permanent easements, 30-year easements, or restoration cost-share agreements. See **Appendix D: Federal and State Conservation Programs for Farmers**, for additional information.

Vernal Pools

Vernal pools are bodies of water that appear following snowmelt and during spring rains, but that disappear or are dry during the rest of the year. They are highly important sites for certain rare species of frogs and salamanders, called obligate breeders. Obligate breeders will only breed in vernal pools, because the pool's impermanence prevents residence by predators who would consume the eggs and young. Vernal pools also provide habitat for amphibians and reptiles that may breed in them but not exclusively (facultative breeders), or may use the pools at some point in their life cycles.

Vernal pools are so intermittent that their existence as wetlands has frequently not been recognized. Consequently, many of them have disappeared from the landscape, or have been substantially damaged. This, in turn, is a principal cause of the decline of their obligate amphibian species.

The New Jersey Division of Fish and Wildlife has been conducting a Vernal Pool Survey project since 2001, to identify, map, and certify vernal ponds throughout the state. Once a vernal pond is certified, regulations require that a 75-foot buffer be maintained around the pond. NJDEP's Division of Land Use Regulation oversees this designation and restricts development around vernal ponds by denying construction permits. Local municipalities can provide additional protection by instituting restrictive zoning or negotiating conservation easements on the land surrounding the pond.

The state has identified an outstanding number of possible vernal pools within Mannington – 164 in all. These pools are concentrated mainly in the northwest and eastern corners of the township. Surveys of each pool are planned in order to determine what species are present and, indeed, if the pool is still in existence as a natural habitat. A certified vernal pool is defined as one that occurs in a confined basin without a permanently flowing outlet, has habitat documented for one obligate or two facultative herptile species, maintains ponded water for at least two continuous months between March and September, and is free of fish populations throughout the year. Of the 164 listed pools, 21 have been visited and confirmed as vernal, although they have not been surveyed to determine if they qualify for certification. See Map 5: Surface Water, Wetlands, and Vernal Pools and Appendix A: Possible Vernal Pools in Mannington Township, Salem County where the pools are listed, along with their Geographic Positioning System coordinates.



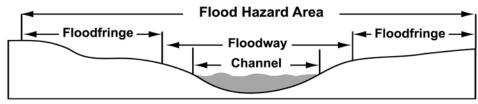
Photo by Nathaniel Culver

A green frog

Floodplains

Areas naturally subject to flooding are called floodplains, or flood hazard areas. Floodplains encompass a floodway, which is the portion of a floodplain subject to high velocities of moving water, and the adjacent flood fringe, which helps to hold and carry excess water during overflow of the normal stream channel. The 100-year floodplain is defined as the land area that will be inundated by the overflow of water resulting from a 100-year flood (a flood that has a 1 percent chance of occurring in any given year).

Although the terms "flood hazard area" and "100-year floodplain" denote similar concepts, NJDEP defines them in slightly different ways. New Jersey's regulations define the flood hazard area as the area inundated by a flood resulting from the 100-year discharge increased by 25 percent. This type of flood is called the "flood hazard area design flood" and it is the flood regulated by NJDEP.



Source: The Streams of Washington Township, with permission

Figure 5: Parts of a Flood Hazard Area

Floodplains require protection in order to prevent loss to residents, especially within the boundaries of the floodway. Equally important is the preservation of the environmentally sensitive aquatic communities that exist in floodplains. These communities are often the first link in the food chain of the aquatic ecosystem. In addition, floodplains serve the function of removing and mitigating various pollutants, through the uptake by their vegetation of excess chemical loads in the water and by the filtering of sediments generally. All efforts to keep development out of floodplains will help to preserve the flood-carrying capacity of streams and their water quality.

In New Jersey and throughout the country, building in areas subject to flooding is regulated to protect lives, property, and the environment. New Jersey regulates construction in the flood hazard area under the Flood Hazard Area Control Act, N.J.S.A. 58:16A-50 et seq., and its implementing rules at N.J.A.C. 7:13. Activities that are proposed to occur in a flood hazard area will require issuance of a stream encroachment permit or a letter of non-applicability from the NJDEP. Additional information on floodplain activities is available from NJDEP and from its website under "Land use." See *Sources of Information*, page 97.

New Jersey's flood hazard area maps are not available in digital form. Consequently, it is only possible to approximate the spatial extent of the flood hazard area in Mannington by using the Federal Emergency Management Agency's (FEMA's) 100-year floodplain maps. FEMA's maps show that 8,083 acres or 33 percent of the township's land area falls within the 100-year

floodplain. Presumably, the flood hazard area would be slightly larger. ⁴ Mannington's floodplain areas are located along most water bodies, particularly along Fenwick Creek and in the northwestern section of the township by the Salem River. Smaller streams may periodically flood, but the Federal Emergency Management Agency and NJDEP have not delineated these floodplains because the risk to property and human health is usually minor. See **Map 7: Flood Hazard Areas and Steep Slopes**.

Table 8: Flood Hazard Area Acreage

Category	Acres
100-year floodplain	8,083

Source: Federal Emergency Management Agency (FEMA)

Tidelands

Part of Mannington Township falls within the boundaries of the Coastal Areas Facilities Review Act (CAFRA), which is one of the legislative acts (NJSA 13:19-1 *et seq.*), along with the Wetlands Act of 1970, the Waterfront Development Law of 1914, and the common law Public Trust Doctrine concerning riparian lands, that authorize New Jersey's coastal management program. The program guides development along New Jersey's tidal coastline, including oceanfront, bayshore, and the tidal Delaware River. Most construction in the coastal zone requires a permit under one or more of the laws listed above. See Map 7: Flood hazard Areas, CAFRA Boundary, and Steep Slopes for a depiction of the CAFRA area.

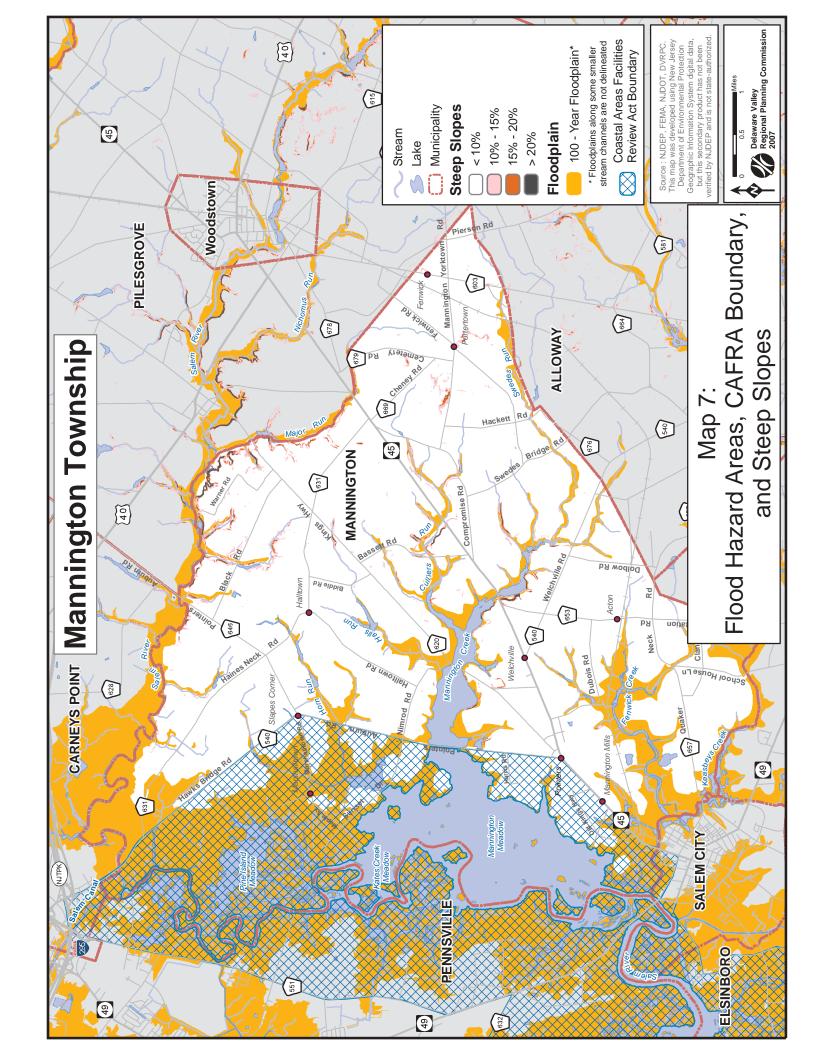
CAFRA gives the NJDEP review power over the placement and construction of coastal area facilities including manufacturing plants, power stations, landfills, highways, housing developments over 24 units, and other large projects. The Wetlands Act of 1970 regulates activities on coastal lands that are located at or below high water that would alter or pollute those areas and applies to virtually any coastal wetlands project, including all dredging, filling or excavation, maintenance or construction of structures, harvesting natural products, diversion/use of water, application of pesticides, and alteration of marsh contours. The Waterfront Development Law applies to tidal waterways and adjacent upland outside the CAFRA area but does not apply in Mannington Township because all its tidal waters are within the CAFRA area. Any application for a Waterfront Development Permit requires legal proof of the right to use the riparian land, under the "Public Trust Doctrine." Any construction must also meet municipal requirements.

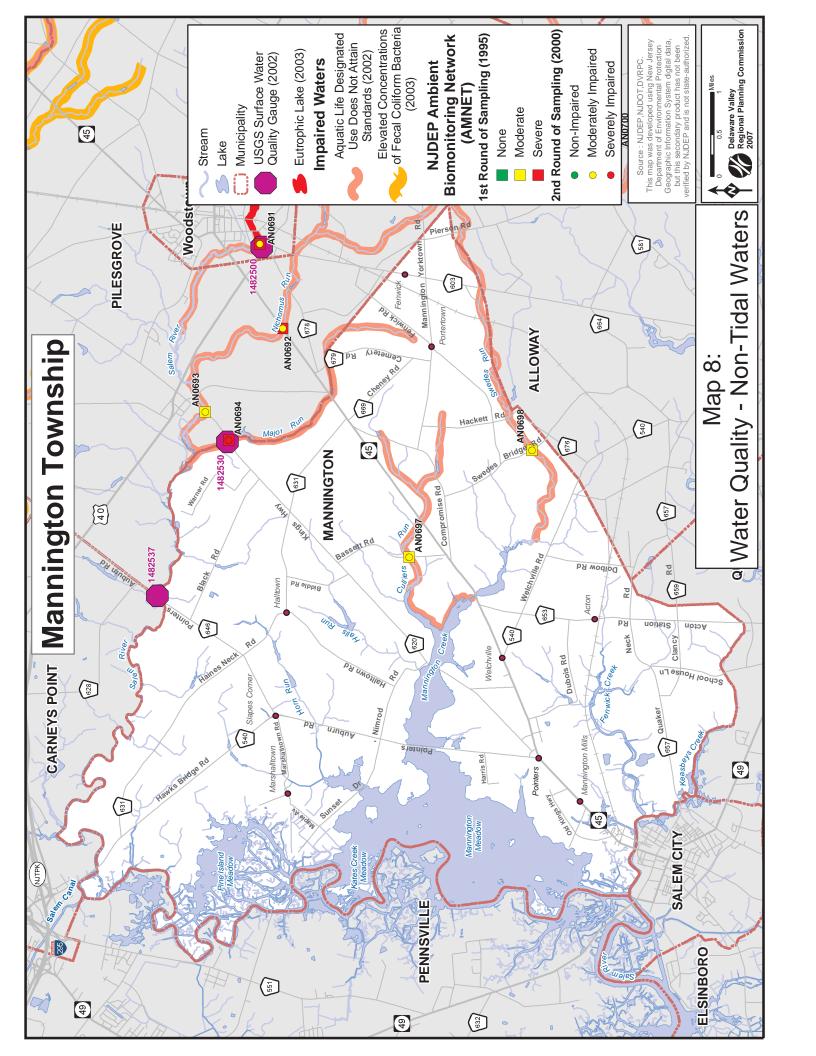
Surface Water Quality

Water quality standards are established by federal and state governments to ensure that water is suitable for its intended use. The federal Clean Water Act (P.L. 95-217) requires that wherever possible water-quality standards provide water suitable for fish, shellfish, and wildlife to thrive and reproduce and for people to swim and boat.

_

⁴ Site plan and subdivision applications require detailed engineering studies that depict the boundaries of the flood hazard area at a large scale.





All waterbodies in New Jersey are classified by NJDEP as either freshwater (FW), pinelands water (PL), saline estuarine water (SE) or saline coastal water (SC). Freshwater is further broken down into freshwater that originates and is wholly within federal or state parks, forests, or fish and wildlife lands (FW1) and all other freshwater (FW2). The water quality for each of these groups must be able to support designated uses that are assigned to each waterbody classification (see *Surface Water Quality Standards N.J.A.C.* 7:9B-1.12). In addition to being classified as FW1 and FW2, fresh waterbodies are classified as trout-producing (TP), trout-maintaining (TM) or nontrout waters (NT). Each of these classifications may also be subject to different water quality standards.

The one major river in Mannington, the Salem River, is classified as FW2–NT/SE, which means that it is both a freshwater and an estuarine stream that is not trout producing or trout maintaining. The Salem River is freshwater from its headwaters to a location downstream past the head of tide. From these points seaward, the river is estuarine water.

Tributary streams that are not explicitly classified by the NJDEP take the classification of the river into which they flow. All streams in Mannington are tributaries of the Salem River and are not classified by the NJDEP. Therefore, tributary streams in Mannington are either FW2-NT or FW2-NT/SE1 waters, depending on whether or not the section they meet is estuarine.

Table 9: Water Quality Classifications of Streams in Mannington

Streams	Classification
Salem River	FW 2 – NT/SE1

Source: NJDEP, Surface Water Quality Standards, N.J.A.C. 7:9b;

According to NJDEP rules, FW2-NT waters must provide for (1) the maintenance, migration and propagation of the natural and established biota; (2) primary and secondary contact recreation (i.e., swimming and fishing/boating); (3) industrial and agricultural water supply; (4) public potable water supply after conventional filtration and disinfection; and (5) any other reasonable uses.

The determination of whether or not water quality is sufficient to meet a waterbody's designated use(s) is based on numerous surface water quality parameters. Some examples of surface water quality parameters include fecal coliform, dissolved oxygen, pH, phosphorous, and toxic substances. NJDEP also evaluates water quality by examining the health of aquatic life in a stream.

NJDEP operates two water-quality monitoring networks. In cooperation with US Geological Survey (USGS), it runs the *Ambient Surface Water Monitoring Network (ASWM*). This network contains 115 stations that monitor for nutrients (i.e., phosphorous and nitrogen), bacteria, dissolved oxygen, metals, sediments, chemicals, and other parameters.

The second water quality monitoring system is the *Ambient Biomonitoring Network (AMNET)*, which is administered solely by NJDEP. It evaluates the health of aquatic life as a biological indicator of water quality.⁵ This network includes 820 monitoring stations located throughout the state. Each station is sampled once every five years. The first round of sampling for all stations took place between 1992 and 1996 and a second round occurred between 1997 and 2001.

39

⁵ More specifically, AMNET monitors the diversity of communities of small bottom-dwelling aquatic organisms.

Ambient Surface Water Monitoring (ASWM) network

The USGS/NJDEP Ambient Surface Water Monitoring (ASWM) network operates sites near Mannington on the Salem River and Major Run. Across the Mannington border in Pilesgrove, water quality in Major Run is monitored at Sharptown. Salem River water quality is monitored at Woodstown and at Courses Landing in Carneys Point. These sites are tested for a range of elements, including dissolved oxygen, pH, ammonia, nitrogen, and phosphorous. The results of these samples are summarized in **Table 10: New Jersey ASWM Sampling Locations for Mannington Waterways**, and the station locations are depicted on **Map 8: Water Quality – Nontidal Waters.** This map reflects conditions on freshwater, nontidal streams and the reporting methodology used through 2005. See the section below on *New Jersey's Integrated Water Quality Monitoring and Assessment Report* for information on 2006 reporting.

Ambient Biomonitoring Network (AMNET)

There are three AMNET sites that assess aquatic life within Mannington and an additional two sites that are upstream of the township on the Salem River. These five AMNET sites are listed in *Table 11: New Jersey AMNET Sampling Locations for Mannington Waterways* and are also depicted on Map 8: Water Quality – Nontidal Waters.

NJDEP first sampled the Major Run AMNET site in August of 1995 and the Culliers Run tributary and Swedes Run sites in September of 1995. The Mill Street and Kings Highway sites outside of Mannington on the Salem River were sampled in August of 1995. Five years later the five sites were sampled again. Each AMNET site was tested for one water quality parameter — the diversity of the aquatic communities at that site. Specifically, the benthic (bottom-dwelling) macroinvertebrates (insects, worms, mollusks, and crustaceans that are large enough to be seen by the naked eye) are collected. The numbers and types of species present are directly related to water quality. More sensitive species disappear first, as the pollution level increases, followed by moderately sensitive species. As these species "drop out," the diversity of the community drops as well.

In the 1995 (first round) sampling:

One of the three sites in Mannington had impairment scores that put it into the range of "severely impaired" for aquatic life support. The other two sites were ranked as "moderately impaired." One of the two Salem River sites was severely impaired, the other was only moderately impaired.

In the 2000 (second round) sampling:

The severely impaired site in Mannington scored even lower in 2000 and thus maintained a severely impaired status. The two previously moderately impaired sites scored at the same level of moderate impairment as in 1995. The moderately impaired Salem River site remained at the same level of impairment, while the severely impaired site improved in water quality and moved up to a moderately impaired ranking.

No further sampling since the 2000 – 2001 round has occurred in the Mannington Township area.

Other Monitoring

Certain fish may contain toxic chemicals, such as PCBs, dioxins, or mercury, which accumulate in water and aquatic life. Chemical contaminants such as dioxin and PCBs are classified by the U.S. Environmental Protection Agency as probably cancer-causing substances in humans. Elevated levels of mercury can pose health risks to the human nervous system. Infants, children, pregnant women, nursing mothers, and women of childbearing age are considered to be at higher risk from contaminants in fish than other members of the general public.

Since 1982, NJDEP has been catching fish at numerous sampling stations throughout the state and testing for contaminant levels, adopting advisories to guide residents on safe consumption practices. For example, for all tributaries of the Delaware River between the Pennsylvania – Delaware border and the C and D Canal in Delaware, there is an advisory to eat American eel only once a year. This would apply to Mannington Meadows and its tributary streams.

Some special monitoring by NJDEP includes the 303(d) Evaluation Monitoring, also called 303(d) Reconnaissance Monitoring, which was initiated in 1998 to provide high quality, current data regarding concentrations of total recoverable and dissolved metals in waterbodies included on the 1998 303(d) List for metals. This monitoring effort is also conducted cooperatively by the NJDEP and USGS.

Table 10: New Jersey ASWM Sampling Locations for Mannington Waterways

Site ID	Station Name/Waterbody	Municipality	Parameters Tested	Data Source	2004 Impairment Status	2006 Impairment Status
1482530	Major Run at Sharptown	Pilesgrove	Phosphorus , Fecal Coliform	NJDEP/USGS Data	Impaired	Delisted– Fecal Coliform TMDL approved; Impaired for Phosphorus
01482530	Major Run at Sharptown	Pilesgrove	Temperature, Dissolved Oxygen, pH, Nitrate, Dissolved Solids, Total Suspended Solids, Unionized Ammonia	NJDEP/USGS Data	Attaining	Impaired for Temperature & Total Suspended Solids
01482537	Salem River at Courses Landing [Rte 646]	Carneys Point	Fecal Coliform	NJDEP/USGS Data	Impaired	Delisted - TMDL
01482537	Salem River at Courses Landing [Rte 646]	Carneys Point	Phosphorus, Temperature, Dissolved Oxygen	NJDEP/USGS Data	Impaired	Delisted
01482500	Salem River at Woodstown	Woodstown	Fecal Coliform	NJDEP/USGS Data	Impaired	Delisted - TMDL
01482500	Salem River at Woodstown	Woodstown	Phosphorus	NJDEP/USGS Data	Impaired	Impaired - Phosphorus
01482500	Salem River at Woodstown	Woodstown	Temperature, pH, Dissolved Oxygen, Nitrate, Dissolved Solids, Total Suspended Solids, Unionized Ammonia	NJDEP/USGS Data	Attaining	Impaired – pH

Source: NJDEP, Bureau of Freshwater and Biological Monitoring

Table 11: New Jersey AMNET Sampling Locations Mannington Waterways

Site ID	Station Name/Waterbody	Municipality	Parameters Tested	1995 NJ Impairment Score	2000 NJ Impairment Score	2004 Impairment Status	2006 Impairment Status
AN0691	Salem River at Mill Street	Pilesgrove	Benthic Macroinvertebrates	6	15	Insufficient Data	Insufficient Data
AN0693	Salem River at Kings Highway	Pilesgrove	Benthic Macroinvertebrates	12	12	Impaired	Delisted
AN0694	Major Run at Pointers-Sharptown Road	Mannington	Benthic Macroinvertebrates	6	0	Impaired	Delisted
AN0697	Unnamed Tributary to Culliers Run at Basset Road	Mannington	Benthic Macroinvertebrates	12	12	Insufficient Data	Insufficient Data
AN0698	Swedes Run at Swedes Bridge Road	Mannington	Benthic Macroinvertebrates	15	15	Insufficient Data	Insufficient Data

Source: NJDEP, Bureau of Freshwater and Biological Monitoring

NJ Impairment Score	Biological Assessment
0-6	Severely Impaired
9-21	Moderately Impaired
24-30	Non-impaired

New Jersey's Integrated Water Quality Monitoring and Assessment Report

The Federal Clean Water Act under Section 303(d) requires states to identify "Impaired Waters" where specific designated uses are not fully supported. Accordingly, in 2002, 2004, and again in 2006, NJDEP compiled the *Integrated Water Quality Monitoring and Assessment Report* (www.state.nj.us/dep/wmm/sgwqt), which included as Sublist "4" and Sublist "5" those waters that are determined to be impaired. Other lists in the report included waterways that are attaining standards (Sublist "1") or where additional data is needed to determine their status (Sublists "2" and "3").

In the 2002 and 2004 Integrated List of Waterbodies, the ASWM station on Salem River in Woodstown was listed on sublists 4 and 5 as impaired for two parameters: fecal coliform and phosphorous, respectively. The ASWM station on Major Run in Pilesgrove was listed on Sublist 5 for both phosphorous and fecal coliform. Both stations were on Sublist 1 (fully attaining or nonimpaired) for temperature, dissolved oxygen, pH, nitrate, dissolved solids, total suspended solids and ammonia. The Salem River station at Courses Landing was listed on Sublist 4 for fecal coliform and Sublist 5 for phosphorus, temperature, and dissolved oxygen.

Also in the 2002 and 2004 Integrated List of Waterbodies, all three AMNET stations in Mannington were severely or moderately impaired for aquatic life, but only one of these stations—Major Run at Sharptown Road – was placed on Sublist 5 in the 2004 Integrated List. The other two stations were placed on Sublist 3 because there was "insufficient data" to list them as either impaired or nonimpaired with any certainty. These were the Swedes Run site and the site on the unnamed tributary of Culliers Run. The two AMNET sites on the Salem River in

Pilesgrove were moderately impaired for aquatic life in the 2000 round of testing and the 2004 Integrated List of Waterbodies listed one of these – Salem River Mill Street station – as impaired on Sublist 5. The other station – Kings Highway – was listed on Sublist 3 because of insufficient data.

In 2006, NJDEP rearranged its listings of waterbodies so as to report, on a subwatershed basis, the attainment of water quality standards required for achieving designated uses, rather than reporting stream segment impairments connected to particular sampling sites. Many HUC-14 subwatersheds have more than one monitoring station within them. Assessment of each subwatershed for attainment will be based on a suite of parameters rather than listing by individual parameter. Subwatershed evaluation will, therefore, be more comprehensive and consistent over time. It also allows for changes in the location of sampling stations. The 2006 Integrated List was issued in early 2007. A revised map has not yet been issued.

Table 12: 2006 Integrated List of Waterbodies by Subwatershed, Mannington Township

Table 12. 2000 Integrated 2.50 of Water Source of Sub-Water Shedy (12. 12. 12. 12. 12. 12. 12. 12. 12. 12.								
Assessment Unit ID (Subwatershed)	Assessment Unit Name	Aquatic Life (general)	Primary Contact Recreation	Secondary Contact Recreation	Drinking Water Supply	Agricul. Water Supply	Industr. Water Supply	Fish Consump tion
02040206 030040-01	Salem R (from Courses Landing [Rte 646] to County Home Rd)	Sublist 5	Sublist 4A	Sublist 4A	Sublist 2	Sublist 2	Sublist 2	Sublist 3
02040206 030060-01	Salem R (from the Canal dam to Courses Lndg [Rte 646])	Sublist 5	Sublist 4A	Sublist 3	Sublist 3	Sublist 3	Sublist 3	Sublist 3
020402060 40010-01	Mannington Creek	Sublist 3	Sublist 3	Sublist 3	Sublist 3	Sublist 3	Sublist 3	Sublist 3
02040206 040020-01	Fenwick Creek / Keasbeys Creek	Sublist 3	Sublist 3	Sublist 3	Sublist 3	Sublist 3	Sublist 3	Sublist 5
02040206 040030-01	Salem R (Fenwick Ck to the Canal dam [= Mannington Meadows])	Sublist 2	Sublist 3	Sublist 3	Sublist 3	Sublist 3	Sublist 3	Sublist 5

Source: NJDEP, Bureau of Freshwater and Biological Monitoring

Key to Integrated Report Sublists

There is sufficient data to assess all applicable designated uses for the waterbody and the assessment indicates
full attainment for all designated uses.
Waterbodies are placed on this Sublist when an assessment for an individual designated use is complete and
results for that assessment indicate full attainment but other designated uses are unassessed, assessed as
non-attaining or have an approved TMDL. When all designated uses are assessed as fully attaining, these
waterbodies will be moved to Sublist 1.
Waterbodies are placed on this Sublist when the designated use assessment indicated insufficient or no data
to assess the designated use.
Waterbodies are placed on this Sublist when the designated use is non-attained and the impairment is not
caused by a pollutant.
Designated use assessment is complete and results for the assessment indicate non-attainment .

According to NJDEP, for non-attaining subwatersheds, the individual pollutants causing the non-attainment of the designated uses will be identified on the "303(d) List of Impaired Waterbodies by Parameter with Ranking." The pollutant will be listed if known, or "pollutant unknown" or "toxic unknown" will be used when the pollutant is not known. The table below, *Table 13*, lists those parameters for impaired subwatersheds within Mannington Township in the 2006 Integrated List of Impaired Waterbodies.

Table 13: New Jersey's 303(d) List of Impaired Waters with Priority Ranking, December 2006

Assessment Unit ID (subwatershed)	Assessment Unit Name	Parameter	Ranking
	Salem R (Courses Landing [Rte 646] to	Phosphorus	Medium
02040206030040-01	County Home Rd [near Rte 45])	Temperature	Low
	County Home Ru [near Rie 45])	Total Suspended Solids	Low
02040206030060-01	Salem R (Canal dam to Courses Lndg	Phosphorus	Medium
02040200030000-01	[to Rte 646 = upstream from dam])	Temperature	Low
02040206040020-01	Fenwick Creek / Keasbeys Creek	Dioxin	Medium
02040200040020-01	reliwick Cleek / Reasbeys Cleek	PCBs	Medium
02040206040030-01	Salem R (Fenwick Ck to Canal dam	Dioxin	Medium
02040200040030-01	[= Mannington Meadows])	PCBs	Medium

Source: NJDEP, Bureau of Freshwater and Biological Monitoring

In summary, the following waters in and around Mannington are impaired as follows:

For fecal coliform.

- Major Run at Sharptown (Kings Highway), Pilesgrove Township
- Salem River at Courses Landing (Pointer-Auburn Road), Carneys Point Township
- Salem River at Woodstown

Because a fecal coliform TMDL has been approved, these waters have been "delisted" (removed) from the impaired waters list. See the description of a Total Maximum Daily Load (TMDL) that follows this section.

For phosphorus

- Major Run at Sharptown (Kings Highway), Pilesgrove Township
- Salem River at Woodstown

The Salem River at Courses Landing has been "delisted" for phosphorus. The reason for this is not clear. Eight possible reasons for delisting are given in the 2006 Integrated List.

For temperature and total suspended solids

• Major Run at Sharptown

For aquatic life:

- Major Run for the length of the stream
- Sections of the Salem River north of and at the Mannington-Pilesgrove border
- The entire length of Swedes Run
- An unnamed tributary of Culliers Run

In the 2004 Integrated List, the above stream segments were listed as impaired for aquatic life. Although they were all delisted in 2006, due to new methods of monitoring, the

subwatersheds into which they fall are included there. All of Major Run and the Salem River from Route 45 to where the canal begins near Hawks Bridge Road (two subwatersheds) are listed as impaired for aquatic life. Other subwatersheds in Mannington are shown as having "insufficient data."

Knowing the actual condition of streams and stream banks, and planning for their improvement, requires fuller surveys and more frequent monitoring than the state can provide. The state only monitors main channels and only does biological assessments on a five-year cycle. Stream surveys by local organizations are much needed, along with regular monitoring of water quality on all of a community's waterways.

Total Maximum Daily Loads

For impaired waters (waters on Sublist 5), the state is required to establish total maximum daily loads (TMDLs). A TMDL quantifies the amount of a pollutant a waterbody can assimilate (its loading capacity) without violating water quality standards. A TMDL's purpose is to initiate a management approach or restoration plan based on identifying the sources of a pollutant and determining the percent reductions of the pollutant that must be achieved by each source of the pollutant. These sources can be point sources such as sewage treatment plants or nonpoint sources such as runoff from various types of residential, commercial, or agricultural lands.

Two TMDLs have been either approved or proposed for Mannington waters. In September 2003, a TMDL for fecal coliform was approved for the Salem River segment that forms Mannington's northern boundary with Pilesgrove and Carneys Point. In May 2005 a TMDL for fecal coliform was proposed for Major Run, the tributary to the Salem River that begins in Mannington and forms the border between Mannington and Pilesgrove townships.

See Appendix B: Total Maximum Daily Loads Supplementary Information for details of the TMDLs.

Implementation of the TMDLs will involve substantial

reductions in the amount of these pollutants from each known source. Some further analysis is necessary to determine sources more precisely, in the case of the fecal coliform impairments. However, in general, implementation relies on actions mandated by the Municipal Stormwater Management program, including the ordinances required to be adopted by municipalities under that permit, and on voluntary improvements to land and runoff management in agricultural areas. A list of U.S. Department of Agriculture and New Jersey programs that provide funding and technical assistance on relevant projects for farm landowners is included in **Appendix D: Federal and State Conservation Programs for Farmers**.

Causes of Water Quality Impairments

Stormwater Runoff

Stormwater runoff and other nonpoint source pollution (pollution coming from a wide variety of sources rather than from a single point such as a discharge pipe) have the largest effect on the water quality and channel health of streams in Mannington. These sources are also the most

difficult to identify and remediate because they are diffuse, widespread, and cumulative in their effect. Most nonpoint source pollution in the Salem River watershed is known to derive from stormwater drainage off paved surfaces such as streets, commercial/industrial areas, and residential sites (with and without detention basins), and from agricultural fields that lack adequate vegetative buffers. Some of this runoff comes to the water- ways from similar sources in upstream townships, including runoff from agricultural land uses and from animal husbandry practices. Some of it derives from Mannington land uses. Specifically, the agricultural land uses in Mannington may contribute significant silt-laden runoff to the area's streams.



Photo by Nicholas Culver

Cows in a farm pond

In March 2003 the NJDEP issued a new Stormwater Management Rule, as required by the US Environmental Protection Agency's Phase II Stormwater Management Program for Municipal Separate Stormwater Sewer Systems (MS4). The rule lays out guidance and requirements for management of and education about stormwater at the local level. It applies to all towns in New Jersey, all county road departments, and all public institutional facilities on large sites (such as hospitals and colleges). Beginning in 2004, every municipality was required to obtain a New Jersey Pollution Discharge Elimination System (NJPDES) general permit for the stormwater system, and its discharges, within municipal borders, and to comply over a five year period.

The volume of runoff that is carried to a stream also impacts stream channel condition. Increased volume usually results from increased impervious surface within a subwatershed. Although impervious surface coverage in Mannington is currently minimal, township development will cause an increased level of impervious surfaces. As an area becomes developed, more stormwater is directed to the streams from neighborhood storm drains, residential and commercial stormwater facilities, and road drainage. In general, scientists have found that levels of impervious cover of 10 percent or more within a subwatershed are directly linked to increased stormwater runoff, enlargement of stream channels, increased stream bank erosion, lower dry weather flows, higher stream temperatures, lower water quality, and declines in aquatic wildlife diversity. When impervious cover reaches 25 percent to 30 percent, streams can become severely degraded.

Stormwater Management Statewide Basic Requirements Tier B* Towns (Mannington)

- 1. Control post-construction stormwater management in new development and redevelopment through:
 - Adoption of a stormwater management plan in accordance with N.J.A.C. 7:8.
 - Adoption and implementation of a stormwater control ordinance in accordance with N.J.A.C. 7:8. This ordinance requires retention on site of 100% of preconstruction recharge, and use of low-impact design in stormwater facilities, among other features.
 - Ensuring compliance with Residential Site Improvement Standards for stormwater management. The RSIS is currently being revised to incorporate the low-impact design and other requirements of the stormwater control ordinance.
 - Ensuring long-term operation and maintenance of Best Management Practices on municipal property.
 - Requiring that new storm drain inlets meet new design standards.

2. Conduct local public education:

- Distribute educational information (about stormwater requirements, nonpoint source pollution, and stewardship) annually to residents and businesses and conduct a yearly "event" (such as a booth with these messages at a community day).
- Have all municipal storm drain inlets labeled with some type of "don't dump" message.
- Distribute information annually regarding fertilizer/pesticide application, storage, disposal, and landscaping alternatives and regarding proper identification, handling, and disposal of wastes including pet waste and litter
- Adopt specific ordinances to control waste disposal and other nonpoint sources.

Inadequate Stream Buffers

The stream buffer is the region immediately beyond the banks of a stream that serves to limit the entrance of sediment, pollutants, and nutrients into the stream itself. Stream buffers are quite effective at filtering substances washing off the land. The vegetation of the buffer traps sediment and can actually utilize (uptake) a percentage of the nutrients flowing from lawns and farm fields. When forested, a stream buffer promotes bank stability and serves as a major control of water temperature. The buffer region also serves as a green corridor, a greenway, for wildlife to move between larger forested habitat areas. Residents can utilize these greenways for recreation with the addition of trails, bikeways, and access points to water for fishing and canoe/kayak launching.

The importance of a healthy, intact buffer zone (also referred to as a "riparian corridor") has been well documented scientifically over the past 20 years, especially for headwater streams. There is less agreement and much continuing research on the appropriate minimum width of a buffer. In literature on this issue, a recommended minimum buffer width of 100 feet is most common, with differing activities permitted in each of three zones within the buffer. Buffers of up to 300 feet are recommended for wildlife corridors and potential passive recreational use, such as walking trails.

^{*} Tier B municipalities are communities with lower population levels and densities. They have fewer stormwater requirements imposed on them. See the NJDEP Stormwater website www.njstormwater.org for more information.

The New Jersey Freshwater Wetlands Protection Act incorporates buffer requirements into its wetland protection regulations. The width of the "transition zone" extending beyond a wetland is determined by the value of the wetland, based on its current use and on the documented presence/absence of threatened or endangered species. Municipalities may not establish buffers on wetlands that exceed those required by the state statute. However, the municipality can make certain that those limits are accurate through its review of the wetlands delineation process, and it can also monitor use of the land within the transition area and take action against encroachments.

Restoration of stream buffers on agricultural lands is supported by various programs of the US Department of Agriculture and the New Jersey Department of Agriculture, such as the Conservation Reserve Program (CRP), administered by the USDA's Farm Service Agency (FSA), and the New Jersey version of this program which is labeled as CREP. This program is designed to help farmers reduce impairments from agricultural water runoff sources in an effort to improve water quality. The program compensates farming landowners for the loss of land being converted to a buffer or other habitat. It also funds or directly creates new buffers where they are absent. Programs such as the Environmental Quality Incentive Program (EQIP), administered by the Natural Resources Conservation Service (NRCS) of USDA, encourage the "due care" management of agricultural lands, involving the proper levels of fertilizer and pesticide applications to farmland. It funds up to 75 percent of the costs of eligible conservation practices. These are all programs in which individual landowners volunteer to take part. See **Appendix D: Federal and State Conservation Programs for Farmers** for a listing of these programs. The New Jersey Audubon Society's stewardship program provides direct assistance to farmers in the Mannington Meadows area who are interested in investigating or applying for these programs.



Photo by Brian Marsh

An example of a good wooded buffer along the water's edge

Point Sources of Pollution

Point sources of pollution, which come from a single source or "point" such as an industrial pipe discharge, are regulated by NJDEP through the New Jersey Pollution Discharge Elimination System (NJPDES). New Jersey created NJPDES in response to the Federal Clean Water Act of 1972, which mandated that each state develop water quality standards and regulate the amount of pollution entering water bodies. The Act classified all water pollution into one of two categories: "point source" pollution and "nonpoint source" pollution (coming from many diffuse sources, such as through stormwater), but only required states to regulate point sources until recently.

NJDEP, through the Division of Water Quality and the Bureau of Point Source Permitting, administers the NJPDES program (*N.J.A.C.* 7:14A). Under NJPDES, any facility discharging domestic or industrial wastewater directly into surface water or groundwater (usually through a septic system) must apply for and obtain a permit for discharging. Rather than creating individually tailored permits for every facility, the Division of Water Quality uses scientific standards to create and issue general permits for different categories of dischargers. NJDEP enforces the terms of NJPDES permits by visiting discharging facilities and requiring facilities to conduct water quality, biological, and toxicological analyses, and thermal impact and cooling water assessments periodically.

Under the Open Public Records Act (OPRA) of 2002, a list of active NJPDES permits is available. As of June 26, 2006, five NJPDES permits were issued to three individual facilities in Mannington. These are shown in **Table 14: Mannington NJPDES Permits**.

Since the adoption of the federal Clean Water Act in 1972 and the implementation of NJPDES in subsequent years, water pollution from point sources has decreased drastically. However, as development has continued to spread throughout New Jersey, nonpoint source pollution has increased substantially in recent decades. NJDEP's new Stormwater Management Rules, described previously, focus on reducing and controlling nonpoint sources of water pollution.

Table 14: Mannington NJPDES Permits

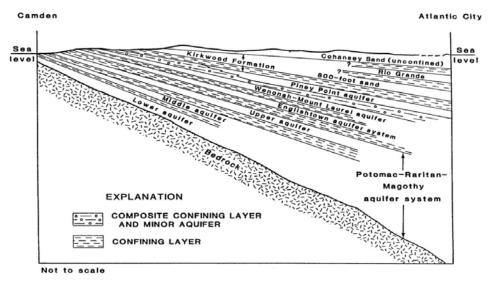
NJPDES Permit #	Facility Name	Effective Start Date	Expiration Date	Discharge Category Description	Street Address
NJ0102156	Mannington Mills, Inc.	2/1/06	1/31/11	Discharge to Groundwater	75 Mannington Road
NJ0136361	Mannington Mills, Inc.	4/1/02	8/31/06	Significant Indirect User	75 Mannington Road
NJG0130877	Mannington Mills, Inc.	6/1/02	5/31/07	Basic Industrial Stormwater	75 Mannington Road
NJG0134783	Red Bird Egg Farm, Inc.	6/1/03	2/29/08	Concentrated Animal Feeding Operation	112 Cemetery Road
NJG0151173	Mannington Township	9/1/05	2/28/09	Tier B Municipal Stormwater	491 Rt 45
NJG0163635	Sam Taylor & Sons Natural Earth Prod Pit	6/01/06	4/30/10	Mining and Quarrying Activity Stormwater	Dubois Road

Source: NJDEP, NJ OPRA, Active Permit List

GROUNDWATER

The geology of the New Jersey Coastal Plain can be visualized as a tilted layer cake, with its "layers" or strata formed of gravels, sands, silts, and clays. The saturated gravel and sand layers, with their large pore spaces, are the aquifers from which water is drawn. The silt and clay layers, which impede the movement of water, are called confining beds.

A cross section across southern New Jersey from west to east would show that the layers are not horizontal but tilt downward toward the southeast, getting deeper as they cross the state toward the Atlantic Ocean. Because of this tilting, each layer formation emerges on the land surface in a sequential manner. The deepest formations emerge on the surface near the Delaware River. Where a formation emerges is its "outcrop" area. The Potomac-Raritan-Magothy (PRM) formation, the deepest and most abundant aquifer, is a major water source for Inner Coastal Plain communities. Other smaller aquifers on top of the PRM are the Englishtown, the Wenonah-Mount Laurel, and the Kirkwood-Cohansey. The Kirkwood-Cohansey is a formation composed of two thick layers, the Kirkwood (lower) and the Cohansey (upper), that overlie the older formations. It begins east of the inner/outer coastal plain divide. Because Mannington Township is situated on the coastal plain divide, the township contains a large area of the Kirkwood-Cohansey aquifer outcrop area.



Source: US Geological Survey

Figure 7: Aquifers of Southern New Jersey along a line from Camden to Atlantic City

Aquifers

Several aquifers underlie parts of Mannington Township. Three major aquifers – the Potomac-Raritan-Magothy (PRM), the Wenonah-Mount Laurel, and the Englishtown – provide public and private drinking water for Mannington residents. A preliminary search of well records indicated that the majority of domestic wells in Mannington are between 30 and 160 feet deep, although some wells are up to 500 or 600 feet deep. In general, the majority of wells most likely tap the

Englishtown system, although some wells appear to draw water from the Upper PRM system. While most residents rely on private well water, public water departments in nearby Salem and Woodstown provide drinking water to a few Mannington homes and businesses. The Salem water department utilizes the Wenonah-Mount Laurel aquifer, and the Woodstown public water system taps both the Wenonah-Mount Laurel and the Potomac-Raritan-Magothy aquifers. The Kirkwood-Cohansey, Wenonah-Mount Laurel, and Englishtown aquifer systems outcrop in the township.

Potomac-Raritan-Magothy Aquifer System (PRM)

The Potomac-Raritan-Magothy (PRM) is the primary source of drinking water for Woodstown public wells, which provide water to some facilities in Mannington. This multiple aquifer system is actually a large series of formations that have been combined and described as a single unit because the individual formations – the Potomac group and the Raritan and Magothy formations – are lithologically indistinguishable from one another over large areas of the Coastal Plain. That is, they are composed of materials of like kind and size laid down by both an advancing and retreating sea across southern New Jersey and by deposits of material that came from the breakdown and erosion of the Appalachian and Catskill mountains beginning in the Cretaceous Period (60 to 150 million years ago).

In southern New Jersey, three aquifers have been distinguished within the PRM system — designated as lower, middle, and upper, divided by two confining units or layers between the three water-bearing strata. The aquifers themselves are largely made up of sands and gravels, locally interbedded with silt and clay. The lower aquifer sits on the bedrock surface. Confining beds between the aquifers are composed primarily of very fine-grained silt and clay sediments that are less permeable and thus reduce the movement of water between the aquifers. They also help to slow the entry of any contaminants on the surface down into the groundwater.

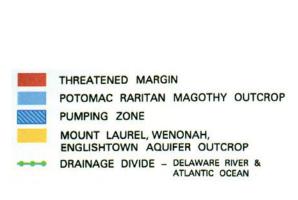


Figure 8: Water Supply Critical Area Number 2

Source: DVRPC



The PRM is the primary source of drinking water to New Jersey residents from Burlington to Salem counties, as well as to communities in Delaware. Because of such high usage, PRM aquifer water levels have declined. The water level drop became so serious that the New Jersey Department of Environmental Protection established Water Supply Critical Area #2 in 1986. All water supply companies within Critical Area #2 were given annual limits on water withdrawals in the PRM. Usage from the PRM was cut back by over 20 percent and no increases in pumping were allowed. Piping of treated Delaware River water filled the gap in much of the region. Neither Woodstown nor Mannington are within the boundary of the Critical Area, but the threatened margin is just to the north of Pilesgrove.

There is increased concern that additional pumping from the aquifer in the borderline areas will necessitate the expansion of the Critical Area boundaries. Thus, water supply companies in Gloucester and Salem counties have and will continue to have difficulty getting approvals from the New Jersey Department of Environmental Protection for any additional water allocations from the PRM.

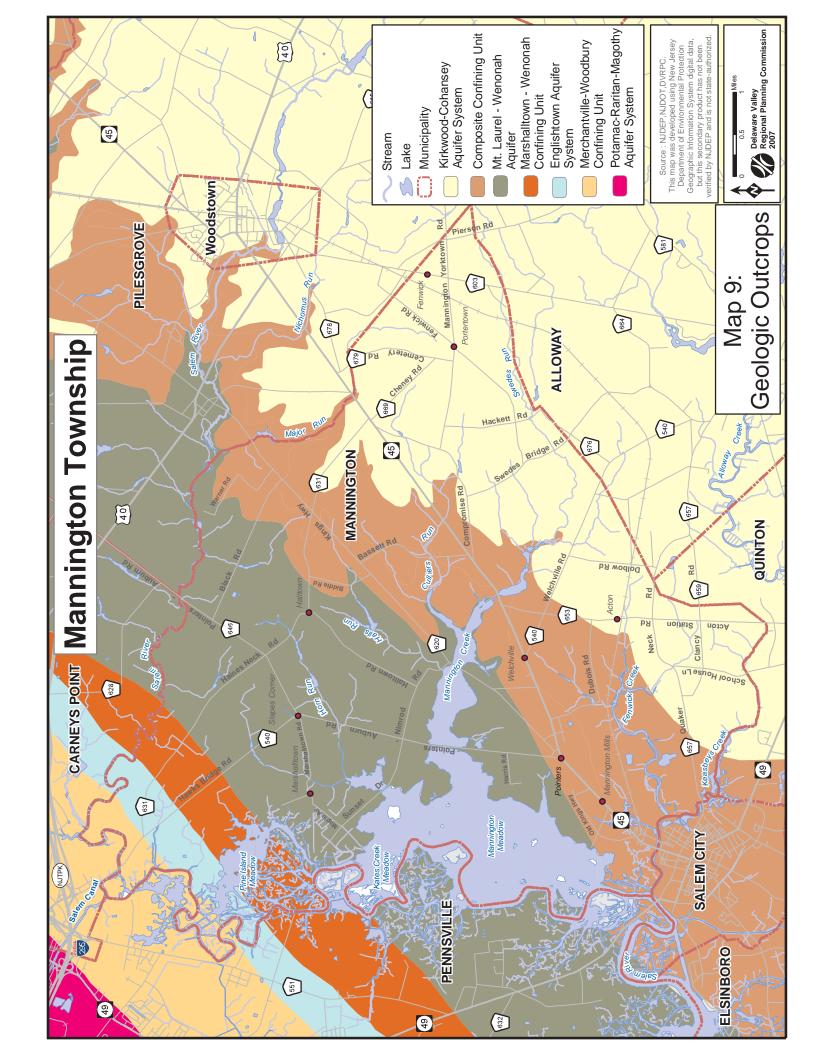
In Gloucester and Salem counties, use of the lower PRM aquifer for drinking water is limited due to high chloride concentrations (salt water intrusion). This is thought to be very ancient seawater within the lower aquifer, resulting from movement from the southeastern side, which is in contact with ocean water. Whatever the cause, most of the lower aquifer is not usable as a drinking supply. There are also problems with salinity levels in the upper and middle PRM aquifers, especially for wells closest to the Delaware River where pumpage has increased the amount of slightly saline water from the river to be drawn into the aquifers. In Woodstown, three public water supply wells were tested by the USGS and found to have elevated chloride levels. In 2004, the Woodstown Borough Council proposed a program to provide in-home, reverse-osmosis water treatment systems to residents who are medically required to reduce sodium intake in their diet. This program was withdrawn because NJDEP indicated that the measure was not strong enough to mitigate the health risk. Whatever the cause of saltwater intrusion, use of the lower aquifer for drinking supply is problematic in many areas.

The PRM does not outcrop in Woodstown Borough or Mannington Township; rather it outcrops under and immediately beside the Delaware River in New Jersey and Pennsylvania. River water actually enters and recharges the upper and middle PRM aquifers. Because an outcrop is the area where the aquifer emerges on the land surface, preventing contamination of the land in outcrop areas is extremely important in order to maintain a safe drinking water supply.

See Map 9: Geologic Outcrops for a depiction of these land areas.

Englishtown Aquifer System

The Englishtown Formation, of late Cretaceous age (100 to 60 million years ago), outcrops in the Inner Coastal Plain in an irregular band that extends from Raritan Bay to the Delaware River in Salem County. The aquifer outcrops in the northwest corner of Mannington. Where the Englishtown Formation is exposed, the primary components are fine- to medium-grained sands. In parts of Burlington, Camden, Gloucester, and Salem counties, the aquifer is commonly less



than 40 feet thick. It is not a major source of water in Salem County due to its thinness and greater proportion of fine-grained sediments, resulting in lower yields. More productive aquifers lie above and below it.

Marshalltown-Wenonah Confining Unit
The Marshalltown-Wenonah confining unit lies
between the Englishtown and Wenonah-Mount Laurel
aquifers. The unit comprises the silt and sand of the
Marshalltown Formation and the lower, fine-grained
portion of the Wenonah Formation. Both formations
are of the late Cretaceous period. The Marshalltown
formation is thin and somewhat permeable in some
areas. As a result, the unit is a leaky confining bed.

Wenonah-Mount Laurel Aquifer System

The Wenonah-Mount Laurel aquifer is composed of the Wenonah Formation and the Mount Laurel Sand

PRIVATE DRINKING WELLS

Private wells, supplying potable water, are not routinely monitored like public community water systems (public water) and public non-community wells. Beginning in 2002, the State of New Jersey, under the Private Well Testing Act, required that well water be tested for contaminants when properties are sold or leased. Prior to 2002, each county health department mandated what parameters were to be tested for real estate transactions.

See Appendix C: Private Well Testing Act for more information about private wells and drinking water in Salem County.

Formation, both of late Cretaceous age. It is thickest in Burlington, Camden, Gloucester, and Salem counties, reaching 100 to 120 feet in width. The aquifer outcrops in the western portion of Mannington. Both the Salem City and Woodstown water departments, which provide water to some Mannington residences and businesses, draw water from this aquifer.

The Wenonah-Mount Laurel aquifer is affected by withdrawals from the Englishtown aquifer, which lies below the Wenonah-Mount Laurel. As a result of Englishtown withdrawals, more Wenonah-Mount Laurel water leaks through the confining layer to the Englishtown aquifer. Reductions in the Potomac-Raritan-Magothy Aquifer System also negatively affect water levels in the Wenonah-Mount Laurel aquifer.

Composite Confining Unit

A composite confining unit overlies the Wenonah-Mount Laurel aquifer. The Navesink Formation, Red Bank Sand, Tinton Sand, Hornerstown Sand, the Vincentown Formation, the Manasquan Formation, Shark River Marl, the Piney Point Formation and the basal clay of the Kirkwood Formation form this unit. These geologic formations, ranging in age from late Cretaceous to Miocene, are dominated by silty and clayey glauconitic quartz sands. Red Bank sand and the Vincentown and Piney Point formations are somewhat permeable and function as aquifers in some locales.

Kirkwood-Cohansey Aquifer System

The Kirkwood-Cohansey aquifer system is considered one of the largest sources of groundwater in New Jersey. The Kirkwood Formation, along coastal areas, appears as thick clay beds, with interbedded zones of sand and gravel. The Cohansey Sand, also of Miocene age, is coarser grained than the underlying Kirkwood Formation. It contains minor amounts of pebbly sand and interbedded clay. Some local clay beds within the Cohansey Sand are relatively thick.

The surficial nature of the Kirkwood-Cohansey makes it vulnerable to contamination from various land uses. The Kirkwood-Cohansey has a large outcrop area in the eastern part of Mannington. Industrial chemicals, agricultural chemicals used for crop production and residential landscaping, pesticides, and products of septic tank effluent have all been found in water from the aquifer in various areas in southern New Jersey. Where possible, care must be taken to prevent contamination on the land surface because it can so easily enter the groundwater of this unconfined aquifer (lacking protective clay layers above it). In addition, it is important to site wells to avoid proximity to deleterious land use and contamination.

Groundwater Recharge

Recharge of groundwater is an important issue in southern New Jersey because of the dependence on aquifers for drinking water supply and agricultural use. The amount of rainwater that actually enters an aquifer and reaches the saturated zone to become groundwater is a function of many factors, including the nature and structure of the aquifer itself, climatic conditions, the nature of the soil, and the vegetation of an area.

The New Jersey Geological Survey has developed a methodology for evaluating land areas for their ability to transmit water to the subsurface, using precipitation records, soil surveys, and land use/land cover data. NJDEP has used this methodology to map and rank land areas throughout the state as to groundwater recharge potential. Recharge is measured as the amount of precipitation that will reach the water table in one year.

In Mannington, lands with recharge from 11 to 14 inches per acre per year, the highest in the township, are found mainly in the north. Other high recharge patches are scattered throughout the township. Fourteen percent of lands (3,144 acres) recharge 11 to 14 inches per year. Thirty-eight percent (8,493 acres) of Mannington's land recharges 8 to 10 inches of groundwater a year. These moderate recharge areas are found in the central, southern, and western areas of the township. See **Map 10: Groundwater Recharge**.

In general, on high recharge lands, large amounts of paving and high impervious cover will have the most detrimental impact, although they are also usually the places that are most suitable for building because they are on well-drained soils. Conversely, these are also regions where the dilution of substances from septic systems, such as nitrates, may require a larger land area because the soils are usually more "porous." For example, minimum average lot sizes of two to four acres are often needed for proper nitrate dilution from septic systems in areas having ten or more inches per year of groundwater recharge.

Water Supply Wells

There are no active public water supply wells in Mannington. Public water supply wells in neighboring Salem City and Woodstown do supply some areas of the township with drinking water. Public water supply wells are listed in *Table 15: Public Water Supply Wells*.

Three of the wells pump water from the PRM and four from the Wenonah-Mount Laurel aquifer. All public wells in the area are shown on **Map 11: Public Water Supply Wells**.

Table 15: Public Water Supply Wells

Well ID#	Original Owner	Aquifer	Depth to Top of Well (feet)	Depth to Bottom of Well (feet)
3014867	Salem Water Department	Mount Laurel-Wenonah	108	168
3015191	Salem Water Department	Mount Laurel-Wenonah	102	162
5000042	Salem Water Department	Mount Laurel-Wenonah	110	150
3009510	Woodstown Water Department	Mount Laurel-Wenonah	100	144
3001441	Woodstown Water Department	Potomac-Raritan-Magothy	692	712
5000038	Woodstown Water Department	Potomac-Raritan-Magothy	670	705
3013120	Woodstown Water Department	Potomac-Raritan-Magothy	570	670

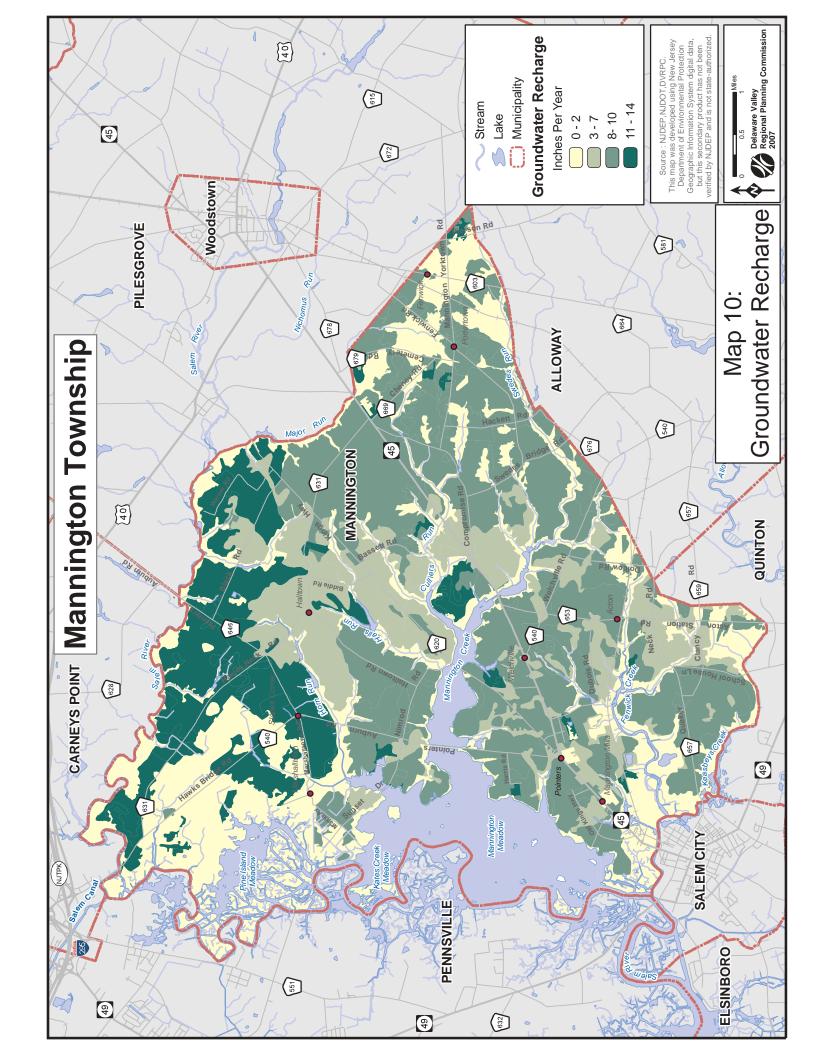
Source: NJDEP, Bureau of Geographic Information System

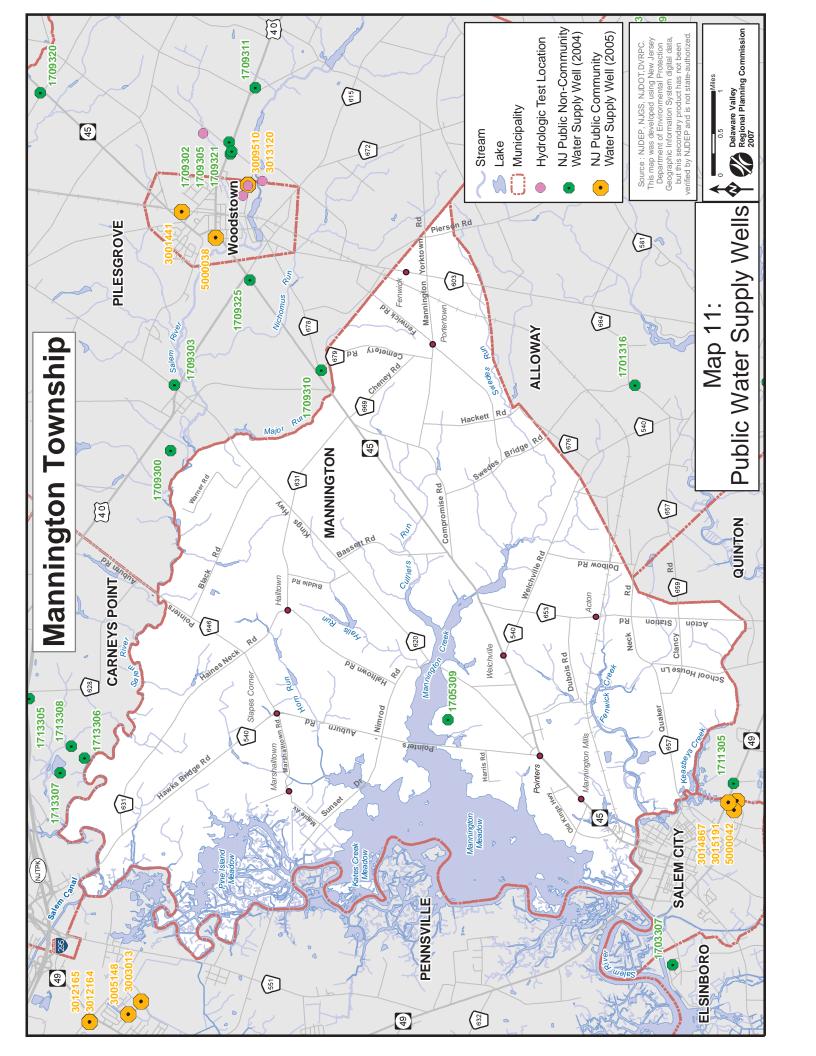
Public non-community wells are another part of a public water system. There are two types of non-community water systems, transient and non-transient, referring to the types of populations who utilize them. A non-transient water system serves at least 25 of the same people daily at a minimum of six months per year, at places like schools, factories, and office parks. A transient non-community water system serves at least 25 people each day, but the population changes each day. These systems are at such places as rest stops, gas stations, and restaurants. See *Table 16: Public Non-Community Wells* below.

Table 16: Public Non-Community Wells

Well ID#	Original Owner	Well Depth	Well Type
1705309	Michael Catalano Farms	160 feet	Transient
1705301	Mannington TWP school	Not available	Non-transient
1705306	Remsterville Learning Center	Not available	Non-transient

Source: NJDEP, Bureau of Geographic Information System





BIOLOGICAL RESOURCES

When a community protects wildlife and habitat, it is also protecting biodiversity, which enables many species, including humans, to thrive and live healthy lives. Biodiversity refers to the variety of genetic material within a species population, the variety of species (plants, animals, microorganisms) within a habitat, and the variety of ecosystems within a given region. Biodiversity facilitates adaptation and evolution, improving a species' chance of survival as the environment changes. A diversity of plant and animal species is also necessary to maintain healthy human environments, working landscapes, and productive ecosystems. Lower organisms, many not well known, contribute to nutrient cycling, decomposition of organic matter, soil rehabilitation, pest and disease regulation, pollination, and water filtering. Once biodiversity declines, it is extremely hard for an ecosystem to recover or replace species.

Mannington contains numerous types of natural habitats, all of which are important for maintaining biodiversity. Wetlands, which support plants that require constantly saturated soils, are the most abundant type of natural habitat in Mannington. Upland forests and freshwater tidal marshes are also major habitats present in Mannington. Within and around Mannington's waterbodies are submerged communities, which require persistent standing water. The following sections will identify and describe in more detail the plant and animal communities that inhabit these ecosystems within Mannington.

NATURAL VEGETATION

An area's vegetation is dependent on many factors, the most important of which are climate and soils. The region has a cool, temperate climate with rainfall averaging 46 inches per year. See the *Climate* section on page 24 for a detailed description of Mannington's variable climate. The majority of Mannington's soils are at least moderately well-drained soils, supporting a diversity of trees and crops. The area also has a substantial amount of poorly drained soils that exhibit ponding and sustain wetland plants. See the *Soils* section on pages 12-23 for a detailed description of Mannington's soils.

Mannington's natural vegetation types, along with human-influenced types of land cover, have been tabulated and mapped by NJDEP's 2002 land cover analysis. This data, based on infrared aerial photography, is the most recent available. The designation of a particular land cover as a vegetation type is based on definitions provided by the Anderson Land Use Classification System, created by the U.S. Geologic Survey. See *Table 17: Mannington Township Natural Vegetation* and Map 12: Natural Vegetation (2002).

Table 17: Mannington Township Natural Vegetation

Type of Vegetation	Acres	% of Total Land Area of Township
Deciduous Forest	1620.68	6.63%
Coniferous Forest	27.98	0.11%
Mixed Forest (> 50% deciduous)	31.03	0.13%
Mixed Forest (> 50% coniferous)	55.34	0.23%
Brush/Shrubland - deciduous	85.20	0.35%
Brush/Shrubland - coniferous	33.60	0.14%
Brush/Shrubland - mixed	325.20	1.33%
Old Field (< 25% brush covered)	155.85	0.64%
Wetlands (freshwater tidal marsh)	589.99	2.42%
Wetlands - herbaceous	1055.59	4.32%
Wetlands (deciduous wooded)	1886.63	7.72%
Wetlands (coniferous wooded)	0.62	0.00%
Wetlands (deciduous scrub/shrub)	356.57	1.46%
Wetlands (coniferous scrub/shrub)	2.77	0.01%
Wetlands (mixed scrub/shrub, deciduous dominated)	32.21	0.13%
Wetlands (mixed scrub/shrub, coniferous dominated)	3.83	0.02%
Modified wetlands (managed in maintained lawn greenspace)	14.06	0.06%
Modified Wetlands (former agricultural)	12.67	0.05%
Modified Wetlands (right-of-way)	42.70	0.17%
Modified Wetlands (disturbed wetlands)	15.00	0.06%
Artificial Lakes	163.16	0.67%
Streams and Canals	2.64	0.01%
Tidal Waters	3196.96	13.09%
Total Natural Vegetation Land Cover	9,710.28	39.09%

Source: NJDEP (2002 Land Cover)

Wetlands

Wetlands are a critical ecological resource, supporting both terrestrial and aquatic animals and boasting biological productivities far greater than those found on dry land. Wetlands play a vital role in maintaining water quality by cleaning surface and ground waters. The ecological importance of wetlands, however, has not always been appreciated. For over three centuries people drained, dredged, filled and leveled wetlands to make room for development and agriculture. Although the pace of wetland destruction has slowed markedly in the past three decades, human activities have destroyed approximately 115 million of the original 221 million acres of wetlands in the United States since the beginning of European settlement.

Most wetlands in Mannington are found in association with major streams and their tributaries, including the Salem River, Major Run, Fenwick Creek, Keasbey Creek, and Mannington Creek. Wetlands are dominant in the northwest by the Pine Island Meadow and in the east around

Portertown. Wetlands provide high-quality animal and plant habitat, purify surface and groundwater, and create picturesque landscapes that add immeasurably to the quality of life for area residents. According to the Anderson Land Use Classification System, Mannington has three major types of unmodified wetlands: (1) wooded wetlands dominated by deciduous trees, (2) freshwater tidal marshes, and (3) herbaceous (nonwoody) wetlands, dominated by *Phragmites*. Five other types of wetlands exist in Mannington, and are listed in *Table 17*.

Common throughout Mannington are deciduous wooded wetlands (sometimes referred to as forested wetlands). Deciduous wooded wetlands occupy 1,887 acres of Mannington and support mixed hardwoods that flourish in low elevations. Some common trees in the area's deciduous wooded wetlands are red maple, black tupelo, ash, black willow, American beech, swamp white oak, willow oak, southern red oak, and sweetgum.

Closely associated with deciduous wooded wetlands are deciduous or deciduous-dominated mixed scrub/shrub wetlands, occupying 389 acres of Mannington. These areas are generally composed of young, medium-height woody plants. In these wetlands, vegetation is composed of over 75 percent deciduous species. Associated with scrub/shrub wetlands are young saplings of red maple, dogwood, and sweetgum, and dominated by shrub species like silky dogwood, redosier dogwood, gray dogwood, mimosa, southern arrowhead, and hazel alder.

Swaths of deciduous wooded wetlands and scrub/shrub wetlands are found along stream corridors and in the northwest, eastern and southern reaches of the township. In some areas, fragile wetlands are associated with and protected by upland forests. However, most wetlands, especially those along stream corridors, are adjacent to large agricultural operations

Herbaceous wetlands are the second most common type of wetland found in Mannington, occupying 1,056 acres in the township. Two types of herbaceous wetlands exist. By far the largest are *Phragmites*-dominated wetlands, covering 1,027 acres. This plant, also called the

common reed, colonizes easily and pushes into wetland areas from adjoining dryer land, growing through underground shoots that make it difficult to eradicate. As it spreads, it tends to trap silt and gradually to raise the land level, converting the habitat to one that is dryer. This conversion, plus its manner of growth, enables *Phagmites* to push out other wetland species of plants. *Phragmites* is found in large colonies around Mannington meadows and along major streams. It is also found in smaller patches along small tributaries.

The second type of freshwater herbaceous wetland includes plants such as Jack-in-the-pulpit, jewelweed, ferns, rice cutgrass, reed canary grass, pond lily, tearthumb, arrow-leafed tearthumb, and broadleaf cattail. In Mannington, herbaceous wetlands are rare,

Photo by Nathaniel Culver

Marsh vegetation including Phragmites and cattails, with a red-winged blackbird.

occupying only 186 acres of combined land area. Herbaceous wetlands are mainly scattered in small patches around streams, in particular near Fenwick Creek and the Salem River in the north.

Freshwater tidal marshes are the third most common type of wetland found in Mannington, occupying 590 acres in the township. Tidal marshes are located mainly in Mannington Meadow, Kates Creek Meadow, and Pine Island Meadow, as well as in Mannington, Fenwick and Keasbey creeks. A freshwater tidal marsh is dominated by annual and perennial herbaceous plants including wild rice, water hemp, jewelweed, pickerelweed, and splatterdock.

Modified wetlands are areas that have been altered by human activities and do not support natural wetland vegetation, but which do show signs of soil saturation on aerial infrared surveys. Agricultural wetlands, described in some detail on page 32, occupy 465 acres of land that is now under cultivation. This figure may be larger because not all modified agricultural wetlands show well on aerial infrared photos. Other modified wetlands encompass former agricultural wetlands, disturbed wetlands and wetlands that occur in maintained greenspaces such as open lawns, golf courses, and storm water swales. In total, modified wetlands occupy 550 acres or 2.2 percent of Mannington's land area.

Upland Forests

Upland areas are those locations without water at or near the soil surface. More than 6 percent of Mannington is composed of upland forests. Most of the area's original upland forests have been cleared and converted to farms. The remaining upland forests are primarily located near stream corridors and in the very eastern section of the township.

Upland forests are the fourth most abundant land cover type in Mannington after agriculture, wetlands, and water. Approximately 1,735 acres of Mannington is upland forest, of which the vast majority is deciduous forest. The composition of Mannington's upland deciduous forests is largely one of mixed oaks – black, red, chestnut, and willow oaks – joined by other hardwoods such as American beech, hickory and sweetgum. The understory is dominated by flowering dogwood, American holly, greenbriar, and sassafras. Vines, such as Virginia creeper, wild grapes, Japanese honeysuckle, and poison ivy, are common. Spicebush, arrowwood, and black haw are common shrubs in moister locations.



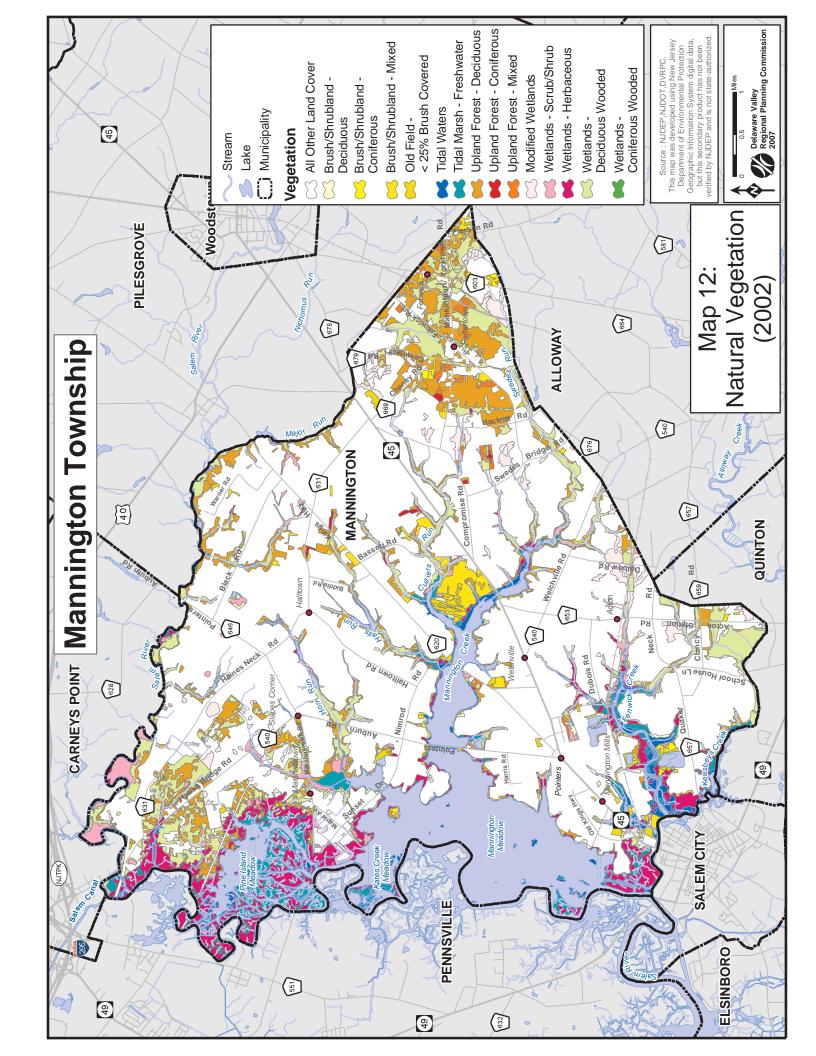
Photo by Nicholas Culver

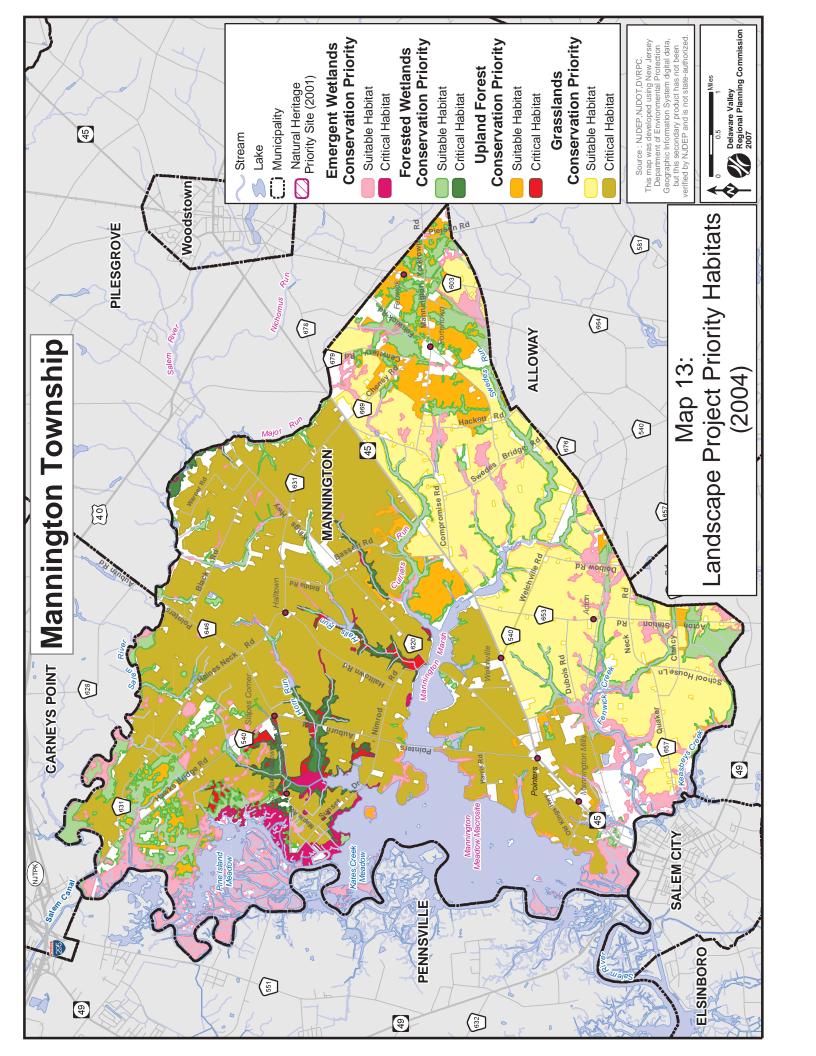
Plowing under the cover crop

Coniferous trees occur on about 83 acres of Mannington. These forests are mostly made up of successional, or pioneer, plants – like Virginia pine, scrub pine, and pitch pine – which will eventually be overgrown by dominant deciduous trees, such as ash, birch, oak, and hickory.

Grasslands and Agricultural Lands

NJDEP defines grassland habitat as brushland, shrubland or old fields that were cleared or disturbed at one time and then abandoned. Following abandonment, old fields are





overgrown by perennial herbs and grasses. These pioneer plants remain the dominant species for 3 to 20 years time. Later, woody plants take over. This habitat is visible especially along wood edges, roadsides, and in landscapes where mowing is infrequent and where woody plants are not yet the dominant vegetation.

According to 2002 NJDEP land cover data, about 2.5 percent of Mannington's land cover consists of brushland, shrubland or old fields. Old fields are sections of Mannington's farmland that have become idle and have transitioned to land suitable for grassland and brushland species habitat. About 156 acres of Mannington, mostly located in the center of the township near the confluence of Mannington Creek and Culliers Run, is old agricultural field transitioning to brushland. Brushland and shrubland is scattered in patches throughout the township.

In addition to brushland and old fields, active agricultural cropland and pastureland is considered suitable "grassland" habitat for wildlife. Agricultural cropland and pastureland is the single most abundant type of vegetative land cover in Mannington Township, covering about 53 percent, or 12,986 acres, of the township's land area in 2002.

LANDSCAPE PROJECT PRIORITY HABITATS

The Landscape Project, developed by the Endangered and Nongame Species Program of the NJDEP Division of Fish & Wildlife, documents the value of various types of habitats within New Jersey. It categorizes these habitats into one of five groups according to their importance (five being the highest). Categories three through five are "critical" habitats throughout the state that possess two exceptional conditions: (1) a documented occurrence of one or more species on either the federal or the state threatened and endangered species lists, and (2) a sufficient amount of habitat type to sustain these species. These habitats are collectively known as "critical habitat." Category two habitats have one or more occurrences of at least one non-listed state priority species, and category one area habitat is deemed suitable for species that are included on the state or federal threatened and endangered species lists but for which there are no documented occurrences or sightings. These habitats are labeled "suitable habitats."

The Landscape Project identifies both "critical" and "suitable" habitat in Mannington. It is important to preserve both levels of habitat in order to maintain the diversity of species that still exists in the area. The rankings in Mannington are primarily the result of habitat being either "critical" or "suitable" for rare bird species such as the bald eagle, bobolink, and vesper sparrow or for endangered reptiles and amphibians such as the bog turtle. See *Table 18:* Landscape Project Habitat Rankings – Acreage in Mannington and Map 13: Landscape Project Priority Habitats.



Photo by Nathaniel Culver

Great Blue Heron

Table 18: Landscape Project Habitat Rankings – Acreage in Mannington

Category	Rank	Acres	% of Total Habitat	% of All Land
Grassland	Suitable Habitat (1)	4,761.4	23.4%	19.5%
	Suitable Habitat (2)	1,484.9	7.3%	6.1%
	Critical Habitat (5)	6,701.9	33.0%	27.4%
Upland Forest	Suitable Habitat (1)	2,328.1	11.5%	9.5%
	Suitable Habitat (2)	161.9	0.8%	0.7%
	Critical Habitat (5)	571.8	2.8%	2.3%
Wetland Forest	Suitable Habitat (1)	1,948.4	9.6%	8.0%
	Critical Habitat (5)	304.0	1.5%	1.2%
Emergent Wetlands	Suitable Habitat (1)	1,791.1	8.8%	7.3%
	Critical Habitat (5)	251.6	1.2%	1.0%
Total Habitat		20,305.0	100.0%	83.1%
Total Mannington Land		24,445.6		100.0%

Source: NJDEP

Landscape Project Data on Wetland Habitat

The Landscape Project divides wetland habitats into two types – emergent and forested wetlands. Emergent wetlands are marshy areas characterized by low-growing shrubs and herbaceous (nonwoody) plants in standing water. About 252 acres in Mannington are identified as priority emergent wetlands habitat and are ranked at the "critical" level. In Mannington, 1,791 acres are ranked at the "suitable" level. Emergent wetland habitat is found throughout the township, mainly along waterways. Animal species that can be found in these wetland habitats include endangered turtles, rare fish, mollusks, crustaceans, and insects. Emergent wetlands are also important habitats for migratory waterfowl and passerines (smaller perching birds) such as migrating flycatchers and thrushes.

The Landscape Project designates Mannington's forested wetlands as occupying 2,252 acres, of which 304 acres are ranked as critical. "Critical" forested wetland habitat in Mannington is located primarily along Horn Run, Halls Run, the Salem River, and Culliers Run. Another patch of critical forested wetland habitat is located north of Marshalltown Road. "Suitable" forested wetland habitat supports wildlife in the northwestern, eastern, and southern corners of the township and is found along many of the township's streams. Forested wetlands support species such as migratory and nesting warblers, many of which are species of special concern. They can also be home to various rare amphibians (frogs and salamanders).

Landscape Project Data on Upland Forest Habitat

The Landscape Project ranks more than 12 percent of Mannington's total land cover as "suitable" upland forest habitat. Over 571 acres are ranked as "critical" upland forest habitat. Upland forest habitat can be found in scattered patches, with larger tracts of land in the center of the township near the confluence of Culliers Run and Mannington Creek and in the eastern corner of the township.

Landscape Project Data on Grassland-Species Habitat

The Landscape Project designates nearly all of Mannington's remaining land (53 percent) as "suitable" or "critical" grassland-species habitat. Approximately 6,702 acres of Mannington's farmland are ranked as "critical" grassland-species habitat. Grassland-dependent species (mostly birds) are the most threatened group of species in New Jersey, primarily because the most common form of habitat used by these species, agricultural fields, is the most threatened habitat in the state due to development pressure and rising land values. "Critical" habitat is primarily mapped north of Route 45, and "suitable" habitat is mainly located south of Route 45.

Obviously, Route 45 served as a dividing boundary for assessments of the area, using the ranking methodology of the Landscape Project, which applies documented occurrences of rare species to large contiguous tracts of habitat. Such occurrences were documented in the large contiguous cluster of land north of Route 45, but not south of it.

Nearly all of Mannington's agricultural land is designated as "critical" or "suitable" grassland-species habitat, whether under cultivation or not, for some of the following reasons: (1) migrating birds cannot visually distinguish cropland from grassland; (2) cropland turns into grassland when it is fallow for one year or more; (3) some crops like alfalfa and soybeans provide suitable nesting habitat for some birds, especially for sparrows; and (4) all or most of the birds on the endangered and threatened lists are area-sensitive, requiring large ranges that include agricultural lands. The Landscape Project includes this land in its assessment because agricultural lands provide important disturbance buffers between rare/endangered wildlife species and both humans and widespread predatory animals like dogs and cats.

Examples of grassland-dependent species that use grassland habitat for nesting or feeding include the vesper sparrow and some species of butterflies and moths. Mannington's designated grasslands provide habitat for these species and others, such as the bobolink, that rely on agricultural lands, as well as for bog turtles that breed in wet areas found in agricultural fields.



Photo by Nicholas Culver

A mockingbird in a winterberry shrub

ANIMAL COMMUNITIES

Although no comprehensive inventory of the different animal species within New Jersey, Salem County, or Mannington exists, there are records of sightings, biological studies of range, environmental impact assessments, and evaluations of endangered and threatened status. Using federal, state, scientific, and nonprofit sources, it is possible to identify and describe known and possible animals of Mannington.

Invertebrates



Photo by Nicholas Culver

Black swallowtail butterfly caterpillars on Queen Anne's Lace – a principal food for the young of this species. Invertebrates are the basis of a healthy environment and are part of every food chain, either as food for amphibians and fish, or as a part of nutrient cycling systems that create and maintain fertile soils. Invertebrates consist of insects (beetles, butterflies, moths, dragonflies, ants, termites, bees, wasps, flies, and others), arachnids (spiders, ticks and mites), crustaceans (crayfish, microscopic copepods), mollusks (mussels, clams, snails, and slugs), and worms.

Macroinvertebrates are invertebrates that are visible to the naked eye but smaller than 50 millimeters. Benthic (bottom dwelling) macroinvertebrate communities provide a basis for ecological monitoring and are

relatively simple to collect from shallow stream bottoms. These communities consist largely of the juvenile stages of many insects, such as dragonflies and mayflies, as well as mollusks, crustaceans, and worms. Monitoring for diverse assemblages of macroinvertebrates reveals the effect of pollutants over a long period of time. The Ambient Biomonitoring Network (AMNET) surveys streams for macroinvertebrate communities, which indicate certain levels of water quality, as was discussed in the Surface Water Quality section of this document (page 39).

There are nine endangered invertebrate species (two beetle species, four butterfly species, and three mussel species) and eight threatened invertebrate species (three butterfly species and five mussel species) in the State of New Jersey. Of particular interest are freshwater mussels. At one time freshwater mussels were abundant in the streams of the area and were a major food source for native peoples. Parts of the Salem River provided suitable mussel habitat. Unfortunately, due to destruction of suitable aquatic habitats by dams and pollution, the native mussel population has sharply declined, although they are still present in the river. Of those species on the New Jersey Endangered and Threatened list, one, the dwarf wedgemussel, is listed as endangered under the federal Endangered Species Act.

Vertebrates

Vertebrates are less numerous than invertebrates but their larger size makes them much more visible, and thus better studied and recorded. Fish species are fairly well documented, as are mammals. Birds that nest in Mannington are known, and some migrants that depend on the township's marshes as stopover sites in which to rest and feed have been inventoried.

Mammals

Mammals appear to be abundant because they tend to be larger and live in habitats also ideal for human development. There are over 80 mammal species in New Jersey, of which nine are listed by the state as endangered or threatened. Some common mammals found in Mannington include

cottontail rabbits, eastern gray squirrels, skunks, little brown bats, raccoons, opossums and white-tailed deer.

Management of white-tailed deer is an issue in New Jersey. While many residents prize the presence of mammalian life, deer often come into conflict with humans in suburban and farm areas. According to the US Department of Agriculture, deer cause more damage to agricultural crops than any other vertebrate wildlife species. Farmers in densely human-populated areas appear to be the most affected. Additionally, deer can devastate the understory of forests through overgrazing, destroying the growth of seedlings and young trees. Finally, as most motorists are aware, collisions between deer and automobiles frequently result in serious damage.



Photo by Nicholas Culver

Virginia opossum in a tree

Controlling deer numbers has become increasingly difficult in New Jersey, primarily because suburban landscaping provides year-round food, which supports population growth; and because the principal method of culling the population – hunting – is not feasible in suburban environments.

To minimize human-deer conflicts, the New Jersey Agricultural Experiment Station recommends both lethal and nonlethal deer management options for community-based deer management programs. For example, municipalities can extend the hunting season, issue depredation permits to private landowners, engage in sharpshooting, and employ traps and euthanasia to reduce deer numbers. Alternatively, communities and private landowners can choose to apply nonlethal, although more costly, deer management strategies such as installing reflectors and reducing speed limits on rural roads to decrease deer-vehicle collisions, modifying habitat by planting bad tasting plants on commercial and residential properties, using taste-based and odor-based repellents, and employing traps and translocation techniques.

Birds

There are between 350 and 500 species of birds in New Jersey, which is an exceptional number given the state's small size. New Jersey is an important location for migratory birds heading

south for the winter. Not only is the state an important "rest stop" for birds migrating to warmer climates in Central and South America, but the New Jersey Atlantic Coast and the Delaware Bay are major parts of the Eastern Flyway (established migratory air route) in North America.

Common birds in Salem County are ducks, owls, woodpeckers, swallows, crows, grackles, robins, starlings, cardinals, finches, sparrows, and vultures. The bald eagle (an endangered bird species), the osprey (a threatened bird species), and other rare and endangered species have been sighted in the township.

Many thousands of snow geese are also found in Mannington during the winter. These waterfowl, and Canada geese also, are found on open agricultural land during this season, in various parts of Salem County. Their numbers and their feeding habits make them a pest species to farmers.

Mannington Meadows Important Bird Area

Mannington contains a New Jersey Important Bird Area (IBA). IBAs are defined as sites that provide essential habitat for one or more species of bird. IBAs contain both private and public land, and the areas may be protected or not protected from development. In order to qualify as an IBA, an area must support species that are at risk because they are of conservation concern (for example, threatened or endangered), not widely distributed, concentrated in one general habitat type or biome, or occur at high densities due to their congregatory behavior.

The majority of the 18,000-acre Mannington Meadows IBA falls within Mannington's borders. In general, the IBA is bound by Salem River to the north and Route 45 to the south, although the IBA does extend south of Route 45 along Mannington, Fenwick and Keasbeys creeks. The area extends westward over the Pennsville-Mannington boundary. Several species of conservation concern inhabit the Mannington Meadows IBA: the bald eagle, pied-billed grebe, least bittern, and king rail. The meadows also support American black ducks, clapper rails, mallards, northern pintails, willets, and osprey. The area is also noted for exceptional diversity, waterfowl concentrations in the winter, wading bird concentrations, and single species concentrations.

See the boxed *Figure 9: Mannington Meadow Description* on the importance of Mannington Meadow, written by Francis G. Rapa. See also **Map 14: Mannington Meadows Important Bird Area** and *Appendix E: Mannington Meadows Important Bird Area* for the Conservation Plan for this IBA, developed by the New Jersey Audubon Society.

Common Reptiles and Amphibians

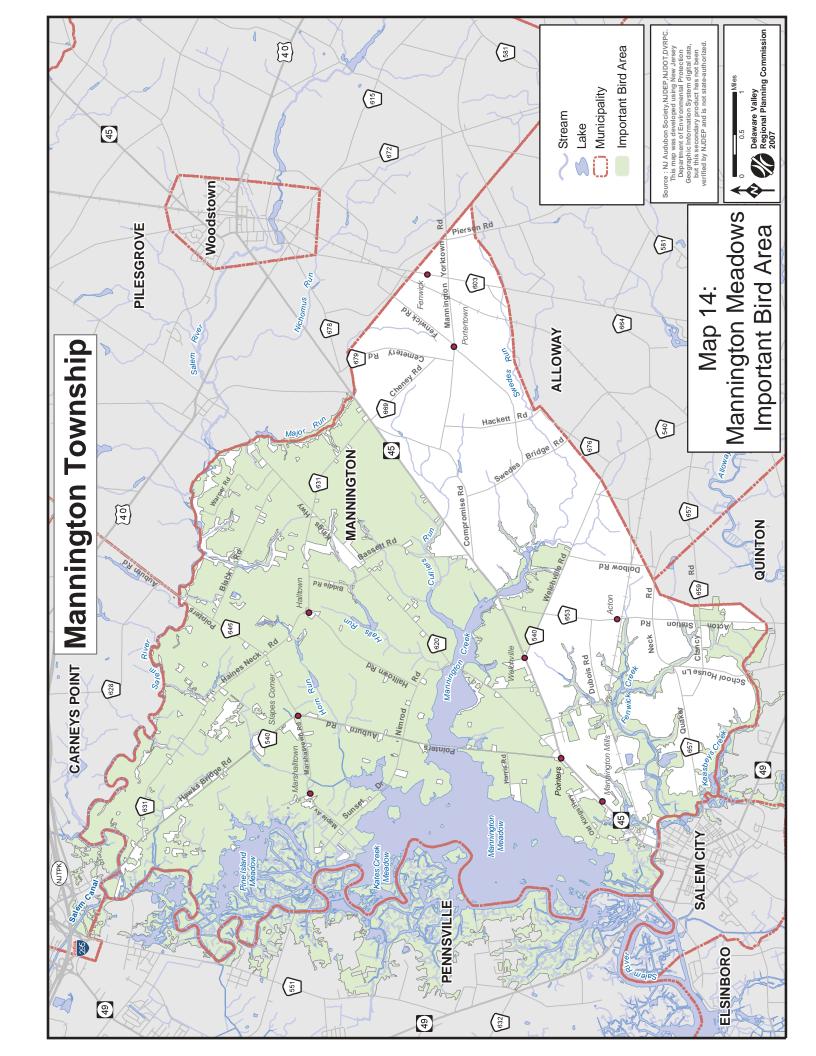
Reptiles can be quite elusive when surveys attempt to find and record them. Some species, such as the endangered bog turtle, have been well documented in Mannington. Amphibians of some types are abundant, such as bullfrogs. Other species are rare because they depend on vernal ponds, as was discussed in the Surface Waters – Vernal Pools section of this document (page 33). The eastern box turtle (*Terrapene carolina*), a species of special concern, has also been sighted in Mannington.



Photo by Nathaniel Culver

Eastern painted turtles –

a fairly common species in the area.



Mannington Meadows* as a Regionally/Nationally/Internationally Significant Bird Habitat

Francis G. Rapa

*NOTE: While project boundaries may vary, the terms "Mannington Meadow(s), Mannington Marsh and Salem River Meadows" are used by various agencies and organizations to represent the same geographic ecosystem.

Ramsar Convention Treaty. An international convention, held in Ramsar, Iran in 1971, established a framework for the conservation of wetlands of the greatest international importance as waterfowl habitat. Mannington Meadow is part of the Delaware Bay Estuary Ramsar Site, one of only 22 Ramsar sites in the entire United States. (Source: Salem Meadows FWMA appears on a list of public lands within the Delaware Bay Ramsar Site in *US Ramsar Site Contact Address List*. US Ramsar Committee. 2004)

North American Wetlands Conservation Act. Since the early 1990s the NJDEP, the United States Fish and Wildlife Service, Ducks Unlimited and The Nature Conservancy (TNC) have administered the "Salem River Meadows" project area under the North American Waterfowl Management Plan, an international program among the governments of the United States, Canada and Mexico. Under the program, the Salem River Meadows Project Area has received federal funds to protect the area's diversity and abundance of several high-priority waterfowl species. The project seeks to protect over 17,000 acres through acquisitions and easements. It is important to note that one of the key stated objectives of the Salem River project is to preserve both wetlands and associated upland habitat buffering the Salem River Meadows. The project also specifically cites the objectives of protecting upland grassland bird habitat and bald eagle breeding and wintering habitat. Five State-endangered plant species are also known to occur within the project site.

Atlantic Coast Joint Venture. A focus area of the North American Waterfowl Management Plan (above), the Salem River Meadows project is a conservation priority under this partnership of federal, state and regional agencies working cooperatively to protect important bird habitat along the Atlantic Flyway from Maine to Puerto Rico. The Salem River Meadows is recognized as one of the most important migrating and wintering habitat for several species of waterfowl on the entire Atlantic Coast. (Source: http://www.acjv.org/documents/NJ06.pdf)

NJ Important Bird and Birding Areas program. The New Jersey Audubon Society has designated Mannington Meadow as one of New Jersey's 114 Important Bird Areas. The program is an offshoot of a worldwide initiative, begun by Birdlife International, to identify and protect outstanding habitat for birds. (Source: http://www.njaudubon.org/Conservation/IBBA/)

Natural Heritage Priority Sites. The New Jersey Natural Heritage Program, administered by the NJDEP Office of Natural Lands Management, is part of the Natural Heritage Network, comprising 74 independent scientific research centers in the United States, Canada, Latin America and the Caribbean. The Mannington Meadows Macrosite is one of about 410 priority sites in New Jersey. The sites are designated by the New Jersey Natural Heritage Program to identify and help plan for the protection of the State's best habitats for rare plants and animals. Within the Mannington Meadows Macrosite is the Mannington Marsh standard site, which includes the intertidal marshes along the Mannington Creek.

New Jersey Wildlife Action Plan (WAP). The WAP explicitly calls for the "protection of the tidal brackish marsh and river drainages of the Mannington Meadows Macrosite" as a priority conservation action (page 338). This action is part of its objective to protect important and unique natural areas and habitats within the State's Piedmont Plains Landscape. (Source: New Jersey Department of Environmental Protection, Division of Fish and Wildlife. 2006. New Jersey Wildlife Action Plan. Trenton, NJ. See http://www.nj.gov/dep/fgw/ensp/wap/pdf/wap draft.pdf>)

Revised September 26, 2006

Figure 9: Mannington Meadows Description

Fishes

When European settlers arrived in present-day Salem County, they encountered American Indians who regularly fished along the inland streams and gathered shellfish in the Delaware River. Due to the unintended consequences of urban development, industrial advancement, and mechanized agriculture, the amount and diversity of aquatic life has decreased dramatically throughout most of New Jersey.

The New Jersey Division of Fish and Wildlife, under the Bureau of Freshwater Fisheries, monitors and actively aids the propagation, protection, and management of the state's freshwater fisheries. The bureau raises several million fish for stocking in suitable waterbodies, and conducts research and management surveys. Mannington's freshwater streams may contain sunfish, blue gill, shiner, pumpkinseed, eastern mudminnow, common carp, largemouth bass, perch, darter, catfish, and the American eel. Other fish species are documented for Mannington in the "Annotated Checklist and Distribution of New Jersey Freshwater Fishes..." by Rudolf G. Arndt. See Sources of Information on page 95.

Endangered Vertebrates

N.J. DEPARTMENT OF ENVIRONMENTAL PROTECTION FRESHWATER FISH ADVISORIES

Fishing provides enjoyable and relaxing recreation and many people like to eat the fish they catch. Fish are an excellent source of protein, minerals and vitamins, are low in fat and cholesterol, and play an important role in maintaining a healthy, well-balanced diet.

However, certain fish may contain toxic chemicals, such as polychlorinated biphenyls (PCBs), dioxins, and mercury, which accumulate in water and aquatic life. Chemical contaminants such as dioxin and PCBs are classified by the U.S. Environmental Protection Agency as probably cancer-causing substances in humans. Elevated levels of mercury can pose health risks to the human nervous system. Infants, children, pregnant women, nursing mothers, and women of childbearing age are considered to be at higher risk from contaminants in fish than other members of the general public. Since 1982, NJDEP catches fish at numerous sampling stations throughout the state and tests for contaminant levels, adopting advisories to guide residents on safe consumption practices.

In 2006, NJDEP issued specific freshwater fish advisories for waterbodies in Salem County for: Brown Bullhead, Chain Pickerel, Largemouth Bass, and Black Crappie. Statewide advisories for the following fish were also issued in 2006: Largemouth Bass. Smallmouth Bass, Chain Pickerel, Yellow Bullhead, Sunfish (includes Bluegill, Pumpkinseed, Redbreast), Brown Bullhead, Striped Bass, Bluefish, American Eel, and American Lobster. Recreational fishermen and women should regularly check for local fish advisories on NJDEP's Division of Science, Research and Technology web site: http://www.state.nj.us/dep/dsr/njmainfish.htm.

According to the Natural Heritage Database and the Landscape Project, a number of rare wildlife species have been sighted in Mannington. Brief descriptions, provided by the New Jersey Fish and Wildlife Service, of Mannington endangered and threatened species and their preferred habitat follow.

A bald eagle foraging area and bald eagle nest buffer are located in the township. The bald eagle (*Haliaeetus luecocephalus*) is an endangered species in New Jersey and a threatened species in the United States. Bald eagles mostly consume fish and thus often choose to build nests in forested areas near waterbodies. Population decline caused by shooting, poisoning, and egg collecting accelerated after the introduction of DDT into the New Jersey environment. The bald eagle was listed as an endangered species in New Jersey in 1974 and as endangered in the lower 48 states in 1978. Bald eagle populations in New Jersey have since increased from a single nest in 1970 to 27 nests in 2001.

The bog turtle (*Clemmys muhlenbergii*) is an endangered species in many eastern states, including New Jersey, and is listed as threatened on the federal list. It is the smallest native turtle in the United States. Bog turtles lay their eggs in stream banks and cover them with vegetation for protection. These turtles are one of the most difficult animals to find, as they are rare, elusive, and often dwell on swamp bottoms where they bury themselves in several inches of mud to escape predators. Suitable habitats are dwindling as wetlands are destroyed for human settlement or by pollution. The greatest numbers of bog turtles in the nation are found in the wetland areas of agricultural lands in northwestern and southwestern New Jersey.

The bobolink (*Dolichonyx oryzivorus*) is a threatened species in New Jersey. The birds live in idle farmland and low-intensity agricultural fields as well as grass, forb, and wildflower meadows.

FEDERAL ENDANGERED SPECIES ACT*

An "Endangered" species is in danger of extinction throughout all or a significant portion of its range.

A "Threatened" species is one that is likely to become endangered in the near future.

NEW JERSEY ENDANGERED SPECIES ACT**

An "Endangered" species is in danger of immediate extinction within the state due to one of several factors: loss or degradation of habitat, over-exploitation, predation, competition, disease, or environmental pollution.

A "Threatened" species is one that may become endangered if environment conditions continue to deteriorate. It is vulnerable due to one of several factors: small population size, restricted range, narrow habitat affinities, or significant population decline.

A species of "Special Concern" is one that warrants special attention because of the evidence of population decline, environmental deterioration, or habitat modification that would result in becoming Threatened. Special Concern status also extends to species whose population size is unknown or unstudied.

- * Definitions adapted from U.S. Fish and Wildlife Service, "Listing a Species and Threatened or Endangered: Section 4 of the Endangered Species Act." Washington, DC: February 2001.
- ** Definitions adapted from N.J. Division of Fish, Game, and Wildlife, Endangered and Nongame Species Program, "Status Definition." Trenton, NJ: April 2002.

During migration, bobolinks also reside in coastal and freshwater marshes. In the 1960s and 70s bobolink habitat declined as forests replaced some fields, development expanded into farmland, and agricultural practices evolved. The bobolink population decrease between 1966 and 1999 is attributed to habitat reduction. As farmers rotated hay crops more frequently, mowed hay earlier, grew more cool-season rather than warm-season grasses, and decreased plant diversity, bobolink habitat diminished. Due to declining populations, in 1979 the bobolink was listed as a threatened species in New Jersey.

The osprey (*Pandion haliaetus*) is a threatened species in New Jersey. Ospreys live near coastal and inland bodies of water that support adequate fish populations. The birds build nests near fishing areas on structures such as trees, telephone poles, and channel markers. Occasionally, ospreys nest on the ground in coastal marshes. Habitat destruction, the loss of nesting trees, egg collecting, and shooting contributed to population declines evident by the end of the nineteenth century. Osprey numbers then dropped rapidly after DDT was introduced into the New Jersey environment in the 1940s. As a result, the osprey was placed on the New Jersey Endangered Species list soon after the 1974 passage of the New Jersey Endangered Species Act. After DDT was banned, ospreys generally began to recover, and in 1985 the species was moved from the endangered to the threatened species list. However, populations along the Delaware Bay coast, especially in Salem County, did not recover as did populations in other areas of the state. Investigations revealed higher levels of chemicals such as DDE, DDD, and PCBs in the Delaware Bay birds. However, by the late 1990s, contamination levels in the birds had decreased and Delaware Bay populations were increasing.

The vesper sparrow (*Pooecetes gramineus*) is an endangered species in New Jersey. The vesper sparrow prefers open habitats, such as cultivated fields, grasslands, old fields, and pastures. This species will, ideally, nest in an old field or a fence-row adjacent to a cultivated area. Nests are found in herbaceous land cover that provides protection from predators and humans. The vesper sparrow was once a common summer bird in New Jersey. Due to their dependence on habitats created by farming, vesper sparrow populations started to decline in the 1950s as farm fields were replaced by residential development and farming methods changed. In 1979, the bird was listed as threatened on the state list, and upgraded to endangered in 1984. It is also listed as endangered in Connecticut and Rhode Island, threatened in Massachusetts, and of special concern in New York.

See Appendix F for a list of Vertebrate Fauna of Mannington Township.

See Appendix G for A List of Wild Plants Likely Occurring in Mannington Township.

See Appendix H: Threatened and Endangered Species in Mannington for Rare Plant and Animal Species and Natural Communities Presently Recorded in the NJ Natural Heritage Database for Mannington and for a list of New Jersey Endangered and Threatened Species.



Photo by Nicholas Culver

Catkins over water

NATURAL HERITAGE DATABASE AND NATURAL HERITAGE PRIORITY SITES

Natural Heritage Priority (NHP) sites are areas designated by the New Jersey Division of Parks and Forestry's Office of Natural Lands Management as exemplary natural communities within the state that are critically important habitat for rare species. Preserving these areas is a top priority for efforts to conserve biological diversity in New Jersey.

Designation as a Natural Heritage Priority site does not carry any specific requirements or restrictions on the land. Rather, the designation is made because of a site's high biological diversity value. Owners of NHP sites are encouraged to become informed stewards of the property and to consider working with the local community, nonprofit groups, or the state to preserve the land permanently.

NHP designations are based on the records of the Natural Heritage Database, which lists documented sightings of endangered and threatened species. Information on particular sites may also be provided by the Nature Conservancy or by the NJDEP Endangered and Nongame Species Program, and especially through the latter agency's Landscape Project.

Mannington Township has within its borders 4 of 410 NHP sites in New Jersey: (1) the **Major Run NHP Site**, (2) the **Culliers Run NHP Site**, (3) the **Mannington Marsh NHP Site**, and (4) the **Mannington Meadows Macrosite NHP Site**. See **Map 13: Landscape Project Habitat Priorities**, on which the NHP sites are depicted.

The **Major Run NHP Site** is located along Major Run, a tributary of the Salem River, which forms a partial border with Pilesgrove Township. The site's delineation extends along Major Run from Pointers-Swedesboro Road (CR 620) and State Route 45. It is a rich wooded ravine, containing habitat for one critically imperiled plant species in New Jersey. A critically imperiled plant is a plant species that is extremely rare, with five or fewer occurrences, individual plants, or acres, in the entire state. The **Major Run NHP Site** has a biodiversity rating of B5, meaning the area is of general biodiversity interest.

The Culliers Run NHP Site is a floodplain in a wooded ravine along a stretch of an unnamed tributary of Culliers Run. Culliers Run is a tributary of Mannington Creek. The site is bound in part to the southeast by State Highway 45 and to the west by Bassett Road. Across Bassett Road to the southwest is a portion of the Salem River Wildlife Management Area. The Culliers Run site contains a good population of state endangered plant species, contiguous habitat for state endangered plant species, and a secondary boundary encompassing an undeveloped upland buffer. It has a biodiversity rating of B4, meaning the area is of moderate significance either because it is a possible site of a globally rare species or a state-imperiled species was documented on the site.

The **Mannington Marsh NHP Site** is a fresh intertidal marsh. Under drought conditions, some of the site's water may be brackish. The site extends southeast along Mannington Creek from Pointers Auburn Road. The border continues past State Route 45 for about a mile. Site boundaries encompass marshes on the edge of Mannington Creek; those marshes are primary habitat for rare plant species. A high quality incidence of two state-listed endangered plant

species, a low-quality occurrence of another state-listed endangered plant species, and two state endangered bird species have been documented at the site. The Mannington Marsh NHP Site also has a biodiversity rating of B4.

The Mannington Meadows Macrosite, part of the Salem River drainage, contains a tidal, brackish marsh and some marsh woodland on the edge. The site borders, extending west into Pennsville and southeast almost to the Mannington-Alloway border, include Mannington Meadow and Mannington Creek. The border also encloses the Mannington Marsh NHP site. The Mannington Meadows Macrosite supplies feeding and resting habitat to wintering birds, including a state endangered bird species. The Mannington Creek portion of the site

encompasses a nest site for a state endangered bird species. The Mannington Meadows Macrosite has a biodiversity rating of B4.

The Natural Heritage Database also lists for Mannington several species of threatened and endangered plants and animals, or rare natural communities that have been found in other parts of the borough and township. The sighting records for the plants (only) are shown on topographic maps. These indicate where the sightings occurred, although the map information is deliberately nonspecific. The principal locations with the rarest plant or community records are wide areas along Mannington Meadow, Kates Creek Meadow, and Pine Island Meadow; along Mannington Creek; to the



Photo by Nicholas Culver

An Eastern tiger swallowtail on a butterfly bush. This butterfly is one of the most attractive local species and still fairly abundant.

south near the border with Quinton; near the northern border toward Interstate 295; and around Mannington Hill. The Natural Heritage Database's individual records of animals have been incorporated into the Landscape Project, but plant listings are not a basis for the modeling.

It is important to note that the Natural Heritage Database lists primarily those sightings that have been submitted to it, along with some ecological community data. It incorporates both historically and recently documented sightings. Areas without sightings may never have been surveyed. Conversely, land use in areas with sightings may have changed considerably over recent years, and the species once found there may be gone. Local surveys to update the database and regular consultation of records before any development is approved are two measures that would help to increase the protection of threatened and endangered species.

See Appendix H: Threatened and Endangered Species in Mannington Township for information from the Natural Heritage Database.



Photo by Nicholas Culver

Sunset over Mannington Meadows

THE BUILT ENVIRONMENT

POPULATION

The 1990 U.S. Census listed a population of 1,693 residents for Mannington Township. By the 2000 Census, Mannington's population had decreased by 7.9 percent to 1,559 residents. The largest population drop between 1990 and 2000 was in the group-quarters population, which decreased from 258 to 140 persons within the decade. The household population of the township declined by only 16 persons, or 1.1 percent of the 1990 population.

According to 2000 U.S. Census data, the majority (66.5 percent) of Mannington's housing units are single-family, owner-occupied homes. Housing is scattered along county roads and many homes are built on single lots adjacent to active farms. A concentration of housing lines State Route 45 near Salem City.

According to the 2000 Census, 22.6 percent (352 residents) of Mannington's population are under the age of 18. Of those residents under 18 years of age, approximately 266 are children between the ages of 5 and 18. This age group represents those residents who are most physically active in the community and most likely to use public recreational facilities.

TRANSPORTATION

U.S. Route 40 (Harding Highway) to the north of Mannington, completed in 1927, serves as a transportation route within and out of Salem County. In 1951, Route 40 was connected to the New Jersey Turnpike in Deepwater, providing easy access between Pennsylvania, New Jersey, and Delaware. The NJ Turnpike serves as a significant transportation artery for the entire region. Exits northwest of Mannington at Deepwater provide access to and from Mannington via County Road 540 (Hawks Bridge Road). U.S. Highway 295 also provides access to the north and west, with exits at Deepwater and State Route 48. Also in 1951, the Delaware Memorial Bridge opened, replacing a ferry service, which enabled easy travel between Delaware and New Jersey.

Although not in Mannington, State Route 55, constructed between 1965 and 1989, increases accessibility to and from Salem County with an exit (39) to U.S. Route 40. It has dramatically increased the speed with which residents can access other parts of southern New Jersey. State Route 45 (known as Salem-Woodstown Road in Salem County) is a significant northeast-southwest road in Mannington, serving as a route to both Woodstown and Salem City.

In Mannington, County Routes 540 (Hawks Bridge Road), 603 (Alloway-Woodstown Road), 620 (Kings Highway), and 657 (Quaker Neck Road) are considered rural major collectors by the New Jersey Department of Transportation. Other county roads within Mannington are Routes 631 (Haines Neck Road), 646 (Pointers-Auburn Road), 653 (Acton Station Road), 659 (Clancy Road), 669 (Cheney Road), and 679 (Cemetery Road). These roads provide access and connections within the township and county. Additional roads provide more local connections.

In addition, buses, trains, and airplanes operate in the township. Bus routes connect Mannington to the nearby communities of Woodstown, Salem, Quinton, Pennsville, Carney's Point, and Penn's Grove. New Jersey Transit bus stops in Mannington are at the Salem County Vo-Tech and at Memorial Hospital. Mannington is also served by a freight rail line. The line, owned by Salem County and leased to the Southern Railroad Company of New Jersey, serves Mannington Mills as well as nearby Anchor Glass and the Port of Salem. Recent funding has provided for rehabilitation of the 18-mile deteriorating railroad. In addition to bus and rail service, the township is also home to a private airfield.

UTILITIES AND SERVICES

Drinking Water

Most residences in Mannington Township are supplied with drinking water by private wells. Several institutions in the township are supplied drinking water from public systems located outside the township. The Salem City water department provides drinking water to Memorial Hospital, the Salem County Nursing Home, the Bank, and Mannington Mills. Several private residences along this line are also served by Salem City water. The Woodstown Department of Public Works provides drinking water to the county complex containing the Salem County Correctional Facility and Salem County Career and Technical High School. The Mannington elementary school, Remsterville Learning Center, and Michael Catalano farms utilize noncommunity water systems.

The public drinking-water wells that serve Mannington residents are listed in *Table 15: Public Water Supply Wells* on page 56. An explanation of non-community wells is also found there, along with *Table 16: Public Non-Community Wells*. Map 11: Public Water Supply Wells shows their locations.

Sewer

Residences in Mannington utilize private sewer systems, although a few institutions in the township utilize public sewer. Public sewage treatment is provided to the Memorial Hospital, the nursing home, the bank, and Mannington Mills through the Salem Water and Sewer Department. The Woodstown Department of Public Works provides sewer service to the Salem County complex that contains the Salem County Correctional Facility and Salem County Career and Technical High School.

See Map 15: Approved Sewer Service Areas (2004) for the location of the currently approved sewer service area.

Municipal Services

Trash and Recycling

Municipal pickup service for trash and recycling is available in Mannington. Trash is picked up weekly, and each household is limited to 10 bags of trash per week. Plastics, paper, cardboard, aluminum, tin cans, and glass are collected with the trash on a rotating basis. Residents drop off hazardous waste at the Salem County Solid Waste Facility in Alloway during biannual household hazardous waste collection days.



Source: DVRPC

Walls and gates made from recycled bottles, along with other artwork, at a Mannington residence.

Education

Mannington has its own elementary school. Mannington Township School educates about 180 students each year, providing education from the pre-kindergarten level through the eighth grade. The school also has a special education program. After completing eighth grade at the Mannington Township School, children attend Salem High School or one of the vocational or academy schools in Salem County. Salem High School, located in Salem City, serves about 550 students each year from Salem City, Elsinboro, Lower Alloways Creek, Mannington, and Quinton.

The New Jersey Regional Day School in Mannington provides special education for students from Cumberland, Gloucester and Salem counties. The school serves students ages 5 through 21. In the 2004-2005 school year, the school enrolled 52 students.

Mannington also supports the Salem County Career and Technical High School. The school serves about 600 students in grades nine through twelve. Both full and share-time students attend classes.

Parks and Recreation

Fenwick Grove Park and Fenwick Grove Recreation Area provide Mannington residents with park facilities. The small Fenwick Grove Park is a Salem County park featuring a limited picnic area. Fenwick Grove Recreation Area, maintained by the township, was created in 1978-79 with funds from the Green Acres program. This park features a baseball field and basketball hoop.

In addition to the two Fenwick facilities, Mannington also contains a large portion of the dispersed 2,695-acre Salem River Wildlife Management Area. Parts of the wildlife management area also fall within Carneys Point and Pilesgrove townships. Encompassing tidal wetlands, wooded swamps, and farm fields, the area is designed to preserve and restore upland buffers.

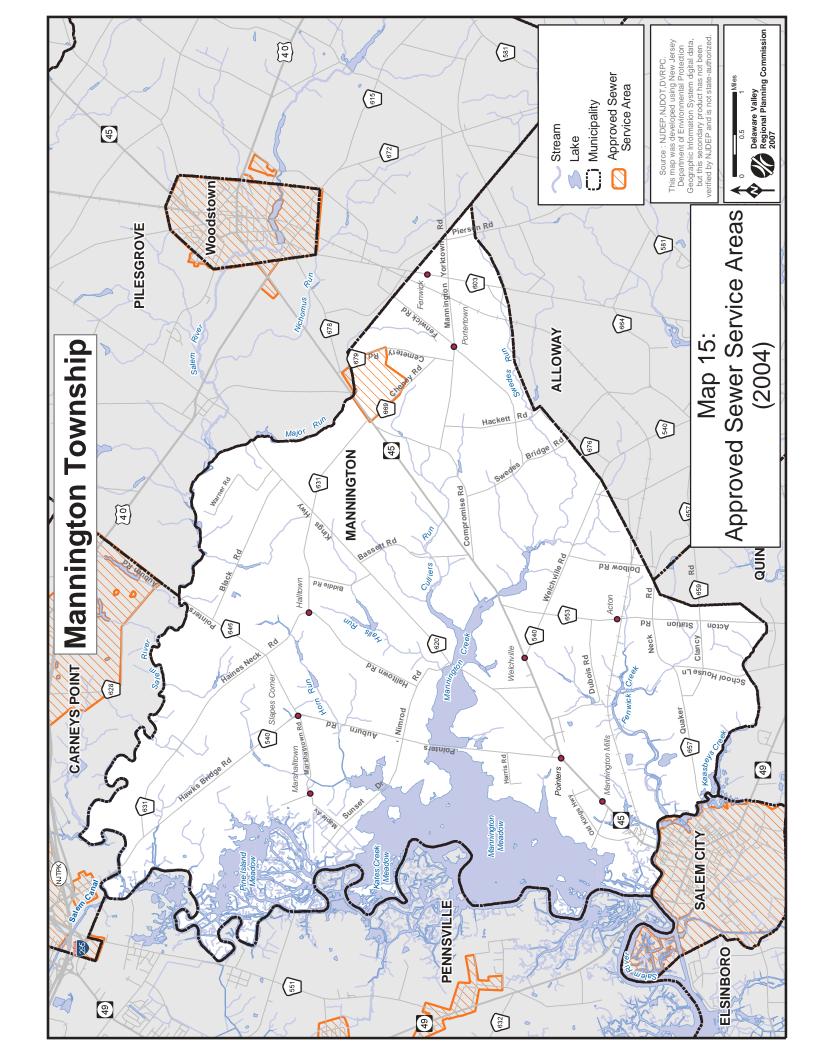
The land protects the Salem River and Mannington Meadows from pollution and disturbance. The Salem River Wildlife Management Area is a premier Atlantic Flyway migratory waterfowl habitat and provides habitat for deer, waterfowl, native pheasant, bald eagles, mute swans, Canada geese, and more. The New Jersey Division of Fish and Wildlife Bureau of Land Management administers the land.

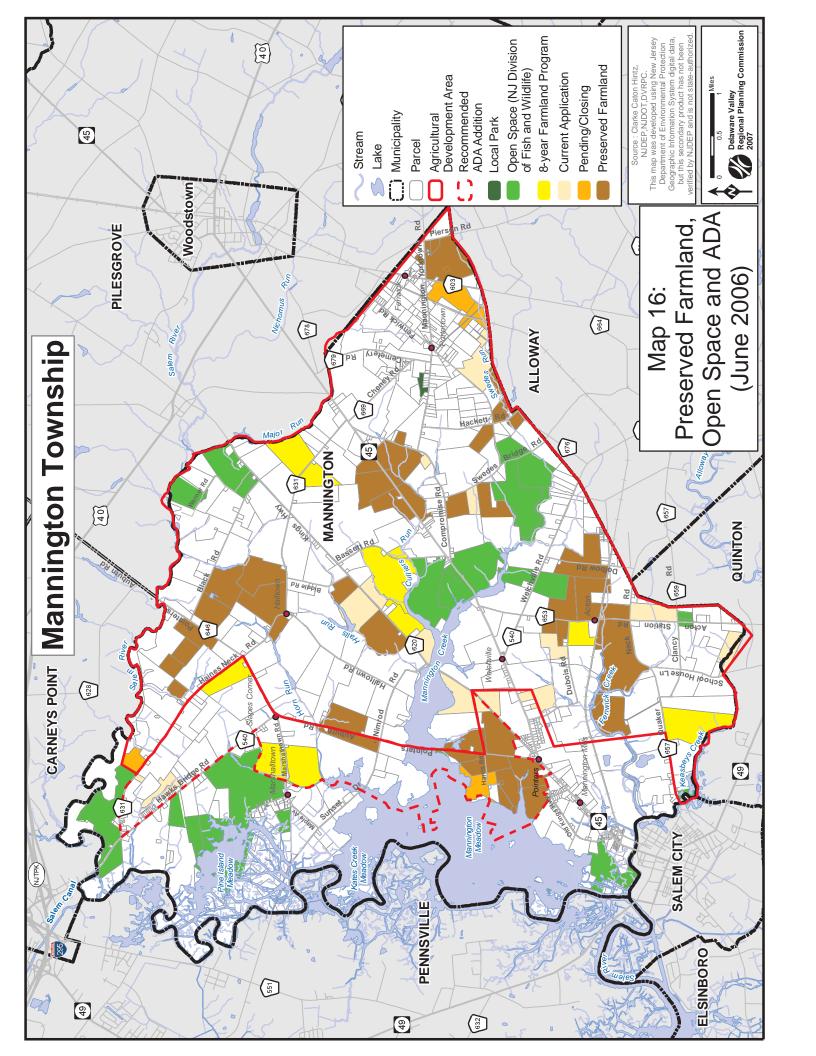
See Map 16: Preserved Farmland, Open Space and ADA (June 2006), which shows the amount of preserved farmland within the township and the boundaries of the County-approved Agricultural Development Area – the region within Mannington Township where farmland preservation is encouraged and authorized.



Source: DVRPC

Donald and Irene Emel's farm





HISTORIC RESOURCES

Mannington has two sites – the William Smith House and the Richard Brick House – on the National and State Registers of Historic Places. Five additional sites were issued a State Historic Preservation Office (SHPO) Opinion, which determines if sites are eligible for inclusion on the State Register of Historic Places.⁶ One additional site was issued a Certification of Eligibility (COE)⁷.

See *Table 19* below for significant recorded historical sites in Mannington.

Table 19: Sites Listed on the National & State Registers of Historic Places in Mannington and Sites with State Historic Preservation Officer Opinions or Certificates of Eligibility

Name	Location	Register	ID#
William Smith House	NJ Route 45 and Bassett Road	Federal and State	Federal: 94000008; State: 2437
Richard Brick House	Compromise Rd	Federal and State	Federal: 76001183; State: 2435
Hackett House	119 Hackett Road	COE	State: 4168
Mannington Blacksmith Shop Site	NJ Route 45 and Acton Station Road	SHPO Opinion	State: 2436
Mannington Township Hall	NJ Route 45 / Salem-Woodstown Road at Welchville-Alloway Road	SHPO Opinion	State: 2900
Salem County Alms House and Insane Asylum	900 NJ Route 45	SHPO Opinion	State: 4343
Salem Motor Vehicle Inspection Station	185 NJ Route 45	SHPO Opinion	State: 2576
Woodnut Pottery Site		SHPO Opinion	State: 2438

Source: New Jersey State Historic Preservation Office, Last updated, July 20, 2006

⁶ Filing an Environmental Impact Statement (EIS) usually prompts the issuance of a State Historic Preservation Office Opinion. Private individuals, companies, organizations, or governments that use federal funding are often required to file an EIS, which may result in the NJDEP recognizing possible threats to certain historic sites and identifying those sites as eligible for listing on the State Register of Historic Places.

⁷ A Certification of Eligibility (COE) is issued by a New Jersey State Historic Preservation Officer. For properties not already listed on the New Jersey Register of Historic Places, a COE satisfies a prerequisite to apply for funds from the New Jersey Historic Trust, as well as several county preservation funding programs.

Historic Homes in Mannington

The historic homes and public buildings of Mannington are an important part of the area's historic record and local culture. The historic homes, along with the farms they stand on, contribute substantially to the rural viewscapes of the township. A remarkable number of historic homes have survived, many with only minor, reversible alterations, and, at this time, there are relatively few modern intrusions into most parts of the township. Mannington's historic homes and public buildings are an irreplaceable resource, which should be preserved for future generations.

During the early days of Fenwick's colony, the Proprietor (and later his estate) sold or granted very large parcels of Mannington land to first generation Quaker immigrants including John Pledger Sr., Hypolyte LeFevre, James Sherron, Samuel Hedge, Bartholomew Wyatt, William Hall, Samuel Jennings, and Anthony Sharp. These early landowners established plantations, farmed the land, and built fine dwellings. Eventually they began the process of dividing up their vast estates. Large tracts of land were given or bequeathed to their children, or sold to others outside of the family. Additional houses were built on these farms. The land use remained agricultural because of the rich soil and the numerous streams that facilitated transportation of farm products. A traditional farming lifestyle was established and handed down from generation to generation.

The process of dividing the land continued throughout the 18th and 19th centuries, up until around 1860. At that point, the size of an average family farm had shrunk to around 100 acres, which must have been the minimum economically sustainable size at that time. From the mid-19th century on, many children reared in Mannington who wanted to farm migrated to the Midwest to find adequate land. Very few new farm houses were built in Mannington after 1860, but active farming on the existing farms continues up to the present.

The numerous homes that survive in Mannington span the years between the founding of Fenwick's colony to the end of the land dividing process. Some well preserved examples of 18th century architecture include the pre-1717 James Barrett House, the circa 1720 Kiger House, the 1727 Pledger House, the circa 1730 William Nicholson House, the 1750 Richard Brick House, and the circa 1790 Waldac Farm. Some prime examples of 19th century architecture include the 1813 Jacob Fox House, the 1825 Hollyholme, the circa 1830 Magotha, the circa 1840 Benjamin Bassett House, and the circa 1845 Tidemill. Some important houses contain both 18th and 19th century elements, including the Boxwoods, Forkland, and the Bartholomew Wyatt House. There are few examples of later Victorian farmhouses, an exception being the Lawerence House. Most historic homes exist in the context of actively cultivated farmland, and many retain old, original outbuildings, which enhance their farmyards and compliment the houses.

The historic homes and public buildings of Mannington have been documented in an architectural inventory, which is included as an appendix to this report – **Appendix I: Mannington Historical Site Inventory**. The inventory includes pictures, addresses, and brief descriptions of 56 Mannington historic homes and public buildings. **Map 17: Historic Inventory** shows the approximate location of each structure in the township.

The current inventory should not be considered completely comprehensive. The descriptions are brief; there is much additional information that was excluded because of space limitations. There are also additional old houses in Mannington that could have been included if more time was available for research. A list of these houses is presented in Appendix I, following the Inventory of Historic Houses.

Municipal Protection of Historic Resources

The National Park Service and the New Jersey SHPO jointly administer the Certified Local Governments (CLG) program, which provides technical assistance and funding for community-based preservation efforts. As of October 2003, no municipalities in Salem County are CLGs. To participate, a municipality must maintain a historic preservation commission, survey local historic properties, provide opportunities for public participation in preservation activities, and develop and enforce local preservation laws. If a community were to become a CLG, it would be eligible to draw on an exclusive pool of matching federal and state funds for program implementation, and rehabilitation work consistent with historic preservation standards.

There are also federal incentives to individuals, organizations or firms who own historic properties and are interested in historic preservation. Interested parties can take advantage of the Rehabilitation Investment Tax Credit, a federal tax incentive to encourage the preservation and reuse of older income-producing properties, including offices, apartment buildings and retail stores.

Investing in historic preservation efforts can provide municipalities with important and impressive returns. Private and public efforts to preserve and rehabilitate historic structures create attractive places to live, work and play. Furthermore, historic preservation maintains a municipality's character, distinctly separating it from other rural and suburban communities, for both new and established residents.



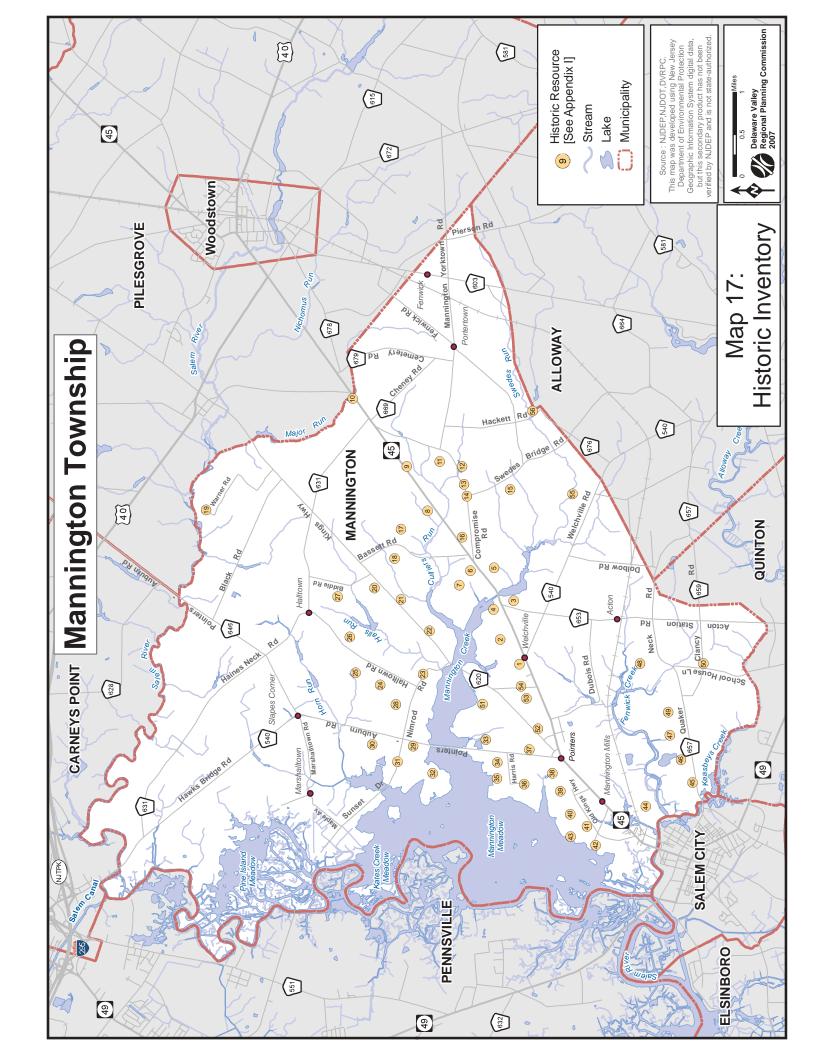
Source: DVRPC

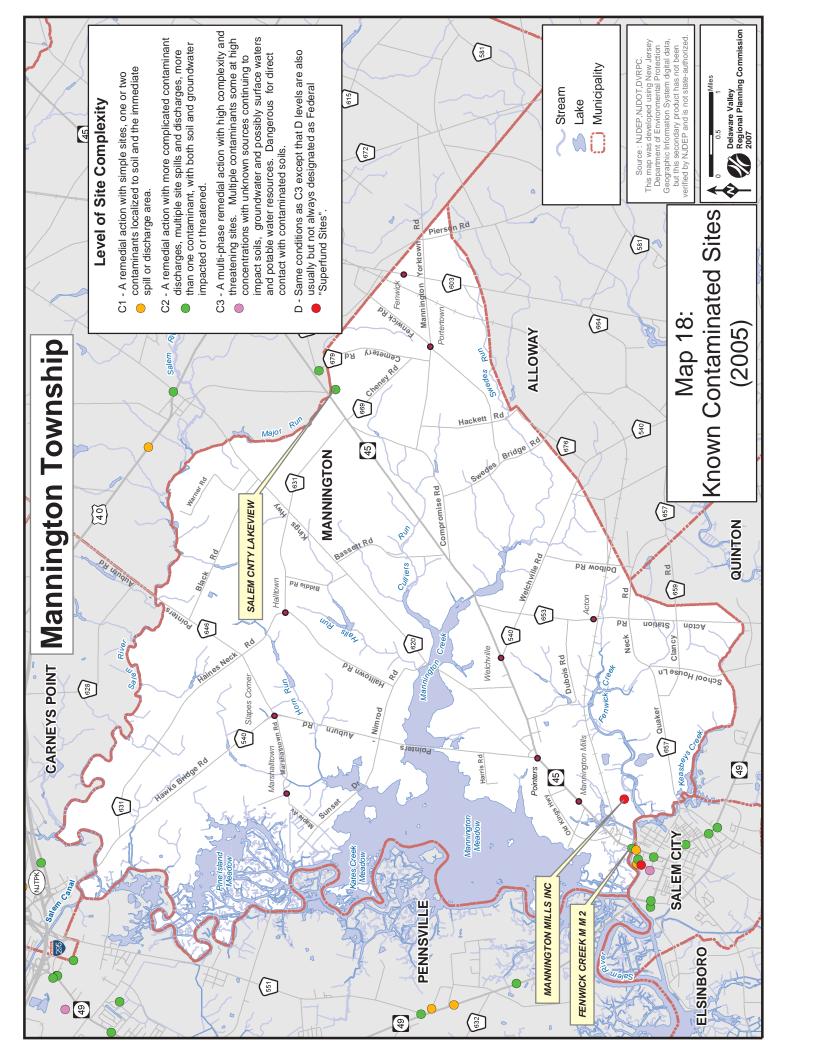
18th century house on Compromise Road built by Richard Brick (See #12 in the Historic House Inventory for details)



Source: DVRPC

Haines Neck United Methodist Church, founded in 1826. The current building was erected in 1888. In 1927 it was raised to permit the addition of a basement.





ENVIRONMENTAL ISSUES

KNOWN CONTAMINATED SITES

NJDEP's 2006 inventory of Known Contaminated Sites reported 114 contaminated sites in Salem County. Three of these sites are located in Mannington. See **Appendix J: Known Contaminated Sites**. See also **Map 18: Known Contaminated Sites** (2005).

The New Jersey *Known Contaminated Sites List* includes former factory sites, landfills, locations of current or former leaking underground storage tanks, sites where chemicals or wastes were once routinely discharged, and places where accidents have resulted in spills and pollution. Contamination may have affected soil, groundwater, surface water, or a combination of site conditions. The most dangerous sites, from a human health standpoint, can be listed as Superfund sites, which make them eligible for federal cleanup funds. Other sites are handled by state or individual programs, or through private funds. There are six active Superfund sites in Salem County, none of which are in Mannington.

RADON

Radon is a radioactive gas that comes from the natural decay of uranium found in nearly all soils. It is invisible, odorless, and tasteless. It moves up through the ground to the air above, and into all types of homes through cracks and other holes in foundations. A build-up of radon-contaminated air (internal alpha particle exposure hazard) within a home can pose a long-term health hazard to residents, specifically for lung cancer. The only method of detection is to conduct a test for alpha particles in the air within a home. Fortunately, radon testing is inexpensive. All radon test results conducted in the state are reported to DEP by certified companies, which perform the tests or manufacture the test kits. This data is used to classify municipalities into a three-tier system, which identifies the potential for homes with indoor radiation problems.

NJDEP classifies municipalities into three categories – high (Tier 1), moderate (Tier 2), or low (Tier 3) – as to the risk of having high radon levels. Mannington is listed as a Tier 2 municipality with moderate potential of having high radon levels in homes.

The criteria for a Tier 2 municipality designation is that 5 to 25 percent, of 25 or more homes tested, have radon concentrations greater than or equal to 4.0 picocuries per liter in air. The level at which homeowners should take immediate action is 4.0 picocuries per liter in air. If radon levels are high in a home, NJDEP suggests that the homeowner take the following actions: (1) prevent radon from entering the house by repairing cracks and insulation and (2) dilute radon concentrations currently in the house by installing a radon extraction system and/or frequently ventilating indoor air. NJDEP maintains www.njradon.org as an information source for concerned citizens. Free information packets are available upon request. All companies conducting radon testing and mitigations are certified by NJDEP and listed on their website.

OTHER ENVIRONMENTAL CONCERNS

Toxic Releases

According to the U.S. EPA annual Toxics Release Inventory (TRI), on- and off-site disposal or other releases of toxic chemicals to the environment by Mannington Mills was 2,002 pounds in 2004. Six pounds of the total releases were point air source emissions, and 1,996 pounds were disposed of in landfill.

Also according to the U.S. EPA annual Toxics Release Inventory (TRI), DuPont's Chambers Works facility in Deepwater, Salem County ranks high in the release of toxic chemicals to the environment in New Jersey. In 2004 (the most recent data available), approximately 4.05 million pounds of toxic chemicals were released to land, air, and water by the facility.

The Chambers Works facility is located in Deepwater, about two miles northwest of the Mannington border, on the Delaware River. Air releases from industrial sources pose a direct health and environmental risk to the Mannington area, particularly with prevailing winds from the west.

Point source and fugitive air emissions accounted for about 1.1 million pounds of the toxic releases in Salem County during 2004. Chambers Works accounted for approximately 520,000 pounds of air pollutants, followed by the Deepwater Generating Station with over 503,000 pounds. Salem County, as a whole, ranks first statewide in toxic releases with a total of 12 facilities cumulatively releasing 4.71 million pounds.

PSE&G Salem Nuclear Generating Station

The Mannington border is less than 10 miles north of three Public Service Electric & Gas (PSE&G) nuclear reactors – Salem 1, Salem 2 and Hope Creek – located in Lower Alloways Creek Township. The southern portion of Mannington Township is in Emergency Planning Zone 4. This area is in the "Plume" Zone, which extends out in a ten-mile radius of the facility. The Plume Zone is the area in which immediate evacuation and other protective actions would be taken in the event of a nuclear accident.

Historic Pesticides

New Jersey is one of the first states in the nation to address issues relating to toxic pesticide residuals, such as dichloro-diphenyl-trichloroethane (better known as DDT), arsenic, and lead that remain in the soil from past agricultural operations. In 1996, NJDEP convened a task force to study the extent of the historic pesticide problem in New Jersey and to develop strategies for protecting human health. The task force's findings were issued in an April 1999 report (see *Sources*). While the task force examined 18 agricultural sites throughout New Jersey (none in Salem County), it is estimated that 5 percent of the state's land area is impacted by residues from agricultural pesticides. The primary human health concern of residual contamination is the

ingestion of contaminated soil. Therefore, small children who may ingest soil are at the greatest health risk. This issue may affect residents of homes and subdivisions built on former cropland and orchards. Homeowners can take precautions such as maintaining grass coverage and washing hands and toys after playing in exposed soil. Some developers may be willing to address this problem by testing and removing the existing topsoil and bringing in clean topsoil before construction commences.



Photo by Nicholas Culver

Spraying the crops.



Photo by Nicholas Culver

Mannington Meadows

SOURCES OF INFORMATION

Brief History

- A. G. Lichtenstein & Associates, Inc., *The New Jersey Historic Bridge Survey*, compiled for the New Jersey Department of Transportation Bureau of Environmental Analysis and the Federal Highway Administration, New Jersey Division, September 1994
- Culver, Suzanne, personal communication concerning when certain buildings were constructed in the township, June 29, 2006
- Environmental Resource Inventory for the Township of Harrison, Delaware Valley Regional Planning Commission, April 2005
- Environmental Resource Inventory for the Borough of Woodstown and for the Township of Pilesgrove, Delaware Valley Regional Planning Commission, September 2005
- History of the Farms and Owners Since 1860 (Well-Known Local Writer Gives Interesting Facts and Figures Concerning Persons and Their Homes Since His Boyhood Days), from Salem Sunbeam, February 21, 1908
- Kraft, Herbert C., *The Lenape: Archeology, History, and Ethnography*, Newark, New Jersey: New Jersey Historical Society, 1986
- Mannington Mills, Inc., http://www.mannington.com
- Mounier, R. Allen, Looking Beneath the Surface: The Story of Archeology in New Jersey, New Brunswick, NJ: Rutgers University Press, 2003
- Salem County Heritage, Salem County Planning Board, 1967
- Salem County Tercentenary Committee, *Fenwick's Colony: Salem County Pictorial, 1675-1964*, Sunbeam Publishing Company, Salem, New Jersey, 1964
- Snyder, John P., *The Story of New Jersey's Civil Boundaries*, 1606-1968, Bulletin 67, Bureau of Geology and Topography, Trenton, New Jersey: 1969
- Stansfield, Jr., Charles A., A Geography of New Jersey: The City in the Garden, New Brunswick, NJ: Rutgers University Press, 1998
- The Way It Used To Be, Vol. 1, No. 1, Salem NJ, March 1975
- Wright, Ruthann, Mannington Township Historian, unpublished document on Mannington history

Natural Resources

Physiography

- Dalton, Richard "Physiographic Provinces of New Jersey," New Jersey Geological Survey Information Circular, 2003, http://www.state.nj.us/dep/njgs/enviroed/freepubs.htm#ic
- Environmental Resource Inventory for the Borough of Woodstown and for the Township of Pilesgrove, Delaware Valley Regional Planning Commission, September 2005
- New Jersey Geological Survey, "The Geology of New Jersey," http://www.state.nj.us/dep/njgs/enviroed/freedwn/psnjmap.pdf

- Stansfield, Jr., Charles A., A Geography of New Jersey: The City in the Garden, New Brunswick, NJ: Rutgers University Press, 1998
- U.S. Geological Survey, "Geologic Provinces of the United States: Atlantic Plain Province," http://geology.wr.usgs.gov/parks/province/atlantpl.html

Soils

- C. Smith, Soil Scientist, NJ USDA, personal communications concerning soils map units and soil classifications.
- Environmental Resource Inventory for the Borough of Woodstown and for the Township of Pilesgrove, Delaware Valley Regional Planning Commission, September 2005
- Soil Survey Staff, Natural Resources Conservation Service, United States Department of Agriculture. Official Soil Series Descriptions, http://soils.usda.gov/technical/classification/osd/index.html,
- Natural Resources Conservation Service, United States Department of Agriculture, *National Soil Survey Handbook*, Part 622 (00-Exhibit 1), http://soils.usda.gov/technical/handbook/contents/part622.html
- Natural Resources Conservation Service, United States Department of Agriculture. Soil Data Mart, Brief Map Unit Description; Selected Soil Interpretations: ENG-Dwellings w/o Basements, ENG Dwellings with Basements, and ENG-Disposal Field; http://soildatamart.nrcs.usda.gov/

Climate, Precipitation and Storm Events, and Growing Seasons

- Environmental Resource Inventory for the Borough of Woodstown and for the Township of Pilesgrove, Delaware Valley Regional Planning Commission, September 2005
- Natural Resources Conservation Service, United States Department of Agriculture:
 - "Climate Reports (Narratives and Tables) for Soil Survey Regions of the U.S.," Salem.doc, http://www.wcc.nrcs.usda.gov/cgibin/soil-nar-state.pl?state=nj
 "Field Office Guide To Climatic Data," http://www.wcc.nrcs.usda.gov/climate/foguide.html#toc
 - Frost, Growth, TAPS, and WETS station information; ftp://ftp.wcc.nrcs.usda.gov/support/climate
- Office of the New Jersey State Climatologist:
 - "The Climate of New Jersey," http://climate.rutgers.edu/stateclim/?section=njcp&target=NJCoverview "Monthly Station Normals," http://climate.rutgers.edu/stateclim_v1/norms/monthly/index.html
- U.S. National Arboretum, 1990 USDA Plant Hardiness Zone map, http://www.usna.usda.gov/Hardzone/ushzmap.html

Surface Water Resources and Groundwater

- Fair, Abigail, Freshwater Wetlands protection in New Jersey. A Manual for Local Officials. Mendham, NJ, ANJEC Association of New Jersey Environmental Commissions, 2004. www.anjec.org
- Barnett, K., NJ Department of Environmental Protection, Bureau of Water Allocation, Personal communication concerning which aquifers are tapped by the domestic wells in Mannington, July 28, 2006
- Environmental Resource Inventory for the Borough of Woodstown and for the Township of Pilesgrove, Delaware Valley Regional Planning Commission, September 2005

- Johnson, Melissa L. and G. Charles, Emmanuel, "Hydrology of the Unconfined Aquifer System, Salem River Area: Salem River, and Raccoon, Oldmans, Alloway, and Stow Creek Basins, New Jersey," 1993-94, U.S. Geological Survey, Water Resources Investigations Report 96-4195, West Trenton, NJ: 1997
- "Land Use Land Cover Classification System" (Derived from: A Land Use and Land Cover Classification System for Use with Remote Sensor Data, U. S. Geological Survey Professional Paper 964, 1976; edited by NJDEP, OIRM, BGIA, 1998, 2000, 2001.) http://www.state.nj.us/dep/gis/digidownload/metadata/lulc95/anderson.html
- New Jersey Department of Environmental Protection:

Bureau of Freshwater and Biological Monitoring, "AMNET," http://www.state.nj.us/dep/wmm/bfbm/amnet.html

Bureau of Geographic Information Systems, http://www.state.nj.us/dep/gis/

Bureau of Water Quality Standards and Assessment, "New Jersey 2004 Integrated Water Quality Monitoring And Assessment Report," and "New Jersey 2006 Integrated Water Quality Monitoring and Assessment Report" at http://www.state.nj.us/dep/wms/bwqsa/integratedlist2006Report.html

Division of Fish and Wildlife, Endangered and Non-Game Species Program, Center for Remote Sensing and Spacial Analysis, (Rutgers University),

http://www.dbcrssa.rutgers.edu/ims/vernal/graphics.htm

Division of Land Use Regulation, http://www.state.nj.us/dep/landuse/

Division of Watershed Management, "TMDL for Fecal Coliform to Address Three Streams in the Lower Delaware Water Region, Proposed May 2005"; "TMDL for Fecal Coliform to Address 27 Streams in the Lower Delaware Water Region, Approved Sept 2003"; http://www.state.nj.us/dep/watershedmgt/tmdl.htm#segments

Division of Water Quality, "Municipal Stormwater Regulation Program," http://www.state.nj.us/dep/dwq/municstw.html

Water Monitoring and Standards, "Surface Water Quality Standards," N.J.A.C. 7:9b; http://www.state.nj.us/dep/wmm/sgwqt/swqsdocs.html

Open Public Records Act, "Active Permit List,"

http://datamine.state.nj.us/DEP OPRA/OpraMain/report?report=NJPDES+Active+Permit+List,

Open Public Records Act, DEP Data Miner, "What Non Community Water Systems Serve My Town?" http://datamine.state.nj.us/DEP_OPRA/OpraMain/report?report=What+Non+Community+Water+Systems+Serve+My+Town, Accessed May 19, 2006

Open Public Records Act, DEP Data Miner, "What Community Water Systems Serve My Town?" http://datamine.state.nj.us/DEP_OPRA/OpraMain/prompt_handler?report=What+Community+Water+Systems+Serve+My+Town&Select+County+-+Municipality%3A=Salem++Mannington+Twp¶m, accessed May 16, 2006

- U.S. EPA, Region 2 Water, "New Jersey Coastal Plain Aquifer," http://www.epa.gov/Region2/water/aquifer/coast/coastpln.htm
- U.S. Geological Survey, "USGS Water Data For New Jersey" National Water Information System: Web Interface http://nwis.waterdata.usgs.gov/nj/nwis
- U.S. National Park Service. Nationwide Rivers Inventory: http://www.nps.gov/ncrc/programs/rtca/nri/auth.html
- Voronin, Lois M., "Documentation of Revisions to the Regional Aquifer System Analysis Model of the New Jersey Coastal Plain," U.S. Geological Survey Water-Resources Investigations Report 03-4268, U.S. Department of the Interior, U.S. Geological Survey, http://pubs.usgs.gov/wri/wri03-4268/pdf/WRIR03-4268.pdf
- Washington Township Environmental Commission, *The Streams of Washington Township*, Washington Township, NJ, Desktop publishing by The Village Edit, 1995.
- Zapecza, Otto S., "Hydrologic Framework of the New Jersey Coastal Plain, Regional Aquifer-System Analysis," USGS Open File Report 84-730, U.S. Geological Survey, Trenton, New Jersey: 1984

Biological Resources

- Environmental Resource Inventory for the Borough of Woodstown and for the Township of Pilesgrove, Delaware Valley Regional Planning Commission, September 2005
- G. Arndt, Rudolf, "Annotated Checklist and Distribution of New Jersey Freshwater Fishes, With Comments on Abundance" *The Bulletin*, New Jersey Academy of Science, Vol. 49, No. 1, Spring 2004, p.1-33

New Jersey Audubon Society:

"The New Jersey Important Bird and Birding Areas Program,"

http://www.njaudubon.org/Conservation/IBBA/images/2%20PageBrochure.pdf

"NJ Important Bird and Birding Areas," http://www.njaudubon.org/Conservation/IBBA/

"What is an Important Bird Area?" http://www.audubon.org/bird/iba/iba_intro.html

"Mannington Meadows IBA Boundary" map and site information (data request, NJ Audubon Important Bird and Birding Areas Coordinator)

New Jersey Department of Environmental Protection, Division of Parks and Forestry, Office of Natural Lands Management, Natural Heritage Program, Data Request for Mannington Township: Rare wildlife species and habitat, Rare Plant Species and Ecological Communities Presently Recorded in the New Jersey Natural Heritage Database, National Heritage Grid Maps, National Heritage Priority sites. Also Salem County Rare Species and Natural Communities Recorded in the New Jersey Natural Heritage Database and Explanation of Codes Used in Natural Heritage Reports.

New Jersey Department of Environmental Protection, Division of Fish and Wildlife, "New Jersey's Endangered and Threatened Wildlife," http://www.state.nj.us/dep/fgw/tandespp.htm

Bobolink: http://www.nj.gov/dep/fgw/ensp/pdf/end-thrtened/bobolink.pdf Bog Turtle: http://www.nj.gov/dep/fgw/ensp/pdf/end-thrtened/bogtrtl.pdf

Eagle: http://www.nj.gov/dep/fgw/ensp/pdf/end-thrtened/baldeagle.pdf

Osprey: http://www.nj.gov/dep/fgw/ensp/pdf/end-thrtened/osprey.pdf

Vesper Sparrow: http://www.nj.gov/dep/fgw/ensp/pdf/end-thrtened/vespersparrow.pdf

"Checklists of New Jersey Wildlife," http://www.state.nj.us/dep/fgw/chklists.htm

"New Jersey's Landscape Project," http://www.njfishandwildlife.com/ensp/landscape/lp_report.pdf

New Jersey Department of Environmental Protection, Division of Science, Research and Technology, "Fish Smart, Eat Smart: A Guide to Health Advisories for Eating Fish and Crabs Caught in New Jersey Waters – 2006", http://www.state.nj.us/dep/dsr/2006fishadvisorybrochure.pdf

The Built Environment

Culver, Suzanne, personal communication concerning parks located in the township, June 29, 2006

Emel, D. Secretary, Salem City Water and Sewer Department, personal communication confirming service areas in Mannington, August 3, 2006

Environmental Resource Inventory for the Borough of Woodstown and for the Township of Pilesgrove, Delaware Valley Regional Planning Commission, September 2005

Green Acres Program, Open Space Database, http://www.state.nj.us/cgi-bin/dep/greenacres/facproc.pl,

Mannington Township 2006 Bulk, Recycling, Trash Collection Schedule

Mitchell, Frank, Superintendent of Public Works, Woodstown Public Works Department, personal communication confirming sewer and water service area in Mannington, July 7, 2006.

National Register of Historic Places, State Listings, New Jersey, Salem County, http://www.nationalregisterofhistoricplaces.com/NJ/Salem/state.html

- New Jersey Department of Environmental Protection, Division of Fish and Wildlife, "Wildlife Management Areas," http://www.nj.gov/dep/fgw/wmaland.htm
- New Jersey Department of Environmental Protection, Historic Preservation Office:

"New Jersey and National Registers of Historic Places, Salem County,"

http://www.state.nj.us/dep/hpo/1identify/lists/salem.pdf

"Identification of Historic Resources, New Jersey and National Registers of Historic Places," http://www.state.nj.us/dep/hpo/1identify/nrsr_lists.htm,

New Jersey Department of Environmental Protection, Open Public Records Act, DEP Data Miner:

What Non Community Water Systems Serve My Town?

http://datamine.state.nj.us/DEP_OPRA/OpraMain/report?report=What+Non+Community+Water+Systems+Serve+My+Town, Accessed May 19, 2006

What Community Water Systems Serve My Town?

http://datamine.state.nj.us/DEP_OPRA/OpraMain/prompt_handler?report=What+Community+Water+Systems+Serve+My+Town&Select+County+-+Municipality%3A=Salem+-+Mannington+Twp¶m, accessed May 16, 2006

New Jersey Department of Education, 2004-05 School Report Card, http://education.state.nj.us/rc/rc05/menu/33.html

New Jersey Department of Transportation, "2005 Straight Line Diagrams," http://www.state.nj.us/transportation/refdata/sldiag/_Booklet.pdf

New Jersey Department of Transportation, "Lettiere presents \$600,000 for Salem County freight rail project to promote jobs, economy," News Release, October 14, 2003 http://www.state.nj.us/transportation/press/2003releases/101403.htm

New Jersey Transit, "468 Penns Grove-Salem-Woodstown," bus schedule, http://www.njtransit.com/pdf/bus/T0468.pdf/

Salem County Board of Chosen Freeholders, "County Receives \$3 Million to Fund Railroad Improvement Projects," News Release, June 2, 2005, http://www.salemco.org/newsreleases/2005/railroad3million.html

Salem County Board of Chosen Freeholders, "Salem County is on the Move," News Release, February 14, 2006, http://politics.nexcess.net/pressrelease/2006/02/salem_county_board_of_chosen_f_2.html

U.S. Census Bureau, www.census.gov

U.S. Department of Commerce/NOAA and the U.S. Department of the Interior, "Marine Protected Areas of the United States," http://www3.mpa.gov/exploreinv/SiteProfile3.aspx?SiteID=NJ36

Environmental Issues

Environmental Resource Inventory for the Borough of Woodstown and for the Township of Pilesgrove, Delaware Valley Regional Planning Commission, September 2005

New Jersey Department of Environmental Protection, "DEP Releases New Radon Guidance To Help Remedial Efforts", press release, January 20, 2005, http://www.state.nj.us/dep/newsrel/2005/05_0004.htm

New Jersey Department of Environmental Protection, "Known Contaminated Sites in NJ Report Seventh Edition (Spring 2006)," Salem County, http://www.nj.gov/dep/srp/kcs-nj/salem/

To learn more about a contaminated site, contact one of the lead agencies overseeing the case or visit the web site: http://www.state.nj.us/dep/srp/. Site Remediation and Waste Management, formerly known as the Site Remediation Program, is a program unit within NJDEP that provides financial aid and technical guidance in cleaning up the state's more serious contaminated sites that pose a danger to

human health and the environment. SRWM maintains an inventory of 38,000 sites, of which 25,000 require no further remediation action. The bureaus within SRWM are listed in the table below for easy reference:

Lead Agencies:

Acronym	Bureau	Telephone No.	Acronym	Bureau	Telephone No.
BCFM	Contract & Fund Management	(609) 777-0101	BOMM	Operation, Maintenance & Monitoring	(609) 984-2990
ВСМ	Case Management	(609) 633-1455	BSCM	Southern Case Management (formerly BUST)	(609) 292-8761
BDC	Design & Construction	(609) 984-2991	CAS	Case Assignment Section	(609) 292-2943
BER-I	Emergency Response Region I	(973) 631-6385	INS	Initial Notice Section	(609) 633-1464
BER-II	Emergency Response Region II	(609) 584-4130	OBR	Office of Brownfield Reuse	(609) 292-1251
BFO-N	Field Operations - Northern Field Office	(973) 631-6401	OWR	Office of Wellfield Remediation	(609) 984-2990
BFO-S	Field Operations - Southern Field Office	(609) 584-4150	SA	Site Assessment	(609) 584-4280
BLRM	Landfill Compliance & Recycling Management	(609) 984-6650	STAR	Cleanup Star Program	(609) 292-1251
BNCM	Northern Case Management (formerly BEECRA)	(609) 777-0899			

Source: www.state.nj.us/dep/srp/

New Jersey Department of Environmental Protection Historic Pesticide Contamination Task Force. *Findings & Recommendations for the Remediation of Historic Pesticide Contamination*. Final Report March 1999. http://www.state.nj.us/dep/special/hpctf/final/hpctf99.pdf

New Jersey Department of Environmental Protection, "New Jersey Radon Potential," http://www.nj.gov/dep/rpp/radon/ctytiera.htm#17

New Jersey Office of Emergency Management:

"Descriptions of the Emergency Response Planning Areas for the Salem and Hope Creek Nuclear Generating Stations," http://www.state.nj.us/njoem/station_descriptions.html

"Emergency Preparedness Around New Jersey's Nuclear Generating Stations,"

http://www.state.nj.us/njoem/emb_nuclear_generating_stations.html

U.S. Environmental Protection Agency, TRI Explorer, "TRI On-site and Off-site Reported Disposed of or Otherwise Released (in pounds), for facilities in All Industries, for All Chemicals, Salem County, New Jersey, 2004", "TRI On-site and Off-site Reported Disposed of or Otherwise Released (in pounds), for facilities in All Industries, for All Chemicals, By County, New Jersey, 2004," http://www.epa.gov/triexplorer

CITATIONS

P.L. 93-205. Federal Endangered Species Act of 1973 (ESA).

P.L. 95-217. Federal Clean Water Act.

P.L. 96-510. Federal Comprehensive, Environmental Response, Compensations and Liability Act of 1980 (CERCLA).

P.L. 105-312. Federal Migratory Bird Treaty Act of 1918.

N.J.S.A. 12:5-3. Waterfront Development Act

N.J.S.A. 13:1B-15.151 et seq. New Jersey Endangered Plant Species Act.

N.J.S.A. 13:19-1 et seq. Coastal Area Facilities Review Act

N.J.S.A. 13:19-19. Tidal Wetlands Act

N.J.S.A. 23:2A et seq. New Jersey Endangered and Nongame Species Conservation Act of 1973.

N.J.S.A. 26:2D et seq. Radiation Protection Act.

N.J.S.A. 58:10A-1 et seq. New Jersey Water Pollution Control Act.

N.J.S.A 58:12A-26 et seq. The Private Well Testing Act.

N.J.S.A 58:16A-50 et seq. New Jersey Flood Hazard Area Control Act.

N.J.A.C. 7:7A et seq. New Jersey Freshwater Wetlands Protection Act Rules.

N.J.A.C.7:7-1.1 et seq. Coastal Permit Program Regulations

N.J.A.C. 7-7E-1.1 et seq. Coastal Zone Management Rules

N.J.A.C 7:8 et seq. Stormwater Management Rules.

N.J.A.C. 7:9B-1.12. New Jersey Surface Water Quality Standards.

N.J.A.C. 7:9E. Private Well Testing Act.

N.J.A.C. 7:13 et seq. New Jersey Flood Hazard Area Control.

N.J.A.C. 7:14A-2 et seq. New Jersey Pollution Discharge Elimination System – General Program Requirements.

N.J.A.C 7:15 et seq. Water Quality Management Planning Rule.

N.J.A.C. 10:1B. Open Public Records Act of 2002.



Source: DVRPC

Chrysanthemums at LaRosa's Greenhouses

APPENDICES

- A: Possible Vernal Pools in Mannington Township, Salem County
- **B:** Total Maximum Daily Loads Supplementary Information
- **C:** Private Well Testing Act
- **D:** Federal and State Conservation Programs for Farmers
- E: Mannington Meadows Important Bird Area
- F: Vertebrate Fauna of Mannington Township
- G: A List of Wild Plants Likely Occurring in Mannington Township
- H: Threatened and Endangered Species in Mannington
- **I:** Mannington Historical Site Inventory
- **J: Known Contaminated Sites**

This page left blank intentionally.

APPENDIX A: Possible Vernal Pools in Mannington Township, Salem County

	<u> </u>	1				1							l		l							l	
Vernal?		not surveyed																					
Y (UTM)	inates	4385166	4389458	4389586	4390833	4390819	4390308	4389917	4390024	4390080	4389852	4389917	4389758	4389703	4390230	4390435	4390294	4390044	4389920	4390053	4389944	4389366	4389114
X (UTM)	Coordinates	464919	459840	459800	460678	460762	461102	460970	460733	460823	460910	460839	460896	461077	459826	460027	459910	459888	459869	460003	460015	460212	460249
ID Number		227icp	289icp	290icp	291icp	292icp	293icp	297icp	298icp	299icp	300icp	301icp	302icp	303icp	304icp	305icp	306icp	307icp	308icp	309icp	310icp	311icp	312icp

Number	X (UTM)	Y (UTM)	Vernal?
313icp	461358	4390005	not surveyed
314icp	461289	4390094	not surveyed
315icp	459811	4389990	not surveyed
316icp	460513	4390818	not surveyed
319icp	460508	4390468	not surveyed
320icp	460587	4390398	not surveyed
321icp	460413	4390256	not surveyed
322icp	460596	4390157	not surveyed
324icp	460958	4390144	not surveyed
324icp	460958	4390144	not surveyed
329icp	461321	4390253	not surveyed
331icp	462146	4389716	not surveyed
332icp	460459	4389666	not surveyed
333icp	460309	4389700	not surveyed
334icp	460242	4389575	not surveyed
335icp	460320	4389	not surveyed
336icp	462889	4389158	not surveyed
337icp	462804	4389199	not surveyed
338icp	462752	4389219	not surveyed
339icp	462674	4389087	not surveyed
340icp	462426	4389260	not surveyed
341icp	462564	4389169	not surveyed
342icp	462033	4388241	not surveyed

ID Number	X (UTM)	Y (UTM)	Vernal?
343icp	462114	4388151	not surveyed
368icp	460121	4390920	not surveyed
1419icp	464772	4389111	not surveyed
1421icp	462694	4388690	not surveyed
1423icp	466181	4386004	not surveyed
1424icp	460973	4389084	not surveyed
1425icp	460980	4390514	not surveyed
1426icp	460984	4390654	not surveyed
1429icp	461492	4390447	not surveyed
1430icp	461419	4390192	not surveyed
1431icp	460625	4389368	not surveyed
1434icp	460212	4390446	not surveyed
2057ocp	470926	4385517	not surveyed
2058ocp	470890	4385368	not surveyed
2059ocp	470955	4385296	not surveyed
2060ocp	471295	4385437	not surveyed
2061ocp	471388	4385475	Yes
2093оср	470512	4385972	not surveyed
2094ocp	470644	4385991	not surveyed
2095ocp	470743	4385913	not surveyed
2096оср	470693	4385934	not surveyed
2097ocp	470689	4385878	not surveyed
2098ocp	470669	4385899	not surveyed

ID Number	X (UTM)	Y (UTM)	Vernal?
2099ocp	470642	4385872	not surveyed
2100ocp	470636	4385814	not surveyed
2101ocp	470794	4385729	not surveyed
2103ocp	470708	4385591	not surveyed
2104ocp	470856	4385609	not surveyed
2105ocp	470790	4385641	not surveyed
2106ocp	470772	4385714	not surveyed
2107ocp	470509	4385545	not surveyed
2108ocp	470391	4385316	not surveyed
2109ocp	470859	4385434	not surveyed
2110ocp	470935	4385392	not surveyed
2113ocp	469957	4385602	not surveyed
2113ocp	469957	4385602	not surveyed
2114ocp	470182	4385667	not surveyed
2115ocp	470119	4385726	not surveyed
2116ocp	470135	4385786	not surveyed
2117ocp	470297	4385528	not surveyed
2118ocp	470201	4384866	not surveyed
2119ocp	470138	4384772	not surveyed
2120ocp	470307	4384826	not surveyed
2121ocp	470594	4384653	not surveyed
2122ocp	469478	4384466	not surveyed
2123ocp	469560	4384410	not surveyed
2124ocp	469548	4384320	not surveyed
2125ocp	469519	4384231	not surveyed
2126ocp	469567	4384259	not surveyed
2127ocp	469605	4384263	not surveyed

ID Number	X (UTM)	Y (UTM)	Vernal?
2128ocp	469640	4384245	not surveyed
2129ocp	469592	4384141	not surveyed
2130ocp	469707	4384155	not surveyed
2131ocp	469815	4384346	not surveyed
2132ocp	469769	4384455	not surveyed
2133ocp	469673	4384505	not surveyed
2134ocp	469728	4384571	not surveyed
2135ocp	469728	4384479	not surveyed
2136ocp	470009	4384493	not surveyed
2137ocp	469629	4384434	not surveyed
2138ocp	469654	4384384	not surveyed
2139ocp	469614	4384368	not surveyed
2140ocp	470004	4384217	not surveyed
2141ocp	470012	4384152	not surveyed
2142ocp	470116	4384141	not surveyed
2143ocp	468617	4384652	not surveyed
2144ocp	468541	4384746	not surveyed
2145ocp	468478	4384617	not surveyed
2146ocp	468489	4384539	not surveyed
2147ocp	468478	4384455	not surveyed
2148ocp	468586	4384532	not surveyed
2149ocp	468986	4384508	not surveyed
2150ocp	468975	4384449	not surveyed
2151ocp	469081	4384549	not surveyed
2152ocp	469085	4384489	not surveyed
2153ocp	469027	4384346	not surveyed
2154ocp	469123	4384333	not surveyed

ID Number	X (UTM)	Y (UTM)	Vernal?
2155ocp	468787	4384426	not surveyed
2156ocp	470046	4384637	not surveyed
2157ocp	470074	4384477	not surveyed
2158ocp	470022	4384026	not surveyed
2159ocp	469684	4384113	not surveyed
2160ocp	469815	4384081	not surveyed
2161ocp	468682	4384095	not surveyed
2162ocp	468924	4384107	not surveyed
2163ocp	469845	4384994	not surveyed
2164ocp	470056	4384867	not surveyed
2165ocp	469901	4385135	not surveyed
2166ocp	469734	4386021	not surveyed
2172ocp	471873	4384731	not surveyed
2173ocp	471680	4384928	not surveyed
2178ocp	471819	4384562	not surveyed
2179ocp	471835	4384608	not surveyed
2180ocp	471954	4384616	not surveyed
2181ocp	471677	4384529	not surveyed
2251ocp	471607	4385032	not surveyed
2252ocp	471513	4384798	not surveyed
2278ocp	471005	4385714	not surveyed
2279ocp	470942	4385820	not surveyed
2280ocp	471112	4385742	not surveyed
2886ocp	464112	4379581	not surveyed
2895ocp	465550	4385204	not surveyed
4936ocp	472036	4384894	not surveyed
4939ocp	470345	4386357	not surveyed

Vernal?	not surveyed	Yes	not surveyed	Yes																							
Y (UTM)	4385438	4385055	4385186	4385146	4384835	4384826	4389488	4389384	4384558	4384288	4390448	4390255	4390058	4389938	4390270	4390379	4390182	4390263	4390186	4390450	4389397	4389281	4389198	4389200	4385231	4385401	4385628
X (UTM)	470322	471195	471120	471712	471737	471667	460811	460458	470050	468472	460039	459813	459898	459862	460399	460591	460586	461304	461394	461477	460608	462411	462556	462879	471153	470932	470768
ID Number	4940ocp	4942ocp	4943ocp	4944ocp	4945ocp	4946ocp	12293icp	12294icp	12342ocp	12343ocp	13252icp	13253icp	13254icp	13255icp	13256icp	13257icp	13258icp	13259icp	13260icp	13261icp	13262icp	13263icp	13264icp	13265icp	13323ocp	13324ocp	13325ocp

APPENDIX B: Total Maximum Daily Loads Supplementary Information

From TM	IDL Report	From TMDL Report: "Fecal Coliform in 27 Stream Segments in the Lower Delaware Water Region"	s in the L	ower Delawar	e Water Regio	n"	
Date Proposed	Date Date Proposed Approved	Station Name/Waterbody	Site ID	River Miles/Water- shed Acres	% Reduction Required (w/ MOS) – LA ¹	% Reduction Required – WLA ²	Implementation – Segment Specific Recommendations
04/21/03	Sept. 2003	Salem River at Woodstown and at Courses 04/21/03 Sept. 2003 Landing - watershed upstream of Salem River's confluence with Game Creek (in Carneys Point).	1482500 & 1482537	73.5 mi/ 27,211 ac	84%	84%	There are horse farms, dairy farms, a poultry farm, an agricultural products operation, and a rodeo in the watershed. Cattle were observed in the stream. Both Woodstown Lake and Avis Mill Pond attract large Canada Goose population. The Township of Woodstown receives sewer service; the remainder of the watershed is on septic systems. Monitoring: Long segment would benefit from fecal coliform sampling to narrow scope of impairment.
04/21/03	Sept. 2003	Two Penny Run at Danceys Corner and Courses 04/21/03 Sept. 2003 Lake (in Carneys Point). Full length of Two Penny Run & its watershed in Pilesgrove.	1482560	8.9 mi/ 4,989 ac	%06	%06	Majority of watershed is agricultural land, good buffer on one side of stream. Many horse farms as well as a large cow and sheep farm observed. Potential septic impacts from homes on septic systems, including trailer parks. Monitoring: coliphage to determine if septic systems are a source. Strategies: prioritize for EQIP/SCCSP funds to install agricultural BMPs.
From TIV	IDL Repor	From TMDL Report: "Fecal coliform to address 3 stream s	segments i	in the Lower	segments in the Lower Delaware Water Region"	ter Region"	
) 						The watershed that drains this segment is largely agricultural. It is

TMDL Report: "Fecal coliform to address 3 stream seg: Major Run at Sharptown – watershed upstream from confluence of Major Run and Salem River 14	ments in the Lower Delaware Water Region"	The watershed that drains this segment is largely agricultural. It is possible that manure application for fertilizer and livestock may be of concern. Small pockets of residences are present. Much of the segment has a wooded buffer. A lake is present above the sampling site. Monitoring: Additional fecal coliform monitoring is suggested in order to locate potential sources. Strategies: The lake area should be investigated for presence of excessive numbers of geese and if needed a goose management program should be implemented; prioritize for EQIP funds to install agricultural BMPs; Phase II stormwater program.
_	From TMDL Report: "Fecal coliform to address 3 stream segments in the Lower Delaware Water Region"	

¹LA = Load allocation from nonpoint and stormwater sources ² WLA = Waste load allocation from any point sources **Source: NJDEP Division of Watershed management**

APPENDIX C: Private Well Testing Act

The Private Well Testing Act (*N.J.S.A. 58:12A-26 et seq.*), passed in 2002 and administered by NJDEP, requires that well water be tested for contaminants when properties served by certain types of drinking water wells are sold or leased. The law does not prohibit the sale of property if the water fails one or more drinking water test standards. Rather, the fundamental goal of the PWTA is to ensure that purchasers and lessees of properties served by private potable wells are fully aware of the quality of the untreated drinking water sources prior to sale or lease. The state law allows the buyer and seller to determine which party will pay for the test, as well as what actions, if any, need to be taken if test results indicate a contaminant is present in the water above an applicable standard. However, individual county health rules may mandate that certain actions are required in order for a real estate transaction to be finalized.

The PWTA program requires that water be tested for primary contaminants (health-based) and secondary parameters (aesthetic characteristics). Primary contaminants are contaminants that may cause a potential health risk if consumed on a regular basis above the established maximum contaminant level (MCL). New Jersey regulates 18 primary contaminants, five more than federal EPA requirements. Primary contaminants include bacteriological (fecal coliform and *E*.

coli), Volatile Organic Compounds (VOCs), inorganics (arsenic, lead, mercury, and nitrates), and Radiological (radium decay) substances. A certified laboratory must collect a water sample at a point before the water goes through any treatment. This sample represents the condition of the ground water in the aquifer, which may be different from water out of a kitchen faucet. Property owners may choose to also have the tap water tested to assure that filters or treatments are working effectively.

The PWTA program requires tests for three naturally occurring secondary parameters: pH, iron, and manganese. Secondary drinking water standards address aesthetics such as corrosivity, taste, and color, and testing for these parameters determines if water is suitable for laundering, plumbing, and showering. For example, due to the nature of soils and geology in southern New Jersey, the ground waters tend to be acidic (pH below 7), while ground waters in the northern part are neutral (pH=7) to basic (pH above 7). If the pH is too low (less than 6.5) water has a bitter metallic taste, and causes corrosion of pipes and fixtures. If the pH is too high (greater than 8.5) the water has a slippery feel, it tastes like soda, and deposits can form on plumbing fixtures.

Test results are reported by the lab to the person who requested the testing, to NJDEP, and to the local health authority. Suspicious or unexpected results are neither confirmed nor verified by NJDEP. Local health authorities will investigate Volatile Organic Compounds regulated by NJDEP

- Benzene
- Carbon Tetrachloride
- meta-Dichlorobenzene
- ortho-Dichlorobenzene
- para-Dichlorobenzene
- 1. 1-Dichloroethane
- 1, 2-Dichloroethane
- 1, 1-Dichloroethylene
- *cis* 1, 2-Dichloroethylene
- *trans* 1, 2-Dichloroethylene
- 1, 2-Dichloropropane
- Ethylbenzene
- Methyl tertiary butyl ether
- Methylene Chloride
- $\bullet\,Monochlor obenzene$
- Naphthalene
- Styrene
- 1, 1, 2, 2-Tetrachloroethane
- Tetrachloroethylene
- Toluene
- 1, 2, 4-Trichlorobenzene
- 1, 1, 1-Trichloroethane
- 1, 2, 2-Trichloroethane
- $\bullet\, Trichloroethylene$
- Vinyl Chloride
- Xylenes (Total)

suspect results, if necessary.

In February 2004, NJDEP released an online report summarizing the initial well test results reported to the agency during the PWTA program's first six months (September 2002 to March 2003). Results for 5,179 wells are included, which represent approximately 1 percent of private wells used as potable water supplies in New Jersey. The compilation of water test results is organized by county and municipality but does not include the names of specific property owners, their addresses, or well locations, because releasing that information is prohibited by law. About 92 percent of the 5,179 wells passed all the required (health-based) standards, with the exception of lead. Of the 8 percent (417 wells) of wells sampled that exceeded the maximum contaminant level for primary contaminants, the most common reason for failure statewide was nitrate (inorganics), followed by fecal coliform (bacteriological), and VOCs. Nitrates are found in groundwater due to a number of factors, including natural deposits, runoff from fertilizer, leaching from septic tanks, and from sewage pipes.

More wells in northern New Jersey were found to have fecal coliform or *E. coli* bacteria than in southern New Jersey. The northern/southern difference is probably due to the different geology in these regions. Northern New Jersey is characterized by limestone subject to solution cavities, fractured bedrock, or gravel water-bearing zones, while the southern part of the state is composed mainly of coastal plain sand and gravel, which appears to provide better protection of groundwater from fecal contaminants.

For those wells in the counties where mercury testing is required, 14 wells failed for mercury. Nine southern counties, including Burlington, Camden, Gloucester, and Salem, are required to test for mercury, which has been linked to neurological problems.

The test results for Salem County, Mannington are summarized in the table below. NJDEP's initial report indicates the presence of several drinking water contaminants, including mercury, gross alpha (radium), 1,2,3 trichloropropane, and 1,2 dichloropropane, in the county's groundwater.

Summary of PWTA Test Results for Salem County (September 2002 – March 2003)

Municipality	# Wells sampled	Total # Wells over the MCL*	Fecal coliform/ E. coli	Nitrate	Mercury	Any VOC** over the MCL
Mannington Township	4	0	0	0	0	0
Salem County Totals	101	9	0	9	1	0

Source: NJDEP, Division of Science, Research, and Technology (DSRT)

^{*} MCL – Maximum Contaminant Level, set as the limit of a particular substance allowable to achieve a water quality standard ** VOC – Volatile Organic Compound.

APPENDIX D: Federal and State Conservation Programs for Farmers

There are several financial and economic incentive programs and technical assistance to help farmers plan and use conservation practices on their farms. The United States Department of Agriculture Natural Resources Conservation Service (NRCS) has a Farm Service Agency office in Waretown, Mannington Township, Salem County that serves Salem and Gloucester counties. NRCS staff members are available to work with farmers to help identify their conservation goals and then craft appropriate conservation plans to meet those goals.

Numerous programs provide financial incentives to help farmers voluntarily engage in these practices. Financial incentives can include rental payments to farmers for reserved land, easement payments, and cost sharing, up to 100 percent for some programs, to develop and follow conservation plans.

The **Conservation Reserve Program** (**CRP**) is offered by NRCS and administered by the Farm Service Agency. It provides technical and financial aid and gives farmers assistance in complying with federal, state and tribal environmental laws. The primary environmental goals of this program include reducing soil erosion, reducing sedimentation in streams and lakes, improving water quality, establishing wildlife habitat, and enhancing forest and wetland resources. Website: http://www.nrcs.usda.gov/programs/crp/.

The State of New Jersey partnered with the USDA to help farmers protect water quality by establishing a \$100 million Conservation Reserve Enhancement Program (CREP), which is the New Jersey version of the federal program. Under an agreement signed by Governor McGreevy in February 2004, the USDA provides \$77 million and the state contributes \$23 million for New Jersey farmers to install stream buffers, in order to reduce the flow of nonpoint source pollution into the state's waterways. New Jersey's goal is to enroll 30,000 acres of agricultural land into this state-federal program over a 10-year period. Types of buffers to be installed include trees, shrubs, vegetative filter strips, contour grass strips and grass waterways. Under the program, a landowner installs and maintains approved practices through a 10- or 15year rental contract agreement. A landowner entering the state Farmland Preservation Program or Green Acres Program also may opt for a permanent easement under the Conservation Reserve Enhancement Program. This would provide additional payment for permanent maintenance of approved conservation practices. The program will pay landowners annual rental and incentive payments for participating in the program as well as 100 percent of the cost to establish approved practices. Additional information can be found at www.fsa.usda.gov or contact the local FSA office or Soil and Water Conservation District Office.

Another program targeted for wetlands preservation is called the **Wetlands Reserve Program** (**WRP**). WRP is a voluntary resource conservation program that provides landowners the opportunity to receive financial incentive to restore, protect and enhance wetlands in exchange for returning marginal land from agriculture. WRP is made possible by a reauthorization in the Farm Security and Rural Investment Act of 2002 known as the Farm Bill. The program has three enrollment options: permanent easement, 30-year easement, or restoration cost-share agreement,

which has a minimum 10-year commitment. Applications are accepted on a continuous basis and may be obtained and filed at any time. Please see the website for more details: www.nrcs.usda.gov/programs/farmbill/2002/

The Grassland Reserve Program (GRP) is another conservation program authorized by the Farm Bill 2002. GRP is a voluntary program that protects grasslands, pasturelands, and rangelands without prohibiting grazing. Participants voluntarily put limitations on the future land use of their land while retaining the ability and right to conduct grazing practices, hay production, mow or harvest for seed production, conduct fire rehabilitation, and construct firebreaks and fences. There are four enrollment options: permanent easement; 30-year easement; rental agreement, which is available in 10, 15, 20 or 30-year contracts; and restoration agreement. Participants are compensated in different ways according to the enrollment option. information and application procedures visit the **GRP** website: www.fsa.usda.gov/dafp/GRP/default1.htm

The Wildlife Habitat Incentives Program (WHIP) is similar to those above in that it is also a USDA voluntary program, but differs in that WHIP targets landowners who want to preserve and protect fish and wildlife habitat on nonfederal lands. The program provides technical and cost sharing provisions to protect these environments. Enrollment consists of a cost share agreement lasting from 5 to 10 years. In New Jersey, NRCS has received over \$900,000 to implement WHIP since 1998, where the majority of funds have been used for cost share payments to landowners. A state plan has been developed in New Jersey and targets several areas as priority wildlife habitat areas. NRCS has also targeted a priority species: the bog turtle, for protection. For more information visit the NRCS New Jersey website: www.nj.nrcs.usda.gov

The Environmental Quality Incentives Program (EQIP) is also a part of the reauthorized Farm Bill of 2002. EQIP is a voluntary program that focuses on conservation that promotes both agricultural production and environmental quality. The program itself offers technical and financial assistance with installation and implementation of structural and management practices on agricultural land. EQIP features a minimum contract term compared to other programs lasting a maximum of 10 years. Landowners are eligible for incentive and cost share payments of up to 75 percent and sometimes up to 90 percent while still engaging in livestock or agricultural production activities. For more information please visit the website: www.nrcs.usda.gov/programs/eqip

The Conservation Security Program (CSP) is a voluntary program administered by the NRCS and authorized by the Farm Bill 2002. This program is intended to promote conservation and improvement of soil, water, air, energy, plant and animal life, etc. on tribal and private working lands. Working lands refer to a variety of land types including cropland, grassland, prairie land, improved pasture and rangeland. In some cases forested lands would also be included in this category. CSP is available in 50 states as well as the Caribbean and Pacific Basin areas and provides equal access to funding. For more information please visit the website: www.nrcs.usda.gov/programs/csp/

The **Forestland Enhancement Program (FLEP)** is also authorized through the Farm Bill 2002 and replaces the Stewardship Incentives Program (SIP) and the Forestry Incentives Program

(FIP). FLEP is a voluntary program for landowners of nonindustrial private forest and provides technical, educational and cost-sharing assistance in an effort to promote the conservation of these forested areas. Landowners must have a forest management plan and are limited to 1,000 acres per year for the cost-share practices. For more information about this program please visit the website: http://www.fs.fed.us/spf/coop/programs/loa/flep.shtml and the National Association of State Foresters website to find your local agency: www.stateforesters.org

The Farm and Ranch Lands Protection Program (FRPP) is a voluntary land conservation program that assists farmers to keep their lands for agricultural purposes. FRPP provides matching funds to those provided by state, tribal, local government or nongovernment organizations offering farm and ranch protection programs designed to purchase conservation easements. The FRPP is authorized by the Farm Bill 2002 and managed by the NRCS. Conservation easements are purchased by the state, tribal or local entity. The participating landowner agrees not to convert their land to nonagricultural uses, as well as to develop a conservation plan for any highly erodable lands. Landowners do, however, maintain all of their rights to utilize their land for agricultural purposes. For more information about FRPP please visit the website: www.nrcs.usda.gov/programs/farmbill/2002/ and search for the Farm and Ranch Lands Protection Program.

The State Agricultural Development Committee (SADC) in New Jersey has made soil and water conservation grants available as part of the Farmland Preservation Program. The grants give landowners up to 50 percent of costs associated with approved soil and water conservation projects. Farms are only eligible if they are already enrolled in a permanent or eight-year easement program. Soil projects can include measures to prevent or control erosion, control pollution on agricultural land, and improve water management for agricultural purposes. Projects must be completed within three years of SADC funding approval. However, under special circumstances the grant may be renewed for an additional year. For more information contact the local Soil Conservation District or the State Agricultural Development Committee at (609) 984-2504 or visit the website: http://www.state.nj.us/agriculture/sadc/sadc.htm for additional details.

The Landowner Incentive Program (LIP) is a preservation program for private landowners who wish to protect and conserve rare wildlife habitat and species. LIP is funded by the U.S. Fish and Wildlife Service and administered by the New Jersey Department of Environmental Protection's Division of Fish and Wildlife Endangered Nongame Species Program. Participating landowners receive both technical and financial assistance through this competitive grant program. Last year \$1.12 million was awarded for a variety of preservation programs including habitat improvements, habitat management and habitat protection projects. Generally a five-year minimum commitment is required and longer terms are preferred. A 25 percent cost share is required of the landowner. While the LIP is seeking funding for additional habitat protection projects, it may be another year before grants are available. Interested landowners are encouraged to contact Kim Korth, ENSP assistant zoologist at (609) 984-1581 for additional about the program in general visit the website: details. To learn more http://www.state.nj.us/dep/fgw/ensp/lip_prog.htm or http://www.state.nj.us/dep/fgw/ensp/pdf/lip_broch.pdf

This page left blank intentionally.

Mannington Meadows Important Bird Area (IBA)

Conservation and Management Plan Prepared by the NJ Audubon Society

Site name: Mannington Meadows Important Bird Area (IBA)

Location: Salem County, New Jersey. The majority of the IBA is within the Mannington

Township. Fringes of the IBA are located in Salem City, Pennsville, Woodstown,

Carney's Point, and Quinton Townships.

Area: 18,593 acres

Ownership and Managing Agencies: The vast majority of land within this IBA is in private ownership. The NJ Department of Environmental Protection's (DEP) Division of Fish and Wildlife manages several tracts of public land, including the Salem River Wildlife Management Area (WMA), located within the IBA.

Description: The Mannington Meadows IBA is formed by the Salem River on its northern and western boundaries and encompasses stretches of Fenwick, Mannington, and Keasbeys Creeks. Agricultural land surrounds the waterways and wetlands of this IBA. The IBA is composed mainly of wetlands, agricultural lands, and rural development with the only significant development at the southern end in Salem City (see Fig. 1).

Historic and Current Land Use: The city of Salem was founded in the late 1600s. The township of Mannington, surrounding the northern and eastern boundaries of Salem, has mainly been in agricultural use with the exception of a few industries. Businesses such as Mannington Mills, PSE&G, and DuPont operate within or close to this IBA. The township's dedication to an agricultural lifestyle is apparent; with 22% of Mannington Township enrolled in land preservation programs (see Fig. 2). Agriculture and open space are still the main forms of land use within this IBA; however, development pressure is increasing throughout the area (see Fig. 3). As a result, the township has initiated a Transfer of Development Rights (TDR) study to plan where future development occurs within this community.

The Mannington Meadow itself has a long and varied history. The meadow is formed by the Salem River, running north-south, and the Mannington Creek, which runs east-west. Much of the meadow is shallow because of the Salem River's proclivity to expand far beyond its banks. Historically, the meadow was diked and farmed to produce salt hay and wild rice. However, an early 1900s hurricane destroyed most of the impoundments, which were not rebuilt. Meadow companies still exist in the Mannington Township and still maintain areas of fresh water for farmland irrigation. One such area is known as Mannington Lake located on the Mannington Creek east of the County Route 540 Bridge. A sluice gate at the Route 540 Bridge keeps tidal water out of the lake. While



most of the Mannington Meadow is brackish, waters upstream of sluice gates are fresh, except in times of floods where brackish water can spill over water control structures.

A sizeable proportion of land in the Mannington Township (as well as the IBA) is categorized as wetlands (Fig. 4). There are many more acres of wetlands that were drained and converted to farmland. However, regulations that protect wetlands and the use of incentive programs have resulted in farmland reverting back to natural wetland habitat (Fig. 3 and 4). Forested coverage within this IBA is increasing but is still minimal (Fig. 3). The amount of developed land is restricted in the township, but is also increasing.

Key IBA Criteria:

Outtout	*0
Criteria	*Species
1a Conservation Concern – State-endangered	Bald Eagle (B) Haliaeetus
	leucocephalus
1a Conservation Concern – State-endangered	Pied-billed Grebe (B) Podilymbus
	podiceps
1a Conservation Concern – State-endangered	Least Bittern (B) Ixobrychus exilis
1a Conservation Concern – State-endangered	King Rail (B) Rallus elegans
2 Regional Responsibility Species - BCR 30 Salt	American Black Duck Anas rubripes
marsh/Wetland	Clapper Rail Rallus longirostris
	Marsh Wren Cistothorus palustris
	Virginia Rail Rallus limicola
	Mallard Anas platyrhynchos
	Northern Pintail Anas acuta
3a Significant Congregations of Waterfowl	
3c Significant Congregations of Wading Birds	
3d Significant Congregations – Exceptional	Caspian Tern (FM) Hydroprogne
Single Species Concentration	caspia
3d Significant Congregations – Exceptional	Pectoral Sandpiper (SM) Calidris
Single Species Concentration	melanotos
3e Significant Congregations – Exceptional	
Diversity	
5 Long-term Research/Monitoring	

^{*} B=breeding; FM=fall migration; SM=spring migration

Essential Habitat Types: Open water, emergent wetlands, potential grassland and agricultural land, forested wetlands.

Vision Statement: To protect and conserve the Mannington Meadows IBA, we will strive to protect water quality, increase the quality of riparian habitat, restore natural wetlands and grasslands, maintain the agricultural character of the community, and engage the community in protecting its natural resources through education and outreach efforts and the establishment of habitat demonstration sites.



Operation and Management Considerations:

Habitat Management Needs

Riparian zone restoration: Much of the littoral zone of the Mannington Meadow is dominated by a monoculture of *Phragmites*. Restoration of native species of vegetation is recommended to increase diversity of habitat types to support the broad community of waterfowl and other avian species that depend upon the IBA for breeding, wintering, and stop-over habitat. In addition, funding is available from various incentive programs to take marginal crop land out of production and restore to riparian habitat.

Wetland restoration: Some of the farmland in the IBA is converted wetlands. In addition, the hydrology of many forested wetlands within the IBA has been modified by ditching. Funding is available from various incentive programs to engage farmers and landowners in wetland restoration.

Restore hydrologic flow: The hydrology of the Mannington Meadow has been altered over time by water control structures, diversion of the Salem River via a canal, and impoundments.

Management of grassland habitat: The majority of the Mannington Meadows IBA is agricultural land, which is modeled as potential grassland in the DEP's Landscape Project. Funding is available from various incentive programs to compensate landowners who voluntarily choose to engage in grassland restoration or management of hay fields for increased productivity of grassland birds.

Threats or potential problems

Invasive species (Phragmites): Habitat diversity has been reduced by an invasion of non-native species in the *Phragmites* genus.

Mute swans: A population of the non-indigenous mute swan resides in the Mannington Meadows. Mute swans are capable of reducing availability of food resources for native avifauna.

Development pressure: Mannington Township is experiencing increased development pressure because of its proximity to Philadelphia, PA and Wilmington, DE.

Agricultural runoff (nonpoint source pollution): Given the amount of land in crop rotation in Mannington Township, agricultural runoff may be a concern.

Education, Outreach, and Research Considerations:

Access to open space is currently limited. Recommend developing interpretative trails and watchable wildlife areas.





Education and outreach

Private lands biologists will work to increase awareness of incentive programs and to assist landowners in engaging in conservation practices that conserve soil, improve water quality, and increase availability of wildlife habitat.

Build partnerships with public and private landowners to increase opportunities for outdoor education and recreation. Seek funding to establish watchable wildlife areas.

Establish demonstration sites to increase awareness of the importance of grassland habitat for soil conservation and biodiversity. Demonstration site will also serve to educate land managers about grassland management techniques.

Research

Potential research questions include:

What are the effects of *Phragmites* on biovidersity and water quality? What are the effects of competition with Mute Swans on native fauna? What are the sources and effects of nonpoint source pollution?

Implementation Strategies:

- 1. Increase the use of soil, water, and wildlife conservation practices on private lands.
 - Build partnerships with resource management agencies, private land owners, and farmers to facilitate enrollment in voluntary incentive programs.
 - Increase the proportion of Landowner Incentive Program (LIP) and Farm Bill dollars allocated to NJ, and specifically to the Mannington area.
 - Provide landowners with information about the various incentive programs for which they may qualify.
 - Assist landowners who are interested in incentive programs with designing grant proposals and provide support during the application and implementation process.
- 2. Maintain agricultural character of the community by encouraging sustainable growth.
 - Encourage nature-based tourism by promoting utilization of NJAS' Birding and Wildlife Trails Guide and supporting the leasing of hunting rights.
 - Work with partners to support development of heritage trails and identification of cultural values.
 - Work with land use planners to prioritize areas for farmland preservation and open space.
 - Work with land preservation partners to direct more funding to private lands within the IBA.

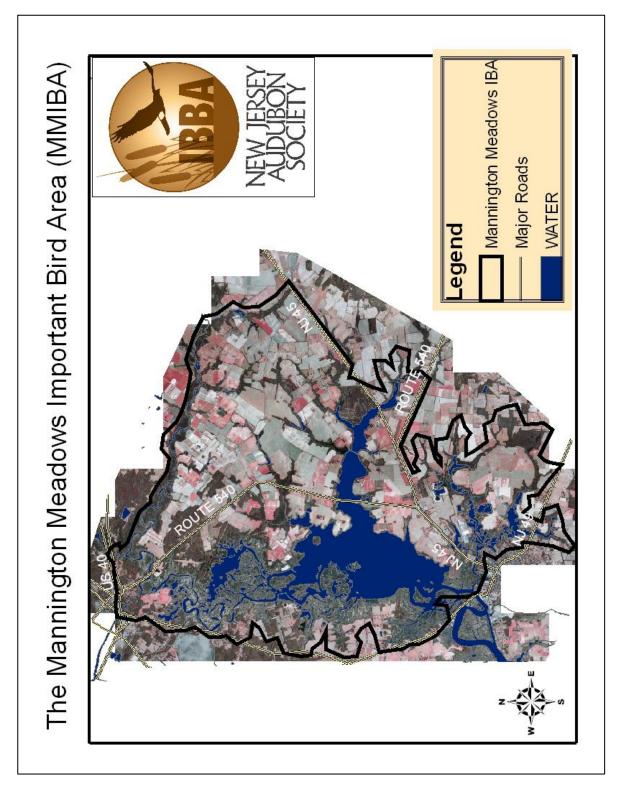


- NEW JERSEY AUDUBON SOCIETY
- 3. Engage community in stewardship of its natural resources
 - Implement educational programs about the value of the communities' natural resources
 - Facilitate opportunities for volunteer activities at restoration projects.
 - Enlist citizen scientists to monitor IBA (habitat, threats, populations)
 - Empower community to advocate their natural resources
- 4. Provide outdoor educational and recreational opportunities
 - Increase access to open space
 - Increase educational programs
 - Increase access to bird-watching areas and other recreational opportunities
- 5. Establish demonstration sites for model stewardship activities
 - Riparian restoration: identify contiguous area of degraded shoreline for riparian restoration.
 - Grassland restoration and/or management: identify parcel at least 50 acres in size for grassland restoration; or identify a hayfield at least 50 acres in size for delayed mowing. Mowing after July 15 greatly increases grassland bird productivity because by that date the majority of hatching have fledged.
 - Interpretative trails: seek funding to provide recreational and educational opportunities on demonstration sites.

Appendices

- A. Riparian Restoration Plan
- B. Grassland Breeding Bird Objectives

Figure 1. Boundaries of the Mannington Meadows Important Bird Area in Salem County, New Jersey.





Appendix A. Mannington Meadows Important Bird Area Riparian Restoration Plan

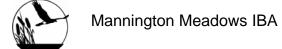
As part of the Mannington Meadows Important Bird Area Conservation Plan, the New Jersey Audubon Society (NJAS), the United States Fish and Wildlife Service (USFWS), Ducks Unlimited, the United States Department of Agriculture's Farm Services Agency (FSA) and Natural Resource Conservation Service (NRCS), the New Jersey Department of Environmental Protection (NJDEP), and the Mannington Township Environmental Commission have partnered with dedicated private landowners to implement a plan to reduce the amount of *Phragmites australis*, locally referred to as common reed grass, within the Mannington Meadows Important Bird Area (MMIBA).

Need

Phragmites is a genus of aquatic grass that contains species both native and non-native to North America. Recently, a non-native strain has become so successful that it dominates much of the MMIBA, displacing native habitat types. Because of its invasive nature, *Phragmites* is generally considered to be undesirable and reflects a degraded ecosystem. Phragmites tends to outcompete native vegetation and often times will establish a monoculture stand (Chambers et al 1999), contiguous along miles of the littoral zone of many water bodies in southern New Jersey. The recent *Phragmites* invasion is also addressed in the Comprehensive Conservation Management Plan for the Delaware Estuary. Action H4.7 under the Habitat and Living Resources section is to "reduce *Phragmites* cover in tidal wetlands." As with many parts of the Delaware Estuary, the majority of the shoreline of the Mannington Meadows is dominated by a non-native strain of *Phragmites*, which has led to a reduction of native habitat types within the MMIBA. Our objective is to increase the diversity of habitat types within the MMIBA by restoring sections of the Mannington Meadows shoreline to native species of vegetation.

Expected benefits

The Mannington Meadows is an important area for waterfowl and supports the largest diversity of duck species in the state (Ted Nichols, NJDEP, pers. comm.). *Phragmites* stands are considered suboptimal habitat because they support a lower density and diversity of macro-invertebrates (Angradi et al 2001) and seed resources than native *Spartina* marshes. Waterfowl utilize the MMIBA as stopover habitat for rest and fuel during migration and winter. By reducing the amount of *Phragmites* cover and increasing the amount of native vegetation in the MMIBA, we expect that waterfowl will benefit from an increased availability of quality food resources.



Phragmites, however, can provide adequate cover habitat for waterbirds and waterfowl (Kane 2001). In particular, secretive marsh birds, such as bitterns and rails, can benefit from the structure of *Phragmites* and often utilize it for nesting habitat. Therefore, our goal is not to completely eradicate *Phragmites* from the MMIBA, but to reduce its dominance within the ecosystem to a habitat type found within a matrix of native vegetation. We believe that secretive marsh birds will also benefit from an increase in vegetative diversity and available food resources within the MMIBA.

Project Area

The Mannington Meadows IBA is located in Salem County, NJ. The project area is located in Mannington Township. Habitat restoration will take place on several adjacent tracts of private land and one tract of the Salem River Wildlife Management Area (WMA), covering approximately 40 acres or two miles of shoreline. The project area begins at the Route 540 causeway that crosses Mannington Creek and extends approximately two miles southwest of the causeway (Figure 1). All of the properties are privately owned farmland, except for one residential home and one parcel owned by the state and managed by the NJDEP (Figure 1).

Restoration Plan

Restoration will include conversion of a *Phragmites* monoculture to native vegetation and augmentation of the existing riparian zone. From the agricultural fields to the water's edge *Phragmites*, where it exists, will be removed and native trees, shrubs, and herbaceous vegetation will be planted (Table 1). The riparian buffer will also be augmented by installing forested riparian buffers and grass filter strips.

The preferred means to control *Phragmites* is through application of a glyphosate-based herbicide (*e.g.*, Rodeo[™] or Glypro[™]) with a surfactant (*e.g.*, LI-700[™]) suitable for safe aquatic application. Application may be made via one or a combination of methods: back-pack sprayers, tank and pump applicator mounted on a pick-up truck or a Marsh Master[™] (a semi-amphibious vehicle) or aerial spraying. Application will take place approximately within one month of September 15 and again at the same time the following year. During September, the growth of common reed is still vigorous and nutrients are being transported from the leaves into the roots, thus facilitating herbicide efficacy. However, other desirable marsh species, such *Spartina* spp., are generally dormant during September and are usually not significantly affected by the herbicide. Care will be taken during herbicide application to minimize accidental exposure of trees.

The spring following 2 consecutive seasons of herbicide application, a variety of shrubs and trees will be planted along the shoreline (see Table 1). Revegetating provides several benefits including: replacement of cover lost due to





removal of *Phragmites*, helps prevent reinvasion by out-competing *Phragmites*, increases plant diversity, and provides desirable seed sources for future natural reseeding of adjacent areas. The USFWS' Partners for Fish and Wildlife and Coastal Programs will provide the shrubs and trees. Volunteers from the community, coordinated by the NJ Audubon Society, will do the planting. Species planted will be those with particularly high value for pollinators and migratory birds as well as having at least some tolerance to brackish water in the soil, during infrequent flooding, or in sea spray.

Timeline

- Fall 2006: first herbicide application of *Phragmites*
- Spring 2007: mow non-native species in existing riparian zone, such as multiflora rose (*Rosa multiflora*). Plant native trees and shrubs in place
- Summer 2007: mow *Phragmites*. Begin monitoring program.
- Fall 2007: second herbicide application of Phragmites. Begin planting trees and filter strips in area for riparian augmentation.
- Spring 2008: plant *Phragmites* area with native vegetation. Continue planting trees and filter strips in area for riparian augmentation.
- Fall 2008: complete replanting of *Phragmites* area. Complete planting in riparian augmentation areas.
- 2009 2011: continue to monitor project site.

Measures of Success

Likelihood of success is considered high for this project because of the scale and placement of the project. The restoration project begins at the Route 540 causeway, beyond which is freshwater because of the existence of a sluice gate. In addition, the road should serve as an effective barrier to rhizomatic recolonization of *Phragmites*. Restoration will extend 2 miles downstream and will be coupled with riparian augmentation providing a solid core of source native vegetation and a reliable seed bank. Furthermore, the replanting of trees and shrubs is expected to out-compete *Phragmites* by blocking access to light and resources.

Criteria for success revolve around the establishment of native vegetation. Birds are expected to respond positively, however, avian response will be difficult to isolate. The native plants are expected to provide food resources that will attract birds, but seeds will also disperse, so total avian benefit would be difficult to measure. Therefore, criteria for success will be determined by the extent of *Phragmites* removal and duration of absence of *Phragmites*. The project will be deemed successful if at least 75% of the *Phragmites* is removed from the project site for at least 5 years.



Monitoring

Anecdotal monitoring will be conducted by biologists with the various partner organizations for at least 5 years. Avian response will be monitored via existing surveys conducted by the NJDEP's waterfowl biologist and by NJ Audubon Society's Citizen Scientist Program. In addition, vegetation surveys will be conducted by students at a partner University. Vegetation surveying will continue for at least 2 years post treatment. After 2 years, we may retain another intern or a biologist to continue to monitor the project site qualitatively.

Literature Cited

Angradi TR, Hagan SM, Able KW (2001) VEGETATION TYPE AND THE INTERTIDAL MACROINVERTEBRATE FAUNA OF A BRACKISH MARSH: *PHRAGMITES* VS. *SPARTINA*. Wetlands: Vol. 21, No. 1 pp. 75–92.

Chambers R. C., L. A. Meyerson, K. Saltonstall. 1999. Expansion of *Phragmites australis* into tidal wetlands of North America. Aquatic Botany. 64:261–273.

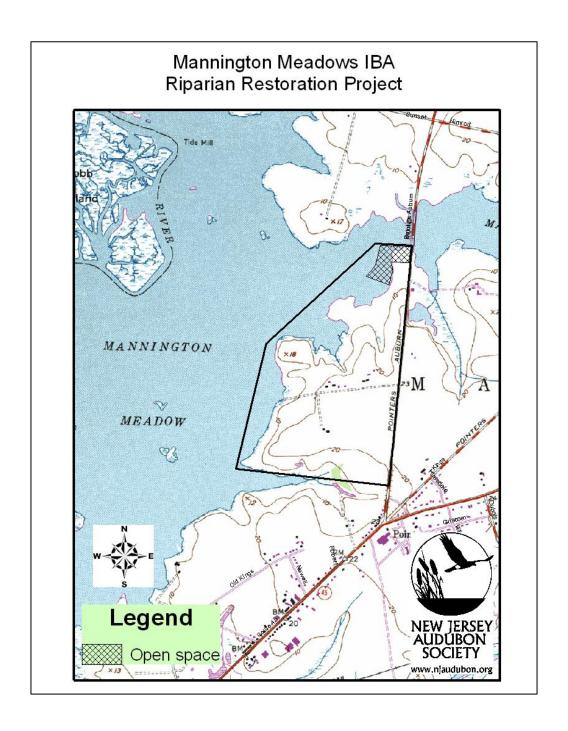
Kane, R. 2001. Phragmites use by birds in New Jersey. NJAS Opinion.



Table 1. Potential shrub and tree species for use along the shoreline of Mannington Meadows

Height in feet	15	10	15	40-60	8	4	12	15	40-60	20	12	15	8-9	30-40
Wildlife value	spring flowers and early summer fruits	summer flowers and late fall fruits	cover	fruits available during winter	good nectar source and provides fruits	cover	summer flowers and fall fruits	fruits available during winter	fruits available in late summer and fall	fruits available in winter	fruits available in midsummer	spring flowers and fall fruits	fruits available during winter	good cover and fruits available in winter
Deer browse resistance	resistant	resistant	i	moderate	resistant	i	resistant	resistant	resistant	i	moderate	resistant	resistant	resistant
Shade	sun to partial shade	sun to partial sun	full sun	sun to partial sun	partial sun to partial shade	uns Ilnf	sun to partial shade	sun to partial sun	sun to partial shade	sun to partial sun	sun to partial shade	sun to partial sun	sun to shade	full sun
Wetland indicator	FAC	FACW	FAC	FACU	FACW	FACW	FACW	FAC	FAC	FACU	FACW-	FAC	FACW-	FACU
Common name	serviceberry	red chokeberry	groundsel tree	hackberry	sweet pepperbush	Marsh elder	spicebush	bayberry	sourgum	staghorn sumac	elderberry	arrowwood	inkberry	eastern red cedar
Species	Amelanchier canadensis	Aronia arbutifolia	Baccharis halimifolia	Celtis occidentalis	Clethra alnifolia	Iva frutescens	Lindera benzoin	Myrica pensylvanica	Nyssa sylvatica	Rhus typhina	Sambucus canadensis	Viburnum dentatum	Ilex glabra	Juniperus virginiana

Figure 1. Riparian Restoration Project site within the Mannington Meadows IBA, Salem County, NJ.



Appendix B. Mannington Meadows Important Bird Area Grassland Breeding Bird Objectives

Introduction

The Mannington Meadows Important Bird Area (MMIBA) contains patches of the most ecologically significant areas for grassland restoration in New Jersey, as identified by the New Jersey Habitat Incentive Team's (NJHIT) grassland priority model. This model identifies, ranks, and maps the largest and most significant patches of grassland habitat in New Jersey (Figure 1). By identifying priority parcels for grassland restoration, habitat protection and restoration efforts can be focused in key areas around the state. The grassland model prioritizes grassland patches utilizing the NJ Department of Environmental Protection's (NJDEP) Landscape Project and these variables:

- 1. Grasslands greater than or equal to 500 acres
- 2. Grasslands within a ½ mile of open space
- 3. Grasslands within a 1/4 mile of preserved farmland
- 4. Grasslands coded with a state or federal listed species

The highest ranking patches (containing all four variables) are assumed to have the highest likelihood of attracting grassland breeding birds. Because high ranking patches are located within the MMIBA, grassland restoration projects within this area should be prioritized. To facilitate restoration efforts, we identified grassland bird management targets and developed population and habitat goals.

Methodology

To guide implementation of the Mannington Meadows Important Bird Area (MMIBA) Conservation Plan, NJAS has developed population and habitat goals needed to support the target species of grassland breeding birds in the MMIBA. We followed the methodology developed by the Raritan Piedmont Wildlife Habitat Partnership utilized in the Grassland Conservation Plan. Methodology is summarized below; however, for more details and a complete literature review, please view the Grassland Conservation Plan available at:

http://www.njaudubon.org/conservation/PDF/FinalRPWHPPlan_20060915.pdf

Target Species

The species of grassland breeding birds that will serve as management targets for restoration activities are listed in Table 1. Target species were identified as priority within the NJDEP Wildlife Action Plan (WAP). Because the WAP incorporates the priorities of all national plans (see p. 48 of the NJ WAP) it is the most comprehensive source for clearly defining species priorities for any part of New Jersey. As such, the WAP provides a comprehensive list of all Federal and State-endangered and - threatened species as well as others of State and Regional Conservation Concern. The WAP is the State's blueprint for the future conservation of NJ's species of greatest



conservation need because it identifies goals and conservation actions to mitigate threats to declining species. The WAP is divided into regional landscape conservation zones. The MMIBA is located within the Southern Piedmont Plains Conservation Zone.

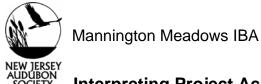
Goals and conservation actions for the Southern Piedmont Plains include (from the WAP):

- Identify, protect, maintain, enhance, and/or restore important grassland (areas with >75 % herbaceous and <25% woody vegetation)
- Maintain viable populations of area-sensitive grassland species
- Increase the number of acres with an established mosaic of meadow, hay and row crops within open field habitats.
- Encourage landowners to delay moving through public education and incentive programs to allow grassland-dependent species to successfully breed.
- Increase the number of acres converted from existing hay and/or row crops to warm season grass fields, where appropriate, using landowner incentive programs.
- Where appropriate, create large grasslands areas by eliminating hedgerows, fences, or tree lines in areas where open land occupies a considerable amount of the surrounding landscape and grassland management is a reasonable management alternative.

Implementation of the MMIBA Conservation Plan, particularly of the Grassland Breeding Bird Objectives, is direct implementation of the WAP. The complete plan for the Southern Piedmont Plains zone is available at: http://www.state.nj.us/dep/fgw/ensp/wap/pdf/15.pdf

Population and Habitat Goals

Population goals and the corresponding habitat goals to support grassland breeding bird populations were developed for each of the priority species. We started with current population estimates for the state of NJ that have been stepped-down from continental estimates (see RPWHP plan for details). Table 1 lists current population estimates for the MMIBA management targets. From there, we estimated what the population goals are for NJ. Because our management targets are species of conservation concern, population goals are an increase over current estimates. To determine the MMIBA's contribution to achieving the statewide population goal for each species, we determined the percentage of grassland habitat available within the IBA. Of the Landscape Project patches modeled as grassland habitat, approximately 2.4% occur within the IBA. Hence, 2.4% of the statewide population goals can be attributed to the MMIBA. This is true for all target species except for the upland sandpiper and vesper sparrow (Table 1). Because 2.4% of the statewide goal for these species is less than the minimum viable population size, we increase the MMIBA population goal above 2.4% to a number assumed to support a minimum viable population.



Interpreting Project Acreage Goals

With specific habitat goals established for all target species, it is essential to make sure these goals are interpretable into real numbers that can be understood by land managers and partners. It is important to recall that we have made every attempt to be conservative with these goals; therefore achievement of the project's habitat acreage goals should accommodate the population objectives for the target species. Also, habitat for each species need not be managed independently from other species. In many cases habitat for one species can accommodate the needs of other species (see Table 2). For more information about grassland breeding birds within the Southern Piedmont Region of the WAP, refer to the Summary of Grassland Bird Traits at the end of this document.

Upland Sandpiper

MMIBA Population Goal: 3 pair. MMIBA Habitat Goal: 30 hectare

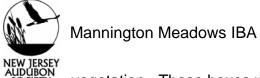
A target of 30 hectares of habitat in contiguous patches for nesting Upland Sandpiper that can support an IBA population goal of 3 breeding pairs was set. Upland Sandpiper should be a primary stewardship target on the largest parcels of land available for acquisition and/or stewardship because it requires larger habitat patches than any of the other primary target species. To improve patches identified as high priority for Upland Sandpiper, all trees and wooded hedgerows within fields, separating adjacent fields, and extending into the interior of the fields must be removed. Where possible and feasible, small, narrow woodlots should be removed to increase the amount of core nesting habitat available for this and all target species.

Some form of disturbance must be employed to maintain the habitat in optimal condition. For Upland Sandpiper, this is more difficult, because Upland Sandpiper require three distinctive vegetation conditions to fulfill three ecological needs: nesting cover, brood habitat, and foraging habitat. These can be addressed through a rotational disturbance regime.

Upland Sandpiper sites should represent the largest tracts that can be assembled within the MMIBA boundaries. The grassland can be composed of cool season or warm season grasses, however warm season plantings should be dominated by little blue stem to address the proclivity of Upland Sandpiper to avoid tall vegetation for nesting. Active disturbance is a necessity and can include conservation-grazing, burning or mowing. Moderate grazing can be employed but should be delayed until after mid-June. Burning should occur from March – April or October – November. Mowing should be delayed as long as possible, but if necessary to create a crop, should be conducted no earlier than mid-July. Mowing should be done at a height of 15 – 30 cm.

Placement of Eastern Bluebird and Tree Swallow nest boxes should be encouraged throughout Upland Sandpiper sites, but they should not extend above the surrounding

Grassland Objectives (updated 5/18/07)



vegetation. These boxes would help address the Upland Sandpiper's preference of perches scattered throughout the habitat.

American Kestrel

MMIBA Population Goal – 29 pair.

MMIBA Habitat Goal – Not calculated. Size requirements for this species are highly variable.

A population goal of 29 pair was set for American Kestrel in the MMIBA. To achieve this goal, American Kestrel nest boxes should be placed throughout the entire region, expanding upon the DEP's nest box program. Boxes could be placed on telephone poles or on poles erected at the edges of suitable habitat that includes open agricultural fields, hayfields, and even large manicured lawns (e.g. schoolyards or golf courses). The normal occupancy rate of nest boxes by kestrels should be determined and the number of boxes needed to achieve the goal distributed. Monitoring of boxes is essential to prevent colonization by European Starlings. Volunteers could be utilized to monitor and maintain boxes.

Grasshopper Sparrow
MMIBA Population Goal – 58 pair.
MMIBA Habitat Goal – 116 hectares

A population goal of 58 pair supported within a core habitat of 116 hectares in patches no smaller than 30 hectares was set for Grasshopper Sparrow within the MMIBA. Grasshopper Sparrows occupy grasslands at an early successional stage, reaching peak abundance in the years immediately following a disturbance. Woody vegetation should be eliminated from grasslands managed for this species. 20 – 30% of large patches should be treated with disturbance annually with mowing, burning, and light grazing all acceptable. On smaller patches, 50-60% should be disturbed at a time.

Savannah Sparrow MMIBA Population Goals – 10 pair. MMIBA Habitat Goals – 5 hectares

A population goal of 10 pair supported within a core habitat of 5 ha was set for the MMIBA. Savannah Sparrows reach peak abundance 1 – 5 years after a management burn. Trees and shrubs should be removed from the nesting habitat. Mowing, light grazing, or burning should be applied on a 3-year rotation, within sites > 50 ha having 30 % of their total area disturbed and smaller sites having 50% treated at a time.



Mannington Meadows IBA

Eastern Meadowlark

MMIBA Population Goals – 31 pair

MMIBA Habitat Goals - 71 hectares

A total of 71 hectares of habitat should be managed for Eastern Meadowlark within the MMIBA to support a population of 31 pair on patches no smaller than 5-10 ha, with larger patches preferred. This species requires grasslands at a later successional stage, but absent of woody vegetation, and habitat should be burned on a 3-5 year interval. Patches exceeding 80 ha should have 20-30% of the habitat disturbed annually. Smaller patches should have 50-60% of habitat burned at a time.

Bobolink MMIBA Population Goals – 37 pair MMIBA Habitat Goals – 56 hectares

A total of 56 hectares of grassland habitat should be managed to sustain 37 pair of Bobolink in patches > 10 ha within the MMIBA, with larger patches preferred. Burning is the preferred habitat management method for this species but light grazing and mowing can also be used on a 2-3 year rotation.

For more information about grassland breeding birds within the Southern Piedmont Region of the WAP, refer to the Summary of Grassland Bird Traits at the end of this document.



Table 1. Management targets, population goals and habitat goals for the Mannington Meadows IBA.

Grassland Breeding Birds of Conservation Concern	NJ Pop. Estimate (present # of pairs)	Statewide Goal (target # of pairs)	*MMIBA pop. goal (pairs)	Avg. Territory size (ha)	MMIBA habitat goal (ha)
American kestrel (Falco sparverius)	896	1445	29	ΥN	NA
Bobolink (Dolichonyx oryzivorus)	1227	1840	37	1.5	56
Eastern Meadowlark (Sturnella magna)	792	1535	31	2.3	71
Grasshopper sparrow (Ammodramus savannarum)	1441	2882	58	2	116
Savannah sparrow (Passerculus sandwichensis)	71	143	10	0.5	5
Upland sandpiper (Bartramia longicauda)	∀ Z	NA	က	10	30
Vesper sparrow (Pooecetes gramineus)	58	117	10	1.65	17
				¹Total:	295 ha [708 ac]

^{*}Mannington Meadows IBA = 2.4% of available grassland patch in NJ. 1 Habitat goal is approximately 4% of the IBA.

****To view the full text of recommendations, please visit: http://www.njaudubon.org/Conservation/DelBayStewardship.html.****

Appendix F: Vertebrate Fauna of Mannington Township

An inventory of known or probable wild animal species in Mannington Township

Modified Version of a List Compiled by Francis G. Rapa for the Woodstown-Pilesgrove Joint Environmental Commission

Key to Notes:

B - *Breeding*. (birds only) This species breeds in Salem County.

M(AS) – *Mannington (Audubon Society)*. (birds only) This species has been reported in Mannington by New Jersey Audubon Society.

M (**NH**) – *Mannington* (*Natural Heritage*). This species is listed as occurring in Mannington by the New Jersey Natural Heritage Program.

S(NH) - *Salem County (Natural Heritage)*. This species is listed as occurring in Salem County by the New Jersey Natural Heritage Program.

- **E** *Endangered*. This is a State-listed Endangered Species.
- T Threatened. This is a State-listed Threatened Species.
- **EX** *Exotic* This is a non-indigenous species.

BIRDS

Common Name	Scientific Name	<u>Notes</u>
Red-throated Loon	Gavia stellata	
Common Loon	Gavia immer	
Pied-billed Grebe	Podilymbus podiceps	B, E, S(NH)
Horned Grebe	Podiceps auritus	
Red-necked	Grebe Podiceps	
Northern Gannet	Morus bassanus	
Great Cormorant	Phalacrocorax carbo	
Double-crested Cormorant	Phalacrocorax auritus	В
American Bittern	Botaurus lentiginosos	B, E
Least Bittern	Ixobrychus exilis	B, M(AS)
Great Blue Heron	Ardea herodias	В
Great Egret	Casmerodius albus	В
Snowy Egret	Egretta thula	В
Little Blue Heron	Egretta caerulea	В
Tricolored Heron	Egretta tricolor	
Cattle Egret	Bubulcus ibis	В
Green-backed Heron	Butorides striatus	
Green Heron	Butorides virescens	В
Black-crowned Night Heron	Nycticorax nycticorax	B, T
Yellow-crowned Night Heron	Nyctanassa violaceus	T
Glossy Ibis	Plegadis falcinellus	В
Sandhill Crane	Grus canadensis	В
Tundra Swan	Cygnus columbianus	В,
Mute Swan	Cygnus olor	В
Snow Goose	Chen caerulescens	M(AS)
Ross's Goose	Chen rossii	
Brant	Branta bernicla	
Canada Goose	Branta canadensis	В
Wood Duck	Aix sponsa	В
Green-winged Teal	Anas crecca	

		-
Blue-winged Teal	Anas discors	В
American Black Duck	Anas rubripes	В
Mallard	Anas platyrhynchos	В
Northern Pintail	Anas acuta	
Northern Shoveler	Anas clypeata	70
Gadwall	Anas Strepera	В
Eurasian Wigeon	Anas penelope	-
American Wigeon	Anas americana	В
Canvasback	Aythya valisineria	
Redhead	Aythya americana	
Ring-necked Duck	Aythya collaris	
Greater Scaup	Aythya marila	
Lesser Scaup	Aythya affinis	
Common Eider	Somateria mollissima	
King Eider	Somateria spectabilis	
Common Goldeneye	Bucephala clangula	
Bufflehead	Bucephala albeola	_
American Woodcock	Philohela minor	В
Hooded Merganser	Lophodytes cucullatus	
Common Merganser	Mergus merganser	
Red-breasted Merganser	Mergus serrator	
Ruddy Duck	Oxyura jamaicensis	В
Black Vulture	Coragyps atratus	В
Turkey Vulture	Cathartes aura	В
Osprey	Pandion haliaetus	B, T, M(NH)
Swallowtail Kite	Elanoides forficodus	
Mississippi Kite	Ictinia mississippiensis	
Bald Eagle	Haliaeetus leucocephalus	B, E, M(NH)
Golden Eagle	Aquila chrysaetos	
Northern Harrier	Circus cyaneus	B, E, S(NH)
Sharp-shinned Hawk	Accipiter striatus	
Cooper's Hawk	Accipiter Cooperii	B, T, S(NH)
Northern Goshawk	Accipiter gentilis	E
Red-shouldered Hawk	Buteo lineatus	B, E, S(NH)
Broad-winged hawk	Buteo platypterus	В
Red-tailed Hawk	Buteo jamaicensis	В
Rough-legged Hawk	Buteo lagopus	
American Kestrel	Falco sparverius	В
Merlin	Falco columbarius	
Peregrine Falcon	Falco peregrinus	B, E, S(NH)
Common Barn Owl	Tyto alba	В
Eastern Screech Owl	Otus asio	В
Great Horned Owl	Bubo virginianus	В
Snowy Owl	Nyctea scandiaca	
Barred Owl	Strix varia	B, T, S(NH)
Long-eared Owl	Asio otus	T
Short-eared Owl	Asio flammeus	E
Northern Saw-whet Owl	Aegolius acadicus	
Ring-necked Pheasant	Phasianus colchicus	B, EX
Ruffed Grouse	Bonasa umbellus	
Eastern Wild Turkey	Meleagris gallopavo	В
Chukar	Alectoris graeca	
Northern Bobwhite	Colinus virginianus	В
Yellow Rail	Coturnicops noveboracensis	
Black Rail	Laterallus jamaicensis	T
Clapper Rail	Rallus longirostris	В
King Rail	Rallus elegans	В

Virginia Rail	Rallus limocola	В
Sora	Porzana carolina	
Common Moorhen	Gallinula chloropus	B, M(AS)
American Coot	Fulica americana	В
Black-bellied Plover	Pluvialis squatarola	
Lesser/American Golden Plover	Pluvialis dominica	
Semipalmated Plover	Charadrius semipalmatus	
Piping Plover	Charadrius melodus	E
Killdeer	Charadrius vociferus	В
Black-necked Stilt	Himantopus mexicanus	
American Avocet	Recurvirostra americana	
Greater Yellowlegs	Tringa melanoleuca	
Lesser Yellowlegs	Tringa flavipes	
Willet	Catoptrophorus semipalmatus	В
Solitary Sandpiper	Tringa solitaria	
Spotted Sandpiper	Actitis macularia	В
Upland Sandpiper	Bartramia longicauda	B, E
Semipalmated Sandpiper	Calidris pusilla	
Western Sandpiper	Calidris mauri	
Least Sandpiper	Calidris minutilla	
White-rumped Sandpiper	Calidris fuscicollis	
Baird's Sandpiper	Calidris bairdii	
Pectoral Sandpiper	Calidris melanotos	M(AS)
Purple Sandpiper	Calidris maritima	
Curlew Sandpiper	Calidris ferruginea	
Stilt Sandpiper	Calidris himantopus	
Dunlin	Calidris alpina	
Buff-breasted Sandpiper	Tryngites subruficollis	
Ruff	Philomachus pugnax	
Short-billed Dowitcher	Limnodromus griseus	
Long-billed Dowitcher	Limnodromus scolopaceus	
Common Snipe	Gallinago gallinago	
Hudsonian Godwit	Limosa limosa	
American Woodcock	Scolopax minor (Philohela minor)	В
Wilson's Phalarope	Phalaropus tricolor	
Red-necked Phalarope	Phalaropus lobatus	
Laughing Gull	Larus atricilla	
Little Gull	Larus minutus	
Common Black-headed Gull	Larus ridibundus	
Lesser Black-backed Gull	Larus fuscus	
Black-headed Gull	Larus ridibundus	
Bonaparte's Gull	Larus philadelphia	1
Ring-billed Gull	Larus delawarensis	
Herring Gull Iceland Gull	Larus argentatus	
Glaucous Gull	Larus glaucoides	
Great Black-backed Gull	Larus hyperboreusi Larus marinusi	
Gull-billed Tern	Sterna nilotica	
Caspian Tern	Sterna miotica Sterna caspia	M(AS)
Royal Tern	Sterna maxima	M(Ab)
Roseate Tern	Sterna dougallii	Е
Common Tern	Sterna hirundo	L
Forster's Tern	Sterna nirunao Sterna forsteri	В
Least Tern	Sterna antillarum	E
Black Tern	Childonias niger	L
DIMOR TOTAL	Simuomus mger	

¹ New Jersey Audubon Society reports 8,000 Ring-billed Gulls at Sharptown on April 4, 1983.

DI 1 GI.	D 1 .	Г
Black Skimmer Rock Dove	Rynchops niger	E B
	Columba livia	В
Mourning Dove	Zenaida macroura	
Black-billed Cuckoo	Coccyzus erythropthalmus	В
Yellow-billed Cuckoo	Coccyzus americanus	В
Common Nighthawk	Chordeiles minor	D
Chuck-will's-widow	Caprimulgus carolinensis	В
Whip-poor-will	Caprimulgus vociferus	В
Chimney Swift	Chaetura pelagica	В
Ruby-throated Hummingbird	Archilochus colubris	B B
Belted Kingfisher	Ceryle alcyon	
Red-headed Woodpecker	Melanerpes erythrocephalus	B, T, S(NH)
Red-bellied Woodpecker	Melanerpes carolinus	В
Yellow-bellied Sapsucker	Sphyrapicus varius	D
Downy Woodpecker	Picoides pubescens	В
Hairy Woodpecker Northern Common Flicker	Picoides villosus	B B
	Colaptes auratus	D
Pileated Woodpecker	Dryocopus pileatus	
Olive-sided Flycatcher	Contopus borealis	В
Eastern Wood Pewee	Contopus virens	D
Yellow-bellied Flycatcher	Empidonax flaviventris	D
Acadian Flycatcher	Empidonax virescens	В
Alder Flycatcher	Empidonax alnorum	В
Willow Flycatcher	Empidonax traillii	В
Least Flycatcher	Empidonax minimus	В
Eastern Phoebe	Sayornis phoebe	В
Great Crested Flycatcher	Myiarchus crinitus	В
Western Kingbird	Tyrannus verticalis	В
Eastern Kingbird Horned Lark	Tyrannus Tyrannus	
	Eremophila alpestris	В
Purple martin Tree Swallow	Progne subis	B B
	Tachycineta bicolor	
Northern Rough-winged Swallow	Stelgidopteryx serripennis	В
Bank Swallow Cliff Swallow	Riparia riparia	B B
Barn Swallow	Hirundo pyrrhonota Hirundo rustica	В
Blue Jay		В
American Crow	Cyanocitta cristata Corvus brachyrhynchos	В
	Corvus oracnymynchos Corvus ossifragus	В
Fish Crow Common Raven	Corvus ossijragus Corvus corax	Б
Black-capped Chickadee	Paurs atricapillus	
Carolina Chickadee	Parus carolinensis	В
Boreal Chickadee	Parus hudsonicus	Б
Tufted Titmouse	Parus bicolor	В
Red-breasted Nuthatch	Sitta canadensis	Б
White-breasted Nuthatch	Sitta carolinensis	В
Brown Creeper	Certhia americana	Б
Carolina Wren	Thryothorus ludovicianus	В
House Wren	Troglogytes aedon	В
Winter Wren	Troglodytes troglodytes	Ь
Sedge Wren	Cistothorus platensis	B, E, S(NH)
Marsh Wren	Cistothorus palustris	B, E, S(1111)
Golden-crowned Kinglet	Regulus satrapa	D
Ruby-crowned Kinglet	Regulus sairapa Regulus calendula	
Blue-gray Gnatcatcher	Polioptila caerulea	В
Eastern Bluebird	Sialia sialis	В
Veery	Catharus fuscescens	-
, 551,	Samuel no juscescens	

Gray-cheeked Thrush	Catharus minimus	
Swainson's Thrush	Catharus ustulatus	
Hermit Thrush	Catharus guttatus	
Wood Thrush	Hylocichla mustelina	В
American Robin	Turdus migratorius	В
Catbird	Dumetella carolinensis	В
Northern Mockingbird	Mimus polyglottos	В
Brown Thrasher	Toxostoma rufum	В
Water Pipit	Anthus rubescens	D
Cedar Waxwing	Bombycilla cedrorum	В
Northern Shrike	Lanius exubitor	D
Loggerhead Shrike	Lanius exubitor Lanius ludovicianus	E
		B, EX
European Starling	Sturnus vulgaris	B, EA
White-eyed Vireo	Vireo griseus	D
Solitary Vireo	Vireo solitarius	D
Yellow-throated Vireo	Vireo flavifrons	В
Warbling Vireo	Vireo gilvus	В
Philadelphia Vireo	Vireo philadelphicus	ъ
Red-eyed Vireo	Vireo olivaceus	В
Blue-winged Warbler	Vermivora pinus	В
Golden-winged Warbler	Vermivora chrysoptera	
Tennesee Warbler	Vermivora peregrina	
Orange-crowned Warbler	Vermivora celata	
Nashville Warbler	Vermivora reficapilla	_
Northern Parula	Parula americana	В
Yellow Warbler	Dendroica petechia	В
Chestnut-sided Warbler	Dendroica pensylvanica	
Magnolia Warbler	Dendroica magnolia	
Cape May Warbler	Dendroica tigrina	
Black-throated Blue Warbler	Dendroica caerulescens	
Yellow-rumped Warbler	Dendroica coronata	
Black-throated Green Warbler	Dendroica virens	
Blackburnian Warbler	Dendroica fusca	
Yellow-throated Warbler	Dendroica dominica	
Pine Warbler	Dendroica pinus	В
Prairie Warbler	Dendroica discolor	В
Palm Warbler	Dendroica palmarum	
Bay-breasted Warbler	Dendroica castanea	
Blackpoll Warbler	Dendroica striata	
Cerulean Warbler	Dendroica cerulea	
Black and White Warbler	Miniotilta varia	В
American Redstart	Setophaga ruticilla	В
Prothonotary Warbler	Protonotaria citrea	В
Worm-eating Warbler	Helmitheros vermivorus	В
Ovenbird	Seiurus aurocapillus	В
Northern Waterthrush	Seiurus noveboracensis	
Louisiana Waterthrush	Seiurus motacilla	В
Kentucky Warbler	Oporornis formosus	В
Connecticut Warbler	Oporornis agilis	
Mourning Warbler	Oporornis philadelphia	
Common Yellowthroat	Geothlypis trichas	В
Hooded Warbler	Wilsonia citrina	В
Wilson's Warbler	Wilsonia pusilla	_
Canada Warbler	Wilsonia canadensis	
Yellow-breasted Chat	Icteria virens	В
Summer Tanager	Piranga rubra	В
Scarlet Tanager	Piranga olivacea	В
Station Lanager	I miga omaca	_

Northern Cardinal	Cardinalis cardinalis	В
Rose-breasted Grosbeak	Pheucticus ludovicianus	
Blue Grosbeak	Guiraca caerulea	В
Indigo Bunting	Passerina cyanea	В
Dickcissel	Spiza americana	
Rufous-sided Towhee	Pipilo erythrophthalmus	В
American Tree Sparrow	Spizella arborea	
Chipping Sparrow	Spizella passerina	В
Field Sparrow	Spizella pusilla	В
Vesper Sparrow	Pooecetes gramineus	B, E, M(NH)
Lark Sparrow	Chondestes grammacus	
Savannah Sparrow	Passerculus sandwichensis	B, T
Grasshopper Sparrow	Ammodramus savannarum	B, T
Henslow's Sparrow	Ammodramus henslowii	E
Sharp-tailed Sparrow	Ammodramus caudacutus	
Seaside Sparrow	Ammodramus maritima	В
Fox Sparrow	Passerella iliaca	
Song Sparrow	Melospiza melodia	В
Lincoln's Sparrow	Melospiza lincolnii	
Swamp Sparrow	Melospiza georgiana	В
White-throated Sparrow	Zonotrichia albicollis	
White-crowned Sparrow	Zonotrichia leucophrys	
House Sparrow	Passer domesticus	B, EX
Dark-eyed Junco	Junco hyemalis	
Lapland Longspur	Calcarius lapponicus	
Snow Bunting	Plectophenax nivalis	
Bobolink	Dolichonyx oryzivorus	B, T, M(NH)
Eastern Meadowlark	Sturnella magna	В
Red-winged Blackbird	Agelaius phoeniceus	В
Rusty Blackbird	Euphagus carolinus	
Brewer's Blackbird	Euphagus cyanocephalus	
Yellow-headed Blackbird	Xanthocephalus xanthocephalus	
Boat-tailed Grackle	Quiscalus major	В
Common Grackle	Quiscalus quiscula	В
Brown-headed Cowbird	Molothrus ater	В
Orchard Oriole	Icterus spurius	В
Northern Oriole (Baltimore Oriole)	Icterus galbula	В
Pine Grosbeak	Pinicola enucleator	
Purple Finch	Carpodacus purpureus	
House Finch	Carpodacus mexicanus	В
Red Crossbill	Loxia curvirostra	
White-winged Crossbill	Loxia leucoptera	
Common Redpoll	Carduelis flammea	
Pine Siskin	Carduelis pinus	
American Goldfinch	Carduelis tristis	В
Evening Grosbeak	Hesperiphona vespertinus	

F-6

MAMMALS

Common	NameScientific Name	Notes
Opossum	Didelphis marsupialis	110105
Masked Shrew	Sorex cinereus	
Short-tailed Shrew	Blarina brevicauda	
Least Shrew	Crytotis parva	
Hairy-tailed Mole	Parascalops breweri	
Eastern Mole	Scalopus aquaticus	
Star-nosed Mole	Condylura cristata	
Little Brown Bat	Myotis lucifugus	
Northern Long-Eared Bat, Keen Myotis	Myotis septentrionalis	
Small-footed Bat	Myotis leibii	
Silver-haired Bat	Lasionycteris noctivagans	
Eastern Pipistrel	Pipistrellus subflavus	
Big Brown Bat	Eptesicus fuscus	
Red Bat	Lasiurus borealis	
Hoary Bat	Lasiurus cinereus	
Evening Bat	Nycticeius humeralis	
Eastern Cottontail	Sylvilagus floridanus	
Eastern Chipmunk	Tamias striatus	
Woodchuck	Marmota monax	
Gray Squirrel	Sciurus carolinensis	
Red Squirrel	Tamiasciurus hudsonicus	
Southern Flying Squirrel	Glaucomys volans	
Beaver	Castor candensis	
Nutria	Myocastor coypus	EX
Marsh Rice Rat	Oryzomys palustris	
White-footed Mouse	Peromyscus leucopus	
Meadow Vole	Microtus pennsylvanicus	
Pine Vole	Microtus pinetorum	
Muskrat	Ondatra zibethicus	
Southern Bog Lemming	Synaptomys cooperi	
Brown Rat, Norway Rat	Rattus norvegicus	EX
House mouse	Mus musculus	EX
Meadow Jumping Mouse	Zapus hudsonius	
Eastern Coyote	Canis latrans var.	
Red Fox	Vulpes vulpes	
Gray Fox	Urocyon cinereoargenteus	
Raccoon	Procyon lotor	
Long-tailed Weasel	Mustela frenata	
Mink	Mustela vison	
Striped Skunk	Mephitis mephitis	
River Otter	Lutra canadensis	_
Bobcat	Felis rufus	E, $S(NH)^2$
William And I all Down	01 11	

White-tailed Deer

Odocoileus virginianus

² The NJ Endangered and Non-game species program (ENSP) and NJ Natural Heritage Program have documented recorded sightings of bobcats in Salem County, although scent-post surveys have failed to provide physical evidence of their presence. A highly reclusive animal, bobcat have been reported in or around Upper Pittsgrove Township and suitable habitat exists throughout the county.

REPTILES

<u>Common Name</u> <u>Scientific Name</u> <u>Notes</u>

Common Snapping Turtle
Stinkpot
Eastern Mud Turtle

Chelydra s. serpentina
Sternotherus odoratus
Kinosternon s. subrubrum

Spotted Turtle Clemmys guttata

EX

Red-bellied Turtle

Red-eared Turtle

Pseudemys rubriventris

Pseudemys scripta elegans

Eastern Painted Turtle Chrysemys p. picta

Midland Painted Turtle Chrysemys picta marginata
Northern Fence Lizard Sceloporus undulatus hyacinthinus

Five-lined Skink Eumeces fasciatus
Northern Water Snake Nerodia s. sipedon
Northern Brown Snake Storeria d. dekayi

Northern Red-bellied Snake
Eastern Garter Snake
Thamnophis s. sirtalis
Eastern Ribbon Snake
Thamnophis s. sauritus
Eastern Smooth Earth Snake
Eastern Hognose Snake
Northern Ringneck Snake
Southern Ringneck Snake
Eastern Worm Snake
Carphophis a. amoenus

Eastern Worm Snake

Northern Black Racer

Rough Green Snake

Black Rat Snake

Eastern King Snake

Carphophis a. amoenus

Coluber c. constrictor

Opheodrys aestivus

Elaphe o. obsoleta

Lampropeltis g. getulus

Eastern Milk Snake

Scarlet Kingsnake

"Coastal Plain" Milk Snake intergrade

Lampropeltis triangulum triangulum

Lampropeltis triangulum elapsoides

L. t. triangulum x L. t. elapsoides

AMPHIBIANS

<u>Common Name</u> <u>Scientific Name</u> <u>Notes</u>

Marbled Salamander Ambystoma opacum
Spotted Salamander Ambystoma maculatum E

Eastern Tiger Salamander Ambystoma t. tigrinum E, S(NH)

Red-spotted NewtNotophthalmus v. viridescensRed-backed SalamanderPlethodon c. cinereusSlimy SalamanderPlethodon g. glutinosus

Four-toed Salamander Hemidactylium scutatum

Northern Red Salamander Pseudotriton r. ruber
Eastern Mud Salamander Pseudotriton m. montanus T

Northern Two-lined Salamander
Eastern Spadefoot Toad
Fowler's Toad
Northern Cricket Frog
Northern Spring Peeper
Northern Gray Treefrog

Eurycea b. bislineata
Scaphiopus h. holbrookii
Bufo woodhousii fowleri
Acris c. crepitans
Hyla c. crucifer
Hyla versicolor

New Jersey Chorus Frog Pseudacris triseriata kalmi

Bullfrog Rana catesbeiana

Green Frog Rana clamitans melanota

Wood Frog Rana sylvatica
Southern Leopard Frog Rana spenocephala
Pickerel Frog Rana palustris

FRESHWATER FISHES

Species that have been recorded in the Salem River watershed or adjacent portions of the Delaware River.

EX – Exotic - This is a non-indigenous species.

Common Name	Scientific Name	Notes
Sea Lamprey	Petromyzon marinus	Notes
Atlantic Sturgeon	Acipenser oxyrinchus	
American Eel	Anguilla rostrata	
Blueback Herring	Alosa aestivalis	
Alewife	Alosa pseudoharengus	
American Shad	Alosa sapidissima	
Gizzard Shad	Dorosoma cepedianum	
Goldfish	Carassius auratus	EX
Satinfin Shiner	Cyprinella analostana	Lil
Common Carp	Cyprinus carpio	EX
Eastern Silvery Minnow	Hybognathus regius	Lil
Golden Shiner	Notemigonus crysoleucas	
Spottail Shiner	Notropis hudsonius	
White Sucker	Catostomus commersoni	
Creek Chubsucker	Erimyzon oblongus	
White Catfish	Ameiurus catus	
Channel Catfish	Ictalurus punctatus	
Yellow Bullhead	Ameiurus natalis	
Brown Bullhead	Ameiurus nebulosus	
Tadpole Madtom	Noturus gyrinus	
Redfin Pickerel	Esox americanus	
Northern Pike	Esox lucius	EX
Chain Pickerel	Esox niger	Lil
Rainbow Smelt	Osmerus mordax	
Pirate Perch	Aphredoderus sayanus	
Inland Silverside	Menidia beryllina	
Banded Killifish	Fundulus diaphanus	
Mummichog	Fundulus heteroclitus	
Western Mosquitofish	Gambusia affinis	EX
Eastern Mosquitofish	Gambusia holbrooki	
Threespine Stickleback	Gasterosteus aculeatus	
White Perch	Morone americana	
Striped Bass	Morone saxatilis	
Mud Sunfish	Acantharchus pomotis	
Blackbanded Sunfish	Enneacanthus chaetodon	
Bluespotted Sunfish	Enneacanthus gloriosus	
Banded Sunfish	Enneacanthus obesus	
Redbreast Sunfish	Lepomis auritus	
Green Sunfish	Lepomis cyanellus	EX
Pumpkinseed	Lepomis gibbosus	
Warmouth	Lepomis gulosus	
Bluegill	Lepomis macrochirus	EX
Largemouth Bass	Micropterus salmoides	EX
White Crappie	Pomoxis annularis	EX
Black Crappie	Pomoxis nigromaculatus	EX
Tessellated Darter	Etheostoma olmstedi	
Yellow Perch	Perca flavescens	
Hogchoker	Trinectes maculatus	
<i>U</i>		

References for Fauna Lists

Arndt, Rudolf G. 2004. "Annotated Checklist and Distribution of New Jersey Freshwater Fishes, With Comments and Abundance." *The Bulletin of New Jersey Academy of Science*, Volume 49, No. 1. Piscataway, NJ

Beans, Bruce E. And Larry Niles, editors. 2003. *Endangered and Threatened Wildlife of New Jersey*. Rutgers University Press, New Brunswick, NJ.

Boyle, W. 1986. A Guide to Bird Finding in New Jersey. Rutgers University Press, New Brunswick, NJ.

Conant, R. 1975. *A field Guide to Reptiles and Amphibians Eastern and Central North America.* Houghton Mifflin, Boston, MA.

Dasey, Ward. Undated. Salem County, NJ Bird List. Delawarevalleybirding.com.

Dove, L. And R. Nyman, editors. 1995. *Living Resources of the Delaware Estuary*. The Delaware Estuary Program.

Honigfeld, Harriet. 1997. *Charting a Course for the Delaware Bay Watershed.* New Jersey Conservation Foundation, Far Hills, NJ

Larson, Laurie. 2002. Birds Recorded in New Jersey. New Jersey Bird Records Committee. Princeton, NJ

Leck, C. 1944. Birds of New Jersey, their habits and habitats. Rutgers University Press, New Brunswick.

Melon, Richard., Editor. 2002. The Delaware Valley Birds. The Delaware Valley Ornithological Club. Philadelphia, PA. Published online: delawarevalleybirding.com.

NatureServe. 2004. NatureServe Explorer: An online encyclopedia of life [web application]. Version 4.0. NatureServe, Arlington, VA. www.naturesave.org/explorer.

New Jersey Audubon Society. 1990-2005. Voice of New Jersey Audubon. www.njaudubon.org/sightings. Sandy Hook, NJ.

New Jersey Department of Fish and Wildlife,. "Freshwater Fish of New Jersey,"

http://www.state.nj.us/dep/fgw/chkfish.htm

New Jersey Division of Fish and Wildlife. 2003. Checklist of Reptiles of New Jersey. Trenton, NJ.

New Jersey Division of Fish and Wildlife. 2003. Checklist of Amphibians of New Jersey. Trenton, NJ.

New Jersey Division of Fish and Wildlife. 2003. Checklist of Birds of New Jersey. Trenton, NJ.

New Jersey Division of Fish and Wildlife. 2003. Checklist of Mammals of New Jersey. Trenton, NJ.

New Jersey Division of Fish and Wildlife, Endangered and Nongame Species Program. 2002. *Special Concern Species Listing*. Trenton, NJ.

New Jersey Division of Fish and Wildlife, Endangered and Nongame Species program. 2004. Landscape Project Database, Version 2. Trenton, NJ.

New Jersey Natural Heritage Program. 2001. Salem County Rare Species and Natural Communities Presently Recorded in The New Jersey Natural Heritage Database. Trenton, NJ.

New Jersey Natural Heritage Program. 2001. Special Vertebrate Animals of New Jersey. Trenton, NJ.

Paterson, B.D., G. Ceballos, W Sechrest, M.F. Tognelli, T Brooks, L. Luna, P. Ortega, I. Salazar and B.E.

Young. 2003. Digital Distribution Maps of the Mammals of the Western Hemisphere, Version 1.0. NatureServe, Arlington, VA. www.naturesave.org/explorer.

Peterson, R. 1980. A Field Guide to the Birds (Eastern Birds). Houghton Mifflin Company, Boston, MA.

Pettigrew, L. 1988. The New Jersey Wildlife Viewing Guide. Falcon Publishing, Helena MT.

Schwartz, Vicki and David Golden. 2002. *Field Guide to Reptiles and Amphibians of New Jersey*, New Jersey Division of Fish and Wildlife.

Walsh, Joan, Vince Elia, Rich Kane and Thomas Halliwell. 1999. *Birds of New Jersey*. New Jersey Audubon Society, Bernardsville, NJ.

APPENDIX G: A List of Wild Plants Likely Occurring in Mannington Township Base List Compiled by Francis G. Rapa

Modified and Occurrence Determined by Joseph R. Arsenault

Bold typeface = Species known to be in Mannington Township; Remaining (non-bold) species are probable or possible but need to be verified

Scientific Name	Common Name(s)	Notes (See key at end of list)
Acalypha gracilens	slender threeseed mercury	
Acalypha rhomboidea	Virginia threeseed mercury	
Acer negundo	boxelder	
Acer platanoides	Norway maple	NEX
Acer rubrum var. trilobum	red maple	
Acer rubrum	red maple	
Acorus calamus	alamus	
Adiantum pedatum	northern maidenhair	
Agalinis fasciculata	beach false foxglove	
Agalinis paupercula var. paupercula	smallflower false foxglove	
Agalinis purpurea	purple false foxglove	
Agalinis setacea	threadleaf false foxglove	
Agastache nepetoides	yellow giant hyssop	
Agrimonia parviflora	harvestlice	
Agrimonia rostellata	beaked agrimony	
Agrostemma githago	common corncockle	
Ailanthus altissima	tree of heaven	NEX
Aira caryophyllea	silver hairgrass	
Albizia julibrissin	mimosa	NEX
Aletris farinosa	white colicroot	
Allium canadense var. canadense	meadow garlic	
Allium vineale ssp. vineale	wild garlic	NEX
Alnus serrulata	azel alder	
Alopecurus aequalis var. aequalis	hortawn foxtail Carolina foxtail, tufted meadow-	
Alopecurus carolinianus	foxtail	M(NH)
Amaranthus arenicola	sandhill amaranth	
Amaranthus cannabinus	tidalmarsh amaranth	
Amaranthus rudis	tall amaranth	
Amaranthus spinosus	spiny amaranth	
Ambrosia artemisiifolia	annual ragweed	
Ambrosia trifida	great ragweed	
Amelanchier canadensis	Canadian serviceberry	
Amelanchier obovalis	coastal serviceberry	
Amelanchier stolonifera	running serviceberry	
Amianthium muscitoxicum	flypoison	
Amorpha fruticosa	desert false indigo	
Amphicarpaea bracteata var. bracteata	American hogpeanut	

Anagallis arvensis scarlet pimpernel

Andropogon gerardiibig bluestemAndropogon gyrans var. gyransElliott's bluestem

Anemone quinquefolianightcapsAngelica atropurpureapurplestem angelicaAntennaria parliniiParlin's pussytoes

Antennaria plantaginifolia woman's tobacco
Anthemis arvensis corn chamomile

Anthoxanthum odoratum sweet vernalgrass NEX

Apios americana groundnut

Aplectrum hyemale Adam and Eve, Puttyroot SE

Apocynum cannabinumIndianhempApocynum floribundum[none]Aquilegia canadensisred columbineArabidopsis thalianamouseear cressAralia spinosadevil's walkingstick

Arisaema triphyllum

Jack in the pulpit

Aristida lanosa woollysheath threeawn S(NH), SE
Aristida longispica slimspike threeawn

Aristida oligantha prairie threeawn
Aristida purpurascens var. virgata arrowfeather threeawn
Aristolochia serpentaria Virginia snakeroot

Aristolochia serpentaria Virginia snakeroot
Armoracia rusticana horseradish

Arrhenatherum elatius var. elatius tall oatgrass NEX

Artemisia ludovicianawhite sagebrushAsclepias amplexicaulisclasping milkweedAsclepias incarnataswamp milkweedAsclepias purpurascenspurple milkweedAsclepias syriacacommon milkweed

Asclepias tuberosabutterfly milkweedAsclepias variegataredring milkweedAsclepias verticillatawhorled milkweedAsplenium platyneuronebony spleenwortAthyrium filix-feminacommon ladyfern

Athyrium filix-femina ssp. angustumsubarctic ladyfernAthyrium filix-femina ssp. aspleniodesasplenium ladyfernAtriplex patulaspear saltbushAtriplex prostratatriangle orache

Atriplex prostratatriangle oracheBaccharis halimifoliaeastern baccharisBarbarea vernaearly yellowrocketBerberis thunbergiiJapanese barberry

Berteroa incana hoary false madwort

Betula nigra river birch

Bidens aristosa bearded beggarticks NUS

Bidens coronatacrowned beggarticksBidens discoideasmall beggarticksBidens frondosadevil's beggartickBoehmeria cylindricasmallspike false nettleBotrychium dissectumcutleaf grapefern

NEX

Botrychium matricariifolium matricary grapefern
Botrychium virginianum rattlesnake fern

Brassica rapa var. rapa field mustard NEX

Bromus japonicus, B. inermis
Bromus racemosus, B. seculina
bald brome

Bromus tectorum, B. sterilis cheatgrass NEX

Buglossoides arvensis corn gromwell Calamagrostis canadensis var. canadensis bluejoint

Callitriche heterophyllatwoheaded water-starwortCallitriche terrestristerrestrial water-starwortCaltha palustrisyellow marsh marigoldCalystegia sepium ssp. sepiumhedge false bindweed

Calystegia sepium ssp. sepiumhedge false bindweedCalystegia spithamaea ssp. spithamaealow false bindweed

low false bindweed: erect

Calystegia spithamaea bindweed S(NH), SE
Camelina microcarpa littlepod false flax

Campanula aparinoidesmarsh bellflowerCampsis radicanstrumpet creeperCardamine bulbosabulbous bittercressCardamine concatenatacutleaf toothwort

Cardaria drabawhitetopCarex absconditathicket sedgeCarex alatabroadwing sedgeCarex albolutescensgreenwhite sedge

Carex amphibola eastern narrowleaf sedge SE

Carex annectens yellowfruit sedge

Carex argyrantha hay sedge

Carex atlantica ssp. atlanticaprickly bog sedgeCarex atlantica ssp. capillaceaprickly bog sedgeCarex atlanticaprickly bog sedge

Carex barrattii Barratt's sedge S(NH)

Carex brevior shortbeak sedge Carex bullata button sedge Carex canescens silvery sedge Carex caroliniana Carolina sedge Carex cephalophora oval-leaf sedge Carex collinsii Collins' sedge Carex comosa longhair sedge Carex complanata hirsute sedge

Carex complanata

Carex crinita

Fringed sedge

Carex debilis

white edge sedge

Carex digitalis

slender woodland sedge

Carex festucacea fescue sedge

Carex folliculata northern long sedge

Carex frankii Frank's sedge S(NH); M(NH)

Carex glaucodea blue sedge

Carex granularislimestone meadow sedgeCarex hirsutellafuzzy wuzzy sedgeCarex hormathodesmarsh straw sedge

Carex hyalinolepis shoreline sedge S(NH)

Carex hystericina Carex interior

Carex intumescens

Carex lacustris

Carex laevivaginata Carex lasiocarpa Carex laxiculmis Carex laxiflora

Carex lupulina
Carex lurida

Carex nigromarginata Carex pensylvanica Carex prasina Carex rosea

Carex scoparia
Carex seorsa
Carex silicea

Carex sparganioides
Carex squarrosa
Carex stipata
Carex straminea
Carex stricta
Carex styloflexa

Carex swanii
Carex tenera
Carex tetanica
Carex tribuloides
Carex typhina

Carex umbellata Carex utriculata

Carex venusta var. minor

Carex venusta
Carex vestita
Carex vulpinoidea
Carpinus caroliniana

Carya alba Carya glabra Carya ovata Carya pallida Castanea dentata

Catalpa speciosa Celastrus orbiculata Celtis occidentalis

Cenchrus longispinus
Cenchrus tribuloides
Centaurea nigrescens
Ceratophyllum demersum
Chaerophyllum procumbens

Chamaecrista fasciculata var. fasciculata

bottlebrush sedge inland sedge

greater bladder sedge

hairy sedge

smoothsheath sedge; woollyfruit

sedge [none]

spreading sedge

broad looseflower sedge

hop sedge shallow sedge black edge sedge Pennsylvania sedge drooping sedge rosy sedge

broom sedge
weak stellate sedge

weak stellate sedge beach sedge burr reed sedge squarrose sedge owlfruit sedge eastern straw sedge **upright sedge**

swan's sedge quill sedge rigid sedge

bent sedge

blunt broom sedge

cattail sedge

parasol sedge

Northwest Territory sedge

S(NH); M(NH)

NUS

NEX

darkgreen sedge darkgreen sedge velvet sedge **fox sedge**

American hornbeam mockernut hickory pignut hickory shagbark hickory sand hickory

American chestnut

Northern catalpa Asian bittersweet

common hackberry

mat sandbur sanddune sandbur Tyrol knapweed coon's tail spreading chervil

sleepingplant

Chasmanthium laxum slender woodoats

Chelidonium majus celandine **NEX**

Chelone glabra white turtlehead

Chenopodium ambrosioides Mexican tea **NEX**

Chimaphila maculata striped prince's pine

Chimaphila umbellata pipsissewa

Chrysopsis mariana Maryland goldenaster American golden saxifrage Chrysosplenium americanum

sweet woodreed Cinna arundinacea

broadleaf enchanter's

nightshade Circaea lutetiana ssp. canadensis

Canada thistle **NEX** Cirsium arvense

Cirsium discolor field thistle Cirsium horridulum var. horridulum yellow thistle

Cirsium muticum swamp thistle

bull thistle **NEX** Cirsium vulgare

Claytonia virginica var. virginica Virginia springbeauty

NEX Clematis terniflora sweet autumn virginsbower

Clematis virginiana devil's darning needles Clethra alnifolia coastal sweetpepperbush

Comandra umbellata bastard toadflax

Commelina communis var. communis Asiatic dayflower **NEX**

S(NH)

M(NH)

climbing dayflower Commelina diffusa

Comptonia peregrina sweet fern

Conoclinium coelestinum blue mistflower pink tickseed

Coreopsis rosea Cornus alternifolia alternateleaf dogwood

Cornus amomum silky dogwood

Cornus florida flowering dogwood

Cornus racemosa gray dogwood Corylus americana American hazelnut Crataegus crus-galli cockspur hawthorn Crataegus pruinosa waxyfruit hawthorn

Crataegus uniflora dwarf hawthorn Crotalaria sagittalis arrowhead rattlebox Cryptotaenia canadensis Canadian honewort

SE Cuscuta cephalanthi buttonbush dodder

Cuscuta compacta compact dodder

Cuscuta coryli hazel dodder S(NH)

common dittany

scaldweed Cuscuta gronovii

Cunila origanoides

Cuscuta pentagona var. pentagona fiveangled dodder

smartweed dodder S(NH) Cuscuta polygonorum Cynodon dactylon Bermudagrass **NEX**

Cyperus bipartitus slender flatsedge

toothed flatsedge Cyperus dentatus

Cyperus diandrus umbrella flatsedge Cyperus engalmannii Engalmann's flatsedge

Cyperus erythrorhizos redroot flatsedge Cyperus esculentus chufa flatsedge

Cyperus filicinusfern flatsedgeCyperus flavescensyellow flatsedgeCyperus grayiGray's flatsedge

Cyperus lancastriensismanyflower/Lancaster flatsedgeSECyperus odoratusfragrant flatsedgeS(NH)Cyperus refractusreflexed flatsedgeSE

Cyperus strigosus strawcolored flatsedge moccasin flower, pink lady's

Cypripedium acaule slipper

Cytisus scoparius scotchbroom NEX

Danthonia compressaflattened oatgrassDanthonia spicatapoverty oatgrassDecodon verticillatusswamp loosestrifeDennstaedtia punctilobulaeastern hayscented fern

Deschampsia flexuosawavy hairgrassDesmodium canescenshoary ticktrefoilDesmodium laevigatumsmooth ticktrefoilDesmodium obtusumstiff ticktrefoil

Desmodium ochroleucum cream ticktrefoil S(NH)

Desmodium paniculatum var. paniculatumpanicledleaf ticktrefoilDesmodium viridiflorumvelvetleaf ticktrefoil

Dianthus armeria Deptford pink NEX

Dicentra cucullariadutchman's breechesDichanthelium acuminatum, var. fasciculatumwestern panicgrassDichanthelium acuminatum, var. lindheimeriLindheimer panicgrass

Dichanthelium boscii Bosc's panicgrass

 Dichanthelium clandestinum
 deertongue

 Dichanthelium depauperatum
 starved panicgrass

Dichanthelium dichotomum, var. dichotomumcypress panicgrassDichanthelium dichotomumcypress panicgrass

Dichanthelium ovale var. addisonii Addison's rosette grass

Dichanthelium scoparium velvet panicum

Dichanthelium sphaerocarpon, var. isophyllum roundseed panicgrass

Dichanthelium spretum Eaton's rosette grass

Dichanthelium villosissimu, var. villosissimumwhitehair rosette grassDichanthelium wrightianumWright's rosette grassDigitaria filiformisslender crabgrassDigitaria ischaemumsmooth crabgrass

Dioscorea quaternata smooth craogra
Dioscorea quaternata fourleaf yam
Dioscorea villosa wild yam

Diospyros virginianacommon persimmonDipsacus fullonumFuller's teaselNEX

Dirca palustris eastern leatherwood S(NH), M(NH)

Doellingeria infirma, umbellata cornel-leaf whitetop

Draba vernaspring drabaDrosera intermediaspoonleaf sundewDryopteris campylopteramountain woodfernDryopteris carthusianaspinulose woodfern

Dryopteris carthusiana x intermedia [none]

Dryopteris cristatacrested woodfernDryopteris intermediaintermediate woodfernDryopteris marginalismarginal woodfernDulichium arundinaceumthreeway sedgeEchinochloa crus-gallibarnyardgrassEchinochloa muricata var. muricatarough barnyardgrass

Echinochloa waltericoast cockspur grassEclipta prostratafalse daisy

Elaeagnus umbellata var. parvifolia autumn olive NEX

Elatine americanaAmerican waterwortEleocharis acicularis var. acicularisneedle spikerushEleocharis acicularisneedle spikerushEleocharis fallaxcreeping spikerushEleocharis flavescens var. flavescensyellow spikerush

Eleocharis melanocarpa blackfruit spikerush S(NH), SE

Eleocharis olivaceabright green spikerushEleocharis palustriscommon spikerushEleocharis parvuladwarf spikerush

Elephantopis carolinianus Carolina elephantsfoot S(NH), SE

Eleusine indicaIndian goosegrassElodea nuttalliiwestern waterweedElymus canadensisCanada wildrye

Elymus repens quackgrass NEX

Epigaea repens trailing arbutus

Epilobium coloratum purpleleaf willowherb

Equisetum arvensefield horsetailEragrostis capillarislace grassEragrostis cilianensisstinkgrassEragrostis hypnoidesteal lovegrassEragrostis pilosaIndian lovegrass

Erigeron strigosus var. beyrichii Beyrich's fleabane
Eriocaulon compressum flattened pipewort

Erodium cicutarium redstem stork's bill
Erythronium americanum dogtooth violet
Euonymus americana strawberry bush

Euonymus atropurpurea var. atropurpurea eastern wahoo

Euonymus atropurpureaeastern wahooEupatorium dubiumcoastalplain joepyeweedEupatorium hyssopifoliumhyssopleaf thoroughwort

Eupatorium leucolepis var. leucolepis justiceweed

Eupatorium maculatum var. maculatum spotted joepyeweed

Eupatorium perfoliatumcommon bonesetEupatorium purpureumsweetscented joepyeweedEupatorium rotundifoliumroundleaf thoroughwortEupatorium serotinumlateflowering thoroughwort

Euphorbia cyparissias cypress spurge NEX

Euphorbia ipecacuanhae American ipecac

Euphorbia corollata

Euphorbia purpurea Darlington's glade spurge SE

Eurybia radula low rough aster S(NH), SE

flowering spurge

Eurybia spectabilis western showy aster

Euthamia graminifolia var. graminifolia flat-top goldentop

Euthamia graminifolia flat-top goldentop

Eagus grandifolia American beech

Fagus grandifoliaAmerican beechFestuca subverticillatanodding fescueFimbristylis autumnalisslender fimbryFimbristylis carolinianaCarolina fimbryFragaria virginianawild strawberry

Fraxinus americanawhite ashFraxinus pennsylvanicagreen ash

Froelichia gracilis slender snakecotton NUS

Fumaria officinalis ssp. officinalis drug fumitory
Galactia regularis eastern milkpea

Galactia volubilis downy milkpea SE

Galearis spectabilisshowy orchidGalium aparinestickywillyGalium asprellumrough bedstrawGalium circaezans var. circaezanslicorice bedstraw

Galium tinctoriumstiff marsh bedstrawGalium trifidumthreepetal/small bedstrawSE

Galium triflorum fragrant bedstraw

Galium verum Yellow Spring bedstraw NEX

Gamochaeta purpurea spoonleaf purple everlasting
Gaura biennis biennial beeblossom

Gaylussacia baccata

Gentiana saponaria

harvestbells

Geranium carolinianumCarolina geraniumGeranium maculatumspotted geranium

Geum virginianum cream avens

Glechoma hederacea ground ivy NEX

Gleditsia triacanthos honeylocust
Glyceria acutiflora creeping mann

Glyceria acutifloracreeping mannagrassGlyceria canadensisrattlesnake mannagrassGlyceria obtusaAtlantic mannagrassGlyceria septentrionalisfloating mannagrass

Glyceria striata
Glyceria striata
fowl mannagrass
Gratiola neglecta
Gratiola virginiana
clammy hedgehyssop
Gymnopogon ambiguus
bearded skeletongrass

Hamamelis virginianaAmerican witchhazelHelenium autumnalecommon sneezeweedHelenium flexuosumpurplehead sneezeweed

Helianthemum bicknellii oary frostweed
Helianthus angustifolius swamp sunflower
Helianthus decapetalus thinleaf sunflower
Helianthus giganteus giant sunflower
Helianthus laetiflorus cheerful sunflower

Helianthus strumosus paleleaf woodland sunflower

Hemerocallis fulva orange daylily NEX

Hepatica nobilis var. obtusa roundlobe hepatica

Heteranthera multiflora bouquet mudplantain S(NH)

Heteranthera reniformiskidneyleaf mudplantainHeuchera americanaAmerican alumroot

Hibiscus moscheutos ssp. moscheutos crimsoneyed rosemallow

Hibiscus moscheutos crimsoneyed rosemallow

Hibiscus syriacus rose of Sharon NEX

Hieracium caespitosum meadow hawkweed

Hieracium gronoviiqueendevilHieracium piloselloidestall hawkweedHieracium venosumrattlesnakeweed

Holcus lanatus common velvetgrass NEX

Holosteum umbellatumjagged chickweedHoustonia caeruleaazure bluetHuperzia lucidulashining clubmossHumulus lupulus var. lupuluscommon hop

Hydrocotyle ranunculoides floating marshpennywort S(NH), SE

Hydrocotyle umbellata manyflower marshpennywort

Hydrophyllum virginianumShawnee saladHylotelephium telephium ssp. telephiumwitch's moneybags

Hypericum adpressum creeping/Bartons St. Johnswort S(NH), SE

Hypericum boreale northern St. Johnswort
Hypericum canadense lesser Canadian St. Johnswort

Hypericum denticulatumcoppery St. JohnswortHypericum hypericoides ssp. hypericoidesSt. Andrew's cross

Hypericum mutilumdwarf St. JohnswortHypericum perforatumcommon St. JohnswortHypericum punctatumspotted St. Johnswort

Ilex glabrainkberryIlex laevigatasmooth winterberryIlex opacaAmerican holly

Ilex verticillatacommon winterberryImpatiens capensisjewelweed

Ipomoea coccinea redstar

Ipomoea hederacea ivyleaf morning-glory NEX
Ipomoea pandurata man of the earth

Iris pseudacorus paleyellow iris NEX

Isoetes engelmanniiAppalachian quillwortIsoetes ripariashore quillwortIsoetes tenellaspiny-spore quillwortIsotria verticillatapurple fiveleaf orchidItea virginicaVirginia sweetspire

Juncus acuminatus tapertip rush
Juncus debilis weak rush
Juncus dichotomus forked rush
Juncus effusus var. solutus lamp rush

Juncus effusus common rush
Juncus scirpoides needlepod rush
Juncus subcaudatus woodland rush

Juncus tenuispoverty rushJuniperus virginianaeastern redcedarKalmia latifoliamountain laurel

Kosteletzkya virginicaVirginia saltmarsh mallowKrigia virginicaVirginia dwarfdandelionKyllinga brevifoliashortleaf spikesedgeLactuca biennistall blue lettuce

Lactuca canadensis Canada lettuce

Lamium amplexicaulehenbit deadnettleNEXLamium purpureumpurple deadnettleNEX

Laportea canadensis Canadian woodnettle

Lathyrus japonicus var. maritimusbeach peaLathyrus japonicus var. pellitusbeach peaLathyrus palustrismarsh peaLeersia oryzoidesrice cutaras

Leersia oryzoides rice cutgrass

Leersia virginica whitegrass

Lemna minor minute duckweed S(NH), SE

NEX

Leontodon taraxacoides ssp. taraxacoides lesser hawkbit

Lepidium campestre field pepperweed

Viscinia papparer

Lepidium virginicumVirginia pepperweedLeptochloa fusca ssp. fascicularisbearded sprangletopLespedeza violaceaviolet lespedezaLeucothoe racemosaswamp doghobble

Liatris pilosa var. pilosa shaggy blazing star
Ligustrum vulgare European privet

Lindera benzoin var. benzoinnorthern spicebushLindera benzoin var. pubescensnorthern spicebushLindera benzoinnorthern spicebush

Lindernia dubia var. anagallidea yellowseed false pimpernel

Lindernia dubiayellowseed false pimpernelLinum mediumstiff yellow flax

Liquidambar styraciflua sweetgum

Liriodendron tulipifera tuliptree, yellow poplar

Lobelia cardinaliscardinalflowerLobelia inflataIndian-tobaccoLobelia puberuladowny lobeliaLolium perenne ssp. perenneperennial ryegrass

Lolium pratense meadow ryegrass NEX
Lonicera japonica Japanese honevsuckle NEX

Lonicera japonica Japanese honeysuckle Ludwigia alternifolia seedbox

Ludwigia palustris seedbox

Ludwigia palustris marsh seedbox

Ludwigia peploides ssp. glabrescens floating primrose-willow
Ludwigia sphaerocarpa globefruit primrose-willow

Luzula acuminata hairy woodrush M(NH)

Luzula bulbosabulbous woodrushLuzula multiflora ssp. Multiflora; var. multifloracommon woodrush

Lycopodiella copelandii [none]

Lycopodium clavatum running clubmoss Lycopodium dendroideum tree groundpine Lycopodium digitatumfan clubmossLycopodium obscurumrare clubmossLycopodium tristachyumdeeproot clubmoss

 Lycopus americanus
 American water horehound

 Lycopus amplectens
 clasping water horehound

Lycopus europaeus gypsywort

Lycopus rubellustaperleaf water horehoundLycopus uniflorusnorthern bugleweedLycopus virginicusVirginia water horehound

Lyonia ligustrina var. ligustrina maleberry
Lyonia ligustrina maleberry

Lysimachia ciliatafringed loosestrifeLysimachia hybridalowland yellow loosestrifeLysimachia quadrifoliawhorled yellow loosestrifeLysimachia terrestrisearth loosestrife

Lythrum salicariapurple loosestrifeNEXMaclura pomiferaosage orangeNUS

Magnolia virginianasweetbayMaianthemum canadenseCanada mayflower

Maianthemum racemosum ssp. racemosum feathery false lily of the vally; false solomons seal

Maianthemum stellatum starry false lily of the vally

Marrubium vulgarehorehoundMedeola virginianaIndian cucumber

Melampyrum lineare var. latifolium narrowleaf cowwheat

Melilotus officinalisyellow sweetcloverNEXMelissa officinaliscommon balm

Menispermum canadense common moonseed

Mentha arvensiswild mintMentha spicataspearmint

Mikania scandensclimbing hempvineMimulus alatussharpwing monkeyflower

Miscanthus sinensis Chinese silvergrass NEX

Mitchella repenspartridgeberryMonotropa hypopithyspinesapMonotropa unifloraIndianpipeMorella caroliniensissouthern bayberryMorella pensylvanicanorthern bayberry

Morus alba white mulberry NEX

Muhlenbergia mexicana Mexican muhly
Muhlenbergia schreberi nimblewill

Myosotis arvensisfield forget-me-notMyosotis laxabay forget-me-notMyosotis vernaspring forget-me-notMyriophyllum humilelow watermilfoil

Myriophyllum pinnatum cutleaf watermilfoil S(NH), SE

Najas flexilisnodding waternymphNajas gracillimaslender waternymph

Nelumbo lutea American lotus SE; M(NH)

Nelumbo nucifera sacred lotus

Nuphar lutea ssp. advena yellow pond-lily

Nuphar lutea ssp. pumila yellow pond-lily SE

Nuphar lutea ssp. rubrodiscayellow pond-lilyNuttallanthus canadensisCanada toadflax

Nymphaea odorata ssp. odorata

American white waterlily

Nymphaea odorata
American white waterlily
Nyssa sylvatica
tupelo, blackgum

Obolaria virginicaVirginia pennywortEnothera bienniscommon evening-primroseOenothera fruticosa ssp. fruticosanarrowleaf evening-primrose

Oenothera fruticosa ssp. fruticosanarrowleaf evening-primroseOenothera fruticosanarrowleaf evening-primroseOldenlandia unifloraclustered mille graines

Onoclea sensibilis sensitive fern

Onosmodium virginianum wild Job's tears S(NH), SE

Ophioglossum pusillumnorthern adderstongueOphioglossum vulgatumsouthern adderstongue

devil's tongue cactus, eastern
Opuntia humifusa prickly pear

Ornithogalum umbellatum sleepydick NEX

Orontium aquaticum goldenclub
Osmunda cinnamomea cinnamon fern

Osmunda claytoniana interrupted fern
Osmunda regalis var. spectabilis royal fern

Osmunda regalisroyal fernOxalis strictacommon yellow oxalisPanax trifoliusdwarf ginseng

Panicum amarumbitter panicgrassPanicum ancepsbeaked panicgrass

 Panicum dichotomiflorum
 fall panicgrass

 Panicum philadelphicum
 Philadelphia panicgrass

 Panicum viaidulum var alongatum
 recton penicgrass

Panicum rigidulum var. elongatumredtop panicgrassPanicum rigidulum var. pubescensredtop panicgrassPanicum rigidulum var. rigidulumredtop panicgrass

Panicum rigidulumredtop panicgrassPanicum verrucosumwarty panicgrassPanicum virgatum var. virgatumswitchgrass

Panicum virgatumswitchgrassParthenocissus quinquefoliaVirginia creeper

Paspalum dissectummudbank crowngrassPaspalum laevefield paspalumPaspalum setaceumthin paspalum

Paulownia tomentosa princesstree NEX

Pedicularis lanceolataswamp lousewortPeltandra virginicagreen arrow arum

Phalaris arundinacea reed canarygrass NUS

Phaseolus polystachios var. polystachios wild kidney bean

Phleum pratensetimothyNEXPhlox maculata ssp. maculataSpotted phloxM(NH)

Phlox maculata ssp. maculataSpotted phloxM(NH)Phlox maculatawild sweetwilliam

Phlox paniculata fall phlox

Photinia floribundapurple chokeberryPhotinia melanocarpablack chokeberry

Phragmites australiscommon reedNUSPhyllostachys aureagolden bambooNEXPhyllostachys viridiglaucescensgreenwax bambooNEX

Physalis heterophyllaclammy groundcherryPhysalis longifolia var. subglabratalongleaf groundcherryPhytolacca americanaAmerican pokeweed

Pilea pumila Canadian clearweed
Pinus echinata shortleaf pine
Pinus strobus eastern white pine

Pinus taeda loblolly pine S(NH)

Pinus virginiana Virginia pine

Plantago aristata largebracted plantain

Plantago lanceolataEnglish plantainNEXPlantago majorcommon plantainNUS

Plantago virginicaVirginia plantainPlatanthera laceragreen fringed orchidPluchea odorata var. succulentasweetscent

Poa annua annual bluegrass

Poa trivialis rough bluegrass NEX

Podophyllum peltatum mayapple

Polemonium reptans Greek valerian SE, M(NH)

Polygala incarnata procession flower SE

Polygala lutea orange milkwort

Polygala mariana Maryland milkwort M(NH)

Polygala sanguineapurple milkwortPolygonatum biflorum var. commutatumsmooth Solomon's sealPolygonella articulatacoastal jointweedPolygonum arifoliumhalberdleaf tearthumbPolygonum aviculareprostrate knotweedPolygonum careyiCarey's smartweed

Polygonum convolvulus black bindweed

Polygonum cuspidatum Japanese knotweed NEX

Polygonum hydropiperoidesswamp smartweedPolygonum lapathifoliumcurlytop knotweed

Polygonum orientale kiss me over the garden gate NEX

Polygonum pensylvanicum Pennsylvania smartweed

Polygonum perfoliatumAsiatic tearthumbNEXPolygonum persicariaspotted ladysthumbNEX

Polygonum punctatum dotted smartweed
Polygonum robustius stout smartweed

Polygonum sagittatumarrowleaf tearthumbPolygonum scandens var. scandensclimbing false buckwheat

Polygonum setaceumbog smartweedPolypodium virginianumrock polypodyPolystichum acrostichoides var. acrostichoidesChristmas fern

Pontederia cordata pickerelweed

Populus alba white poplar NEX

Populus grandidentata

Populus heterophyllaswamp cottonwoodPopulus nigraLombardy poplar

Potamogeton crispus curly pondweed
Potamogeton epihydrus ribbonleaf pondweed

bigtooth aspen

NEX

Potamogeton nodosusFinbonical pondweedPotamogeton nodosuslongleaf pondweedPotamogeton pulcherspotted pondweed

Potamogeton pusillus ssp. pusillussmall pondweedPotamogeton pusillussmall pondweedPotentilla argenteasilver cinquefoilPotentilla canadensisdwarf cinquefoil

Potentilla norvegicaNorwegian cinquefoilPotentilla simplexcommon cinquefoilPrenanthes albawhite rattlesnakeroot

 Prenanthes serpentaria
 cankerweed

 Prenanthes trifoliolata
 gall of the earth

 Proserpinaca intermedia
 intermediate mermaidweed

 Proserpinaca palustris
 marsh mermaidweed

 Proserpinaca palustris
 comblete mermaidweed

Proserpinaca pectinatacombleaf mermaidweedPrunella vulgariscommon selfhealPrunus americanaAmerican plum

Prunus angustifoliaChickasaw plumS(NH), SEPrunus cerasus, P. aviumsour cherry, bird cherryNEX

Prunus serotinablack cherryPseudognaphalium obtusifoliumrabbittobacco

Pseudosasa japonica arrow bamboo NEX

Pteridium aquilinum var. latiusculumwestern brackenfernPteridium aquilinumwestern brackenfern

Ptilimnium capillaceumherbwilliamPueraria montana var. lobatakudzu-vineNEX

Pycnanthemum setosumawned mountainmintPycnanthemum tenuifoliumnarrowleaf mountainmintPycnanthemum verticillatum var. verticillatumwhorled mountainmintPycnanthemum verticillatumwhorled mountainmint

Pycnanthemum verticillatumwhorled mountainmintPyrola americanaAmerican wintergreenQuercus albawhite oak

Quercus bicolorswamp white oakQuercus falcatasouthern red oakQuercus marilandicablackjack oakQuercus michauxiiswamp chestnut oak

Quercus palustrispin oakQuercus phelloswillow oakQuercus prinuschestnut oakQuercus rubra var. ambiguanorthern red oak

Quercus rubra northern red oak

Quercus rubra northern red oak

Quercus rudkinii [none]

Quercus saulii[none]Quercus stellatapost oakQuercus velutinablack oak

Ranunculus abortivus littleleaf buttercup

Ranunculus bulbosusSt. Anthony's turnipNEXRanunculus ficariafig buttercupNEX

Ranunculus hispidus var. nitidus bristly buttercup

Ranunculus pusillus low spearwort
Ranunculus recurvatus blisterwort
Ranunculus repens creeping buttercup

Ranunculus sceleratus cursed buttercup
Ranunculus trichophyllus var. trichophyllus threadleaf crowfoot

Rhexia mariana var. mariana Maryland meadowbeauty

Rhexia virginica handsome Harry

Rhododendron atlanticum dwarf azalea S(NH), SE

Rhododendron periclymenoides pink azalea

Rhododendron viscosumswamp azaleaRhus copallinumflameleaf sumac

Rhynchospora capitellatabrownish beaksedgeRhynchospora macrostachyatall horned beaksedge

Rhynchospora scirpoides longbeak beaksedge S(NH)

Ribes hirtellum hairystem gooseberry

Robinia hispidabristly locustNUSRobinia pseudoacaciablack locustNUS

Robinia pseudoacaciablack locustRobinia viscosaclammy locust

Rorippa nasturtium-aquaticum watercress
Rorippa palustris ssp. hispida hispid yellowcress
Rorippa palustris bog yellowcress

Rorippa sylvestris creeping yellowcress

Rosa carolina Carolina rose
Rosa multiflora multiflora rose NEX

Rosa multiforaIndittiora roseRosa palustrisswamp roseRotala ramosiorlowland rotalaRubus cuneifoliussand blackberryRubus flagellarisnorthern dewberry

Rubus hispidusbristly dewberryRubus idaeusAmerican red raspberry

Rubus laciniatus cutleaf blackberry NEX

Rubus occidentalis black raspberry
Rudbeckia laciniata black coneflower

Rumex verticillatusswamp dockSagina decumbenstrailing pearlwortSagina procumbensbirdeye pearlwortSagittaria calycina var. spongiosahooded arrowhead

Sagittaria latifolia broadleaf arrowhead Sagittaria montevidensis giant arrowhead

Sagittaria rigida sessilefruit arrowhead Salix alba white willow

Salix alba white willow NEX
Salix fragilis crack willow NEX

Salix humilis var. tristisprairie willowSalix humilisprairie willowSalix interiorsandbar willow

Salix nigra

Salix sericea

Sambucus nigra ssp. canadensis

Sanguinaria canadensis Sanguisorba canadensis

Sanicula odorata

Sassafras albidum

Saxifraga pensylvanica Saxifraga virginiensis

Schoenoplectus americanus

Schoenoplectus fluviatilis

Schoenoplectus pungens var. pungens

Schoenoplectus smithii

Schoenoplectus tabernaemontani

Scirpus atrovirens

Scleranthus annuus Scleria triglomerata

Scrophularia lanceolata Scrophularia marilandica Scutellaria elliptica

Scutellaria galericulata

Scutellaria integrifolia

Scutellaria lateriflora

Scutellaria parvula var. missouriensis

Selaginella apoda Senna hebecarpa

Sericocarpus asteroides

Sericocarpus linifolius Setaria faberi

Setaria magna

Setaria parviflora Sherardia arvensis

Sida spinosa

Silene antirrhina Silene latifolia ssp. alba

Silene stellata

 ${\it Sisymbrium\ officinale}$

Sisyrinchium atlanticum Sisyrinchium fuscatum Sisyrinchium mucronatum

Sium suave

Smilax pseudochina

Smilax rotundifolia

Solanum carolinense Solanum dulcamara Solanum physalifolium

Solanum ptychanthum

Solidago canadensis v. scabra

Solidago latissimifolia

black willow

silky willow

common elderberry

bloodroot

Canadian burnet

clustered blacksnakeroot

sassafras

eastern swamp saxifrage

early saxifrage chairmaker's bulrush

river bulrush

common threesquare

Smith's bulrush

softstem bulrush M(NH)

S(NH), SE

NEX

green bulrush

German knotgrass whip nutrush lanceleaf figwort carpenter's square

hairy skullcap marsh skullcap **helmet flower**

blue skullcap

Leonard's skullcap, small

skullcap

meadow spikemoss American senna

toothed whitetop aster

narrowleaf whitetop aster

Japanese bristlegrass

giant bristlegrass" marsh bristlegrass

blue fieldmadder prickly fanpetals

sleepy silene bladder campion widowsfrill hedgemustard

eastern blue-eyed grass coastalplain blue-eyed grass needletip blue-eyed grass hemlock waterparsnip

bamboo vine

roundleaf greenbrier

Carolina horsenettle climbing nightshade hoe nightshade

West Indian nightshade

Canada goldenrod

Elliott's goldenrod

G - 16

Solidago nemoralis gray goldenrod
Solidago rugosa wrinkleleaf goldenrod

Solidago uliginosabog goldenrodSolidago ulmifoliaelmleaf goldenrodSonchus asperspiny sowthistle

Sparganium americanum American bur-reed

Spartina cynosuroides, S. pectinaceabig cordgrassSpergula morrisomiicorn spurrySphenopholis intermediaslender wedgescaleSphenopholis nitidashiny wedgescaleSphenopholis obtusataprairie wedgescale

Sphenopholis pensylvanica swamp oats M(NH)

Spiraea prunifolia bridalwreath spirea

Spiraea tomentosasteeplebushSpirodela polyrrhizacommon duckmeatSporobolus clandestinusrough dropseedSporobolus vaginifloruspoverty dropseed

Stachys asperahyssopleaf hedgenettleStachys hyssopifoliahyssopleaf hedgenettleStachys palustrismarsh hedgenettleStaphylea trifoliaAmerican bladdernutStrophostyles helyulatrailing fuzzybean

Strophostyles helvula trailing fuzzybean
Strophostyles umbellata pink fuzzybean

Stylosanthes biflora sidebeak pencilflower S(NH)

Symphyotrichum dumosum var. dumosum rice button aster Symphyotrichum lanceolatum ssp., lanceolatum

var. lanceolatum white panicle aster

Symphyotrichum lateriflorum var. lateriflorum
Symphyotrichum novae-angliae
New England aster

Symphyotrichum pilosum hairy white oldfield aster

Symphyotrichum puniceum var. puniceumpurplestem aster, shining asterSymphytum officinalecommon comfreyTaenidia integerrimayellow pimpernel

Taraxacum officinale common dandelion NUS

SE

Taxodium distichumbald cypressTephrosia virginianaVirginia tephrosiaTeucrium canadenseCanada germanderThalictrum pubescensking of the meadow

Thalictrum thalictroidesrue anemoneThelypteris noveboracensisNew York fernThelypteris palustris var. pubescenseastern marsh fern

Thelypteris palustriseastern marsh fernThelypteris simulatabog fernThlaspi arvensefield pennycress

Tilia americana American basswood
Tipularia discolor crippled cranefly S(NH)

Torreyochloa pallida (var. pallida) pale false mannagrass
Toxicodendron radicans ssp. radicans eastern poison ivy

Toxicodendron radicanseastern poison ivyTradescantia virginianaVirginia spiderwort

Triadenum virginicum Virginia marsh St. Johnswort Trichostema setaceum narrowleaf bluecurls

Tridens flavus var. flavus purpletop tridens

Trientalis borealisstarflowerTrifolium aureumgolden cloverNEXTrifolium pratensered cloverNEXTrifolium repenswhite cloverNEX

Triodanis perfoliata var. perfoliata clasping Venus' looking-glass

Triodanis perfoliata clasping Venus' looking-glass
Triplasis purpurea purple sandgrass

Tripsacum dactyloides eastern gamagrass
Typha angustifolia narrowleaf cattail
Typha latifolia broadleaf cattail
Ulmus americana American elm
Ulmus rubra slippery elm
Urtica dioica ssp. gracilis California nettle

Urtica dioica stinging nettle NUS

Utricularia gibbahumped/two-flower bladderwortS(NH), SEUtricularia inflataswollen bladderwort

Utricularia macrorhiza common bladderwort

Utricularia purpurea eastern purple bladderwort S(NH)

Uvularia perfoliataperfoliate bellwortUvularia sessilifoliasessileleaf bellwortVaccinium angustifoliumlowbush blueberryVaccinium corymbosumhighbush blueberryVaccinium fuscatumblack highbush blueberryVaccinium pallidumBlue Ridge blueberryVeratrum viridegreen false hellebore

Verbena hastata swamp verbena
Vernonia glauca broadleaf ironweed SE

Vernonia noveboracensisNew York ironweedVeronica agrestisgreen field speedwellVeronica americanaAmerican speedwell

Veronica hederifolia ivyleaf speedwell NEX

Veronica officinaliscommon gypsyweedVeronica persicabirdeye speedwellViburnum acerifoliummapleleaf viburnumViburnum dentatumsouthern arrowwood

 Viburnum nudum var. cassinoides
 withe-rod

 Viburnum prunifolium
 blackhaw

 Vicia tetrasperma
 lentil vetch

 Vicia villosa
 winter vetch

 Vicia villosa
 winter vetch

Vicia villosa winter vetch
Viola affinis sand violet

Viola arvensis European field pansy

Viola bicolor field pansy

Viola brittoniananorthern coastal violetViola conspersaAmerican dog violetViola cucullatamarsh blue violet

Viola hirsutula southern woodland violet

Viola lanceolatabog white violetViola palmataearly blue violetViola pedatabirdfoot violet

Viola primulifolia

Viola pubescens var. pubescensdowny yellow violetViola pubescensdowny yellow violetViola sagittata var. sagittataarrowleaf violetViola sagittataarrowleaf violet

Viola sororia common/northern blue violet SE

[none]

SE

Vitis aestivalissummer grapeVitis labruscafox grapeVitis ripariariverbank grapeVitis vulpinafrost grape

squirreltail fescue, Squirreltail

Vulpia sciurea six-weeks grass

Vulpia octoflorasixweeks fescueWolffia brasiliensisBrazilian watermealWolffia columbianaColumbian watermealFlorida mudmidget, sworb

Wolffiella gladiata bogmat SE, M(NH)

Woodwardia areolatanetted chainfernWoodwardia virginicaVirginia chainfernXanthium strumarium var. canadenseCanada cockleburrYucca filamentosaAdam's needleZizania aquaticaannual wildrice

Key:

M(NH) - Mannington, Natural Heritage: This is an endangered plant species that is documented as occurring within Mannington Township by the New Jersey Natural Heritage Program.

S(NH) - Salem, Natural Heritage: This is an endangered plant species that is documented as occurring within Salem County by the New Jersey Natural Heritage Program.

NUS - Nonindigenous US Native - This plant species' native range includes portions of the United States outside of southern New Jersey. It has colonized or grows wild in natural areas within Salem County.

NEX - Nonindigenous Exotic - This plant species is native to foreign countries and it has colonized or grows wild in natural areas within Salem County.

SE - State Endangered - This plant species is listed on New Jersey's official endangerd species list

FE - Federal Endangered - This plant species is listed as an endangered species by the US Fish and Wildlife Service.

This page left blank intentionally.

APPENDIX H: Threatened and Endangered Species in Mannington

Rare Plant and Animal Species and Natural Communities Presently Recorded in the NJ Natural Heritage Database for Mannington				
Scientific name	Common Name	Federal Status*	NJ Status*	State Rank**
Terrestrial Community - Other	r Classification			I.
Brackish tidal marsh complex				S2?
Vascular Plants				
Alopecurus carolinianus	Tufted Meadow-foxtail			S2
Carex frankii	Frank's Sedge			S3
Carex typhina	Cat-tail Sedge			S3
Cyperus engelmannii	Engelmann's Flat Sedge			S2
Dirca palustris	Leatherwood			S2
Luzula acuminata	Hairy Wood-rush		Е	S2
Nelumbo lutea	American Lotus		Е	S1
Phlox maculata var. maculata	Spotted Phlox			S3
Polemonium reptans	Greek-valerian		Е	S1
Polygala mariana	Maryland Milkwort			S2
Schoenoplectus novae-angliae	New England Bulrush			S2
Sphenopholis pensylvanica	Swamp Oats			S2
Wolffiella floridana	Sword Bogmat		Е	S1
Habitat				
Bald eagle foraging area		LT	Е	S1B, S2N
Bald eagle nest buffer		LT	Е	S1B, S2N
Vertebrates				
Dolichonyx oryzivorus	Bobolink		T/T	S2B
Clemmys muhlenbergii	Bog turtle	LT	Е	S2
Terrapene carolina	Eastern box turtle		Special Concern	S5B
Pandion haliaetus	Osprey		T/T	S2B
Pooecetes gramineus	Vesper sparrow		Е	S1B, S2N

* Key to Federal and State Status Codes

T	Threatened species – may become endangered if conditions surrounding the species	
	begin to or continue to deteriorate. Status separated by a slash (/) indicate a dual	
	status. First status refers to the state breeding population, and second status refers to	
	the migratory or winter population.	
E	Endangered species – one whose prospects for survival within the state are in	
	immediate danger due to one or many factors.	
Special	Species of Special Concern in New Jersey – warrants special attention because of	
Concern	evidence of decline, inherent vulnerability to environmental deterioration, or habitat	
	modification that would result in their becoming a threatened species.	
LT	Taxa formerly listed as threatened	

** Key to State Element Rank

S1 Critically imperiled in NJ because of extreme rarity (5 or fewer occurrences or very	
	remaining individuals or acres).
S2	Imperiled in NJ because of rarity (6 to 20 occurrences).

S3	Rare in state with 21 to 50 occurrences. Includes elements which are widely distributed		
	but with small populations/acreage, or with restricted distribution but locally abundant.		
S4	Apparently secure in state, with many occurrences.		
S5	Demonstrably secure in state and essentially ineradicable under present conditions.		
В	Refers to the breeding population in the state		
N	Refers to the non-breeding population in the state		
?	It has not been determined if the record is indicative of significant habitat, or the		
	indentification of the species or community may be confusing or disputed.		

Sources: New Jersey Department of Environmental Protection, Division of Fish and Wildlife, "Wildlife Species of Special Concern in New Jersey," http://www.state.nj.us/dep/fgw/spclspp.htm

New Jersey Department of Environmental Protection, Division of Parks and Forestry, "Special Plants of NJ - Appendix I - Categories & Definition," http://www.state.nj.us/dep/parksandforests/natural/heritage/spplant_ap1.html

CAUTIONS AND RESTRICTIONS ON NATURAL HERITAGE DATA

The quantity and quality of data collected by the Natural Heritage Program is dependent on the research and observations of many individuals and organizations. Not all of this information is the result of comprehensive or site-specific field surveys. Some natural areas in New Jersey have never been thoroughly surveyed. As a result, new locations for plant and animal species are continuously added to the database. Since data acquisition is a dynamic, ongoing process, the Natural Heritage Program cannot provide a definitive statement on the presence, absence, or condition of biological elements in any part of New Jersey. Information supplied by the Natural Heritage Program summarizes existing data known to the program at the time of the request regarding the biological elements or locations in question. They should never be regarded as final statements on the elements or areas being considered, nor should they be substituted for on-site surveys required for environmental assessments. The attached data is provided as one source of information to assist others in the preservation of natural diversity.

This office cannot provide a letter of interpretation or a statement addressing the classification of wetlands as defined by the Freshwater Wetlands Act. Requests for such determination should be sent to the DEP Land Use Regulation Program, P.O. Box 401, Trenton, NJ 08625-0401.

The Landscape Project was developed by the Division of Fish & Wildlife, Endangered and Nongame Species Program to map critical habitat for rare animal species. Some of the rare species data in the Landscape Project is in the Natural Heritage Database, while other records were obtained from other sources. Natural Heritage Database response letters will list all species (if any) found during a search of the Landscape Project. However, any reports that are included with the response letter will only reference specific records if they are in the Natural Heritage Database. This office cannot answer any inquiries about the Landscape Project. All questions should be directed to the DEP Division of Fish and Wildlife, Endangered and Nongame Species Program, P.O. Box 400, Trenton, NJ 08625-0400.

This cautions and restrictions notice must be included whenever information provided by the Natural Heritage Database is published.



New Jersey Endangered and Threatened Species

Birds			
Endangered		Threatened	
American Bittern	Botaurus lentiginosos	Bobolink	Dolichonyx oryzivorus BR
	Haliaeetus leucocephalus		Haliaeetus leucocephalus NB
Eagle, bald	BR **	Bald Eagle	**
Falcon, peregrine	Falco peregrinus	Cooper's Hawk	Accipiter cooperii
Goshawk, northern	Accipiter gentilis BR	Red-shouldered Hawk	Buteo lineatus NB
Grebe, pied-billed	Podilymbus podiceps*	Black-crowned night-heron	Nycticorax nycticorax BR
		Yellow-crowned night-	
Harrier, northern	Circus cyaneus BR	heron	Nyctanassa violaceus
Hawk, red-shouldered	Buteo lineatus BR	Red knot	Calidris canutus BR
Owl, short-eared	Asio flammeus BR	Osprey	Pandion haliaetus BR
Plover, piping	Charadrius melodus**	Barred owl	Strix varia
Sandpiper, upland	Batramia longicauda	Long-eared owl	Asio otus
Shrike, loggerhead	Lanius ludovicianus	Black rail	Laterallus jamaicensis
Skimmer, black	Rynchops niger BR	Black skimmer	Rynchops niger NB
Sparrow, Henslow's	Ammodramus henslowii	Grasshopper sparrow	Ammodramus savannarum BR
Sparrow, vesper	Pooecetes gramineus BR	Savannah sparrow	Passerculus sandwichensis BR
Tern, least	Sterna antillarum	Vesper sparrow	Pooecetes gramineus NB
Tern, roseate	Sterna dougallii**	Red-headed woodpecker	Melanerpes erythrocephalus
Wren, sedge	Cistothorus platensis	_	

Reptiles			
Endangered		Threatened	
Rattlesnake, timber	Crotalus h. horridus	Snake, northern pine	Pituophis m. melanoleucus
Snake, corn	Elaphe g. guttata	Turtle, Atlantic green	Chelonia mydas**
Snake, queen	Regina septemvittata	Turtle, wood	Clemmys insculpta
Turtle, bog	Clemmys muhlengergii**		
Atlantic hawksbill	Eretmochelys imbricata**		
Atlantic leatherback	Dermochelys coriacea**		
Atlantic loggerhead	Caretta caretta**		
Atlantic Ridley	Lepidochelys kempi**		

Amphibians			
Endangered	Threatened		
Salamander, blue-spotted <i>Ambystoma laterale</i>	Salamander, eastern mud	Pseudotriton montanus	
Salamander, eastern tiger Ambystoma tigrinum	Salamander, long-tailed	Eurycea longicauda	
Treefrog, southern gray Hyla chrysocelis	Treefrog, pine barrens	Hyla andersonii	

New Jersey Endangered and Threatened Species

Invertebrates			
Enda	ngered	Threatened	
Beetle, American burying	Nicrophorus mericanus**	Elfin, frosted (butterfly)	Callophrys irus
Beetle, northeastern beach			
tiger	Cincindela d. dorsalis**	Floater, triangle (mussel)	Alasmidonta undulata
		Fritillary, silver-bordered	
Copper, bronze	Lycaena hyllus	(butterfly)	Bolaria selene myrina
		Lampmussel, eastern	
Floater, brook (mussel)	Alasmidonta varicosa	(mussel)	Lampsilis radiata
		Lampmussel, yellow	
Floater, green (mussel)	Lasmigona subviridis	(mussel)	Lampsilis cariosa
Satyr, Mitchell's (butterfly)	Neonympha m. mitchellii**	Mucket, tidewater (mussel)	Leptodea ochracea
		Pondmussel, eastern	
Skipper, arogos (butterfly)	Atrytone arogos arogos	(mussel)	Ligumia nasuta
Skipper, Appalachian			
grizzled (butterfly)	Pyrgus wyandot	White, checkered (butterfly)	Pontia protodice
Wedgemussel, dwarf	Alasmidonta heterodon**		

Mammals		Fish	
Endangered		Endangered	
Bat, Indiana	Myotis sodalis**	Sturgeon, shortnose	Acipenser brevirostrum**
Bobcat	Lynx rufus		
Whale, black right	Balaena glacialis**		
Whale, blue	Balaenoptera musculus**		
Whale, fin	Balaenoptera physalus**		
Whale, humpback	Megaptera novaeangliae**		
Whale, sei	Balaenoptera borealis**		
Whale, sperm	Physeter macrocephalus**		
Woodrat, Allegheny	Neotoma floridana magister		

^{**} Also on the federal Endangered and Threatened list BR – Breeding population only NB – Non-breeding population only

This page left blank intentionally.

APPENDIX I: Mannington Historical Site Inventory



1. 491 Route 45

Mannington Town Hall. Built on land originally donated for a Quaker school in 1793. Nothing is known about the early school house, except that it apparently became a public school at some point. In 1858, the original school was replaced by this brick Greek Revival building built to serve both as a school, and as the Mannington Town Hall. The second story continued to be used as a school into the 1960s. The building now serves as the municipal building for the township.



2. 555 Route 45

Waldac Farm: Fine example of Georgian architecture. South side circa 1790, north side thought to be earlier.² Owned by David Bassett in 1sthalf 19th century. Brick construction. Retains original interior including paneled walls, chair rails, and corner fireplaces with chip carved mantels



3. 350 Acton Station Road

Lawrence House: Fine example of Victorian architecture built by the Lawrence family, circa 1870. Family history indicates that a somewhat earlier house was lost in a fire, and was replaced by this structure.³



4. 579 Route 45

Top of the Hill: Built by Jediah Allen in 1805. Brick construction stuccoed over. Originally part of a small community known as Mannington Hill, which contained wheelwright, blacksmith, and shoemaker shops as well as a country store. ²




5. 622 Route 45

Hedgefield: Built by Thomas Mason in 1722, this house stands on land originally granted by John Fenwick to his son-in-law, Samuel Hedge. The house has been extensively remodeled over the years, and the original brick is now covered with stucco.



6. 635 Route 45

Mid 19th century. Brick construction. Fine example of Greek Revival architecture retaining original interior paneling. Site of Centreton Nurseries operated by Frank Pettit in 2nd half of 19th century. ⁴



7. Bassett Road and Rt. 45

William Smith House: This very important side passage Georgian house was built circa 1760 by William Smith, a Quaker descended from the emigrant John Smith who purchased ½ of the 2000 acre Hedgefield tract. Very original early 18th century interior. Original wood exterior surfaces preserved under later siding. Condition: extremely fragile, partially vandalized, and very threatened. Picture obscured by uncontrolled plant undergrowth. Listed on the National Register of Historic Places



8 741 Route 45

Handsome mid 19th century frame Greek Revival house. Located within 1 mile of the Centreton Nurseries House, and similar in design to that brick structure house except for materials of construction. Aluminum siding added. Front porch not original.



9. 768 Rte 45

Important brick colonial built by William Hall, Jr in 1724. 1,2&5 The smaller section was added to the north end around 1790. The original front façade shown in picture, which faces Cullier's Run rather than the modern road, is currently used as the rear of the house. It features Flemish bond with fired headers and a belt course. The pent eave is missing. The south gable end has fired headers outlining the roofline, similar to the William Nicholson House.



10.900 Rte 45, Bldg 1

Salem County Alms House: Built in 1845 after original 1807 Alms House burned. According to Thomas H. Bowen⁶, the Alms House was constructed by Richard C. Ballinger (mason), Levi Dubree and Charles Sharp (carpenters), and Joseph Inskip and Joseph Moore (plasterers). The smaller section on right side was added in 1870 to house inmates deemed to be "insane." Current condition of building: threatened. It is in need of stabilization and restoration.



11. 139 Compromise Road

Brick mansion house built by Samuel Smith, son of John Smith of Smithfield, about 1718 according to Shourds.⁷ Front façade: Flemish bond with belt course four bricks wide. This historic photo ⁸ taken by Thomas Yorke in 1887 shows original front door position. Modifications include addition of a porch and a change in the location of the front door.



12. 110 Compromise Road

Very important 18th century hall-parlor plan brick house built by Richard Brick. The front façade on the larger right hand section features Flemish bond with fired headers, a belt course and pent eave, and a projecting water table. Sickler⁹ dates the house to about 1750. The smaller kitchen wing on the left side appears to have been added slightly later.⁵ It also has Flemish bond with fired headers. The Richard Brick House is listed on the National Register of Historic Places.



13. 86 Compromise Road

Compromise School: This brick schoolhouse was built in 1885, one of nine one-room schools formerly used in the township.¹ It has been converted to a residence.



14. 2 Swedes Bridge Road

Mannington Grange. This frame structure was built in 1906.¹ Aluminum siding and modern porch have been added. Its purpose was to house Grange functions. It is currently used by Mannington Ruritan Club for meetings and special events.



15. 52 Swedes Bridge Road

William Nicholson House: built about 1730.⁶ This 1887 historic photograph ⁸ shows front façade Flemish bond with fired headers, and a gable end with fired headers outlining the roofline. Also note the intact original put-log holes. William and his brother Samuel Nicholson were sons of Abel Nicholson, builder of a well known 1722 patterned end house in Elsinboro. The building currently has stucco covering original brickwork.



16. 19 Compromise Road

Late 18th or early 19th century brick structure. Date of construction may be indicated by 1804 carved on a block of wood under an eave.² Retains original kitchen fireplace and several corner fireplaces.



17. 90 Bassett Road

William Wilkinson House: The first deed for the land this house stands on is dated August 11, 1686, from the executors of John Fenwick's estate to William Wilkinson. A log cabin was built first, and the brick section was added in the late 18th century. The log cabin was torn down in 1912, and replaced with the frame section.² Many original interior details remain.



19. 140 Warner Road

Kiger House. Early brick structure built by Richard Robinson around 1720. Initials RR and 1725 are scratched above the doorway. Outstanding use of Flemish bond with fired headers on west wall. Exterior and interior very well preserved. Named for two early owners, German glassblowers named Kiger. Also called the Jesuit Mission House because of masses routinely celebrated there secretly by Jesuit priests, contrary to the laws of the time ⁹.



18. 71 Bassett Road

Fine brick structure. The right side was built in the early 18th century. Architectural details include Flemish bond, a belt course with alternating fired headers for decoration, indications of a pent eave (currently missing), a projecting water table, and arched cellar windows. The left side is a fine federal addition with an extremely fine doorway of the period. The Victorian porch was added later.



20. 655 Kings Highway

Poplar Tree Farm. In 1823 the Sherron family added the large left-hand section to the existing 18th century structure (center). The lean-to on the right side has evidence of a large cooking fireplace and was either part of the 18th century structure² or was added soon after the original construction.



21. 738 Kings Highway Mid 19th century Georgian frame house. Aluminum siding added.



22. 550 Kings HighwayHugh Middleton House. 18th century house said to have been built by Hugh Middleton in 1735.²
A large house for the period: the interior has 4 ground floor rooms with an enclosed staircase located toward the rear of the house. Hugh Middleton was a member of the provincial legislature and a judge. This historic picture taken by Thomas Yorke ⁸ in 1887 shows the front of the house with a Victorian porch, which was later removed.



23. 55 Nimrod Road

Very fine brick Georgian structure built in 1813 by Jacob Fox. Original exterior including classical front doorway and shutters. Interior retains original chip carved mantels ². Modern additions include kitchen to left side, and large room for entertaining to the rear.



24. 31 Halltown Road

Benjamin Bassett House: Benjamin and Mary (Acton) Bassett were married in 1828 and built this house later, probably around 1840. Their initials (BMB) are set in an inset marble block.² Brick construction with center hall. Flat roof. Retains original marble mantels downstairs, plainer wooden mantels upstairs. Still has large cooking fireplace and oven which may have been part of a summer kitchen no longer standing. Architecture very similar to Tidemill.



25. 61 Halltown Road

Rachel Bassett Allen House. Frame House built around 1855 or 60. Now covered with aluminum siding. Built by Benjamin Bassett for his daughter, Rachel, who married Collins Allen.²



26. 132 Halltown Road

Benjamin Wright House. About 1770 Benjamin and Ruth Wright came from Chesterfield in Burlington County to build this exceptionally fine Georgian frame house. Most of its interior architectural details including corner fireplaces with chip-carved mantels, chair rails, and original stairways have been preserved. ² Exterior now covered with aluminum siding.



27. Biddle Road

Late 18th or early 19th century frame house, now covered with aluminum siding. History not known at this time.



28. 84 Nimrod Road

Sarah Bassett Griscom House. Frame Greek Revival house built by Benjamin Bassett for his daughter Sarah and her husband Barclay Griscom about 1854. The original house did not have fireplaces because it was designed to be heated with Franklin stoves.² Exterior now covered with aluminum siding.



29. 177 Pointers-Auburn Road

Joseph Bassett, Jr House. The brick side dates from the early 19th century. It features a very fine classical doorway and a granite foundation (unusual because granite is not found locally). The frame side appears to be a 19th century addition, but the basement contains evidence that it replaced a much earlier structure. Much of the original woodwork in the brick side is preserved.



31. 31 Sunset Drive

Magotha: Fine brick house probably dating to 1830 was added to an earlier house dated 1789.² Front and side porches appear original to the 1830 structure. One outstanding feature is the "curly" maple stair rail in the center hall. Architecture is similar to Hollyholme.



30. 233 Pointers-Auburn Road

Lydia Zerns House: Greek Revival frame house built in 1859 by Joseph Bassett, Jr for his daughter Lydia and husband William Zerns.² Important details include the original front porch and unusual fretwork grilles on 3rd floor windows. The side porch appears to be original, but has some Victorian details added. Original siding covered with aluminum siding.



32. 29 Sunset Drive

Joseph Bassett, Sr. House: In 1777 Elisha Bassett III willed "half of my land when he is 21" to his 12 year old son Joseph. At some time after receiving his inheritance, Joseph married Mary Allen and built this house. The frame section, which contains a large cooking fireplace, is earlier than the brick side, and may have replaced an even earlier structure. The brick portion has the date 1828 stamped into several bricks. The house contains a "curly" maple stair rail like Magotha and Hollyholme. Picture by Roger Nathan 10.



33. 84 Pointers-Auburn Road

Hollyholme: In 1825, John Wistar (grandson of Wistarburg Glass founder Caspar Wistar) built this house for his son Caspar. There is some evidence that the right side might be slightly earlier. The porch was added around 1850. This house retains most of its original interior, including the "curly" maple stair rail, King-of-Prussia marble mantles, yellow pine floors, interior pine doors painted to simulate mahogany, and original hardware. Shown on 1830 survey map in possession of owners. Continuously owned by Hancock family for over one hundred and fifteen years.



35. 130 Harris Road

Meadowview: Main section of house likely built by Andrew Thompson after he purchased the farm in 1837. Rear portion could be earlier. Greek Revival and Italianate influences can be seen in architecture. Original wood siding appears to be intact under asbestos siding.



34. 120 Harris Road

Bartholomew Wyatt House: This house has evolved into its present form. The left side has the date 1788 inscribed in the basement ceiling plaster. On the right side, toward the rear of the house, is a room with a large cooking fireplace which may have been the original structure. A "dogtrot," constructed at a later date, connected these two sections. Finally, a larger structure was added to incorporate all of the parts, and create a traditional center hall in the Georgian style. Much of the early interior is intact. The original house was probably built around 1730 by Bartholomew Wyatt, son of Bartholomew Wyatt, the immigrant who purchased 1200 acres from Fenwick's heirs. Richard Wistar, son of Caspar, the founder of Wistarburg Glass Works, was a prominent owner



36. 155 Harris Road

19th century frame House. Appears on 1861 map ¹² at the Salem County Historical Society, but not on an 1848 map ¹³, so probably built between those dates. Builder: Andrew Thompson, or his son, Clarkson Thompson. Picture by Roger Nathan ¹⁰.



37. 367 Kings Highway

Hiresdale: Very fine Italianate brick house. Dated 1865. Named for the Hires family who ran a very successful dairy from this farm.



38. 279 Rte 45

Fine federal home which appears to date from the 1st quarter of the 19th century. Owned by Andrew Thompson in mid 19th century. ^{12 & 13} Porch added, in late 19th century. Aluminum sided.



39. 227 Old Kings Highway

Frame house probably dating to 1830-1840. Located facing the original route of Old Kings Highway. Now aluminum sided.



40. 203 Old Kings Highway

James Barrett House: Very fine, early brick Georgian House built by James Barrett on land purchased from Hypolyte LeFevre. Probably the "plantation house" mentioned in Barrett's 1717 will. ¹⁴ Appears on 1764 survey map. ¹⁶ The wooden keystones are a wonderful detail only seen on one other Salem County home, the 1737 Mecum House in Lower Penns Neck. The dental molding on the eave box is also exceptional. The Greek Revival porch is a later addition. The interior contains much original woodwork, including a very fine paneled room end.



41. 128 Old Kings Highway

Georgian frame house with classic doorway built by John Denn in 1809. John Denn was a hatter. ¹⁵ The 1809 structure was added to an existing 18th century dwelling. The earlier section (partially visible on the left side) retains large cooking fireplace. The original clap board siding has been covered with vinyl siding.



43. 50 Tidemill Road

Tidemill: Imposing Greek revival house built by George Abbott around 1845. Flat roof. Front porch appears original. House sits next to the Mannington Meadow, which is tidal. The Tidemill name derives from a mill constructed near the house that used tidal flow to grind grains. This farm is where the well known Abbott Dairy was founded. Beginning in 1876, milk was shipped from here to Philadelphia and Cape May by train. The milk was cooled by ice cut from the Mannington creek in winter and preserved in an ice house on the farm.² Photo by Roger Nathan¹⁰.



42. 98 Old Kings Highway

Very interesting brick house, probably dating to early 18th century, c 1725 or 30. James Whitton was an early owner, and perhaps the builder. Owned by the Cripps family in the mid 18th century. Appears on 1764 survey map. Brick now covered with stucco. Said to retain much original interior.



44. Mannington Mills Road

The Pledger House; Very important brick mansion built by John Pledger, Jr in 1727. A large 2 ½ story hip roof structure, it features Flemish bond with fired headers on the front, back, and both ends. The interior has been altered, but retains some original woodwork. The historic photo by Thomas Yorke shows the front of the Pledger house in 1887. Pledger's father, along with Hypolyte LeFevre, had purchased 6000 acres from Fenwick. During the Revolutionary War, the house was occupied by British troops. The family, including 7 year old future historian Robert Gibbon Johnson, were imprisoned in the cellar but escaped.



45. 663 Quaker Neck Road

Brick section may have been built in the last quarter of the 18th century. The porch is a later addition. The frame section is dated 1811. The frame section was re-sided in the 1990's. The interior of both sides has been altered.



House appears to have been built in early 19th century. The house has been covered with vinyl siding, and the porch has been added.



47. 510 Quaker Neck Road

Unrestored brick house circa 1775. Brick exterior has been stuccoed. Late porch added. Most of original interior is gone, except for several very nice 18th century doors on the second floor.



48. 466 Quaker Neck Road

Hypolyte LeFevre House. This important brick house was built by Hypolyte LeFevre, Jr in the very early 18th century. A brick with the date 1707 was found, which may indicate the year of construction.² The historic photo by Thomas Yorke⁸ shows how the house looked in 1887. The left side appears to have been built after the right, but still sometime in the early 18th century. The house has survived a disastrous fire and is quite altered today. Hypolyte LeFevre Sr., a French Huguenot escaping religious persecution in France, migrated to Fenwick's colony and purchased 6000 acres along with John Pledger. He died in 1698, and his son subsequently built this house on his inherited 3000 acre plantation.²



49. 570 Quaker Neck Road

The left side of this frame house appears to have been built in the early 19th century. The right side seems much later. The siding is now covered with aluminum siding.



50. 88 Sandy Ridge Road

Battleground Farm. This pleasant brick house appears to have been built around 1810 - 1820. The pent eave is thought to be unoriginal, and not appropriate for a house of this period. Fine interior woodwork was removed from this house and installed in the Rumsey Parlor of the Salem County Historical Society where it can be seen today. The house gets its name from its proximity to the site of the Battle of Quinton Bridge during the Revolutionary War.



51. 465 Kings Highway

The Boxwoods. Very important historic house, garden and grounds. The original brick section on the left was built by James Sherron in the very early 18th century. The circa 1790 frame section on the south side retains magnificent raised panel wainscot and raised panel arched doorways with fluted pilaster trim. The center hall features a rare free-standing circular staircase. Early outbuildings include an original privy, smokehouse, workshop, wagon shed, and later barn. The gardens date from the 19th century. The Boxwoods has been the home of the Carpenter family since 1760.



52. 421 Route 45

Fairview Farm: Frame farmhouse that appears to date to the early 19th century. Porch added later. Original wood siding now covered with aluminum siding.



53. 455 Route 45

Original brick structure on left hand side believed to have been built by the Miller family around 1800. The frame section on the right hand side appears to be mid 19th century. The siding is now covered with aluminum siding. Modern colonial style dormers and doorway have been added.



55. 324 Welchville Road

Forkland: An original one room log cabin is preserved under the clapboard in the section on the right. Construction date of the cabin is not known but is likely very early 18th century. It retains its large cooking fireplace with pentagonal niche. The brick section, added around 1800, retains original corner fireplaces and original interior woodwork. The land, which was originally part of John Pledger Sr's 3000 acre tract, descended to his son, John Pledger Jr., and daughter-in-law, Elizabeth.



54. 465 Route 45

Miller Farm. Wyatt Miller and his family lived here in the mid 19th century. The original brick section on the right dates to the late 18th century. The frame section on the right appears to have been added in the early 19th century. Some original interior woodwork has been preserved. A dairy barn stands adjacent to the house on the property.



56. 119 Hackett Road

Hackett Farm: Very large Greek Revival farmhouse with 3 full stories. Owned d by J.R. Hackett in the late 19th century. It was on this farm that the skeleton of a mastodon was found in a marl pit.¹⁸ It is on display at Rutgers University in New Brunswick, NJ.

Footnotes:

Footnotes:

- 1. Ruth Ann Wright, *Mannington Township History* (in the Salem County Historical Society Newsletter, 1992)
- 2. Souvenir Map of Historic Sites in Mannington Township (written and compiled by R. L. Culver for the Mannington Bicentennial Commission, 1976)
- 3. Communication from Marian Lawrence Cadwallader, granddaughter of the builder.
- 4. Combination Atlas Map of Salem & Gloucester Counties, (Compiled, Drawn and Published from Personal Examinations and Surveys by Everts and Stewart, Philadelphia, 1876, and reprinted by the Gloucester County Historical Society, 1970)
- 5. Gabrielle M. Lanier, *The Delaware Valley in the Early Republic: Architecture, Landscape, and Regional Identity*, (The Johns Hopkins University Press, Baltimore and London, 2005)
- 6. Thomas H. Bowen, *Lakeview buildings date from 1945 fire*, in Today's Sunbeam, Salem, NJ, May 5, 1967
- 7. Thomas Shourds, *History and Genealogy of Fenwick's Colony* (originally published Bridgeton, New Jersey, George F. Nixon, Publisher, 1876, and republished by Genealogical Publishing Co, Inc, Baltimore, 1976)
- 8. Historic photo by Thomas Yorke from the collection of the Salem County Historical Society. Reproduced with the permission of the Society.
- 9. Joseph S. Sickler, *The Old Houses of Salem County* 2nd ed. (Sunbeam Publishing Company, Salem New Jersey) 1949
- 10. Contemporary photo by Roger Nathan from the collection of the Salem County Historical Society. Reproduced with the permission of the Society.
- 11. Communication from William C. Hancock III based on research done by George Maharay and Mr. Hancock.
- 12. *Map of the Vicinity of Philadelphia Camden from Actual Surveys* by D. J. Lake and S. N Beers, (C. K. Stone, A Pomeroy Publishers, Philadelphia, 1861)
- 13. A map of the Counties of Salem and Gloucester NJ from original surveys by Alex C. Stansbie, James Keily, and Samuel M Rea Surveyors, 1848
- 14. Communication from William Saunderlin, a former resident of the Barrett House who has done extensive research on the Barrett House and other neighboring historic structures.
- 15. Communication from John Skwirut, current owner of the Denn House.
- 16. Survey map in collection of Salem County Historical Society
- 17. James Sherron House also known as "Boxwoods" (by Joseph Ross, David Doerr, and Ruth Ann Wright, Salem County Historical Society): in Salem County Architecture: An Overview (published by Delaware Division of Historical and Cultural Affairs, Dover, Delaware, Stephen G. Del Sordo, editor, for The Vernacular Architecture Forum, 1984)
- 18. Fenwick's Colony. (published by the Salem County Tercentenary Committee, 1964)

Additional Old Houses in Mannington Township

Several old Mannington houses were not included in the Historical House Inventory. While these houses, or parts of them, appear to date to the 19th century or before, there was insufficient time to research and document them for the inventory. But they are a part of Mannington's history, and they contribute to the township's historic viewscapes. The decision was made to list them in this appendix for reference, with the hope that they can be researched and documented in the future.

The additional old houses, identified by address, are listed below. The order is not significant.

- 1. 97 Compromise Road
- 2. 82 Dolbow Road
- 3. 124 Swedes Bridge Road
- 4. 60 Oeschle Road
- 5. 41 Hackett Road
- 6. 362 Welchville Roaqd
- 7. 440 Welchville Road
- 8. 525 Welchville Road
- 9. 566 Route 45
- 10. 378 Acton Station Road
- 11. 315 Acton Station Road
- 12. 243 Acton Station Road
- 13. 240 Acton Station Road
- 14. 477 Quaker Neck Road
- 15. 73 Sandy Ridge Road
- 16. 116 Clancy Road
- 17. 45 Old Kings Hwy
- 18. 790 Kings Hwy
- 19. 429 Pointers-Auburn Road
- 20. 21 Marshalltown Road
- 21. 30 Sunset Drive
- 22. 136 Black Road
- 23. 153 Black Road
- 24. 16 Warner Road
- 25. 92 Warner Road
- 26. 81 DuBois Road
- 27. 48 DuBois Road
- 28. 576 Haines Neck Road
- 29. 22 Compromise Road

APPENDIX J: Known Contaminated Sites

Table: Known Contaminated Sites in Mannington

Site ID	Name	Address	Status	Lead Agency	Remedial Level
G000040531	Fenwick Creek M M 2*	Rte 45 Section 2d	Active	BSCM	C2
008336	Mannington Mills Inc	Mannington Mills Rd & Rte 45	Active	BCM	D
006115	Salem Cnty Lakeview	Lakeview Office Complex	Active	BSCM	C2

(Source: NJ DEP, Site Remediation and Waste Management, Salem County: Mannington Twp, Sites with On-Site Sources of Contamination, from Known Contaminated Sites in New Jersey Report, 7th edition, Spring 2006, http://www.nj.gov/dep/srp/kcs-nj/salem/kcs1705.htm#G000040531)

Lead Agencies and Contact Information

Acr	onyms	Bureau	Telephone No.	Acronym	Bureau	Telephone No.
F	всм	Case Management	(609) 633-1455	BSCM	Southern Case Management (formerly BUST - Bureau of Underground Storage Tanks)	(609) 292-8761

See Sources of Information, page 100, for a table of all Lead Agencies and their contact information.

Explanation of Remedial Levels

Remedial Level	Explanation of Site Complexity			
В	A single-phase remedial action in emergency response; simple removal activities of contaminants; usually no impact to soil or groundwater.			
C1	A remedial action with simple sites; one or two contaminants localized to soil and the immediate spill or discharge area.			
C2	A remedial action with more complicated contaminant discharges; multiple site spills and discharges; more than one contaminant, with both soil and groundwater impacted or threatened.			
С3	A multiphase remedial action with high complexity and threatening sites. Multiple contaminants some at high concentrations with unknown sources continuing to impact soils, groundwater, and possibly surface waters and potable water resources. Dangerous for direct contact with contaminated soils.			
D	Same conditions as C3 except that D levels are also usually, but not always, designated as federal "Superfund Sites."			
NA	Not assessed			

^{*} UST [Underground Storage Tank] Active Remediation

This page left blank intentionally.

DELAWARE VALLEY REGIONAL PLANNING COMMISSION

Publication Abstract

Title: Environmental Resource Inventory for Mannington Township,
Salem County, New Jersey

Date Published: 2007 Publication No. 07011

Geographic Area Covered: Mannington Township, Salem County, New Jersey

Key Words: Conservation, conservation planning, endangered species, environment, environmental resource inventory, environmental commission, history, historic houses, Important Bird Area, Mannington Marsh, Mannington Meadows, Mannington Township, master planning, natural resources, New Jersey, Salem County, threatened species, wildlife.

ABSTRACT

This publication documents the natural and community resources of Mannington Township, Salem County, New Jersey. The natural resource information includes descriptions, tables and maps of land use; soils; steep slopes; drinking water aquifers and wells; surface waters including watersheds, streams, wetlands, vernal pools, and floodplains; impacts on water resources; aquifers and groundwater; vegetation including forests and grasslands and a lengthy plant list; animal communities including information on the Mannington Meadows Important Bird Area; threatened and endangered species; NJ Landscape Project, Heritage Priority Sites; and known contaminated sites. Community resources that are briefly described include population, transportation, township utilities and services, and protected open space. A short history of the community is also included, along with a substantial inventory of historic houses in Mannington.

For More Information Contact:

Delaware Valley Regional Planning Commission 190 North Independence West Philadelphia, PA 19106-1572

Phone: 215-592-1800
Fax: 215-592-9125
Internet: www.dvrpc.org

Staff Contacts:	<u>Direct Phone</u> :	<u>Email</u>
Suzanne McCarthy, Project Planner	215-238-2934	smccarthy@dvrpc.org
Kenneth Thompson, GIS Analyst	215-238-2943	kthompson@dvrpc.org





Delaware Valley Regional Planning Commission 190 N. Independence Mall West 8th Floor Philadelphia, PA 19106-1520 215.592.1800 www.dvrpc.org