THEMBALETHU UPGRADED INFORMAL SETTLEMENT PROJECT (UISP): BULK SERVICES TERRESTRIAL FAUNA & FLORA SPECIALIST STUDY FOR BASIC ASSESSMENT DEA&DP Ref No: 16/3/1/1/D2/50/0060/12



PRODUCED FOR CAPE EAPRAC

ON BEHALF OF GEORGE MUNICIPALITY

BY



Simon.Todd@3foxes.co.za

September 2013

CONTENTS

			n of Consultants' Independence	
_	Exe		Summary	
1			luction	
	1.1		pe of Study	
	1.2		essment Approach & Philosophy	
_	1.3		evant Aspects of the Development	
2			odology	
	2.1		a Sourcing and Review	
	2.2		· Visit	
	2.3		sitivity Mapping & Assessment	
	2.4		npling Limitations and Assumptions	
3			ption of the Affected Environment	
	3.1	Bro	ad-Scale Vegetation Patterns	17
	3.2	Exa	mples of major habitats at Thembalethu	20
	3	.2.1	Indigenous Forest	21
	3.2.2		Schaapkop River	22
	3.2.3		Transformed Areas	22
	3	.2.4	Intact Fynbos	2 3
	3	.2.5	Area 8 A & B	24
	3.3	List	ed Plant Species	24
	3.4	Alie	n Plant Species Abundance	25
	3.5	Crit	ical Biodiversity Areas & Broad-Scale Processes	25
	3.6	Fau	nal Communities	27
4		Site Se	ensitivity Assessment	29
5		Impac	t Assessment	31
	5.1	Ass	essment & Significance Criteria	31
6		Identi	fication & Nature of Potential Impacts	32
	6.1	Cor	nstruction Phase	32
	6.2	Оре	erational Phase	35
	6.3	Cun	nulative impacts	35
7		Assess	sment of Impacts	37
	7.1	Cor	nstruction	37
	7.2	Оре	eration	39
	7.3	Cun	nulative Impacts	40

THEMBALETHU UISP - Bulk Services & Area 8A/B

7.4	No-Go Alternative	41
7.5	Summary Assesment	41
8	Conclusion & Recommendations	42
9	References	44
10	Annex 1. List of Mammals	45
11	Annex 2. List of Reptiles	48
12	Annex 3. List of Amphibians	51
13	Annex 4. List of Plants	52

DECLARATION OF CONSULTANTS' INDEPENDENCE

I Simon Todd, as the appointed independent specialist hereby declare that I:

- act/ed as the independent specialist in this application;
- regard the information contained in this report as it relates to my specialist input/study to be true and correct, and
- do not have and will not have any financial interest in the undertaking of the activity, other than remuneration for work performed in terms of the NEMA, the Environmental Impact Assessment Regulations, 2010 and any specific environmental management Act;
- have and will not have no vested interest in the proposed activity proceeding;
- have disclosed, to the applicant, EAP and competent authority, any material information that
 have or may have the potential to influence the decision of the competent authority or the
 objectivity of any report, plan or document required in terms of the NEMA, the Environmental
 Impact Assessment Regulations, 2010 and any specific environmental management Act;
- am fully aware of and meet the responsibilities in terms of NEMA, the Environmental Impact Assessment Regulations, 2010 (specifically in terms of regulation 17 of GN No. R. 543) and any specific environmental management Act, and that failure to comply with these requirements may constitute and result in disqualification;
- have provided the competent authority with access to all information at my disposal regarding the application, whether such information is favourable to the applicant or not; and
- am aware that a false declaration is an offence in terms of regulation 71 of GN No. R. 543.

Note: The terms of reference must be attached.

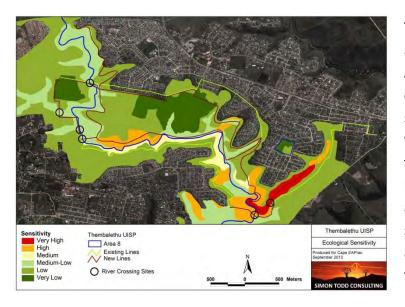
Simon Todd Pr.Sci.Nat 400425/11.

EXECUTIVE SUMMARY

This report details the impacts of the development of bulk sewer infrastructure, as well as the housing on Area 8a&b, at Thembalethu near George in the Western Cape on the fauna and flora of the area as part of the Basic Assessment process required for the development.

A three-day site visit and associated desktop review of the available ecological information was conducted to assess the presence and distribution of ecologically sensitive, species and habitats at the site. An ecological sensitivity map for the site was generated which is depicted below. The field assessment reveals that the site is largely highly degraded as a result of alien plant invasion, previous transformation and high levels of anthropogenic impact. Areas where the vegetation can be considered to be in a natural to near-natural condition are limited in extent.

Ecological Sensitivity Map:



The intact areas include fynbos and Afrotemperate Forest patches. Although these areas are considered sensitive and retain significant biodiversity, the long-term viability and persistence of these areas is uncertain due to the high alien plant invasion pressure as well as anthropogenic impacts such as hunting, livestock grazing and collection of plants for traditional medicine.

The most sensitive area identified during the site visit was a forest patch near to the Thembalethu No.6 Pump Station. The construction of the sewer access track will facilitate access to this area which currently represents a relatively safe refuges for fauna and flora. Options which can avoid impact this sensitive area should be investigated if possible. This might include investigating an alternative alignment of the sewer line onto the other side of the tributory which would avoid a greater portion of the forest, or if this is not feasible, building this section of line without the access track.

Mitigation at the site should focus on avoidance of sensitive areas where possible and reducing the development footprint as far as possible, as well as ensuring that the construction approach results in a robust end result which resists impacts such as erosion as the long-term maintenance of the access of the track by the municipality is unlikely.

Overall, the impacts of the development of the bulk sewer infrastructure at Thembalethu are likely to be of local extent, moderate to low intensity and of overall low significance. A summary of the impacts associated with the development is provided below.

Summary assessment of the pre- and post-mitigation impacts associated with the development of the bulk services infrastructure at Thembalethu.

Phase	Pre Mitigation	Post Mitigation			
Construction					
Loss of Vegetation and Listed Species	Medium	Medium-Low			
Faunal Impacts	Medium	Medium-Low			
Operation					
Alien Plant Invasion Risk	Medium	Low			
Increased Erosion Risk	Medium	Low			
Cumulative Impact					
Reduced ability to meet conservation	Low	Very Low			
obligations & targets Impact on Critical Biodiversity Areas and	Low				
disruption of broad-scale ecological		Low			
processes					

1 INTRODUCTION

Cape Environmental Assessment Practitioners (Cape EAPrac) has been appointed by the Applicant, George Local Municipality to facilitate the legally required Basic Assessment process in terms of the National Environmental Management Act (NEMA, Act 107 of 1998, as amended) for the proposed Thembalethu Upgraded Informal Settlement Project — Area 8 A&B & Thembalethu Bulk Services. The components covered under the basic assessment include a new and upgraded sewerage reticulation system, as well as formalizing the housing and services within Area 8A and Area 8B (Erf 4056 & Erf 4055), within Thembalethu. As part of the BA process, a specialist ecological assessment is required and to these ends Cape EAPrac has appointed Simon Todd Consulting to provide an assessment of the likely impact of the development on the fauna and flora of the site. The full details of the development, as well as the scope of the current study are detailed below.

1.1 SCOPE OF STUDY

The scope of the study includes the following activities

- a description of the environment that may be affected by the activity and the manner in which the environ mint may be affected by the proposed project
- a description and evaluation of environmental issues and potential impacts (incl. using direct, indirect and cumulative impacts) that have been identified
- a statement regarding the potential significance of the identified issues based on the evaluation of the issues/impacts
- an indication of the methodology used in determining the significance of potential environmental impacts
- an assessment of the significance of direct indirect and cumulative impacts in terms of the following criteria:
 - the nature of the impact, which shall include a description of what causes the effect, what will be affected and how it will be affected
 - the extent of the impact, indicating whether the impact will be local (limited to the immediate area or site of development), regional, national or international
 - the duration of the impact, indicating whether the lifetime of the impact will be
 of a short-term duration (0-5 years), medium-term (5- 15 years), long-term (> 15
 years, where the impact will cease after the operational life of the activity) or
 permanent
 - the probability of the impact, describing the likelihood of the impact actually occurring, indicated as improbable (low likelihood) probable (distinct possibility),

- highly probable (most likely), or definite (Impact will occur regardless of any preventable measures)
- o the severity/beneficial scale indicating whether the impact will be very severe/beneficial (a permanent change which cannot be mitigated/permanent and significant benefit with no real alternative to achieving this benefit) severe/beneficial (long-term impact that could be mitigated/long-term benefit) moderately severe/beneficial (medium- to long-term impact that could be mitigated/ medium- to long-term benefit), slight or have no effect
- the significance which shall be determined through a synthesis of the characteristics described above and can be assessed as low medium or high
- o the status which will be described as either positive, negative or neutral
- o the degree to which the impact can be reversed
- o the degree to which the impact may cause irreplaceable loss of resources
- o the degree to which the impact can be mitigated
- a description and comparative assessment of all alternatives
- recommendations regarding practical mitigation measures for potentially significant impacts, for inclusion in the Environmental Management Programme (EMPr)
- an indication of the extent to which the issue could be addressed by the adoption of mitigation measures
- a description of any assumptions uncertainties and gaps in knowledge
- an environmental impact statement which contains :
 - o a summary of the key findings of the environmental impact assessment;
 - an assessment of the positive and negative implications of the proposed activity;
 - a comparative assessment of the positive and negative implications of identified alternatives

General Considerations:

- Disclose any gaps in information or assumptions made.
- Recommendations for mitigatory measures to minimise impacts identified.
- An outline of additional management guidelines.
- Provide monitoring requirements, mitigation measures and recommendations in a table format as input into the Environmental Management Plan (EMP) for flora & faunal related issues.

A description of the potential impacts of the development and recommended mitigation measures are to be provided which will be separated into the following project phases:

- Construction
- Operational phase

1.2 ASSESSMENT APPROACH & PHILOSOPHY

The assessment will be conducted according to the EIA Regulations, published by the Department of Environmental Affairs and Tourism (April 1998) in terms of the Environmental Conservation Act No. 73 of 1989 as well as within the best-practice guidelines and principles for biodiversity assessment as outlined by Brownlie (2005) and De Villiers et al. (2005).

This includes adherence to the following broad principles:

- That a precautionary and risk-averse approach be adopted towards projects which may result in substantial detrimental impacts on biodiversity and ecosystems, especially the irreversible loss of habitat and ecological functioning in threatened ecosystems or designated sensitive areas: i.e. Critical Biodiversity Areas (as identified by systematic conservation plans, Biodiversity Sector Plans or Bioregional Plans) and Freshwater Ecosystem Priority Areas.
- Demonstrate how the proponent intends complying with the principles contained in section 2 of the National Environmental Management Act, 1998 (Act No. 107 of 1998), as amended (NEMA), which, amongst other things, indicates that environmental management should.
 - In order of priority aim to: avoid, minimise or remedy disturbance of ecosystems and loss of biodiversity;
 - Avoid degradation of the environment;
 - Avoid jeopardising ecosystem integrity;
 - Pursue the best practicable environmental option by means of integrated environmental management;
 - Protect the environment as the people's common heritage;
 - Control and minimise environmental damage; and
 - Pay specific attention to management and planning procedures pertaining to sensitive, vulnerable, highly dynamic or stressed ecosystems.

These principles serve as guidelines for all decision-making concerning matters that may affect the environment. As such, it is incumbent upon the proponent to show how proposed activities would comply with these principles and thereby contribute towards the achievement of sustainable development as defined by the NEMA.

In order to adhere to the above principles and best-practice guidelines, the following approach forms the basis for the study approach and assessment philosophy:

The study will include data searches, desktop studies, site walkovers / field survey of the property and baseline data collection, describing:

 A description of the broad ecological characteristics of the site and its surrounds in terms of any mapped spatial components of ecological processes and/or patchiness, patch size, relative isolation of patches, connectivity, corridors, disturbance regimes, ecotones, buffering, viability, etc.

In terms of **pattern**, the following will be identified or described:

Community and ecosystem level

- The main vegetation type, its aerial extent and interaction with neighbouring types, soils or topography;
- Threatened or vulnerable ecosystems (cf. new SA vegetation map/National Spatial Biodiversity Assessment1, fine-scale systematic conservation plans, etc).

Species level

- Red Data Book species (giving location if possible using GPS)
- The viability of an estimated population size of the RDB species that are present (include the degree of confidence in prediction based on availability of information and specialist knowledge, i.e. High=70-100% confident, Medium 40-70% confident, low 0-40% confident)
- The likelihood of other RDB species, or species of conservation concern, occurring in the vicinity (include degree of confidence).

Fauna

- Describe and assess the terrestrial fauna present in the area that will be affected by the proposed development.
- Conduct a faunal assessment that can be integrated into the ecological study.
- Describe the existing impacts of current land use as they affect the fauna.
- Clarify species of special concern (SSC) and that are known to be:
- endemic to the region;
- that are considered to be of conservational concern;
- that are in commercial trade (CITES listed species);
- or, are of cultural significance.

• Provide monitoring requirements as input into the Environmental Management Plan (EMP) for faunal related issues.

Other pattern issues

- Any significant landscape features or rare or important vegetation associations such as seasonal wetlands, alluvium, seeps, quartz patches or salt marshes in the vicinity.
- The extent of alien plant cover of the site, and whether the infestation is the result of prior soil disturbance such as ploughing or quarrying (alien cover resulting from disturbance is generally more difficult to restore than infestation of undisturbed sites).
- The condition of the site in terms of current or previous land uses.

In terms of **process**, the following will be identified or described:

- The key ecological "drivers" of ecosystems on the site and in the vicinity, such as fire.
- Any mapped spatial component of an ecological process that may occur at the site or in its vicinity (i.e. *corridors* such as watercourses, upland-lowland gradients, migration routes, coastal linkages or inland-trending dunes, and *vegetation boundaries* such as edaphic interfaces, upland-lowland interfaces or biome boundaries)
- Any possible changes in key processes e.g. increased fire frequency or drainage/artificial recharge of aquatic systems.
- Furthermore, any further studies that may be required during or after the EIA process will be outlined.
- All relevant legislation, permits and standards that would apply to the development will be identified.
- The opportunities and constraints for development will be described and shown graphically on an aerial photograph, satellite image or map delineated at an appropriate level of spatial accuracy.

1.3 RELEVANT ASPECTS OF THE DEVELOPMENT

The aspects covered in this report include the new and upgraded sewerage reticulation system for Thembalethu as well as formalizing the housing within Area8A and B. The main components of the development consist of the following:

- New bulk gravity and rising mains totalling a distance of approximately 8km, mainly to provide service for UISP Areas 1, 5, 6A, 6B and 2.
- Upgrade to the Pacaltsdorp No.1 Sewer Pump Station as well as the Thembalethu No. 6 Sewer Pump Station.
- Upgrade to Pumpstations 3 and 5 and installation of associated rising main sewer lines.
- Several pipe bridges over the Schaapkop River or tributories.

A detailed description of the development is provided elsewhere and only the aspects pertinent to this study are described in detail here. Of revelance to the current study is the following:

- The bulk sewers will be installed by creating a bench along the side slope of the generally steep Schaapkop River valley. The bench provides an access track that can be used to service and maintain the sewer line which would run next to or beneath the access track with manholes at regular intervals. The cut slope will be stabilised with gabions where required. Both the track and the pipelines utilise the same tributary / stream crossings, but the access track does not traverse the main Schaapkop River.
- A number of pipe bridges are required to traverse the Schaapkop River, as well as the tributaries.
 - A 60m long concrete pipe bridge is proposed over the tributary of the Schaapkop River, near the Thembalethu No. 6 Pump Station, noted as Crossing 5 in the layout diagram below (No. 108429 GE 400 Rev.F).
 - Shorter concrete bridges are required at crossings labelled 2 and 3 below.
 - A 30m post-tensioned concrete pipe bridge, adjacent to Pacaltsdorp No.1 Pump station, noted as Crossing 6 in the layout diagram.
 - o River Crossing 1 across the existing steel-bridge structure from Pump station 6.
 - A 50m concrete pipe bridge, from Thembalethu No.5 Pump station to the WWTW, noted as Crossing 4 in the layout diagram.
 - All of the pipe bridges are above the 1:100 year floodline and would be supported by concrete piles, located outside the 1:100 year flood level and the banks around the piles would be protected by gabions where necessary.
- A number of stream crossings would also be required. The important construction and design features of these includes the following:
 - Adequately sized box culverts are placed over the stream bed. Gabion walls are then constructed over the stream along the box culverts. The space is then filled with road fill material to create an access track and the bulk sewer is laid to the correct level beneath the road between the gabion walls. This design protects the pipeline from vandalism and avoids the need for numerous access tracks down the steep slope.

- Reno-mattresses are provided ahead and below the gabion walls to prevent under-mining and erosion of the soil on either side of the structure. Gabion walls are also constructed 5 to 10m downstream of the structure in the stream bed to prevent the river cutting back to the gabion structure and undermining it in the future.
- Silt traps are used through the construction process to ensure that silt dislodged by the construction activities is captured in the silt traps and once the flow has stabilised the silt is removed and used to rehabilitate the construction area
- The design and implementation of the stream crossings were observed on the existing bulk sewer line along the southern slope of the Schaapkop River. These structures appear to be robust and ecologically acceptable.



Figure 1. Layout of the Thembalethu UISP as provided by Aurecon, the project engineers. The bulk sewers and river crossings along the Schaapkop River are illustrated. Please note that the white and yellow lines on the above diagram indicate the existing sewer lines (not part of this

assessment), while the red, orange and blue lines indicate the proposed sewer gravity lines and rising mains.

2 METHODOLOGY

2.1 DATA SOURCING AND REVIEW

Data sources from the literature consulted and used where necessary in the study includes the following:

Vegetation:

- Vegetation types and their conservation status were extracted from the South African National Vegetation Map (Mucina and Rutherford 2006) as well as the National List of Threatened Ecosystems (2011), where relevant.
- Information on plant and animal species recorded for the Quarter Degree Square (QDS)
 3422 AB was extracted from the SABIF/SIBIS database hosted by SANBI.
- The IUCN conservation status (Table 1) of the species in the list was also extracted from the database and is based on the Threatened Species Programme, Red List of South African Plants (2013).
- Freshwater and wetland information was extracted from the National Freshwater Ecosystem Priority Areas assessment, NFEPA (Nel et al. 2011).
- Important catchments and protected areas expansion areas were extracted from the National Protected Areas Expansion Strategy 2008 (NPAES).
- The Fine-Scale Conservation Plan for the Garden Route (Holness et al. 2010) was used to identify the Critical Biodiversity Areas and Ecological Support Areas within the site. The associated fine-scale vegetation map was also used to describe the vegetation units at the site in preference to the National Vegetation map with is very coarse in the study area.

Fauna

• Lists of mammals, reptiles and amphibians which are likely to occur at the site were derived based on distribution records from the literature and various spatial databases (SANBI's SIBIS and BGIS databases).

- Literature consulted includes Branch (1988) and Alexander and Marais (2007) for reptiles, Du Preez and Carruthers (2009) for amphibians, Friedmann and Daly (2004) and Skinner and Chimimba (2005) for mammals.
- Apart from the literature sources, additional information on reptiles were extracted from the SARCA web portal, hosted by the ADU, http://vmus.adu.org.za
- The faunal species lists provided are based on species which are known to occur in the broad geographical area, as well as a preliminary assessment of the availability and quality of suitable habitat at the site.
- The conservation status of each species is also listed, based on the IUCN Red List Categories and Criteria version 2013.1 (See Table 1) and where species have not been assessed under these criteria, the CITES status is reported where possible. These lists are adequate for mammals and amphibians, the majority of which have been assessed, however the majority of reptiles have not been assessed and therefore, it is not adequate to assess the potential impact of the development on reptiles, based on those with a listed conservation status alone. In order to address this shortcoming, the distribution of reptiles was also taken into account such that any narrow endemics or species with highly specialized habitat requirements occurring at the site were noted.

Table 1. The IUCN Red List Categories for fauna and flora. Species which fall within the categories in red and orange below, are of conservation concern.

IUCN Red List Category Critically Endangered (CR)

Critically Elidangered (

Endangered (EN)

Vulnerable (VU)

Near Threatened (NT)

Critically Rare

Rare

Declining

Data Deficient - Insufficient Information (DDD)

Data Deficient - Taxonomically Problematic (DDT)

Least Concern

2.2 SITE VISIT

The site visit took place over three days on the 26th–28th of March 2012. During the site visit, the whole pipeline route was walked and assessed in the field for the presence of sensitive habitats and species. Species lists of fauna and flora were compiled and sensitive locations were marked and mapped where possible with GPS. Specific attention was paid to the river crossings and other potentially sensitive areas.

2.3 SENSITIVITY MAPPING & ASSESSMENT

An ecological sensitivity map of the site was produced by integrating the information collected on-site with the available ecological and biodiversity information available in the literature and various spatial databases. This includes delineating the different habitat units identified in the field and assigning sensitivity values to the units based on their ecological properties, conservation value and the potential presence of species of conservation concern. The ecological sensitivity of the different units identified in the mapping procedure was rated according to the following scale:

- Low Units with a low sensitivity where there is likely to be a negligible impact on
 ecological processes and terrestrial biodiversity. This category is reserved specifically
 for areas where the natural vegetation has already been transformed. In the current
 study mining activities are the major agent of transformation, but may also result from
 intensive agriculture. Most types of development can proceed within these areas with
 little ecological impact.
- **Medium** Areas of natural or previously transformed land where the impacts are likely to be largely local and the risk of secondary impact such as erosion low. These areas usually comprise the bulk of faunal habitats within an area. Development within these areas can proceed with relatively little ecological impact provided that appropriate mitigation measures are taken.
- High Areas of natural or transformed land where a high impact is anticipated due to
 the high biodiversity value, sensitivity or important ecological role of the area. These
 areas may contain or be important habitat for faunal species or provide important
 ecological services such as water flow regulation or forage provision. Development
 within these areas is undesirable and should only proceed with caution as it may not be
 possible to mitigate all impacts appropriately.
- Very High Critical and unique habitats that serve as habitat for rare/endangered species or perform critical ecological roles. These areas are highly sensitive and it is not

- usually possible to adequately mitigate impacts to these areas due to their high or unique biodiversity value.
- In some situations, areas were also classified between the above categories, such as Medium-High, where it was deemed that an area did not fit well into a certain category but rather fell most appropriately between two sensitivity categories.

2.4 SAMPLING LIMITATIONS AND ASSUMPTIONS

The major potential limitation associated with the sampling approach is the narrow temporal window of sampling. Ideally, a site should be visited several times during different seasons to ensure that the full complement of plant and animal species present are captured. However, this is rarely possible due to time and cost constraints and therefore, the representivity of the species sampled at the time of the site visit should be critically evaluated. It was wet during the time of the site visit and the vast majority of plant species were growing and in seed or flower. The conditions at the time of the site visit can be considered near-optimal and this is not seen a limiting factor in the current study.

Faunal activity at the site was relatively low which can be accounted for largely by the location of the site along the urban fringe and fairly strong impacts on the natural parts of the site by human activity, livestock grazing pressure and alien plant invasion. The low level of activity at the site is ascribed to an actual low abundance of fauna at the site and is not considered to be a sampling artefact. The lists of amphibians, reptiles and mammals for the site are however based on those observed at the site as well as those likely to occur in the area based on their distribution and habitat preferences. This represents a sufficiently conservative and cautious approach which takes the study limitations into account.

3 DESCRIPTION OF THE AFFECTED ENVIRONMENT

3.1 Broad-Scale Vegetation Patterns

According to the national vegetation map (Mucina & Rutherford 2006), the entire site falls within the Garden Route Granite Renosterveld vegetation type. This vegetation type is listed as <u>Endangered</u> under the National List of Threatened Ecosystems. Less than 30% of the original extent remains due largely to transformation for agriculture and urbanisation. Although the original extent of this vegetation type is relatively extensive at 43 000ha, only four Red Data plant taxa are known from it.

The national vegetation map is however hopelessly inadequate at the scale of the site, and an abundance of plant communities and vegetation are present. A more accurate depiction of the

situation at the site is provided by the fine-scale vegetation map produced for the Garden Route by Vlok et al. (2008). Strictly speaking this map does not recognise vegetation types but rather habitat types which may consist of a mosaic of vegetation types. Three such habitats are recognised at the site, the valleys are dominated largely by the Groot Brak Rivier and Floodplain habitat type, while the north-facing slopes consist of Herolds Bay Thicket-Grassy Fynbos, and the areas outside of the Schaapkop River valley are all Wolwedans Grassy Fynbos.

In practice, the vegetation of the site consists of a mosaic of habitat types associated with the different aspects, slope positions and disturbance histories of the area. It is clear that many parts of the site are protected from fire by various physical barriers and have not been burnt for a long time and thicket and forest elements are invading these areas as a result. In addition, a large proportion of the river valley is heavily invaded be alien Black Wattle Acacia mearnsii, which has had a dramatic and clear impact on the biodiversity of the invaded areas. On some areas higher up the slopes, alien Pinus spp. are also a problem. The crests of the hills had generally all been cultivated in the past and currently consist of anthropogenic grasslands, usually with scattered *Pinus* trees. In addition there was very little actual riparian vegetation, probably as a result of the pollution that regularly enters the Schaapkop River from the waste water treatment works as well as the regular overflows from the existing sewer system caused by blockages. The vegetation within the stream and banks consists almost entirely of alien and weedy species such as Rubus spp., Pennisetum clandestinum, Solanum mauritanicum and Xanthium strumarium. Of particular significance for the current study is the presence of numerous patches of afrotemperate forest in sheltered sites along the Schaapkop Rvier valley. These varied in their extent of development and maturity, from developing forests dominated by pioneer species such as Nuxia floribunda, Rapanea melanophloeos and Virgilia divaricata, to more mature forests with species such as Curtisia dentata, Cassine peragua, Podocarpus falcatus and Trimeria grandifolia subsp. grandifolia.

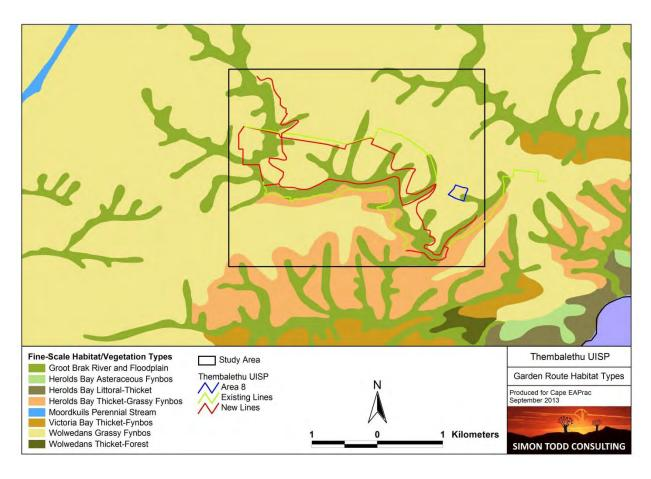


Figure 2. The fine-scale vegetation in and around the study area as mapped by Vlok et al. (2008).

The fine-scale habitat map produced for the site, based on the field assessment is depicted below in Figure 3. The map indicates that the majority of areas outside the steep Schaapkop River valley have been transformed and that a large proportion of the habitat within the valley is significantly impacted by alien plant invasion. Notable areas of intact habitat include some fragments of relatively intact Afrotemperate Forest towards the southern end of the site in the vicinity of the Thembalethu No.6 Pump Station, as well as some areas of intact fynbos southwest of the abandoned brickworks. The habitat within Area 8 A and B consists of informal housing or transformed habitat dominated largely by Kikuyu.

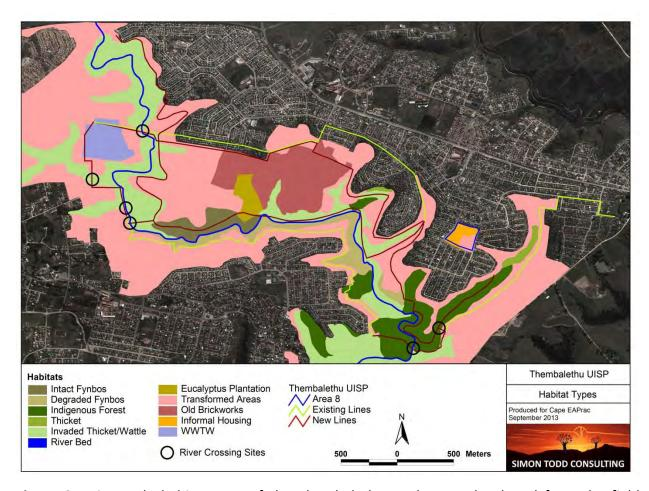



Figure 3. Fine-scale habitat map of the Thembalethu study area developed from the field assessment of the site.

3.2 Examples of major habitats at Thembalethu

In this section photographs with descriptions of the different areas and major habitats observed at Thembalethu are provided.

3.2.1 Indigenous Forest



The steeper and more sheltered slopes within the Schaapkop River valley consist of Afrotemperate Forest. Although these are degraded and invaded by Black Wattle in some areas, there are also some dense forests that have resisted invasion and are comprised of species such as *Curtisia dentata*, *Cassine peragua*, *Podocarpus falcatus* and *Trimeria grandifolia* subsp. *grandifolia*, with an understorey of ferns, geophytes and lianas.

3.2.2 Schaapkop River





The Schaapkop River is badly degraded, firstly as a result of sewerage effluent entering the stream on a regular basis, and secondly as a result of extensive alien invasion. As can be seen in the images above, the stream banks do not have indigenous riparian vegetation but rather alien species such as kikuyu, wattle and *Xanthium strumarium*.

3.2.3 Transformed Areas



The flatter crests of the hills flanking the Schaapkop River are mostly anthropogenic grasslands resulting from past cultivation and dominated by species such as *Eragrostis curvula*. These areas are also often invaded by wattle or pines. Some of the lower slopes may have small remnant fragments of fynbos present.





Other examples of transformed habitats at the site include Eucalyptus plantations near the old brickworks, as well as the Outeniqua waste water treatment works and surrounding environment. The trees in the drainage valley in the foreground all black wattle with occasional pines.

3.2.4 Intact Fynbos



Example of intact fynbos southwest of the old brickworks. The vegetation is dense and dominated by dense stands of *Berzelia intermedia*. Although the diversity of this area is currently fairly low, it may be significantly higher following fire when it is open and more geophytes and forbs are present.

3.2.5 Area 8 A & B





Area 8 A & B consists of an open area within the township dominated by kikuyu, with some informal houses towards the edges and a small broken earth dam towards the corner. Although the dam has some *Typha capensis* growing in it, it is not likely that the dam is very important for fauna due to the surrounding urbanisation. From an ecological standpoint it would be acceptable to fill the dam as it is not likely to be significantly used by fauna.

3.3 LISTED PLANT SPECIES

Listed species known to occur in the vicinity of the Thembalethu UISP Project are listed below in Table 2. Of these species, two can be confirmed as being present and it is likely that a number of others are present as well. It appears that the forest patches are likely to represent the most important area for listed species as two trees can be confirmed as being present and two others are potentially present. It is also worth noting that *Podocarpus falcatus* which is a nationally protected species occurs in the forest patches. It is not likely that any of the succulent species are present as there did not appear to be any suitable habitat left for such species as the majority of the site was either invaded by aliens of densely vegetated. Although a number of listed fynbos shrubs are known from the area, it is also not highly likely that these are present at the site, as the fragments of fynbos present were very limited in extent and most have not burnt recently and have consequently become very densely vegetated and invaded by thicket species.

Table 2. IUCN status of plant species recorded from the vicinity of the Thembalethu UISP Project and the likelihood that they may occur at the site or can be confirmed as being present.

FAMILY	SPECIES	STATUS	LIKELIHOOD
ASTERACEAE	Cineraria lobata subsp. lobata	Declining	Unlikely
CELASTRACEAE	Elaeodendron croceum	Declining	Possible
MYRSINACEAE	Rapanea melanophloeos	Declining	Confirmed
CRASSULACEAE	Crassula decumbens var. brachyphylla	NT	Unlikely
MESEMBRYANTHEMACEAE	Cephalophyllum diversiphyllum	NT	Unlikely
CURTISIACEAE	Curtisia dentata	NT	Confirmed
LAURACEAE	Ocotea bullata	EN	Likely
PROTEACEAE	Leucospermum formosum	EN	Possible
PROTEACEAE	Leucospermum glabrum	EN	Possible
RUTACEAE	Euchaetis albertiniana	EN	Possible
ERICACEAE	Erica glandulosa subsp. fourcadei	VU	Possible
MESEMBRYANTHEMACEAE	Glottiphyllum linguiforme	VU	Unlikely
MESEMBRYANTHEMACEAE	Lampranthus sociorum	VU	Unlikely
PROTEACEAE	Leucospermum praecox	VU	Possible
IRIDACEAE	Gladiolus fourcadei	CR	Possible

3.4 ALIEN PLANT SPECIES ABUNDANCE

Alien species abundance at the site as very high and the majority of areas were either invaded or dominated by alien and weedy species. The most conspicuous and significant alien present is Black Wattle *Acacia mearnsii*, which comprises the bulk of the vegetation within the Schaapkop River valley. Other conspicuous aliens include Bugweed *Solanum mauritanicum*, bramble *Rubus cuneifolius*, Cocklebur *Xanthium strumarium*, Kikuyu *Pennisetum clandestinum*, pines *Pinus radiata* and Bluegum *Eucalyptus grandis*.

3.5 CRITICAL BIODIVERSITY AREAS & BROAD-SCALE PROCESSES

The site lies within the planning area of the Garden Route Initiative (GRI) which forms part of the C.A.P.E. Fine-Scale Biodiversity Planning (FSP) project. The Critical Biodiversity Areas and Ecological Support Areas map for the site is depicted below in Figure 4. As can be seen from the map a large proportion of the site consists of Ecological Support Areas and Critical Biodiversity Areas. The urban sprawl in the Thembalethu area appears to have expanded significantly since the CBA mapping was done as several areas of CBA/ESA are now within developed areas of formal or informal housing. It is also clear from the site visit that a large proportion of the areas under CBA/ESA are very heavily degraded on account of alien infestation, pollution and general degradation. Although there are some intact areas which

retain a significant proportion of the original biodiversity, many of the affected areas are transformed and the development would generate little impact in these areas. Indeed, the transformation layer which accompanies the CBA map (Figure 5) indicates that there are no parts of the site which are considered completely natural and the entire site is considered either degraded, transformed by aliens or farmland. This is not entirely correct as there some parts of the site which can still be considered largely intact with low levels of alien plant infestation. The transformation layer is however not designed for use at very fine scales and so at the scale of the current study, it serves only as a loose guide and does not replace actual field-based evidence.

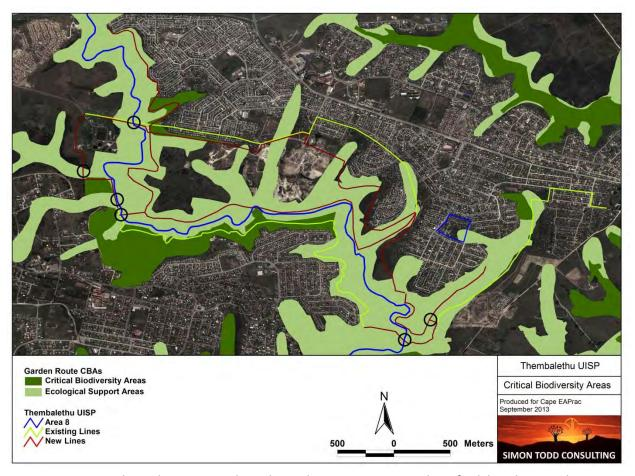


Figure 4. Critical Biodiversity and Ecological Support Areas identified by the Garden Route Initiative for the study area. The current development would be largely restricted to Ecological Support Areas and no CBAs would be significantly impacted.

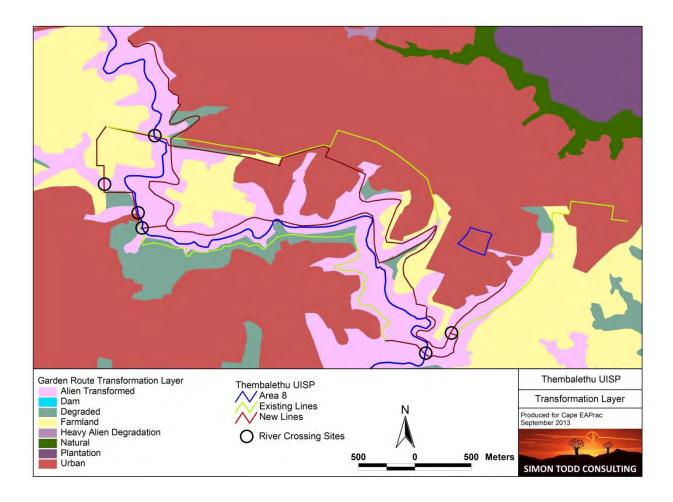


Figure 5. Transformation layer for the Thembalethu UISP Project area. The layer indicates that there are no parts of the study area which are considered completely natural, although the field assessment did reveal that there are some restricted areas that can still be considered intact.

3.6 FAUNAL COMMUNITIES

Mammals

Although as many as 50 different terrestrial mammals are known from the broad area of the study site, a much smaller number would actually be present at the site itself. There is a lot of human activity at the site, including hunting with dogs and only species tolerant of such activity are likely to be present at the site. As such the majority or larger species are not likely to be present, while small or secretive species such rodents and small carnivores are likely to predominate. Species observed include Vervet Monkey, Common Duiker, Bushpig and Cape Porcupine. Three listed mammals may occur at the site, the Honey Badger *Mellivora capensis*,

White-tailed Mouse *Mystromys albicaudatus* and Duthie's Golden Mole *Chlorotalpa duthieae*. It is however unlikely that any of the listed species occur at the site on account of the high levels of human activity or a lack of suitable habitat. The development of the sewer line along the northern slope of the Schaapkop River is however likely to increase access to several areas that are currently inaccessible on account of dense vegetation and steep slopes. This is likely to increase the levels of persecution on mammals within areas that currently act as refuge sites and could result in the local extinction of affected species.

Reptiles

The site lies in or near the distribution range of at least 39 reptile species. This is a comparatively low total suggesting that the site has relatively low reptile species richness. Based on distribution maps and habitat requirements, the composition of the reptile fauna is likely to comprise 3 chelonians, 22 snakes, 12 lizards and skinks, 1 chameleon and 1 gecko. The only species observed at the site was the Cape Skink *Mabuya capensis*. Due to the dense vegetation at the site, the abundance and diversity of snakes and other cover seeking species is likely to be relatively high. Species associated with rocky outcrops are not likely to occur within the development footprint as no significant exposed rocky outcrops were observed along the sewer pipeline route. Although the development is likely to result in some habitat loss for reptiles, this effect is not likely to be highly significant. The installation of rock/stone gabion structures associated with stabilisation of the slope benches, access roads and tributary crossings, may in fact create habitat for reptiles such as skinks which favour such habitats.

Amphibians

The Thembalethu site lies within or near the range of 15 amphibian species, indicating that the site potentially has a high frog diversity. However, the pollution entering the Schaapkop River from the water treatment works, as well as regular overflows from the sewer lines, is chronic and no amphibians are likely to persist in these areas. Some tadpoles of the Raucous Toad *Amietophrynus rangeri* were observed in one of the tributaries near the water treatment works, and such areas above the outlet from the water treatment works are likely to be the only suitable breeding habitat for water dependent species along the Schaapkop River. There are also some small earth dams outside the river valley that are less polluted and are likely to offer some breeding habitat for amphibians. Overall, the degradation and pollution of the site is likely to have a significant impact on amphibian diversity and it is unlikely that the development would create a significant additional impact on amphibians.

4 SITE SENSITIVITY ASSESSMENT

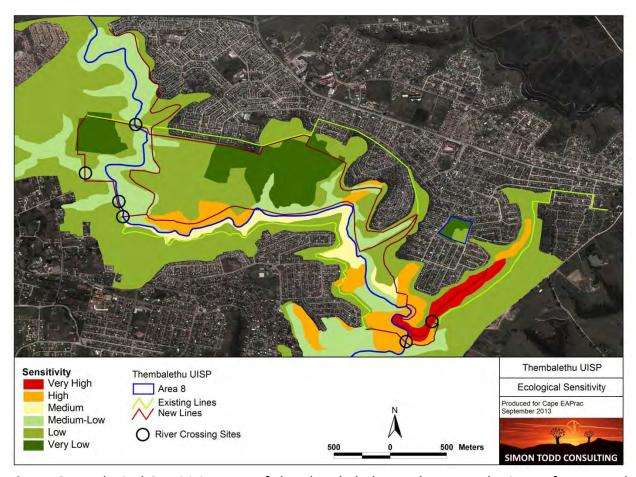


Figure 6. Ecological Sensitivity map of the Thembalethu study area. The intact forest patch near the No. 6 Pump Station is considered the most sensitive feature of the site. The circles illustrate the location of the river crossings which are described in more detail below.

The sensitivity map for the Thembalethu study area is depicted above in Figure 6. A large proportion of the site is considered low or very low sensitivity as a result of transformation and other destructive activities. There are however some areas of natural to semi-natural habitat present which are considered moderate to very high sensitivity depending on their condition and composition. Of particular concern is valley along the tributary adjacent to the Thembalethu No. 6 Pump Station. This area consists of dense, mature afrotemperate forest with protected and listed species present including *Curtisia dentata* and *Podocarpus falcatus*. Disturbance within this area should be minimised as much as possible and in particular access to this area should not be facilitated as it has maintained its current state largely through being inaccessible. The alternative option in which the pump stations No 3 is upgraded and a new rising main from the pump station to the Outeniqua WWTW is installed is depicted as the red line running along the northwestern urban edge in Figure 6 above. This option runs through an

extremely impacted environment and negative impacts on biodiversity are not considered a likely impact of this option, should it be used.

In terms of the river crossings required for the major sewer lines the following specific observations and sensitivities were observed at each site:

- **River Crossing 1.** This river crossing near the No. 6 Pump Station, will use the existing steel pipe bridge across the Skaapkop River. There is significant disturbance on either side of the river and the vegetation is also dominated by wattle in the immediate area of the pipe bridge and no significant additional impacts are likely to occur as a result of the additional pipeline.
- River Crossing 2. This river crossing is next to the Pacaltsdorp No.1 Pump Station, across a relatively small tributary. Compared to the Schaapkop River the tributary is in significantly better condition as the water is of a better quality and some aquatic vegetation and fauna are present. The crossing site is however not considered highly sensitive, as there is already a footpath across the river at the site and disturbance of the banks probably originating from the construction of an overflow dam next to the pump station. Within the affected area the vegetation is dominated by alien species such as Kukuyi and Bramble. The river bed is relatively flat and composed of gravel and with standard design and construction phase mitigation as described in the engineering report, the crossing is not likely to disrupt the flow or create significant additional impact.
- River Crossing 3. This crossing of a small tributary of the Skaapkop River occurs below the Outeniqua WWTW. Although the woody vegetation along the drainage course is all wattle, there is still some fairly diverse grassland along the valley sides. The drainage line itself is probably the least polluted within the site and tadpoles of the Raucous Toad *Amietophrynus rangeri* were observed at the crossing site. The stream is however small and at the crossing site, it is on bedrock so the risk of erosion of the stream bed is very low. The position of the crossing high up the catchment also means that the peak flows will not be very high and so erosion of the banks is also not likely to occur.
- **River Crossing 4.** This 50m crossing of the Skaapkop River east of the Outeniqua WWTW occurs within a heavily transformed environment. The river itself is incised with no indigenous riparian vegetation, which is dominated by Kikuyu along the river banks with scattered *Eragrostis curvula* tussocks. There is currently an existing 200mm rising main which is in the stream bed, but will be upgraded and moved to the proposed pipe bridge when it is built. The site is not sensitive and it is highly unlikely that the pipe bridge will generate any significant impacts.
- **River Crossing 5.** Is located adjacent to the No. 6 Pump Station and crosses the small tributary to get to the pump station. As already described, this area is considered sensitive on

account of the intact forest. The stream itself is polluted due to untreated sewerage inputs, but the vegetation is sensitive and disturbance in this area would be undesirable. A large proportion of the impact in this area could be avoided by routing the pipeline to the other side of the stream en-route to the pump station.

River Crossing 6. Is a 30m concrete pipe bridge across the Schaapkop River near the Pacaltsdorp No.1 Pump station. This area is heavily invaded by Wattle and no significant biodiversity occurs within the footprint and with standard construction-stage mitigation, there are not likely to be significant impacts generated at this site.

In terms of the pump station upgrades the following details were noted:

Pump Station 3. The existing pump station will be upgraded or decommissioned. Currently, there are a lot of blockages occurring in this area and so any solution which addresses this problem would be beneficial. The location is not sensitive as it is adjacent to the urban environment and consists of an open slope dominated by Kikuyu. As there is virtually no indigenous biodiversity remaining in this area, upgrading the pump station will not have a negative effect on the local environment.

Pump Station 5. The existing pump station will be decommissioned and depending on the options that are followed, a new pump station may be built below the existing pump station. The situation is similar to that at Pump station 3, with the site being immediately adjacent to the urban fringe and within an area that has been transformed will little residual biodiversity. The area that would be affected by the new pump station is not sensitive.

5 IMPACT ASSESSMENT

5.1 Assessment & Significance Criteria

In order to identify potential impacts (both positive and negative) it is important that the nature of the proposed activity is well understood so that the impacts associated with the activity can be understood. The process of identification and assessment of impacts includes the following:

- Determine the current environmental conditions in sufficient detail so that there is a baseline against which impacts can be identified and measured.
- Determine future changes to the environment that will occur if the activity does not proceed.

- An understanding of the activity in sufficient detail to understand its consequences;
 and
- The identification of significant impacts which are likely to occur if the activity is undertaken.

As per DEA *Guideline 5: Assessment of Alternatives and Impacts* the following methodology is applied to the predication and assessment of impacts. Potential impacts are rated in terms of direct, indirect and cumulative impacts:

- Direct impacts are impacts that are caused directly by the activity and generally occur at the same time and at the place of the activity. These impacts are usually associated with the construction, operation or maintenance of an activity and are generally obvious and quantifiable.
- Indirect impacts of an activity are indirect or induced changes that may occur as a result of the activity. These types of impacts include all the potential impacts that do not manifest immediately when the activity is undertaken or which occur at a different place as a result of the activity.
- Cumulative impacts are impacts that result from the incremental impact of the proposed activity on a common resource when added to the impacts of other past, present or reasonably foreseeable future activities. Cumulative impacts can occur from the collective impacts of individual minor actions over a period of time and can include both direct and indirect impacts.
- **Spatial extent** The size of the area that will be affected by the impact:
 - Site specific
 - Local (<2 km from site)
 - Regional (within 30 km of site)
 - National.
- Intensity –The anticipated severity of the impact:
 - High (severe alteration of natural systems, patterns or processes)
 - Medium (notable alteration of natural systems, patterns or processes)
 - o Low (negligible alteration of natural systems, patterns or processes).
- Duration –The timeframe during which the impact will be experienced:
 - Temporary (less than 1 year)
 - Short term (1 to 6 years)
 - Medium term (6 to 15 years)

- Long term (the impact will cease after the operational life of the activity)
- Permanent (mitigation will not occur in such a way or in such a time span that the impact can be considered transient).

Using the criteria above, the impacts are further assessed in terms of the following:

Probability –The probability of the impact occurring:

- Improbable (little or no chance of occurring)
- Probable (<50% chance of occurring)
- Highly probable (50 90% chance of occurring)
- Definite (>90% chance of occurring).

Significance – Will the impact cause a notable alteration of the environment?

- Low to very low (the impact may result in minor alterations of the environment and can be easily avoided by implementing appropriate mitigation measures, and will not have an influence on decision-making)
- Medium (the impact will result in moderate alteration of the environment and can be reduced or avoided by implementing the appropriate mitigation measures, and will only have an influence on the decision-making if not mitigated)
- High (the impacts will result in major alteration to the environment even with the implementation on the appropriate mitigation measures and will have an influence on decision-making).

Status - Whether the impact on the overall environment will be:

- o positive environment overall will benefit from the impact
- negative environment overall will be adversely affected by the impact
- Neutral environment overall not be affected.

Confidence – The degree of confidence in predictions based on available information and specialist knowledge:

- o Low
- o Medium
- High

Management Actions and Monitoring of the Impacts (EMP):

 Where negative impacts are identified, mitigatory measures will be identified to avoid or reduce negative impacts. Where no mitigatory measures are possible this will be stated

- Where positive impacts are identified, augmentation measures will be identified to potentially enhance positive impacts
- Quantifiable standards for measuring and monitoring mitigatory measures and enhancements will be set. This will include a programme for monitoring and reviewing the recommendations to ensure their ongoing effectiveness.

Cumulative Impact

Consideration is given to the extent of any accumulative impact that may occur due to the proposed development. Such impacts are evaluated with an assessment of similar developments already in the environment. Such impacts will be either positive or negative, and will be graded as being of negligible, low, medium or high impact.

6 IDENTIFICATION & NATURE OF POTENTIAL IMPACTS

6.1 Construction Phase

The following impacts may or are likely to occur during the construction phase of the development:

Impacts on vegetation and listed plant species

Some loss of vegetation is an inevitable consequence of the development and cannot be fully mitigated as the access track will remain after the sewer line has been installed. Some listed or protected species are confirmed present within or near the development footprint and an impact on these species as well as any other listed species which may occur at the site is a possibility. Since the listed species observed at the site are all large trees the affected individuals cannot be translocated to mitigate this impact.

Direct Faunal Impacts

The construction of the sewer lines will require the operation of earthmoving and other heavy machinery at the site and will generate a lot of disturbance. Smaller fauna such as some reptiles or small mammals would either seek shelter or not be able to move away from construction activity sufficiently quickly during construction and would be killed by vehicles and earth-moving machinery. Although there are some listed fauna known from the area, an impact on such species is not likely given the low probability that they would occur at the site.

6.2 OPERATIONAL PHASE

The following impacts may or are likely to occur during the operational phase of the development:

Alien Plant Invasion Risk

The large amount of disturbance created during construction will leave the site vulnerable to alien plant invasion. Large parts of the site are however already heavily invaded and disturbance in these areas would generate little additional impact. There are however some relatively intact parts of the site and it is highly likely that the disturbance in these areas will facilitate the spread and invasion of alien species into these areas, with negative impacts on biodiversity and ecosystem function.

Increased Erosion Risk

Increased erosion risk would result from soil disturbance and the loss of plant cover within cleared and disturbed areas. Parts of the site are very steep and although the bench created for the sewer line and access would be level, the disturbance would leave areas downslope vulnerable to erosion and runoff from the bench or water captured from upslope would also present a risk.

6.3 CUMULATIVE IMPACTS

Reduced ability to meet conservation obligations & targets

The cumulative loss of currently intact habitat within listed vegetation types may impact the countries' ability to meet its conservation targets. The site lies within the Garden Route Granite Renosterveld vegetation type which is listed as Endangered under the National List of Threatened Ecosystems and any further loss of this vegetation type would be considered highly undesirable. The extent of intact habitat at the site is however low and the amount of habitat that would be lost within these areas would be similarly low. In addition, the fragmentation of the surrounding landscape and the high anthropogenic impact in the area suggests that the long-term viability of the remnant patches is probably compromised.

Impact on Critical Biodiversity Areas and disruption of broad-scale ecological processes

Transformation within CBAs and ESAs would potentially disrupt the functioning of the CBAs or result in biodiversity loss. In addition, the presence of the sewer line with access track will increase the fragmentation of habitat and increase access to a significant area of currently inaccessible areas which may have negative consequences for biodiversity in these areas due to increased levels of hunting or plant collection. The

area is already highly fragmented and impacted and the sewer line will fragment the major unfragmented portion of the site.

7 ASSESSMENT OF IMPACTS

7.1 CONSTRUCTION

Nature of	Spatial	Duration	Intensity	Probability	Reversibility	Significance and Status Mitigation/Management Actions	Confidence level
impact	Extent					Without With Mitigation Mitigation	ievei
Impacts on vegetation and listed or protected plant species resulting from construction activities	Local	Long- Term	Medium -High	Highly Probable	Low	 Preconstruction walk-through of the sewer line route within the identified sensitive areas for species of conservation concern that can be translocated or avoided in the case of especially large specimens of trees. Preconstruction environmental induction for all construction staff on site to ensure that basic environmental principles are adhered to. This includes awareness as to no littering, appropriate handling of pollution and chemical spills, avoiding fire hazards, minimizing wildlife interactions, remaining within demarcated construction areas etc. Eco to provide supervision and oversight of vegetation clearing activities within sensitive areas. Minimise the footprint of the development within the sensitive areas. In particular the option of not maintaining an access track along the forested section near the No. 6 Pump Station should be considered. 	High

Nature of	Spatial	Duration	Intensity	Probability	Reversibility	Significance and Status Mitigation/Management Actions	Confidence
impact	Extent					Without With Mitigation Mitigation	level
						The section through the forest could be built by hand if possible without the construction of a track. Alternatively, the possibility of a different route to the pump station could be investigated.	

Nature of impact	Spatial Extent	Duration	Intensity	Probability	Reversibility	Mitigation/Management Actions	Significance and Status Without With Mitigation Mitigation		Confidence level
Direct Faunal Impacts During Construction	Local	Short- Term	Medium	High	High	 All personnel should undergo environmental induction with regards to fauna and in particular awareness about not harming or collecting species such as snakes, tortoises and owls which are often persecuted out of superstition. Any fauna threatened by the construction activities should be removed to safety by the ECO or appropriately qualified environmental officer. All hazardous materials should be stored in the appropriate manner to prevent contamination of the site. Any accidental chemical, fuel and oil spills that occur at the site should be cleaned up in the appropriate manner as related to the nature of the spill. If trenches need to be dug for the sewer 	Medium	Medium- Low	High

Nature of impact	Spatial Extent	Duration	Intensity	Probability	Reversibility	Mitigation/Management Actions	Significance Without Mitigation	and Status With Mitigation	Confidence level
						lines, these should not be left open for extended periods of time as fauna may fall in and become trapped in them.			

7.2 OPERATION

Nature of	Nature of Spatial Duisse impact Extent	Duration	Intensity	Probability	ty Reversibility	Mitigation/Management Actions	Significance	Confidence level	
Шрасс	Extent						Without Mitigation	With Mitigation	
Alien Plant Invasion Risk During Operation	Local	Long-term	Medium- High	High	Low	 Topsoil should be set aside and replaced after construction to encourage natural regeneration of the local indigenous species. Seeding with grass along the steep banks with species such as <i>Eragrostis curvula</i> to create a perennial plant cover which discourages alien invasion. Regular alien clearing within the sensitive areas such as the intact forest patches along the access track. 	Medium Negative	Low Negative	High
Soil Erosion Risk During Operation	Local	Long-term	Medium- High	High	Low	 Regular monitoring for erosion problems along the access track, especially in areas where runoff gets onto the bench from upslope. Erosion problems should be rectified on a regular basis. Culverts and pipe bridges should be inspected on a regular basis for erosion problems and rectified where necessary. 	Medium Negative	Low Negative	High

7.3 CUMULATIVE IMPACTS

Nature of	Spatial	Duration	Intensity	Probability	Reversibility		Mitigation/Management Actions	Significance and Status		Confidence
impact	Extent	Daration	intensity		The serious survey		initigation, management retions	Without Mitigation	With Mitigation	level
Reduced ability to meet conservation obligations & targets	Regional	Long- Term	Low	Low	Moderate	•	Minimise the development footprint as far as possible. Evaluate options for minimising the footprint within the currently intact areas, such as the possibility of certain sections with no access road or alternative methods of reducing the footprint.	Low Negative	Very Low Negative	Moderate- High
Impact on Critical Biodiversity Areas and disruption of broad-scale ecological processes	Local	Long- Term	Medium	High	Low	•	Minimise the development footprint as far as possible. Avoid creating access through currently inaccessible areas such as the forest patches near the No. 6 Pump Station.	Low Negative	Low Negative	Moderate- High

7.4 No-Go Alternative

The no-go alternative would result in the bulk sewer infrastructure not being built, which would give rise to a number of impacts. The existing system is overloaded and blockages which result in pollution and sewerage spilling into the Schaapkop River is currently a common occurrence. In addition, the lack of proper sewerage reticulation in the new extensions of Thembalethu would generate a range of environmental and health problems. Although the development of the bulk sewer system will have a negative impact on the receiving environment, in the long-term these are likely to be less than those generated by the no-go alternative. Therefore, the development must be viewed in a positive light when compared to the no-go alternative.

7.5 SUMMARY ASSESSMENT

The summary assessment for the impacts associated with the development of bulk-service sewer infrastructure at Thembalethu is provided below in Table 3. All of the impacts assessed can be reduced to a low level through mitigation and there are no impacts present which are likely to represent a red-flag for the development. The majority of impact is associated with the construction phase as a result of the large amount of disturbance that will occur at this time. The significance of these impacts is however moderate to low on account of the transient nature of the construction phase as well as the degraded nature of the receiving environment.

Table 2. Summary assessment of the pre- and post-mitigation impacts associated with the development of the bulk services infrastructure at Thembalethu.

Phase	Pre Mitigation	Post Mitigation
Construction		
Loss of Vegetation and Listed Species	Medium	Medium-Low
Faunal Impacts	Medium	Medium-Low
Operation		
Alien Plant Invasion Risk	Medium	Low
Increased Erosion Risk	Medium	Low
Cumulative Impact		
Reduced ability to meet conservation obligations & targets	Low	Very Low
Impact on Critical Biodiversity Areas and disruption of broad-scale ecological processes	Low	Low

8 CONCLUSION & RECOMMENDATIONS

The area affected by the construction of the bulk-service sewer infrastructure at Thembalethu is largely highly ecologically degraded and the prospects for rehabilitation of the affected areas would be very low. If the affected ecosystems were intact, then the impact of the proposed development would be considered to be very high and the development would likely be considered to be fatally flawed. However, the current state of the affected habitats is generally very poor and areas which can be considered to be reasonably intact are limited in extent. Although some of these, such as the forest patches, are considered sensitive and retain significant biodiversity, the long-term viability and persistence of these areas is uncertain due to the high alien plant invasion pressure as well as the anthropogenic impacts such as hunting, livestock grazing and collection of plants for traditional medicine. Given the landscape context of these areas and their proximity to Thembalethu, there do appear to be many viable conservation options that could improve the long-term conservation value and ecological functioning of these areas. In addition, standard mitigation measures such as alien clearing along the access track are of limited value in the current context due to the overwhelmingly degraded and already invaded nature of the surrounding landscape. Consequently, mitigation should focus on avoidance of sensitive areas where possible and reducing the development footprint as far as possible, as well as ensuring that the construction approach results in a robust end result which resists erosion as the long-term maintenance of the access of the track by the municipality is unlikely.

The Schaapkop River itself appears to be largely sterile as a result of regular pollution from the existing sewer system which is overloaded as well as input from the waste water treatment works. Only the upper reaches of the stream above the inlet from the waste water treatment works appears to be ecologically functional. Consequently, the stream itself is not considered highly sensitive in its current state and the development is not likely create a significant impact on the in-stream biota.

The most sensitive area identified during the site visit was the forest patch near to the No.6 Pump Station. This area is exceptionally steep and densely vegetated, traversing this area on foot is exceptionally difficult, which may be why this area remains relatively free of anthropogenic impact. The construction of the sewer access track will facilitate access to this area which currently represents a relatively safe refuge for fauna and flora in this area. Options for avoiding this area should be investigated and alternative solutions should be found if possible, which can avoid impact this sensitive area. This might include investigating an alternative alignment of the sewer line which avoids a greater portion of the forest, or if this is not feasible, building the line without the access track.

Overall, the impacts of the development of the bulk sewer infrastructure at Thembalethu are likely to be of local extent, moderate to low intensity and of overall low significance.

9 REFERENCES

Alexander, G. & Marais, J. 2007. *A Guide to the Reptiles of Southern Africa*. Struik Nature, Cape Town.

Branch W.R. 1998. Field guide to snakes and other reptiles of southern Africa. Struik, Cape Town.

Department of Environmental Affairs and Tourism, 2007. National Environmental Management: Biodiversity Act, 2004 (Act 10 of 2004): Publication of lists of Critically Endangered, Endangered, Vulnerable and Protected Species. Government Gazette, Republic of South Africa.

Du Preez, L. & Carruthers, V. 2009. *A Complete Guide to the Frogs of Southern Africa*. Struik Nature., Cape Town.

Holness, S. D., Bradshaw, P. L., & Brown, A. E. (2010). Critical Biodiversity Areas of the Garden Route: Conservation Planning Technical Report, Garden Route Initiative. SANParks, Port Elizabeth.

IUCN 2012. IUCN Red List of Threatened Species. Version 2010.2. < www.iucnredlist.org>. Downloaded on 19 January 2012.

Nel, J.L., Murray, K.M., Maherry, A.M., Petersen, C.P., Roux, D.J., Driver, A., Hill, L., Van Deventer, H., Funke, N., Swartz, E.R., Smith-Adao, L.B., Mbona, N., Downsborough, L. and Nienaber, S. (2011). Technical Report for the National Freshwater Ecosystem Priority Areas project. WRC Report No. K5/1801.

Mucina L. & Rutherford M.C. (eds) 2006. *The Vegetation of South Africa, Lesotho and Swaziland*. Strelitzia 19. South African National Biodiversity Institute, Pretoria.

Skinner, J.D. & Chimimba, C.T. 2005. The mammals of the Southern African Subregion. Cambridge University Press, Cambridge.

10 ANNEX 1. LIST OF MAMMALS

List of mammals which are likely to occur in the vicinity of Thembalethu. Habitat notes and distribution records are based on Skinner & Chimimba (2005), while conservation status is from the IUCN Red Lists 2013.

Scientific Name	Common Name	Status	Habitat	Likelihood
Afrosoricida (Golden	Moles):			
Amblysomus corriae	Fynbos Golden Mole	LC	Restricted to fynbos, forest and rensoterveld	High
Chlorotalpa duthieae	Duthie's Golden Mole	<mark>VU</mark>	Coastal belt between George and Port Elizabeth	Low
Macroscledidea (Elep	ohant Shrews):			
Macroscelides proboscideus	Round-eared Elephant Shrew	LC	Species of open country, with preference for shrub bush and sparse grass cover, also occur on hard gravel plains with sparse boulders for shelter, and on loose sandy soil provided there is some bush cover	High
Elephantulus myurus	Eastern Rock Elephant Shrew	LC	Confined to rocky koppies and piles of boulders	High
Hyracoidea (Hyraxes)				
Procavia capensis	Rock Hyrax	LC	Outcrops of rocks, especially granite formations and dolomite intrusions in the Karoo. Also erosion gullies	High
Lagomorpha (Hares	and Rabbits):			
Lepus saxatilis	Scrub Hare	LC	Common in agriculturally developed areas, especially in crop-growing areas or in fallow lands where there is some bush development.	High
Pronologus saundersiae	Hewitt's Red Rock Rabbit	LC	Closely confined to rocky koppies, rocky kloofs and gorges.	Low
Rodentia (Rodents):				
Cryptomys hottentotus	African Mole Rat	LC	Wide diversity of substrates, from sandy soils to heavier compact substrates such as decomposed schists and stony soils	High
Georychus capensis	Cape Mole Rat	LC	Sandy soils, in coastal dunes, in sandy alluvium along river systems and montane regions of the Western Cape	High
Hystrix africaeaustralis	Cape Porcupine	LC	Catholic in habitat requirements.	Confirmed
Graphiurus murinus	Woodland Dormouse	LC	Woodland, rocky areas and srubland within grassland areas	High
Acomys subspinosus	Cape Spiny Mouse	LC	Assocaited with rocky areas on mountain slopes in Fynbos	Low
Rhabdomys pumilio	Four-striped Grass Mouse	LC	Essentially a grassland species, occurs in wide variety of habitats where there is good grass cover.	High
Mus minutoides	Pygmy Mouse	LC	Wide habitat tolerance	High
Myomyscus verreauxii	Verreaux's Mouse	LC	Scrub on grassy hillsides and riverine forest	High
Aethomys	Namaqua Rock	LC	Catholic in their habitat requirements, but where there are	High

namaquensis	Mouse		rocky koppies, outcrops or boulder-strewn hillsides they use these preferentially	
Otomys irroratus	Vlei Rat	LC	Abundant in habitats associated with damp soil in vieis or along streams and rivers.	High
Gerbillurus paeba	Hairy-footed Gerbil	LC	Gerbils associated with Nama and Succulent Karoo preferring sandy soil or sandy alluvium with a grass, scrub or light woodland cover	High
Mystromys albicaudatus	White-tailed Mouse	EN EN	Variable vegetation, but live in cracks or burrows in the soil	Low
Saccostomus campestris	Pouched Mouse	LC	Catholic habitat requirements, commoner in areas where there is a sandy substrate.	High
Dendromus melanotis	Grey Climbing Mouse	LC	Often associated with stands of tall grass especially if thickened with bushes and other vegetation	High
Dendromus mesomelas	Brants' Climbing Mouse	LC	Associated with rank vegetation, especially tall grass and scrub	High
Steatomys krebsii	Krebs's Fat Mouse	LC	Prefer a sandy substrate.	High
Primates:				
Papio ursinus	Chacma Baboon	LC	Can exploit fynbos, montane grasslands, riverine courses in deserts, and simply need water and access to refuges.	Low
Cercopithecus mitis	Vervet Monkey	LC	Most abundant in and near riparian vegetation of savannahs	Confirme
Eulipotyphla (Shrew	rs):			
Myossorex longicaudatus	Long-tailed Forest Shrew	LC	Essentially forest but also ventures into fynbos and other moist habitats	High
Myosorex varius	Forest Shrew	LC	Prefers moist, densely vegetated habitat	High
Crocidura flavescens	Greater Red Musk Shrew	LC	Wide habitat tolerance	High
Carnivora:				
Caracal caracal	Caracal	LC	Caracals tolerate arid regions, occur in semi-desert and karroid conditions	Low
Felis silvestris	African Wild Cat	LC	Wide habitat tolerance.	Low
Genetta genetta	Small-spotted genet	LC	Occur in open arid associations	High
Genetta tigrina	Large-spotted genet	LC	Fynbos and savanna particularly along riverine areas	High
Cynictis penicillata	Yellow Mongoose	LC	Semi-arid country on a sandy substrate	Low
Herpestes ichneumon	Large Grey Mongoose	LC	Associated with riparian conditions	Low
Herpestes pulverulentus	Cape Grey Mongoose	LC	Wide habitat tolerance	High
Atilax paludinosus	Marsh Mongoose	LC	Associated with well-watered terrain, living in close association with rivers, streams, marshes, etc.	High
Vulpes chama	Cape Fox	LC	Associated with open country, open grassland, grassland with scattered thickets and coastal or semi-desert scrub	Low
Canis mesomelas	Black-backed Jackal	LC	Wide habitat tolerance, more common in drier areas.	Low
Aonyx capensis	African Clawless Otter	LC	Predominantly aquatic and do not occur far from permanenet water	Low

Lutra maculicollis	Spotted-necked Otter	LC	Confined to larger rivers, lakes ans swamps	Low
Poecilogale albinucha	African Striped Weasel	LC	Primarily a savanna species that have an annual rainfall of more than 600 mm, although they have been recorded from drier areas.	High
Ictonyx striatus	Striped Polecat	LC	Widely distributed throughout the sub-region	High
Mellivora capensis	Ratel/Honey Badger	<mark>IUCN</mark> LC/SA RDB EN	Catholic habitat requirements	Low
SUIFORMES (Pigs):				
Potamochoerus Iarvatus	Bushpig	LC	Forest, thickets, riparian undercover, reed beds etc	Confirmed
Rumanantia (Antelo	pe):			
Tragelaphus scriptus	Bushbuck	LC	Riverine or other types or underbrush near water	High
Philantomba monticola	Blue Duiker	LC	Confined to forests, thickets and dense coastal bush.	Low
Sylvicapra grimmia	Common Duiker	LC	Presence of bushes is essential	Confirmed
Pelea capreolus	Grey Rhebok	LC	Associated with rocky hills, rocky mountainsides, mountain plateaux with good grass cover.	Low
Raphicerus campestris	Steenbok	LC	Inhabits open country,	Low
Raphicerus melanotis	Cape Grysbok	LC	Thick scrub bush, particularly along the lower levels of hills	Low

11 ANNEX 2. LIST OF REPTILES

List of reptiles which are likely to occur in the vicinity of Thembalethu. Habitat notes and distribution records are based on Branch (1998) and Alexander and Marais (2007), while conservation status is from the IUCN Red Lists 2013.

Scientific Name	Common Name	Distribution	Status	Habitat	Likelihood
Tortoises and Terra	pins:				
Geochelone pardalis	Leopard Tortoise	Widespread	Least Concern	Varied: not restricted to montane grassland, also occurring in fynbos, valley bushveld, and arid & mesic savannah	Low
Chersina angulata	Angulate Tortoise	Endemic	Least Concern	Sandy coastal regions, incl valley bushveld & coastal fynbos, scarcer in arid hinterland	High
Pelomedusa subrufa	Marsh Terrapin	Widespread	Least Concern	Slow-moving & still water, incl temporary pans	High
Snakes:					
Rhinotyphlops Ialandei	Delalande's Beaked Blind Snake	Endemic	Least Concern	Varied: semi-desert, coastal bush, fynbos & savannah	High
Rhinotyphlops nigricans	Black Thread Snake	Endemic		Fynbos, thicket, grassland and sananna	High
Lycodonomorphus rufulus	Common Water Snake	Endemic	Least Concern	Temperate distribution from the southwestern Cape	High
Lamprophis capensis	Brown House Snake	Widespread	Least Concern	Common in highveld grassland & arid karroid regions, but found everywhere & tolerant of urban sprawl	High
Lamprophis inornatus	Olive House Snake	Widespread	Least Concern	Moist savanna, lowland forest and fynbos	High
Lamprophis guttatus	Spotted Rock Snake	Endemic	Least Concern	Inland mnts of Cape & Cape fold mnts, extending into S.Namibia	High
Lycophidion capense	Common Wolf Snake	Widespread	Least Concern	Lowland forest and fynbos to moist savanna, grassland and karoo scrub	Moderate
Pseudaspis cana	Mole Snake	Widespread	Least Concern	Sandy scrubland in SW Cape, highveld grassland & mountainous & desert regions	High
Duberria lutrix	Common Slug Eater	Widespread	LC	Largely grassland but also moist savanna, lowland forest and fynbos	High
Amplorhinus multimaculatus	Many-spotted Snake	Widespread	Least Concern	Reed beds and riverside vegetation in fynbos	High
Prosymna sundevalli	Sundevall's Shovel- Snout	Endemic	Least Concern	Dry areas, incl savannah woodlands, highveld & karroid areas, entering valley bushved & fynbos in the Cape	High

Psammophylax rhombeatus	Spotted Or Rhombic Skaapsteker	Widespread	Least Concern	Highland grassveld & fynbos, entering karroid areas	High
Psammophis notostictus	Karoo Sand or Whip Snake	Widespread	Least Concern	Arid scrubland & karroid regions	High
Psammophis crucifer	Montane Grass Snake	Endemic	Least Concern	Highveld and montane grassland entering fynbos	High
Dasypeltis scabra	Common/Rhombic Egg Eater	Widespread	LC	Absent only from true desert & closed- canopy forest	High
Crotaphopeltis hotamboeia	Herald Snake	Widespread	Least Concern	Terrestrial but more common in wetlands	High
Dispholidus typus	Boomslang	Widespread	Least Concern	Widespread arboreal species	High
Homoroselaps lacteus	Spotted Harlequin Snake	Endemic	Least Concern	Deserted termite mounds or under rocks in fynbos, coastal scrub, sananna and grassland	High
Naja nivea	Cape Cobra	Widespread	Least Concern	Arid karroid regions, particularly along river courses, entering well drained open areas along the southern coast	High
Hemachatus haemachatus	Rinkhals	Endemic	LC	Grassland from the coast up to 2500 m	High
Bitis arietans	Puff Adder	Widespread	Least Concern	Absent only from desert & mnt tops	High
Bitis atropos	Berg Adder	Widespread	LC	Mountain fynbos to montane grassland, from sea level to 3000m	Moderate
Lizard and Skinks:					
Acontias meleagris	Cape Legless Skink	Endemic	Least Concern	Coastal & fynbos vegetation & richer soils associated with dr river courss & inland escarpment	High
Mabuya capensis	Cape Skink	Widespread	Least Concern	Very varied: arid karroid veld, moist coastal bush, montane grassland, etc	High
Mabuya homalocephala	Red-sided Skink	Widespread	Least Concern	coastal bush, fynbos and riverine vegetation	High
Pedioplanis lineoocellata	Spotted Sand Lizard	Endemic	Least Concern	Very varied: karroid veld, valley bushveld & arid & mesic savannah	High
Tropidosaura montana	Common Mountain Lizard	Widespread	Least Concern	Fynbos and montane grassland	Low
Gerrhosaurus flavigularis	Yellow-throated Plated Lizard	Widespread	Least Concern	Montane grassland, savanna, bushveld and low open coastal forest	High
Tetradactylus seps	Short-legged Seps	Widespread	Least Concern	Coastal forests or montain plateaus	High
Chmaesaura anguina	Cape Grass Lizard	Endemic	Least Concern	Grassy or fynbos covered slopes	High

Cordylus coeruleopunctatus	Blue-spotted Girdled Lizard	Narrow Endemic	Least Concern	Rock outcrops in fynbos and forest fringes	Low
Cordylus cordylus	Cape Girdled Lizard	Endemic	Least Concern	Diverse, coastal cliffs, rock plateaus in fynbos and montane grassland.	High
Pseudocordylus microlepidotus	Cape Crag Lizard	Endemic	Least Concern	Mountain plateaus & upper slopes in fynbos or montane grassland	Low
Agama atra	Southern Rock Agama	Endemic	Least Concern	Semi-desert to fynbos, from sea level to mountain tops	High
Chameleons:					
Bradypodion damaranum	Knysna Dwarf Chameleon	Endemic		Wet coastal forest	High
Geckos:					
Afrogecko porphyreus	Marbled Leaf-toed Gecko	Endemic	Least Concern	Coastal and montane fynbos	Low

12 ANNEX 3. LIST OF AMPHIBIANS

List of amphibians which are likely to occur in the vicinity of Thembalethu. Habitat notes and distribution records are based on Du Preez and Carruthers (2009), while conservation status is from the IUCN Red Lists 2013.

Scientific Name	Common Name	Status	Habitat	Distribution	Likelihood
Amietophrynus pardalis	Eastern Leopard Toad	Not Threatened	Thornveld and open savanna in the Eastern Cape	Endemic	Low
Amietophrynus rangeri	Raucous Toad	Not Threatened	Rivers and stream in grassland and fynbos	Endemic	Confirmed
Vandijkophrynus gariepensis	Karoo Toad	Not Threatened	Karoo Scrub	Widespread	Low
Vandijkophrynus angusticeps	Cape Sand Toad	Not Threatened	Temporary rain-filled depressions in sandy soils	Endemic	High
Hyperolius horstockii	Arum Lily Frog	Not Threatened	Large or small pans, dams. Vleis and slow-flowing streams in coastal fynbos	Endemic	Low
Hyperolius marmoratus	Painted Reed Frog	Not Threatened	Reeds and other vegetation around water in savanna, grassland and forest	Widespread	Low
Semnodactylus wealii	Rattling Frog	Not Threatened	Well vegetated areas around pans and vleis	Widespread	Low
Xenopus laevis	Common Platanna	Not Threatened	Any more or less permanent water	Widespread	High
Amietia fuscigula	Cape River Frog	Not Threatened	Large still bodies of water or permanent streams and rivers.	Widespread	Low
Cacosternum nanum	Bronze Caco	Not Threatened	Breeds in small ponds, dams, vleis, streams, roadside pools or flooded grassland	Endemic	Low
Strongylopus bonaespei	Banded Stream Frog	Not Threatened	Mountain ranges of the Western Cape	Endemic	Low
Strongylopus fasciatus	Striped Stream Frog	Not Threatened	Open grassy areas near dams, ponds, or streams	Widespread	Low
Strongylopus grayii	Clicking Stream Frog	Not Threatened	Winter and summer rainfall areas in the fynbos, Succulent and Nama Karoo	Widespread	Low
Tomopterna delalandii	Cape Sand Frog	Not Threatened	Lowlands in fynbos and Succulent Karoo	Endemic	High
Tomopterna tandyi	Tandy's Sand Frog	Not Threatened	Nama karoo grassland and savanna	Widespread	Low

13 ANNEX 4. LIST OF PLANTS

List of plants which are known to occur in the vicinity of Thembalethu according to the SIBIS database, including their status according to the Red List of South African Plants (2013).

Family	Species	IUCN Status	Family	Species	IUCN Status
ACANTHACEAE	Barleria pungens	LC	ACANTHACEAE	Hypoestes aristata var. aristata	LC
ACANTHACEAE	Hypoestes aristata var. thiniorum	LC	AIZOACEAE	Tetragonia decumbens	LC
AIZOACEAE	Tetragonia fruticosa	LC	AIZOACEAE	Tetragonia spicata	LC
AIZOACEAE	Tetragonia virgata	LC	ANACARDIACEAE	Searsia crenata	LC
ANACARDIACEAE	Searsia glauca	LC	ANEMIACEAE	Mohria caffrorum	LC
ANTHERICACEAE	Chlorophytum cooperi	LC	APIACEAE	Berula erecta subsp. thunbergii	LC
APIACEAE	Centella asiatica	LC	APIACEAE	Centella virgata var. virgata	LC
APIACEAE	Heteromorpha arborescens var. arborescens	LC	APIACEAE	Sonderina hispida	LC
APOCYNACEAE	Acokanthera oppositifolia	LC	APOCYNACEAE	Astephanus triflorus	LC
APOCYNACEAE	Carissa bispinosa	LC	APOCYNACEAE	Cynanchum ellipticum	LC
APOCYNACEAE	Cynanchum obtusifolium	LC	APOCYNACEAE	Sarcostemma viminale subsp. viminale	LC
APOCYNACEAE	Tylophora cordata	LC	ARALIACEAE	Cussonia thyrsiflora	LC
ASPARAGACEAE	Asparagus aethiopicus	LC	ASPARAGACEAE	Asparagus falcatus	LC
ASPARAGACEAE	Asparagus volubilis	LC	ASPHODELACEAE	Aloe arborescens	LC
ASPHODELACEAE	Bulbine lagopus	LC	ASPLENIACEAE	Asplenium adiantum- nigrum var. adiantum- nigrum	LC
ASPLENIACEAE	Asplenium aethiopicum	LC	ASPLENIACEAE	Asplenium rutifolium	LC
ASTERACEAE	Cineraria lobata subsp. lobata	Declining	ASTERACEAE	Arctotheca prostrata	LC
ASTERACEAE	Athanasia juncea	LC	ASTERACEAE	Athanasia microcephala	LC
ASTERACEAE	Athanasia trifurcata	LC	ASTERACEAE	Athrixia capensis	LC
ASTERACEAE	Berkheya armata	LC	ASTERACEAE	Chrysanthemoides monilifera subsp. canescens	LC
ASTERACEAE	Chrysanthemoides monilifera subsp. pisifera	LC	ASTERACEAE	Cineraria geifolia	LC
ASTERACEAE	Conyza scabrida	LC	ASTERACEAE	Corymbium glabrum var. glabrum	LC
ASTERACEAE	Cotula coronopifolia	LC	ASTERACEAE	Cotula nigellifolia var. nigellifolia	LC
ASTERACEAE	Cullumia aculeata var. aculeata	LC	ASTERACEAE	Didelta carnosa var. tomentosa	LC
ASTERACEAE	Dimorphotheca fruticosa	LC	ASTERACEAE	Disparago kraussii	LC
ASTERACEAE	Eriocephalus africanus var.	LC	ASTERACEAE	Felicia aethiopica subsp.	LC

	africanus			ecklonis	
ASTERACEAE	Felicia amoena subsp. latifolia	LC	ASTERACEAE	Felicia filifolia subsp. bodkinii	LC
ASTERACEAE	Gazania jurineifolia subsp. scabra	LC	ASTERACEAE	Gazania rigens var. Ieucolaena	LC
ASTERACEAE	Gazania rigens var. uniflora	LC	ASTERACEAE	Gerbera ambigua	LC
ASTERACEAE	Gerbera cordata	LC	ASTERACEAE	Gerbera piloselloides	LC
ASTERACEAE	Gerbera serrata	LC	ASTERACEAE	Gerbera tomentosa	LC
ASTERACEAE	Helichrysum anomalum	LC	ASTERACEAE	Helichrysum asperum var. glabrum	LC
ASTERACEAE	Helichrysum cymosum subsp. cymosum	LC	ASTERACEAE	Helichrysum felinum	LC
ASTERACEAE	Helichrysum patulum	LC	ASTERACEAE	Helichrysum petiolare	LC
ASTERACEAE	Helichrysum spiralepis	LC	ASTERACEAE	Helichrysum teretifolium	LC
ASTERACEAE	Metalasia acuta	LC	ASTERACEAE	Metalasia densa	LC
ASTERACEAE	Metalasia muricata	LC	ASTERACEAE	Metalasia pungens	LC
ASTERACEAE	Oedera capensis	LC	ASTERACEAE	Oedera imbricata	LC
ASTERACEAE	Oldenburgia paradoxa	LC	ASTERACEAE	Plecostachys polifolia	LC
ASTERACEAE	Plecostachys serpyllifolia	LC	ASTERACEAE	Printzia polifolia	LC
ASTERACEAE	Pseudognaphalium undulatum	LC	ASTERACEAE	Relhania calycina subsp. apiculata	LC
ASTERACEAE	Relhania calycina subsp. calycina	LC	ASTERACEAE	Relhania pungens subsp. pungens	LC
ASTERACEAE	Senecio angulatus	LC	ASTERACEAE	Senecio burchellii	LC
ASTERACEAE	Senecio crenatus	LC	ASTERACEAE	Senecio deltoideus	LC
ASTERACEAE	Senecio ilicifolius	LC	ASTERACEAE	Senecio oxyodontus	LC
ASTERACEAE	Senecio pterophorus	LC	ASTERACEAE	Seriphium plumosum	LC
ASTERACEAE	Stoebe alopecuroides	LC	ASTERACEAE	Stoebe microphylla	LC
ASTERACEAE	Syncarpha paniculata	LC	ASTERACEAE	Tarchonanthus camphoratus	LC
ASTERACEAE	Tarchonanthus littoralis	LC	ASTERACEAE	Ursinia chrysanthemoides	LC
ASTERACEAE	Ursinia heterodonta	LC	BRASSICACEAE	Heliophila subulata	LC
BRASSICACEAE	Lepidium africanum subsp. africanum	LC	BUDDLEJACEAE	Buddleja salviifolia	LC
CAMPANULACEAE	Wahlenbergia desmantha	LC	CAMPANULACEAE	Wahlenbergia uitenhagensis var. debilis	LC
CAPPARACEAE	Capparis sepiaria var. citrifolia	LC	CAPPARACEAE	Maerua racemulosa	LC
CARYOPHYLLACEAE	Pollichia campestris	LC	CARYOPHYLLACEAE	Silene eckloniana	LC
CARYOPHYLLACEAE	Silene undulata	LC	CELASTRACEAE	Elaeodendron croceum	Declining
CELASTRACEAE	Cassine peragua subsp. peragua	LC	CELASTRACEAE	Gymnosporia harveyana subsp. harveyana	LC
CELASTRACEAE	Lauridia tetragona	LC	CELASTRACEAE	Maytenus procumbens	LC
	Mystroxylon aethiopicum			Pterocelastrus	_
CELASTRACEAE	subsp. aethiopicum	LC	CELASTRACEAE	tricuspidatus	LC

CHENOPODIACEAE	Atriplex semibaccata var. appendiculata	LC	CHENOPODIACEAE	Atriplex suberecta	LC
CHENOPODIACEAE	Bassia diffusa	LC	CHENOPODIACEAE	Exomis microphylla var. axyrioides	LC
CHENOPODIACEAE	Sarcocornia natalensis var. natalensis	LC	COLCHICACEAE	Ornithoglossum vulgare	LC
COMMELINACEAE	Commelina africana var. africana	LC	CONVOLVULACEAE	Falkia repens	LC
CRASSULACEAE	Adromischus caryophyllaceus	LC	CRASSULACEAE	Cotyledon velutina	LC
CRASSULACEAE	Crassula atropurpurea var. atropurpurea	LC	CRASSULACEAE	Crassula biplanata	LC
CRASSULACEAE	Crassula cultrata	LC	CRASSULACEAE	Crassula lactea	LC
CRASSULACEAE	Crassula macowaniana	LC	CRASSULACEAE	Crassula nudicaulis var. nudicaulis	LC
CRASSULACEAE	Crassula orbicularis	LC	CRASSULACEAE	Crassula perforata subsp. perforata	LC
CRASSULACEAE	Crassula rubricaulis	LC	CRASSULACEAE	Crassula rupestris subsp. rupestris	LC
CRASSULACEAE	Crassula southii subsp. sphaerocephala	LC	CRASSULACEAE	Crassula subulata var. fastigiata	LC
CRASSULACEAE	Crassula tetragona subsp. robusta	LC	CRASSULACEAE	Crassula tetragona subsp. rudis	LC
CRASSULACEAE	Crassula decumbens var. brachyphylla	NT	CUCURBITACEAE	Kedrostis nana var. nana	LC
CYPERACEAE	Bulbostylis humilis	LC	CYPERACEAE	Carex glomerabilis	LC
CYPERACEAE	Cyperus congestus	LC	CYPERACEAE	Cyperus thunbergii	LC
CYPERACEAE	Ficinia gracilis	LC	CYPERACEAE	Ficinia laciniata	LC
CYPERACEAE	Ficinia lateralis	LC	CYPERACEAE	Ficinia nigrescens	LC
CYPERACEAE	Ficinia repens	LC	CYPERACEAE	Ficinia tristachya	LC
CYPERACEAE	Isolepis cernua var. cernua	LC	CYPERACEAE	Isolepis prolifera	LC
CYPERACEAE	Isolepis tenuissima	LC	CYPERACEAE	Pycreus polystachyos var. polystachyos	LC
CYPERACEAE	Schoenoxiphium sparteum	LC	CYPERACEAE	Tetraria bolusii	LC
CYPERACEAE	Tetraria cuspidata var. cuspidata	LC	CYPERACEAE	Tetraria microstachys	LC
CYPERACEAE	Tetraria robusta	LC	CYTINACEAE	Cytinus sanguineus	LC
EBENACEAE	Diospyros dichrophylla	LC	EBENACEAE	Diospyros lycioides subsp. lycioides	LC
EBENACEAE	Euclea tomentosa	LC	EBENACEAE	Euclea undulata	LC
ERICACEAE	Erica axillaris	LC	ERICACEAE	Erica canaliculata	LC
ERICACEAE	Erica cerinthoides var. cerinthoides	LC	ERICACEAE	Erica copiosa var. copiosa	LC
ERICACEAE	Erica curviflora	LC	ERICACEAE	Erica densifolia	LC
ERICACEAE	Erica discolor var. discolor	LC	ERICACEAE	Erica ericoides	LC
ERICACEAE	Erica formosa	LC	ERICACEAE	Erica glandulosa subsp. glandulosa	LC
ERICACEAE	Erica gracilis	LC	ERICACEAE	Erica hispidula var. hispidula	LC

EDICACEAE	Erica imbricata	10	EDICACEAE	Frica onulanta	10
ERICACEAE	Erica imbricata	LC	ERICACEAE	Erica opulenta	LC
ERICACEAE	Erica peltata	LC	ERICACEAE	Erica quadrangularis	LC
ERICACEAE	Erica scabriuscula	LC	ERICACEAE	Erica sessiliflora	LC
ERICACEAE	Erica sparsa var. sparsa	LC	ERICACEAE	Erica speciosa	LC
ERICACEAE	Erica triceps	LC	ERICACEAE	Erica uberiflora	LC
ERICACEAE	Erica glandulosa subsp. fourcadei	<mark>VU</mark>	ERIOSPERMACEAE	Eriospermum cordiforme	LC
EUPHORBIACEAE	Adenocline acuta	LC	EUPHORBIACEAE	Clutia laxa	LC
EUPHORBIACEAE	Clutia pulchella var. franksiae	LC	EUPHORBIACEAE	Clutia pulchella var. pulchella	LC
EUPHORBIACEAE	Euphorbia heptagona var. heptagona	LC	EUPHORBIACEAE	Euphorbia kraussiana var. erubescens	LC
FABACEAE	Amphithalea fourcadei	LC	FABACEAE	Aspalathus alopecurus	LC
FABACEAE	Aspalathus asparagoides subsp. asparagoides	LC	FABACEAE	Aspalathus asparagoides subsp. rubro-fusca	LC
FABACEAE	Aspalathus cerrhantha	LC	FABACEAE	Aspalathus ciliaris	LC
FABACEAE	Aspalathus divaricata subsp. divaricata	LC	FABACEAE	Aspalathus florifera	LC
FABACEAE	Aspalathus hirta subsp. hirta	LC	FABACEAE	Aspalathus kougaensis	LC
FABACEAE	Aspalathus laricifolia subsp. Iaricifolia	LC	FABACEAE	Aspalathus opaca subsp. pappeana	LC
FABACEAE	Dipogon lignosus	LC	FABACEAE	Hypocalyptus oxalidifolius	LC
FABACEAE	Indigofera foliosa	LC	FABACEAE	Indigofera heterophylla	LC
FABACEAE	Indigofera procumbens	LC	FABACEAE	Indigofera stricta	LC
FABACEAE	Lotononis umbellata	LC	FABACEAE	Otholobium sericeum	LC
FABACEAE	Podalyria burchellii	LC	FABACEAE	Psoralea pinnata var. pinnata	LC
FABACEAE	Psoralea triflora	LC	FABACEAE	Rhynchosia capensis	LC
FABACEAE	Rhynchosia caribaea	LC	FABACEAE	Rhynchosia totta var. totta	LC
FABACEAE	Tephrosia capensis var. acutifolia	LC	FABACEAE	Virgilia divaricata	LC
FABACEAE	Virgilia oroboides subsp. oroboides	LC			
GENTIANACEAE	Chironia baccifera	LC	GENTIANACEAE	Chironia melampyrifolia	LC
GERANIACEAE	Geranium incanum var. incanum	LC	GERANIACEAE	Monsonia emarginata	LC
GERANIACEAE	Pelargonium candicans	LC	GERANIACEAE	Pelargonium capitatum	LC
GERANIACEAE	Pelargonium caucalifolium subsp. convolvulifolium	LC	GERANIACEAE	Pelargonium fruticosum	LC
GERANIACEAE	Pelargonium longicaule var. longicaule	LC	GERANIACEAE	Pelargonium peltatum	LC
GERANIACEAE	Pelargonium triste	LC	GERANIACEAE	Pelargonium zonale	LC
HAEMODORACEAE	Dilatris ixioides	LC	HYACINTHACEAE	Lachenalia bulbifera	LC
HYACINTHACEAE	Lachenalia rubida var. rubida	LC	HYACINTHACEAE	Ornithogalum dubium	LC
HYACINTHACEAE	Ornithogalum Iongibracteatum	LC	HYPOXIDACEAE	Spiloxene flaccida	LC

IRIDACEAE	Apodytes dimidiata subsp. dimidiata	LC	IRIDACEAE	Gladiolus fourcadei	CR
	Babiana fourcadei	LC	IRIDACEAE	Babiana patersoniae	LC
IRIDACEAE	Bobartia aphylla	LC	IRIDACEAE	Bobartia robusta	LC
IRIDACEAE	Chasmanthe aethiopica	LC	IRIDACEAE	Dietes iridioides	LC
IRIDACEAE	Freesia alba	LC	IRIDACEAE	Gladiolus carneus	LC
IRIDACEAE	Gladiolus cunonius	LC	IRIDACEAE	Gladiolus grandiflorus	LC
IRIDACEAE	Gladiolus gueinzii	LC	IRIDACEAE	Gladiolus liliaceus	LC
IRIDACEAE	Hesperantha falcata	LC	IRIDACEAE	Ixia orientalis	LC
IRIDACEAE	Lapeirousia anceps	LC	IRIDACEAE	Melasphaerula ramosa	LC
IRIDACEAE	Micranthus alopecuroides	LC	IRIDACEAE	Moraea reticulata	LC
IRIDACEAE	Romulea atrandra var. Iewisiae	LC	IRIDACEAE	Tritoniopsis antholyza	LC
IRIDACEAE	Tritoniopsis caffra	LC	IRIDACEAE	Watsonia laccata	LC
JUNCACEAE	Juncus acutus subsp. leopoldii	LC	JUNCACEAE	Juncus capensis	LC
JUNCACEAE	Juncus dregeanus subsp. dregeanus	LC	JUNCAGINACEAE	Triglochin striata	LC
LAMIACEAE	Stachys aethiopica	LC	LAMIACEAE	Stachys graciliflora	LC
LAURACEAE	Ocotea bullata	EN	LAURACEAE	Cassytha ciliolata	LC
LOBELIACEAE	Lobelia coronopifolia	LC	LOBELIACEAE	Lobelia erinus	LC
LOBELIACEAE	Lobelia patula	LC	LOBELIACEAE	Monopsis unidentata subsp. unidentata	LC
MALVACEAE	Anisodontea scabrosa	LC	MALVACEAE	Grewia occidentalis var. occidentalis	LC
MALVACEAE	Hermannia althaeifolia	LC	MALVACEAE	Hermannia angularis	LC
MALVACEAE	Hermannia holosericea	LC	MALVACEAE	Hermannia hyssopifolia	LC
MALVACEAE	Hermannia lavandulifolia	LC	MALVACEAE	Hermannia salviifolia var. salviifolia	LC
MALVACEAE	Hermannia velutina	LC	MALVACEAE	Hibiscus aethiopicus var. aethiopicus	LC
MALVACEAE	Hibiscus aethiopicus var. ovatus	LC	MALVACEAE	Sida ternata	LC
	Lampranthus conspicuus	DDT	MESEMBRYANTHEMACEAE	Lampranthus deflexus	DDT
MESEMBRYANTHEMACEAE					
	Lampranthus dependens	DDT	MESEMBRYANTHEMACEAE	Lampranthus prominulus	DDT
MESEMBRYANTHEMACEAE	Lampranthus dependens Acrodon bellidiflorus		MESEMBRYANTHEMACEAE MESEMBRYANTHEMACEAE	Lampranthus prominulus Aptenia cordifolia	
MESEMBRYANTHEMACEAE MESEMBRYANTHEMACEAE	· · · · · · · · · · · · · · · · · · ·	DDT		· · · · · · · · · · · · · · · · · · ·	DDT
MESEMBRYANTHEMACEAE MESEMBRYANTHEMACEAE MESEMBRYANTHEMACEAE	Acrodon bellidiflorus	DDT LC	MESEMBRYANTHEMACEAE	Aptenia cordifolia	DDT LC
MESEMBRYANTHEMACEAE MESEMBRYANTHEMACEAE MESEMBRYANTHEMACEAE MESEMBRYANTHEMACEAE	Acrodon bellidiflorus Aptenia lancifolia Carpobrotus edulis subsp.	DDT LC LC	MESEMBRYANTHEMACEAE MESEMBRYANTHEMACEAE	Aptenia cordifolia Carpobrotus deliciosus	DDT LC LC
MESEMBRYANTHEMACEAE MESEMBRYANTHEMACEAE MESEMBRYANTHEMACEAE MESEMBRYANTHEMACEAE MESEMBRYANTHEMACEAE MESEMBRYANTHEMACEAE MESEMBRYANTHEMACEAE	Acrodon bellidiflorus Aptenia lancifolia Carpobrotus edulis subsp. edulis	DDT LC LC	MESEMBRYANTHEMACEAE MESEMBRYANTHEMACEAE MESEMBRYANTHEMACEAE	Aptenia cordifolia Carpobrotus deliciosus Delosperma inconspicuum Drosanthemum	DDT LC LC LC
MESEMBRYANTHEMACEAE MESEMBRYANTHEMACEAE MESEMBRYANTHEMACEAE MESEMBRYANTHEMACEAE MESEMBRYANTHEMACEAE	Acrodon bellidiflorus Aptenia lancifolia Carpobrotus edulis subsp. edulis Delosperma multiflorum	LC LC LC	MESEMBRYANTHEMACEAE MESEMBRYANTHEMACEAE MESEMBRYANTHEMACEAE MESEMBRYANTHEMACEAE	Aptenia cordifolia Carpobrotus deliciosus Delosperma inconspicuum Drosanthemum brevifolium	LC LC LC
MESEMBRYANTHEMACEAE MESEMBRYANTHEMACEAE MESEMBRYANTHEMACEAE MESEMBRYANTHEMACEAE MESEMBRYANTHEMACEAE MESEMBRYANTHEMACEAE	Acrodon bellidiflorus Aptenia lancifolia Carpobrotus edulis subsp. edulis Delosperma multiflorum Lampranthus stayneri	LC LC LC LC	MESEMBRYANTHEMACEAE MESEMBRYANTHEMACEAE MESEMBRYANTHEMACEAE MESEMBRYANTHEMACEAE MESEMBRYANTHEMACEAE	Aptenia cordifolia Carpobrotus deliciosus Delosperma inconspicuum Drosanthemum brevifolium Lampranthus stipulaceus Cephalophyllum	LC LC LC LC
MESEMBRYANTHEMACEAE MESEMBRYANTHEMACEAE MESEMBRYANTHEMACEAE MESEMBRYANTHEMACEAE MESEMBRYANTHEMACEAE MESEMBRYANTHEMACEAE MESEMBRYANTHEMACEAE	Acrodon bellidiflorus Aptenia lancifolia Carpobrotus edulis subsp. edulis Delosperma multiflorum Lampranthus stayneri Mesembryanthemum aitonis	LC LC LC LC LC	MESEMBRYANTHEMACEAE MESEMBRYANTHEMACEAE MESEMBRYANTHEMACEAE MESEMBRYANTHEMACEAE MESEMBRYANTHEMACEAE MESEMBRYANTHEMACEAE	Aptenia cordifolia Carpobrotus deliciosus Delosperma inconspicuum Drosanthemum brevifolium Lampranthus stipulaceus Cephalophyllum diversiphyllum	LC LC LC LC LC LC LC

OLEACEAE	Chionanthus foveolatus subsp. foveolatus	LC	OLEACEAE	Olea capensis subsp. capensis	LC
OLEACEAE	Olea exasperata	LC	OLINIACEAE	Olinia ventosa	LC
ORCHIDACEAE	Ceratandra grandiflora	LC	ORCHIDACEAE	Disa hians	LC
ORCHIDACEAE	Disa sagittalis	LC	ORCHIDACEAE	Disperis capensis var. capensis	LC
ORCHIDACEAE	Holothrix burchellii	LC	ORCHIDACEAE	Holothrix parviflora	LC
ORCHIDACEAE	Satyrium outeniquense	LC	ORCHIDACEAE	Satyrium rupestre	LC
ORCHIDACEAE	Satyrium stenopetalum subsp. stenopetalum	LC	OROBANCHACEAE	Cycnium tubulosum subsp. tubulosum	LC
OROBANCHACEAE	Graderia scabra	LC	OXALIDACEAE	Oxalis incarnata	LC
OXALIDACEAE	Oxalis polyphylla var. polyphylla	LC	PHYLLANTHACEAE	Lachnostylis hirta	LC
PITTOSPORACEAE	Pittosporum viridiflorum	LC	PLANTAGINACEAE	Plantago crassifolia var. crassifolia	LC
PLANTAGINACEAE	Plantago lanceolata	LC	PLUMBAGINACEAE	Limonium scabrum var. avenaceum	LC
PLUMBAGINACEAE	Limonium scabrum var. scabrum	LC	POACEAE	Aristida junciformis subsp. galpinii	LC
POACEAE	Brachiaria serrata	LC	POACEAE	Brachypodium flexum	LC
POACEAE	Cynodon dactylon	LC	POACEAE	Ehrharta calycina	LC
POACEAE	Ehrharta capensis	LC	POACEAE	Ehrharta erecta var. erecta	LC
POACEAE	Eleusine coracana subsp. africana	LC	POACEAE	Eragrostis capensis	LC
POACEAE	Eragrostis curvula	LC	POACEAE	Eragrostis plana	LC
POACEAE	Heteropogon contortus	LC	POACEAE	Hyparrhenia hirta	LC
POACEAE	Hyparrhenia poecilotricha	LC	POACEAE	Panicum deustum	LC
POACEAE	Paspalum distichum	LC	POACEAE	Pennisetum thunbergii	LC
POACEAE	Setaria sphacelata var. sphacelata	LC	POACEAE	Sporobolus africanus	LC
POACEAE	Sporobolus virginicus	LC	POACEAE	Stenotaphrum secundatum	LC
POACEAE	Stipa dregeana var. elongata	LC	POACEAE	Themeda triandra	LC
POACEAE	Tribolium uniolae	LC	POACEAE	Triraphis andropogonoides	LC
POACEAE	Tristachya leucothrix	LC	PODOCARPACEAE	Podocarpus falcatus	LC
POLYGALACEAE	Muraltia ericoides	LC	POLYGALACEAE	Muraltia pungens	LC
POLYGALACEAE	Polygala bracteolata	LC	POLYGALACEAE	Polygala ericaefolia	LC
POLYGALACEAE	Polygala fruticosa	LC	POLYGALACEAE	Polygala leptophylla var. leptophylla	LC
POLYGALACEAE	Polygala levynsiana	LC	POLYGALACEAE	Polygala myrtifolia var. myrtifolia	LC
POLYGALACEAE	Polygala umbellata	LC	POLYGONACEAE	Persicaria attenuata subsp. africana	LC
POLYGONACEAE	Rumex sagittatus	LC	PROTEACEAE	Leucospermum formosum	EN
PROTEACEAE	Leucospermum glabrum	EN	PROTEACEAE	Aulax cancellata	LC
PROTEACEAE	Leucadendron eucalyptifolium	LC	PROTEACEAE	Leucadendron laureolum	LC

PROTEACEAE	Leucadendron salignum	LC	PROTEACEAE	Leucospermum cuneiforme	LC
PROTEACEAE	Protea eximia	LC	PROTEACEAE	Protea mundii	LC
PROTEACEAE	Protea neriifolia	LC	PROTEACEAE	Protea repens	LC
PROTEACEAE	Protea speciosa	LC	PROTEACEAE	Leucospermum praecox	<mark>VU</mark>
PTERIDACEAE	Adiantum capillus-veneris	LC	PTERIDACEAE	Cheilanthes viridis var. viridis	LC
RANUNCULACEAE	Knowltonia vesicatoria subsp. grossa	LC	RANUNCULACEAE	Knowltonia vesicatoria subsp. vesicatoria	LC
RESTIONACEAE	Calopsis burchellii	LC	RESTIONACEAE	Elegia equisetacea	LC
RESTIONACEAE	Hypodiscus willdenowia	LC	RESTIONACEAE	Ischyrolepis capensis	LC
RESTIONACEAE	Restio triticeus	LC	RESTIONACEAE	Thamnochortus cinereus	LC
RESTIONACEAE	Thamnochortus glaber	LC	RHAMNACEAE	Phylica axillaris var. axillaris	LC
RHAMNACEAE	Phylica axillaris var. maritima	LC	RHAMNACEAE	Phylica confusa	LC
RHAMNACEAE	Phylica propinqua	LC	RHAMNACEAE	Phylica rubra	LC
RHAMNACEAE	Phylica willdenowiana	LC	RHAMNACEAE	Scutia myrtina	LC
ROSACEAE	Cliffortia falcata	LC	ROSACEAE	Cliffortia glauca	LC
ROSACEAE	Cliffortia ilicifolia var. ilicifolia	LC	ROSACEAE	Cliffortia linearifolia	LC
ROSACEAE	Cliffortia serpyllifolia	LC	ROSACEAE	Cliffortia strobilifera	LC
RUBIACEAE	Anthospermum aethiopicum	LC	RUBIACEAE	Anthospermum prostratum	LC
RUBIACEAE	Galopina circaeoides	LC	RUTACEAE	Euchaetis albertiniana	EN
RUTACEAE	Agathosma apiculata	LC	RUTACEAE	Agathosma capensis	LC
RUTACEAE	Agathosma elegans	LC	RUTACEAE	Agathosma ovata	LC
RUTACEAE	Clausena anisata var. anisata	LC	RUTACEAE	Euchaetis burchellii	LC
RUTACEAE	Vepris lanceolata	LC	SALICACEAE	Dovyalis rhamnoides	LC
SALICACEAE	Scolopia zeyheri	LC	SALICACEAE	Trimeria grandifolia subsp. grandifolia	LC
SANTALACEAE	Thesium lisae-mariae	DDT	SANTALACEAE	Thesium sertulariastrum	DDT
SANTALACEAE	Osyris compressa	LC	SANTALACEAE	Thesium nigromontanum	LC
SANTALACEAE	Thesium phyllostachyum	LC	SANTALACEAE	Thesium virgatum	LC
SAPOTACEAE	Sideroxylon inerme subsp. inerme	LC	SCHIZAEACEAE	Schizaea pectinata	LC
SCROPHULARIACEAE	Chaenostoma caeruleum	LC	SCROPHULARIACEAE	Chaenostoma integrifolium	LC
SCROPHULARIACEAE	Jamesbrittenia tenuifolia	LC	SCROPHULARIACEAE	Phyllopodium rustii	LC
SCROPHULARIACEAE	Selago glomerata	LC	SCROPHULARIACEAE	Selago luxurians	LC
SCROPHULARIACEAE	Selago luxurians	LC	SOLANACEAE	Solanum africanum	LC
SOLANACEAE	Solanum africanum	LC	SOLANACEAE	Solanum rigescens	LC
SOLANACEAE	Solanum rigescens	LC	SOLANACEAE	Solanum sodomaeodes	LC
SOLANACEAE	Solanum sodomaeodes	LC	THEOPHRASTACEAE	Withania somnifera	LC
SOLANACEAE	Withania somnifera	LC	THEOPHRASTACEAE	Samolus porosus	LC
THEOPHRASTACEAE	Samolus porosus	LC	THYMELAEACEAE	Samolus valerandi	LC
THEOPHRASTACEAE	Samolus valerandi	LC	THYMELAEACEAE	Lachnaea diosmoides	LC

THYMELAEACEAE	Lachnaea diosmoides	LC	THYMELAEACEAE	Passerina corymbosa	LC
THYMELAEACEAE	Passerina corymbosa	LC	THYMELAEACEAE	Passerina montivaga	LC
THYMELAEACEAE	Passerina montivaga	LC	THYMELAEACEAE	Passerina obtusifolia	LC
THYMELAEACEAE	Passerina obtusifolia	LC	THYMELAEACEAE	Struthiola parviflora	LC
THYMELAEACEAE	Struthiola parviflora	LC	VITACEAE	Struthiola striata	LC
THYMELAEACEAE	Struthiola striata	LC	ZYGOPHYLLACEAE	Rhoicissus digitata	LC
VITACEAE	Rhoicissus digitata	LC		Zygophyllum morgsana	LC
ZYGOPHYLLACEAE	Zygophyllum morgsana	LC			