





#### **Enfield Sports Village** Creating A New Active Community

August 2020





#### **ENFIELD PLAYING FIELDS** AERIAL VIEW FROM NORTHWEST CORNER



# **ACTIVE DESIGN**

#### **ACTIVE DESIGN**

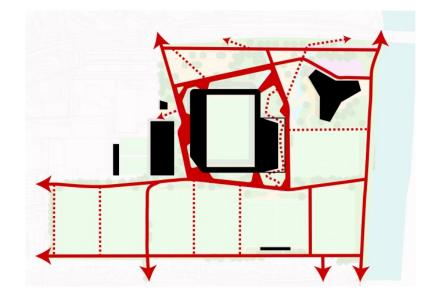


#### **ACTIVE DESIGN – CREATING ACTIVE COMMUNITIES**



#### **EXAMPLE - SPORTS PARK, HELMOND** MASTERPLAN

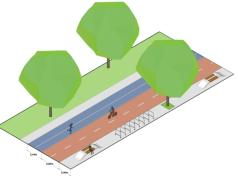






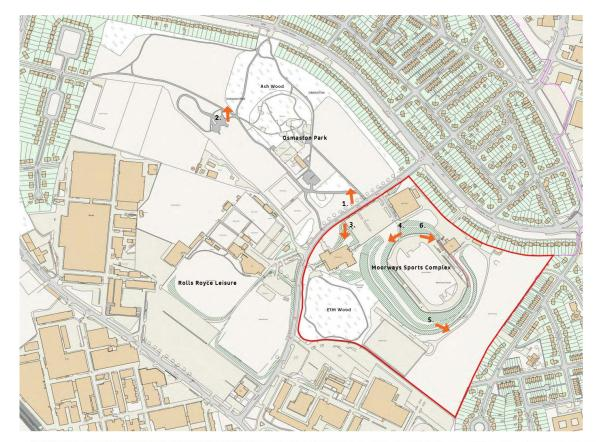
#### **EXAMPLE - SPORTS PARK, HELMOND** CONCEPT PRECEDENTS

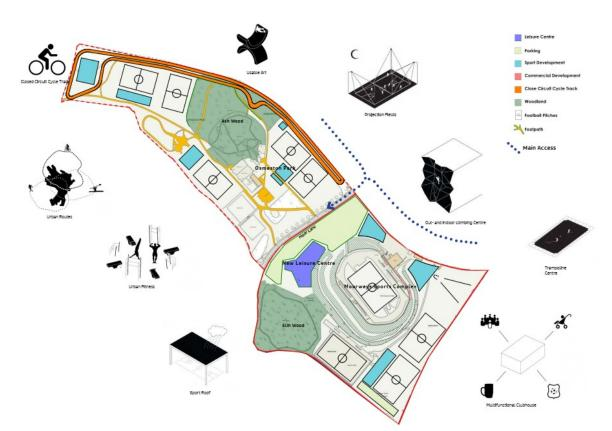






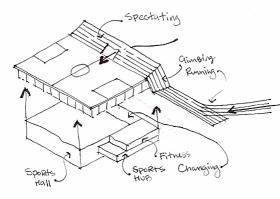
#### **EXAMPLE - DERBY SPORTS** MASTERPLAN





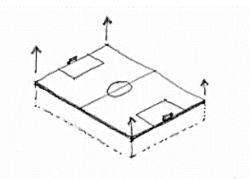


#### **EXAMPLE - DERBY SPORTS MASTERPLAN** SPORTS PAVILION

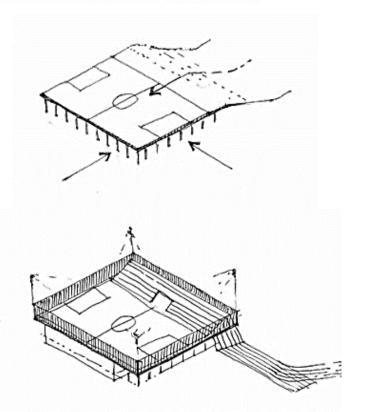












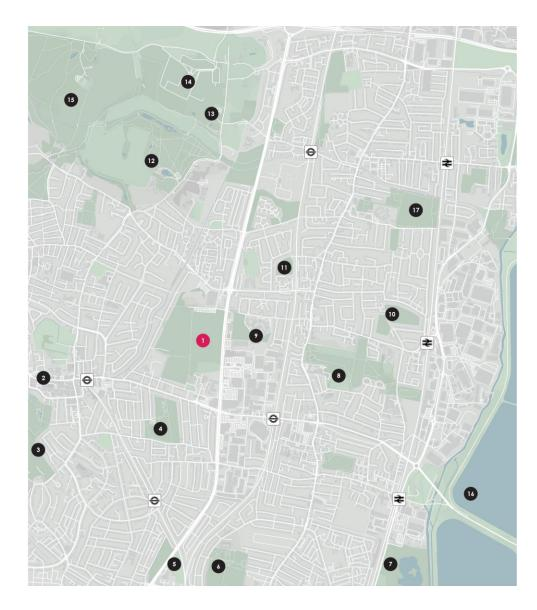
#### **EXAMPLE - UNIVERSITY OF EDINBURGH SPORTS MASTERPLAN** VISION



- New Site wide trim trat 2 south in circumference
  New Main Pavilion building including: team change, official change, strength and conditioning gym, club rooms and club lounges
  New 8 court sports hall

# SITE ANALYSIS

#### SITE ANALYSIS CONTEXT



- 1. Enfield Playing Fields
- 2. Enfield Town Centre
- 3. Enfield Park
- 4. Bush Hill Park
- 5. Power League Enfield
- 6. Jubilee Park
- 7. Lee Valley Leisure Complex
- 8. The College of Haringey, Enfield and North East London

- 9. Bishop Stopford's School/ Suffolks Primary School
- 10. Brimsdown Sports & Social Club
- 11. Enfield Rangers YFC
- 12. Forty Hall Country Park
- 13. Lee Valley Regional Park Authority (Myddelton House)
- 14. Tottenham Hotspur Football Club Training Ground
- 15. Whitewebbs Park & Golf Course
- 16. King George's & William Girling Reservoir
- 17. Albany Park



### **SITE ANALYSIS** CURRENT USE



- 1. Southbury Leisure Centre
- 2. Kingsmead School
  - 2a. Kingsmead School 2/3G Football/ Hockey pitches
- 3. Enfield Playing Field
  - (33 Football Pitches & 8 Rugby Pitches)
  - 3a. Changing Pavilion
  - 3b. Baseball Diamond
  - 3c. 3G Football Pitch
  - 3d. Rugby pitches Inc. floodlit pitch
- 4. Queen Elizabeth Stadium
- 5. Enfield Town FC/ Enfield and Haringey Athletic Club
- 6. Enfield Ignatians Rugby Club
- 7. David Lloyd Fitness & Tennis Centre
- 8. Ellenborough Table Tennis Club
- 9. Bush Hill Park
  - 9a. Basketball / Tennis Courts
  - 9b. Bowling Greens
- 10. Bishop Stopford's School/ Suffolks Primary School
- 11. Pure Gym





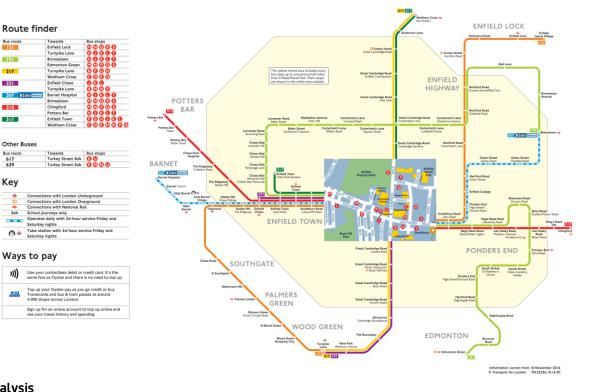




#### SITE ANALYSIS ACCESS & CONNECTIVITY



#### **Buses from Enfield Retail Park**



#### Analysis

Bus rou

317

Bus rout 617 629

Key

Sch

----

(®) 🗢

)))

**0** 

- Current vehicular access poor
- No direct access from A10
- Donkey Lane/ Caterhatch Lane / A10 junction congested
- Ladysmith Road and Sketty Road residential streets
- Reasonable public transport access to South
- Buses connect many parts of Borough

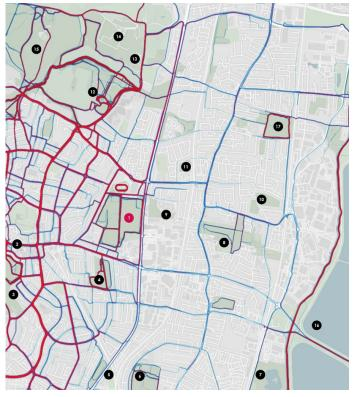
# **SITE ANALYSIS** ACCESS & CONNECTIVITY



Analysis- Activity Heat map ( Cycling)

#### Analysis

- A10 = Barrier To Connectivity For Activity
- No Direct Access To Site From East
- Heavily Trafficked And Congested Roads At Access Points To Site
- Poor Connectivity Of Green Spaces to east of A10

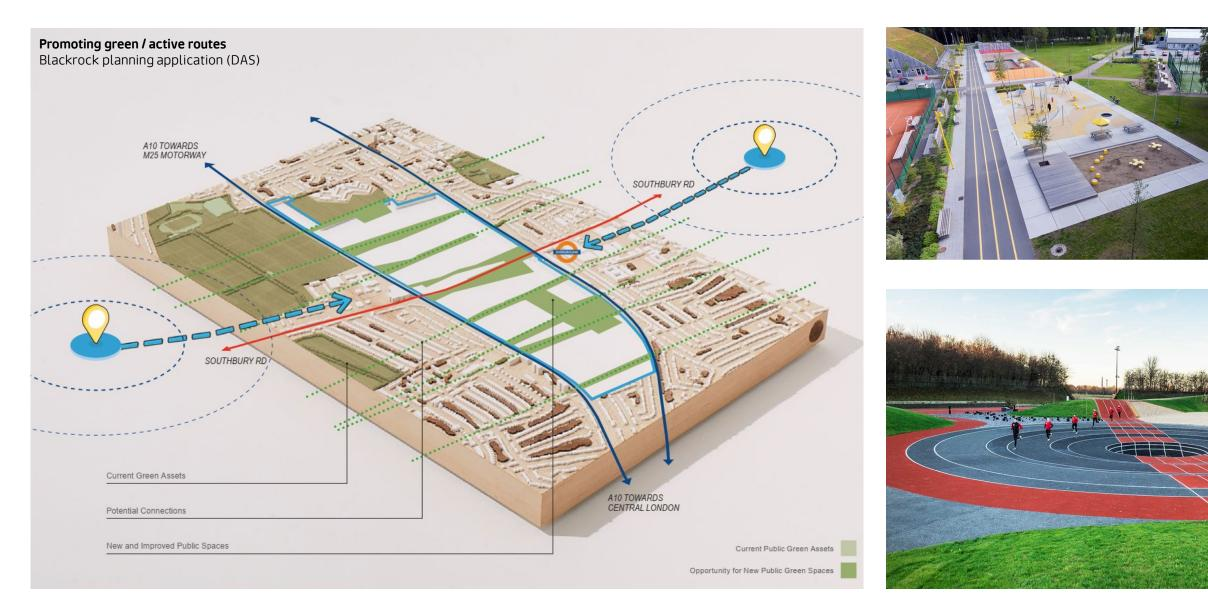


Analysis- Activity Heat map (running)

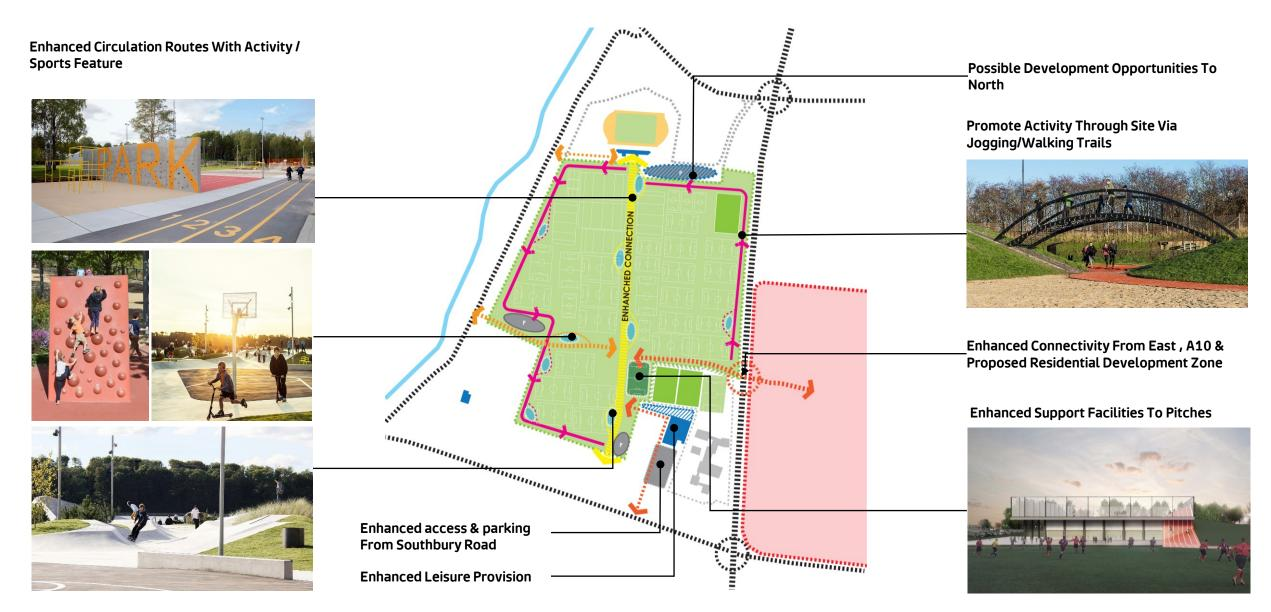


### **OPPORTUNITIES**

#### **OPPORTUNITIES** STRENGTHENING THE EAST WEST CONNECTION



#### **OPPORTUNITIES** ACTIVITY STRATEGY



#### **OPPORTUNITIES** PAVILION IN THE PARK / ELEVATED SPORTS PITCHES



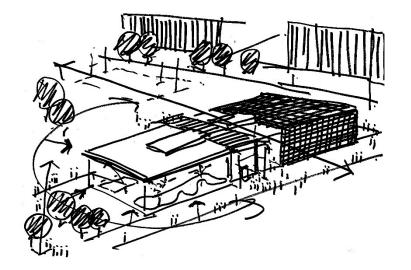


#### **OPPORTUNITIES** FUNDING SPORT THROUGH DEVELOPMENT

Britannia Leisure Centre, Hackney funded by adjacent residential development







# **OPPORTUNITIES** Revenue/ Management






Sports Hotel







Football Centre




Creche / Activity Centre









faulknerbrowns.com