

Jones Lang LaSalle

Valuation Advisory

Property: 4,327 Affordable Housing units owned by Sovereign Housing Association Limited in respect of the issue of £375,000,000 2.375 per cent. Secured Bonds due 2048 to be issued by Sovereign Housing Capital Plc

31 October | 2019



Contents

| 1 | Introd | duction | 1 |
|---|---------------------|--|---|
| | 1.1 | Background | |
| | 1.2 | Compliance | 1 |
| | 1.3 | Instructions | 1 |
| | 1.4 | Status of Valuer | |
| | 1.5 | The Stock Rationalisation Market – EUV-SH Transactions | 2 |
| | 1.6 | Deregulatory Measures | 2 |
| 2 | Metho | odology | 4 |
| | 2.1 | Valuation Model | |
| | 2.2 | Information Provided | |
| | 2.3 | Inspections | |
| | 2.4 | Market Research | |
| 3 | Gener | ral Commentary | |
| - | 3.1 | Locations | |
| | 3.2 | Property Types | |
| | 3.3 | Condition | |
| 4 | Valua | tion Commentary – Rented Stock | 9 |
| | 4.1 | Introduction | |
| | 4.2 | Tenancies | |
| | 4.3 | Rental Income | |
| | 4.4 | Affordability | |
| | 4.5 | EUV-SH Rental Growth | |
| | 4.6 | MV-T Rental Growth | |
| | 4.7 | Relet Rates | |
| | 4.8 | Sales Rates | |
| | 4.9 | Right to Buy | |
| | 4.10 | Outgoings | |
| | 4.11 | Bad Debts and Voids | |
| | 4.12 | Management Costs | |
| | 4.13 | Repairs and Maintenance | |
| | 4.14 | Discount Rate | |
| 5 | Valuat | tion Commentary - Shared Ownership | |
| 5 | 5.1 | Introduction | |
| | 5.2 | Rental Levels | |
| | 5.3 | Rental Growth | |
| | 5.4 | Outgoings | |
| | 5.5 | Voids and Bad Debts | |
| | 5.6 | Repairs and Maintenance | |
| | 5.7 | Discount Rate | |
| | 5.8 | Rate of Sales | |
| c | | | |
| 6 | Valua 6.1 | tion Background | |
| | 0.1 | | |

| | 6.2 | Asset Value for Loan Security Purposes | |
|---|--------|---|----|
| | 6.3 | Asset Value by Tenure | |
| 7 | Bases | of Valuation | |
| - | 7.1 | Existing Use Value for Social Housing | |
| | 7.2 | Market Value | |
| | 7.3 | Expenses | |
| | 7.4 | Tax | |
| | 7.5 | VAT | |
| 8 | Source | es of Verification of Information | |
| | 8.1 | General | |
| | 8.2 | Tenure | |
| | 8.3 | Title | |
| | 8.4 | Nomination Agreements | |
| | 8.5 | Measurements/Floor Areas | |
| | 8.6 | Structural Surveys | 23 |
| | 8.7 | Deleterious Materials | 24 |
| | 8.8 | Site Conditions | 24 |
| | 8.9 | Environmental Contamination | 24 |
| | 8.10 | Japanese Knotweed | 24 |
| | 8.11 | Energy Performance Certificates (EPCs) | 24 |
| | 8.12 | Market Rental Values | 25 |
| | 8.13 | Insurance | 25 |
| | 8.14 | Planning | 25 |
| | 8.15 | The Equality Act | 25 |
| | 8.16 | Outstanding Debts | 25 |
| | 8.17 | Services | |
| | 8.18 | Plans and Maps | |
| | 8.19 | Compliance with Building Regulations and Statutory Requirements | |

Appendices

| Appendix 1 | Property Schedules |
|------------|--------------------|
| Appendix 2 | Location Plan |
| Appendix 3 | Photographs |
| Appendix 4 | Market Commentary |

Sovereign Housing Capital Plc Woodlands 90 Bartholomew Street Newbury Berkshire RG14 5EE

(the "Issuer")

Sovereign Housing Association Limited Woodlands 90 Bartholomew Street Newbury Berkshire RG14 5EE

(the "Borrower")

Prudential Trustee Company Limited 10 Fenchurch Avenue London EC3M 5AG

(in its capacity as security trustee for and on behalf of itself and the Beneficiaries as defined in the security trust deed dated 31 March 2006 between, *inter alios*, Prudential Trustee Company Limited as security trustee (the "Security Trustee") and the Borrower (as the same may be amended, novated, supplemented, varied or restated from time to time) (the "Security Trust Deed"))

Prudential Trustee Company Limited 10 Fenchurch Avenue London EC3M 5AG

(in its capacity as bond trustee for and on behalf of itself and the Bondholders (as defined in the Bond Trust Deed (as defined below)) and as trustee for the other Secured Parties (as defined in the Bond Trust Deed) (the "Bond Trustee"))

Lloyds Bank Corporate Markets plc 10 Gresham Street London EC2V 7AE

NatWest Markets Plc 250 Bishopsgate London EC2M 4AA

(together with Lloyds Bank Corporate Markets plc, the "Active Bookrunners")

National Australia Bank Limited (ABN 12 004 044 937) Level 2 88 Wood Street London EC2V 7QQ

SMBC Nikko Capital Markets Limited One New Change London EC4M 9AF

(together with National Australia Bank Limited, the "Passive Bookrunners" and, together with the Active Bookrunners, the "Joint Bookrunners")

Job Ref: MB\RXP

Dear Sirs

4,327 Affordable Housing units owned by Sovereign Housing Association Limited relating to the issue of £375,000,000 2.375 per cent. Secured Bonds due 2048 (the "Bonds") to be issued by the Issuer pursuant to a Bond Trust Deed to be dated on or around 4 November 2019 (the "Bond Trust Deed") between the Issuer and the Bond Trustee

We are pleased to attach our Report in connection with the above.

This Report is issued for the benefit and use of the Addressees and for inclusion in the prospectus for the issue of the Bonds (the "Prospectus" and the "Bond Issue") and may only be used in connection with the Prospectus and the Bond Issue. We hereby give our consent to the publication of this Report within the Prospectus and accept responsibility for the information contained in this Report.

To the best of our knowledge, the information contained in this Report is in accordance with the facts and the Report makes no omission likely to affect its import.

Before this Report or any part of it is reproduced or referred to in any document, circular or statement (other than the Prospectus in respect of the Bonds), our written approval as to the form and context of such publication must be obtained.

If you have any questions about this Report, or require further information, please contact Marc Burns (<u>marc.burns@eu.jll.com</u>; 020 7087 5978).

Yours faithfully

MM

Marc Burns Director For and on behalf of Jones Lang LaSalle Limited

T 020 7087 5978 (Direct) M 07792 309 183 (Mobile) marc.burns@eu.jll.com Yours faithfully

Richard Petty FRICS Lead Director For and on behalf of Jones Lang LaSalle Limited

 T
 020 7087 5971 (Direct)

 M
 07767 413 631 (Mobile)

 richard.petty@eu.jll.com

Yours faithfully

James Massey MRICS Director For and on behalf of Jones Lang LaSalle Limited

 T
 020 7087 5942 (Direct)

 M
 07525 582 851 (Mobile)

 james.massey@eu.jll.com

Executive Summary

This summary should be read in conjunction with the main body of our Report. Section numbers are supplied where relevant.

Introduction

The date of this Report is 31 October 2019.

Jones Lang LaSalle Limited has been instructed to value a portfolio of 4,327 properties (the "Portfolio") for loan security purposes to be charged by the Borrower as security in favour of the Security Trustee for the benefit of itself and the Issuer, to secure the Borrower's obligations under a loan agreement between the Issuer and the Borrower pursuant to which the Issuer will on-lend the proceeds of the Bond Issue to the Borrower.

Properties

The Portfolio comprises 4,150 units located across the South East and South West of England.

The Portfolio contains a mixture of different tenures as summarised in the table overleaf and set out in greater detail in section 3 of this Report.

In addition, there are 177 units in the Portfolio which form ancillary accommodation, have been sold on long leases or are fully staircased. The Issuer's interest in the properties is considered to be de minimis for the purpose of this exercise and so these properties have been included at nil value. Furthermore, please note that these properties have not been included in any unit counts or other statistics in this Report.

We have inspected the exterior of all units in the Portfolio and have seen a representative sample of 5% of all units in the Portfolio internally (section 3).

Valuations

The effective date of valuation is 31 October 2019.

Our valuation of the 2,279 properties being valued on the basis of Existing Use Value for Social Housing ("EUV-SH"), in aggregate, at the valuation date is:

£179,400,000

(one hundred and seventy nine million, four hundred thousand pounds)

Our valuation of the 1,872 properties being valued on the basis of Market Value subject to Tenancies ("MV-T"), in aggregate, at the valuation date is:

£219,280,000

(two hundred and nineteen million, two hundred and eighty thousand pounds)

The following table summarises our opinions of value (section 6):

Freehold Properties

| Category | Unit Count | Basis of Value | EUV-SH | MV-T |
|--|---------------|----------------|--------------|--------------|
| Affordable Rent Restricted | 207 | EUV-SH | £20,970,000 | - |
| Affordable Rent Unrestricted | 108 | MV-T | £12,420,000 | £16,860,000 |
| General Needs Restricted | 844 | EUV-SH | £66,090,000 | - |
| General Needs Unrestricted | 1,355 | MV-T | £90,450,000 | £162,560,000 |
| Housing for Older Persons Restricted | 20 | EUV-SH | £1,060,000 | - |
| Housing for Older Persons Unrestricted | 160 | MV-T | £6,550,000 | £9,870,000 |
| Intermediate Rent Restricted | 28 | EUV-SH | £3,370,000 | - |
| Intermediate Rent Unrestricted | 17 | MV-T | £1,680,000 | £2,500,000 |
| Market Rent Unrestricted | 40 | MV-T | - | £5,740,000 |
| Mortgage Rescue Unrestricted | 51 | MV-T | £5,150,000 | £7,310,000 |
| Supported Restricted | 14 | EUV-SH | £670,000 | - |
| Supported Unrestricted | 21 | MV-T | £1,110,000 | £1,770,000 |
| Shared Ownership | 947 | EUV-SH | £70,450,000 | - |
| Total | 3,812 | - | £279,970,000 | £206,610,000 |

Leasehold Properties

| Category | Unit Count | Basis of Value | EUV-SH | MV-T |
|--------------------------------|---------------|----------------|-------------|-------------|
| Affordable Rent Restricted | 6 | EUV-SH | £700,000 | - |
| Affordable Rent Unrestricted | 17 | MV-T | £1,240,000 | £1,590,000 |
| General Needs Restricted | 52 | EUV-SH | £4,210,000 | - |
| General Needs Unrestricted | 98 | MV-T | £6,140,000 | £10,430,000 |
| Intermediate Rent Restricted | 71 | EUV-SH | £5,910,000 | - |
| Intermediate Rent Unrestricted | 3 | MV-T | £300,000 | £460,000 |
| Mortgage Rescue Unrestricted | 1 | MV-T | £70,000 | £100,000 |
| Supported Restricted | 8 | EUV-SH | £450,000 | - |
| Supported Unrestricted | 1 | MV-T | £60,000 | £90,000 |
| Shared Ownership | 81 | EUV-SH | £5,520,000 | - |
| Total | 338 | - | £24,600,000 | £12,670,000 |

Portfolio Analysis

Strengths:

- given the divergence between property prices and local average earnings, demand for these properties should be sustainable in the medium to long term;
- the level of rental income for all areas is broadly in line with other Registered Providers ("RPs") in the respective areas;
- the level of rental income is, in aggregate, below the relevant levels of Local Housing Allowance ("LHA") for each region;
- the EUV-SH and MV-T values per unit and percentage relationships to Market Value Vacant Possession ("MV-VP"), are at levels appropriate to the current climate, having regard to the Portfolio's location and composition;
- we have made conservative assumptions with regard to the respective rent and sales contributions to the valuations of the shared ownership units and they are not overly dependent on proceeds from sales;
- there are currently circa 107,000 households on local authority waiting lists across the South West and circa 150,000 across the South East; and
- based on current levels of affordable housing supply (new build) across the South East and South West, there
 are 27 households on the waiting list for every new property being built.

Weaknesses:

 whilst we have been prudent in applying our MV-VPs, Market Rents ("MR") and sales rates, there are welldocumented challenges at present to the domestic sales and lettings market.

Opportunities:

- increased efficiencies driven by mergers between RPs;
- rationalisation of RPs' stock allowing for more efficient asset management; and
- investment of REITs and other funds into the sector as whole.

Threats:

- changes in Government policy such as a further period of rent cuts or changing the Rent Regime to CPI only;
- results of the Hackitt Report could lead to retrospective remedial repairs and alterations being enforced upon RPs; and
- sharp increase in the cost of materials and labour to carry out any repairs and maintenance work on existing stock and meet development plans.

Suitability of Security

Your instructions require us to comment on whether the properties we have valued provide adequate security for the Bond Issue.

It is difficult for any valuer, without being asked to consider a specific credit or risk assessment policy, to make an absolute, unqualified statement that those assets will provide suitable security because our instructions do not explain what criteria the Security Trustee is applying in making this assessment.

However we confirm that, in our opinion, should the Security Trustee become a mortgagee in possession of this Portfolio of properties, then it would be possible to achieve a sale to another RP that would be at a price at least equivalent to our valuation on the basis of EUV-SH or, in principle, to a private purchaser at a price equivalent to our valuation on the basis of MV-T as set out in our Report. However, the valuation assumes implicitly that a purchaser could obtain debt finance on commercially viable terms to facilitate a purchase of the Portfolio.

Based on our inspections, we are satisfied that the properties we inspected internally, are being maintained to an acceptable social housing standard, in line with the regulatory requirements of the Regulator of Social Housing and commensurate with the likely demands of the target tenant group.

Overall, we have assumed that each property has a useful economic life of at least 50 years provided that the properties continue to be properly maintained in the future.

Unless otherwise stated in our Report none of the properties are of 6 storeys or more or are subject to any remedial works in the wake of the Grenfell Tower disaster of June 2017. We have therefore assumed that the properties conform to the Fire Precaution Regulations and any other statutory requirements.

Our inspections are for valuation purposes only and carried out on an external and internal sample basis only, therefore we cannot confirm whether invasive vegetation has been or is present on the site, our valuation assumes that none exists within the demise or proximity of any of the properties.

With the above factors in mind, and with specific regard to the continuing need for well-maintained social housing accommodation, we believe it reasonable to conclude an acceptable demand for a portfolio of this nature from commensurate social housing landlords and private institutional investment firms.

Subject to the information presented within this Report, and at the values formally reported, we are satisfied to recommend to the Security Trustee that this Portfolio is suitable for security purposes.

Stock

| Property Type | Affordable Rent | General Needs | Housing for Older Persons | Intermediate Rent | Market Rent | Mortgage Rescue | Shared Ownership | Supported Housing |
|---------------|--------------------|------------------|---------------------------------|----------------------|----------------|--------------------|---------------------|----------------------|
| Room | - | - | - | - | - | - | - | 5 |
| Studio flat | - | 20 | - | 54 | - | - | 4 | 1 |
| 1 bed flat | 62 | 460 | 180 | 18 | 19 | - | 99 | 33 |
| 2 bed flat | 64 | 348 | - | 20 | 15 | 1 | 236 | - |
| 3 bed flat | 1 | 8 | - | - | 1 | - | 1 | - |
| 1 bed house | - | 27 | - | - | 1 | - | 13 | 2 |
| 2 bed house | 105 | 499 | - | 10 | - | 5 | 315 | 2 |

The stock is summarised by count of unit type for each business stream as follows:

| Property Type | Affordable Rent | General Needs | Housing for Older Persons | Intermediate Rent | Market Rent | Mortgage Rescue | Shared Ownership | Supported Housing |
|----------------|--------------------|------------------|---------------------------------|----------------------|----------------|--------------------|---------------------|----------------------|
| 3 bed house | 84 | 749 | - | 16 | 4 | 38 | 340 | 1 |
| 4 bed house | 19 | 121 | - | - | - | 6 | 12 | - |
| 5 bed house | - | 5 | - | - | - | 1 | - | - |
| 1 bed bungalow | 1 | 47 | - | - | - | - | - | - |
| 2 bed bungalow | 1 | 58 | - | 1 | - | 1 | 4 | - |
| 3 bed bungalow | 1 | 7 | - | - | - | - | 4 | - |
| Total | 338 | 2,349 | 180 | 119 | 40 | 52 | 1,028 | 44 |

Assumptions: Rented Properties

The following table provides a summary of the assumptions made in our rented valuations:

| Assumption | EUV-SH | MV-T |
|--|-----------------|-----------------------|
| Rental income growth - houses (Year 1) | 1.0% | 9.6% - 27.1% |
| Rental income growth - flats (Year 1) | 1.0% | 5.0% - 24.4% |
| Sales rate (houses) | N/A | 4.0% - 20.0% |
| Sales rate (flats) | N/A | 2.5% - 6.0% |
| Bad debts and voids (Year 1) | 2.0% - 2.5% | 8.0% |
| Management costs | £625 | 10.0% of Gross Income |
| Management cost growth inflator | 0.5% | N/A |
| Total repairs costs (Year 1) | £1,310 - £1,530 | £1,325 - £3,250 |
| Repair cost growth inflator | 1.0% | 1.0% |
| Discount rate (income) | 5.75% - 6.5% | 6.5% - 7.5% |
| Discount rate (sales) | N/A | 9.5% - 9.75% |

Assumptions: Shared Ownership

The following table provides a summary of the assumptions made in our shared ownership valuation:

| Assumption | EUV-SH |
|---------------------------|-----------------------|
| Discount rate (income) | 5.25% |
| Discount rate (sales) | 8.0% |
| Management Costs | 1.0% of Gross Income |
| Sales rate (yrs 0-2) | 25 tranche sales p.a. |
| Sales rate (yrs 3-15) | 50 tranche sales p.a. |
| Sales rate (yrs 16-39) | 25 tranche sales p.a. |
| Sales rate (yrs 40-50) | 10 tranche sales p.a. |
| Rental growth (all years) | 0.5% |

This summary should be read in conjunction with the remainder of the valuation Report and must not be relied upon in isolation.

1 Introduction

1.1 Background

Jones Lang LaSalle Limited ("JLL") has been instructed to prepare a valuation of 4,327 properties (the "Portfolio") owned by the Borrower which are to be charged by the Borrower as security in favour of the Security Trustee for the benefit of itself and the Issuer, to secure the Borrower's obligations under a loan agreement between the Issuer and the Borrower pursuant to which the Issuer will on-lend the proceeds of the Bonds to the Borrower.

1.2 Compliance

Our valuations have been prepared in accordance with the current RICS Valuation – Global Standards 2017 published by the Royal Institution of Chartered Surveyors (commonly known as the "Red Book") and the RICS Valuation – Global Standards 2017 – UK National Supplement effective from 14 January 2019.

Our valuations may be subject to monitoring by the RICS and have been undertaken by currently Registered RICS Valuers.

This report has been prepared by Marc Burns, a Director of JLL and countersigned by Richard Petty FRICS (Valuer Number: #0089005), Head of Affordable Housing and a Director in the Affordable Housing team of JLL.

In accordance with PS 2.3 of the Red Book, we confirm that we have sufficient knowledge and skills to undertake this valuation competently.

We can confirm that no conflict of interest has occurred as a result of our production of this Report.

The effective date of valuation is 31 October 2019.

For the avoidance of doubt, we confirm that it would not be appropriate or possible to compare this valuation with any values appearing in the Borrower's accounts. This Report has been prepared in accordance with the Red Book. The valuations are prepared on this basis so that we can determine the value recoverable if the charges over the properties were enforced at the date of this Report. We understand that values given in the Borrower's accounts are prepared on an historic cost basis which considers how much the properties have cost and will continue to cost the Borrower. This is an entirely different basis of valuation from that used for loan security purposes.

This valuation qualifies as a Regulated Purpose Valuation ("RPV") as defined by the Red Book. A RPV is a valuation which is intended for the information of third parties in addition to the Addressees. It is a requirement of UKVS 4.3 of the Red Book in relation to disclosures that we declare our prior involvement with the Borrower, or the properties being valued, to ensure that there is no conflict of interest.

We confirm that the total fee income earned from the Borrower is substantially less than 5% of the fee income earned by JLL in our last financial year (ending 31 December 2018) and that we do not anticipate this situation changing in the foreseeable future.

1.3 Instructions

Our Report is prepared in accordance with the Borrower's formal instructions.

We have been instructed to prepare our valuations on the following bases:

- Existing Use Value for Social Housing ("EUV-SH"); and
- Market Value subject to existing Tenancies ("MV-T").

Please note that the properties that have been valued on the basis of MV-T have also been valued on the basis of EUV-SH, for information purposes only.

1.4 Status of Valuer

In preparing this Report, we confirm that JLL is acting as an external valuer as defined in the Red Book. We can also confirm that we consider ourselves to be independent for the purposes of this instruction.

In accordance with RICS guidance, and our own rotation policy, we recommend that a rotation of overall responsibility within JLL is considered no later than the end of 2024.

1.5 The Stock Rationalisation Market – EUV-SH Transactions

As you will be aware, an active market exists for the sale of tenanted stock between RPs. This can be driven by strategic decisions about the type and location of accommodation that RPs wish to provide, and the viability of investing in properties to bring them up to the required standards.

Where competition is generated, a market has emerged in which RPs bid against one another on price. The resulting values, even though presented on an EUV-SH basis, tend to be in excess of base EUV-SH values that might be expected for balance sheet or loan security purposes.

Although this may appear hard to justify, the underlying rationale is as follows:

- the bidding price is still much less than the cost of development;
- the marginal cost of taking additional units into management, in an area where the acquiring RP already has stock, justifies a financial model based on relatively low costs for management, repairs and maintenance;
- the judgement of all-round risk formed by the acquiring RP, as reflected in the discount rate, is often lower (and the rate therefore keener) than would be acceptable to either a funder or an auditor in a balance sheet context;
- the price is worth paying to achieve strategic objectives around increasing a presence in a particular area or market; and/or
- the price may be supported by future void sales and/or changes of tenure (for example, from Social Rent to Affordable Rent).

1.6 Deregulatory Measures

A package of deregulatory measures for which the primary legislation was the Housing & Planning Act 2016 came into force on 6 April 2017. These are very significant for the UK social housing sector, as they give RPs greater freedom in terms of commercial decision making than they have ever previously enjoyed in terms of the reduced ability of the regulator to prevent asset management actions.

The deregulatory measures introduced last year, inter alia, give RPs the freedom to dispose of assets without the regulator's consent, either with or without tenants in place. Disposals include the grant of leases and the creation of charges when assets are pledged as security for loan security purposes.

There are already early signs that these measures are having an effect on RPs' thinking, and on their business plans, as they begin to adopt a more commercial approach to asset management as one of the tools at their disposal to respond to the greater financial pressures and expectations upon them. For example, through our day to day work, we are beginning to see more analytical requirements in terms of asset management decisions, around investment, remodelling and sale; and an element of sales being built into some stock rationalisation bids.

To be clear this does not mean that RPs are in any way sacrificing their fundamental social ethos. Rather, it is a recognition that, as for any charitable organisation, making best use of its assets to enable it to meet its charitable objectives is an obligation rather than an option; and that commercial behaviour is not at all incompatible with a strong social ethos, within a framework of strong governance.

As mentioned, some RPs are steadily starting to build in an element of void sales into some stock rationalisation bids, however in accordance with our instructions, we have not considered or built in any rate for sales of void properties within our EUV-SH valuations.

2 Methodology

2.1 Valuation Model

We have undertaken our valuation of the Portfolio using fully explicit discounted cashflow models, over a 50-year period, with the net income in the final year capitalised into perpetuity.

For the purposes of our valuation, we have split this Portfolio by tenure in order to reflect the different risks and opportunities associated with each business stream. We have further split the Portfolio geographically by region to reflect the different markets in which the properties are located and the associated risks and opportunities.

In accordance with section 1.5, whilst we recognise that there is a growing active market for the sale of tenanted stock between RPs, we have not split the Portfolio into 'lots' to reflect this and have, in accordance with our instructions, valued the properties as a single portfolio.

Against the income receivable for each property, we have made allowances for voids and bad debts; the costs of management and administration; major repairs; cyclical maintenance; day-to-day repairs; and for future staircasing (where applicable). We have assumed an appropriate level of future growth in these costs (expenditure inflation).

We have then discounted the resulting net income stream at an appropriate rate which reflects our judgement of the overall level of risk associated with the long-term income. A more detailed explanation of the discount rate is included in section 4.

2.2 Information Provided

The principal source of background data for the Portfolio has been the rent roll for each property provided by the Borrower. This detailed the number and type of units, the rent payable, tenancy type, and equity retained by the association (where applicable).

This information was supplemented with our market research and other data we have gathered from similar instructions undertaken recently and involving comparable stock. From these sources we have collated information on the following:

- rents;
- bad debts, voids and arrears;
- cost of maintenance and repairs; and
- management and administration expenses.

A location plan of the Portfolio is provided as Appendix 2.

2.3 Inspections

We derived our inspections strategy by giving full regard to:

- the geographical spread of the stock;
- the concentration (and thereby its exposure to risk); and

the property types.

We have satisfied ourselves as to the quality of location and the general condition and level of fixtures and fittings provided to the properties, and we have derived our valuation assumptions accordingly.

In accordance with our instructions, we have inspected all schemes externally and a representative sample of 5% of the stock was inspected internally. Our inspections were carried out between Monday 2 August and Friday 30 August 2019.

A representative selection of photographs is provided as Appendix 3.

2.4 Market Research

In arriving at our valuation, we have undertaken a comprehensive programme of research to supplement our knowledge and understanding of the properties. This has included:

- researching local vacant possession values through conversations with local estate agents together with internet research and using RightmovePlus, a bespoke tool for comparable evidence;
- examining local benchmark affordable rents and comparing these with the Borrower's rents; and
- analysing data provided by the Borrower.

3 General Commentary

Schedules summarising the following data for each property within the Portfolio form Appendix 1 of this Report:

- address;
- unit type;
- title number; and
- tenure.

3.1 Locations

The properties within the Portfolio are located across the South East and South West of England as summarised in the table below:

| Counties | Affordable Rent | General Needs | Housing for Older Persons | Intermediate Rent | Market Rent | Mortgage Rescue | Shared Ownership | Supported Housing |
|-----------------|--------------------|------------------|---------------------------------|----------------------|----------------|--------------------|---------------------|----------------------|
| Avon | 1 | 163 | - | 13 | 1 | 30 | 68 | - |
| Berkshire | 38 | 106 | - | - | 26 | - | 99 | 19 |
| Devon | 73 | 146 | - | - | - | - | 92 | 2 |
| Dorset | 24 | 259 | - | - | - | 1 | 191 | - |
| Gloucestershire | 29 | 432 | - | 11 | 12 | 15 | 136 | - |
| Hampshire | 32 | 486 | 16 | 95 | 1 | - | 209 | 18 |
| Isle of Wight | 2 | 20 | - | - | - | - | - | - |
| Oxfordshire | 101 | 346 | 20 | - | - | - | 133 | 5 |
| Somerset | - | - | - | - | - | - | 37 | - |
| Surrey | - | - | - | - | - | - | 7 | - |
| Wiltshire | 38 | 391 | 144 | - | - | 6 | 56 | - |
| Total | 338 | 2,349 | 180 | 119 | 40 | 52 | 1,028 | 44 |

A location plan of the Portfolio is provided at Appendix 2.

3.2 Property Types

| Property Type | Affordable Rent | General Needs | Housing for Older Persons | Intermediate Rent | Market Rent | Mortgage Rescue | Shared Ownership | Supported Housing |
|----------------|--------------------|------------------|---------------------------------|----------------------|----------------|--------------------|---------------------|----------------------|
| Room | - | - | - | - | - | - | - | 5 |
| Studio flat | - | 20 | - | 54 | - | - | 4 | 1 |
| 1 bed flat | 62 | 460 | 180 | 18 | 19 | - | 99 | 33 |
| 2 bed flat | 64 | 348 | - | 20 | 15 | 1 | 236 | - |
| 3 bed flat | 1 | 8 | - | - | 1 | - | 1 | - |
| 1 bed house | - | 27 | - | - | 1 | - | 13 | 2 |
| 2 bed house | 105 | 499 | - | 10 | - | 5 | 315 | 2 |
| 3 bed house | 84 | 749 | - | 16 | 4 | 38 | 340 | 1 |
| 4 bed house | 19 | 121 | - | - | - | 6 | 12 | - |
| 5 bed house | - | 5 | - | - | - | 1 | - | - |
| 1 bed bungalow | 1 | 47 | - | - | - | - | - | - |
| 2 bed bungalow | 1 | 58 | - | 1 | - | 1 | 4 | - |
| 3 bed bungalow | 1 | 7 | - | - | - | - | 4 | - |
| Total | 338 | 2,349 | 180 | 119 | 40 | 52 | 1,028 | 44 |

The following table summarises the different property types within the Portfolio:

3.3 Condition

We have not carried out a condition survey, this being outside the scope of our instructions.

The properties within the Portfolio are a mixture of ages as shown in the table below:

| Age | House | Flat | Bungalow | Room | Total |
|-----------|-------|-------|----------|------|-------|
| Pre-1919 | 20 | 14 | - | - | 34 |
| 1920-1949 | 46 | 2 | 3 | - | 51 |
| 1950-1979 | 327 | 152 | 34 | 3 | 516 |
| 1980s | 100 | 191 | 11 | - | 302 |
| 1990s | 525 | 210 | 41 | - | 776 |
| 2000s | 467 | 569 | 14 | 2 | 1,052 |
| Post 2010 | 890 | 507 | 22 | - | 1,419 |
| Total | 2,375 | 1,645 | 125 | 5 | 4,150 |

The property ages and construction methodology have been factored into the assumptions we have made regarding voids, discount rates and repairs and maintenance.

Based on our inspections, we are satisfied that the properties we inspected internally, are being maintained to an acceptable social housing standard, in line with the regulatory requirements of the Regulator of Social Housing and commensurate with the likely demands of the target tenant group.

Overall, we have assumed that each property has a useful economic life of at least 50 years provided that the properties continue to be properly maintained in the future.

4 Valuation Commentary – Rented Stock

4.1 Introduction

There are 3,122 rented properties in the Portfolio. The rented properties within the Portfolio are a mixture of general needs, Affordable Rent, housing for older persons, intermediate rent and supported housing properties.

4.2 Tenancies

The majority of the properties (3,092) are let on assured tenancies. We understand that these are 'standard' assured tenancies. The remaining 30 units are let on secure tenancies.

4.3 Rental Income

The following table summarises the total income that the Borrower receives from the Portfolio annually:

| Business Stream | Units | Annual Income | Average Rent |
|---------------------------|-------|---------------|--------------|
| Affordable Rent | 338 | £2,475,386 | £140.84 |
| General Needs | 2,349 | £12,839,202 | £105.11 |
| Housing for Older Persons | 180 | £750,039 | £80.13 |
| Intermediate Rent | 119 | £815,681 | £131.82 |
| Market Rent | 40 | £401,640 | £193.10 |
| Mortgage Rescue | 52 | £374,297 | £138.42 |
| Supported Housing | 44 | £203,215 | £88.82 |
| Total | 3,122 | £17,859,459 | £110.01 |

The Statistical Data Return ("SDR") is an annual online survey completed by all private RPs of social housing in England. The latest return for 2017/18 provides the average social rents charged by all RPs for general needs and sheltered/supported properties. The following table compares the Borrower's average rents with the average sector rents in the same localities:

| Size | Average Sector Rent - General Needs | The Borrower General Needs | Average Sector Rent -Sheltered & Supported | The Borrower Sheltered & Supported |
|-----------|---|-------------------------------|--|--|
| 0 bedroom | £67.13 | £68.40 | £87.90 | £60.53 |
| 1 bedroom | £88.82 | £85.80 | £94.56 | £81.56 |
| 2 bedroom | £104.91 | £103.41 | £115.38 | £120.77 |
| 3 bedroom | £118.63 | £117.06 | £118.43 | £192.28 |
| 4 bedroom | £131.54 | £132.21 | - | - |
| 5 bedroom | £136.35 | £142.73 | - | - |

| Size | Average Sector Rent - General Needs | The Borrower General Needs | Average Sector Rent -Sheltered & Supported | The Borrower Sheltered & Supported |
|---------|---|-------------------------------|--|--|
| Average | £106.83 | £105.11 | £94.67 | £81.84 |

According to the Valuation Office Agency, LHA is set at the 30th centile point between what in the local Rent Officer's opinion are the highest and lowest non-exceptional rents in a given Broad Rental Market Area. This analysis looks at local properties and differentiates by bedroom number but not by property type (i.e. houses and flats). These statistics are used as a reference for housing benefit and are a good indication of rent levels which are affordable in a given area.

The following table sets out a comparison of the Borrower's average rents with the average LHA in the Portfolio and also our opinion of Market Rents for comparable properties in the same areas (rents are shown on the basis of 52 weeks).

| Property Type | Average Passing Rent | Average LHA | Average Market Rents | % of LHA | % of Market Rent |
|---------------------------|-------------------------|-------------|-------------------------|----------|---------------------|
| Affordable Rent | £140.84 | £191.89 | £201.61 | 73.4% | 69.9% |
| General Needs | £105.11 | £186.08 | £196.42 | 56.5% | 53.5% |
| Housing for Older Persons | £80.13 | £128.42 | £126.36 | 62.4% | 63.4% |
| Intermediate Rent | £131.82 | £155.96 | £170.80 | 84.5% | 77.2% |
| Market Rent | £193.10 | £176.37 | £199.88 | 109.5% | 96.6% |
| Mortgage Rescue | £138.42 | £230.41 | £207.79 | 60.1% | 66.6% |
| Supported Housing | £88.82 | £161.57 | £158.18 | 55.0% | 56.1% |

We are unable to verify the accuracy of the rent roll provided to us by the Borrower.

4.4 Affordability

In addition, we have looked at the passing rents as a proportion of local net weekly earnings as reported by the Office of National Statistics in its 2018 Annual Survey of Hours and Earnings. The results for each region are shown in the table below and, in our opinion, demonstrate that the rents being charged by the Borrower are affordable.

| Region | Average Weekly Earnings | General Needs | As %age | Affordable Rent | As %age | Sheltered & Supported | As %age |
|------------|-------------------------------|------------------|---------|--------------------|---------|-----------------------------|---------|
| South East | £476.14 | £111.53 | 23.4% | £158.28 | 33.2% | £89.38 | 18.8% |
| South West | £407.26 | £100.69 | 24.7% | £122.55 | 30.1% | £77.81 | 19.1% |

4.5 EUV-SH Rental Growth

We have modelled rental growth of CPI plus 1% in our EUV-SH valuation models into perpetuity.

4.6 MV-T Rental Growth

Passing rents are currently below market levels, resulting in good prospects for future rental growth when considering the market value of the Portfolio.

We have assumed that it will take between 1 and 3 years for assured rents to increase to market levels and thereafter for rents to rise at 1% (real) per annum. In making our assumptions regarding the number of years and annual increases, we have had regard to typical gross and net yields on private residential portfolios of a similar age profile and in comparable locations.

The average increases we have modelled per year for houses and flats in each of our valuations range from 5.0% to 27.1%.

4.7 Relet Rates

Our EUV-SH model allows for a rate at which secure tenancies are relet as assured tenancies. The annual rates of tenancy turnover experienced by housing associations vary considerably between localities and between different property types. In regard to assured tenancies, national turnover rates are typically within the range of 5.0% to 11.0%, with higher rates of turnover in the North than in the South.

We have adopted rates of 3.0% (houses) and 4.0% (flats) and 4.0% (sheltered) and have assumed that those properties will be relet at the prevailing average target rent. In addition, we have included an allowance for incidental voids as outlined in section 4.11.

4.8 Sales Rates

In accordance with section 1.6, we have not included the sale of any void units under the deregulatory measures introduced by the Housing and Planning Act 2016 in any of our EUV-SH valuations.

In our MV-T cashflows we have assumed that some of the units which become void are sold on the open market. In establishing the sales rates, we have had regard to Land Registry's information on the number of sales and average prices in the South East and South West over the past 12 months.

The average sales rates we have applied per annum for houses and flats are shown in the table below:

| Valuation Category | Annual Sales (Houses) | Annual Sales (Flats) |
|---------------------------|--------------------------|-------------------------|
| Affordable Rent | 4.0% | 4.0% |
| General Needs | 4.0% | 4.0% |
| Housing for Older Persons | - | 2.5% |
| Intermediate Rent | 15.0% | 3.5% |
| Market Rent | 20.0% | 6.0% |
| Mortgage Rescue | 5.0% | 0.0% |
| Supported | 20.0% | 6.0% |

This equates to 32 flat sales and 43 house sales in the first year and 1,535 sales in total over 50 years. This, in our view, is a sustainable level of sales which would not adversely impact local house prices or marketability.

4.9 Right to Buy

Following announcements made in the Budget delivered on 8 July 2015 we anticipate that the tenants of some of the properties within the Portfolio may in future have either the Right to Buy ("RTB") or the Right to Acquire ("RTA"). The National Housing Federation ("NHF") put an offer to Government in September 2015 in which it proposed the implementation of an extended RTB on a voluntary basis. The Voluntary Right to Buy ("VRtB") was described as a compromise with a view to securing the independence of housing associations and the best deal on compensation (for discounts) and flexibilities (the ability to refuse the VRtB in relation to certain properties).

In the Autumn Statement 2016 it was announced that the Government would fund a large-scale regional pilot of the VRtB for housing association tenants. It was expected that over 3,000 tenants would be able to buy their own home with VRtB discounts under the initial pilot scheme.

The initial pilot scheme in 2016 involved only five housing associations. A second pilot scheme across the Midlands commenced in August 2018 and will run for a period of two years. The second pilot scheme is aimed at testing two aspects of the voluntary agreement that the original pilot scheme did not cover, namely:

- one-for-one replacement; and
- portability of discounts.

The wider terms of the overall extension of RTB and therefore any consideration of the impact of RTB or RTA on valuations would be speculative. We consider it imprudent to reflect additional value from capital receipts and we have therefore assumed that neither RTB nor RTA will be available to exercise at the date of valuation.

4.10 Outgoings

In forming our opinion of the net rental income generated by the Portfolio, we have considered the following outgoings:

- bad debts, voids and arrears;
- cost of maintenance and repairs; and
- management and administration expenses.

We emphasise that, under the definitions of the bases of valuation we have been instructed to adopt, we are not valuing the Borrower's stewardship of the stock, rather we are assessing what a hypothetical purchaser in the market would pay for the stock, based on the market's judgement of the capabilities of the Portfolio.

The assumptions we have made in our appraisal reflect our opinion of the view the market would adopt on the future performance of the Portfolio. In forming our opinion, we have had regard to other recent valuations we have undertaken of comparable stock.

4.11 Bad Debts and Voids

We have incorporated into our valuations the potential for future voids and bad debts. Any loss of income for both void properties and bad debts is reflected in a deduction made from the gross rental income.

The rates applied take into consideration the figures in the 2018 Global Accounts data provided by the Regulator of Social Housing and are similar to allowances used by other RPs providing a management and maintenance service in the areas where the properties are situated.

The 2018 Global Accounts data shows that across the whole affordable housing sector, RPs have lost approximately 0.69% of their gross income through bad debts and 1.35% through void losses. Both of these figures reflect a slight decrease from the previous two years.

In our MV-T valuations we are assuming greater increases in rents than a social landlord would impose. In our opinion, these rent increases would inevitably be reflected in a higher level of voids and bad debts than would otherwise be the case. The associated risk has been factored into our MV-T discount rate.

The average rates we have adopted for bad debts and voids as a percentage of gross income for our EUV-SH valuations are between 2.0% and 2.5% and 8.0% for our MV-T valuations.

4.12 Management Costs

We have adopted rates for management and administration based on our experience of other RPs operating in similar areas to the Borrower. Our rates are subject to an annual inflator of 0.5% (real) for the duration of the cashflow reflecting long-term earnings, growth predictions and potential management savings.

From the information provided in the 2018 Global Accounts, the average cost of management across the sector is £1,020 per unit and the average management cost per unit for the Borrower is £967 per annum.

In arriving at our opinion of value, we are assessing what a hypothetical purchaser in the market would pay for the properties, and in our experience, bids are likely to reflect a marginal approach to management costs. That is, the incremental cost to the organisation of managing the acquired stock is likely to be significantly less than the organisation's overall unit cost. Furthermore, a growth in stock numbers could give rise to potential economies of scale, rationalisation of services and other efficiencies which would reduce unit costs.

Taking the above into account, we have adopted an average rate of £625 per unit for management and administration in our valuations on the basis of EUV-SH.

We have assumed that a mortgagee in possession would expect to spend 10.0% of rental income on management and administration in our valuations on the basis of MV-T.

4.13 Repairs and Maintenance

Although the majority of the properties are generally in a reasonable or good condition, renewal, day-to-day and cyclical maintenance will be required to keep the stock in its present condition.

From the information provided in the 2018 Global Accounts, the total average cost of carrying out major repairs, planned and routine maintenance across the sector is £1,830 per unit and the average maintenance cost per unit for the Borrower is £1,599 per annum. These Global Accounts figures are an increase on 2017 but lower on average than in 2016.

The above figures are broad averages; costs will vary according to a property's age, type, size and form of construction. In particular, the profile of expenditure will be different for a newly built property compared to an older property. The former should only require modest routine maintenance over the first 5 to 10 years of its life,

with major repairs only arising from years 15 to 20. Hence there is a low-start cost profile, rising steeply in the medium term, whilst an older property is likely to have a flatter profile with a higher starting point.

In accordance with section 3.3 we have had due consideration to the age and construction type for each of the tenure types in our valuations.

The following table sets out the average cost assumptions we have made in the first year of our EUV-SH cashflows. All of our appraisals assume that these costs will inflate at 1.0% (real) per annum.

| Category of Expenditure | Period | Rented Properties |
|----------------------------|-------------|----------------------|
| Major repairs and renewals | Year 1 | £709 |
| Cyclical repairs | Year 1 | £327 |
| Day-to-day repairs | Year 1 | £358 |
| Total Average Costs | Year 1 only | £1,393 |

We have adopted higher costs for major repairs in the first 2 years of our MV-T valuations as some of the properties will require refurbishment and redecoration in order to attract buyers or to be let in the private residential market. After this initial period, our costs settle to a lower level similar to the costs used in our EUV-SH valuation.

4.14 Discount Rate

Our cashflow valuations are based on constant prices and therefore explicitly exclude inflation. The chosen discount rate reflects our judgement of the economic conditions at the time of the valuation and the level of risk involved in each cashflow, taking all factors and assumptions into account. To determine the risk involved we have looked at:

- the sustainability of the existing rental income;
- the likely rate of future rental growth;
- the condition of the Portfolio;
- the level of outgoings required to maintain the maximum income stream;
- the likely performance of the Portfolio in relation to its profile and location;
- the real cost of borrowing; and
- the long-term cost of borrowing.

For our EUV-SH valuations of the rented properties we have adopted real discount rates of between 5.5% and 6.0% on net rental income.

In our MV-T model we have adopted a higher rate on rental income to reflect additional risk resulting from the significant rental growth that we have assumed during the first 1 to 3 years. In addition, we have adopted a higher rate on income from sales to reflect the additional premium on the yield which an investor would expect from a sales income stream.

We have adopted real discount rates of between 6.5% and 7.5% (rental income), and between 9.5% and 9.75% (sales) for our MV-T cashflows.

5 Valuation Commentary - Shared Ownership

5.1 Introduction

There are 1,028 shared ownership properties within the Portfolio. The Borrower currently owns approximately 56.1% of the equity in the units and a rent is charged on this percentage.

5.2 Rental Levels

According to the information provided by the Borrower, the average gross weekly rental level is £58.88 against the average retained equity. All rents are expressed on the basis of 52 rent weeks per year.

We have not included the value of any current or future ground rent income in our valuations.

5.3 Rental Growth

The RSH's restriction on future rental growth through section 2.4.5 of the Capital Funding Guide allows a maximum of 0.5% real growth per annum only. The imposition of this formula effectively constrains the net present value of the cashflow to the basis of EUV-SH.

It should also be noted that although, in general, rents in the sector will be linked to CPI, the rents for shared ownership properties will grow as set out in the signed leases for each property. We have not had sight of these leases and assume that they have the standard rent review provisions (upwards only, indexed linked at RPI plus 0.5%) set out in the model shared ownership lease, published by the National Housing Federation.

We have grown rents at a rate of RPI plus 0.5% in line with this guidance and the terms of the existing leases.

5.4 Outgoings

In forming an opinion of the net rental income generated by the Portfolio, we have allowed 1.0% of gross rental income for management.

5.5 Voids and Bad Debts

We understand that all of the properties are now let and so we would not expect any voids going forward. We have allowed for the incidence of bad debts in the discount rate.

5.6 Repairs and Maintenance

We have assumed any repair obligations will lie with the leaseholders. We would expect that repair/renewal, dayto-day and cyclical maintenance would be required to keep the stock in its present condition. However, we have assumed that, where appropriate, service charge income fully covers expenditure.

5.7 Discount Rate

For our EUV-SH valuation we have adopted a discount rate of 5.25% on the rental income and 8.0% on sales.

5.8 Rate of Sales

We have adopted what we would expect to be a long-term sustainable rate of sales of further tranches over the 50 years of our cashflow model. We have assumed that equity is sold in 25% tranches.

The rates we have adopted in our cashflow are as follows:

| Years | Tranche Sales p.a. |
|------------------------|-----------------------|
| Sales rate (yrs 0-2) | 25 tranche sales p.a. |
| Sales rate (yrs 3-15) | 50 tranche sales p.a. |
| Sales rate (yrs 16-39) | 25 tranche sales p.a. |
| Sales rate (yrs 40-50) | 10 tranche sales p.a. |

It is difficult to judge when tenants will purchase additional tranches so the income from sales proceeds has been discounted at a higher rate, in line with section 5.7, to reflect the additional risk of realising the value. However, it should be noted that in our valuation, the majority of the value (circa 61.2%) is attributed to the rental income.

6 Valuation

6.1 Background

We have prepared our valuations on the following bases:

- Existing Use Value for Social Housing ("EUV-SH"); and
- Market Value subject to existing Tenancies ("MV-T").

Our valuations have been prepared in accordance with the RICS Red Book.

Apportionments of the valuations have been calculated as arithmetic apportionments and are included in the schedules at Appendix 1. This is a portfolio valuation, and no valuation of individual properties has been performed.

In forming our opinion of the value of the Portfolio as a whole, we have neither applied a discount for quantum nor added a premium to reflect break-up potential.

The definitions of the bases of valuation are set out in full in section 7 of this Report.

6.2 Asset Value for Loan Security Purposes

Our valuation of all 2,278 properties being valued on the basis of EUV-SH, in aggregate as at the date of valuation, is:

£179,400,000

(one hundred and seventy nine million, four hundred thousand pounds)

Our valuation of all 1,872 properties being valued on the basis of MV-T, in aggregate as at the date of valuation, is:

£219,280,000

(two hundred and nineteen million, two hundred and eighty thousand pounds)

Freehold Properties

Our valuation of the 2,060 freehold properties that have been valued on the basis of EUV-SH, in aggregate as at the date of valuation, is:

£162,610,000

(one hundred and sixty two million, six hundred and ten thousand pounds)

Our valuation of the 1,752 freehold properties that have been valued on the basis of MV-T, in aggregate as at the date of valuation, is:

£206,610,000

(two hundred and six million, six hundred and ten thousand pounds)

Leasehold Properties

Our valuation of the 218 leasehold properties that have been valued on the basis of EUV-SH, in aggregate as at the date of valuation, is:

£16,790,000

(sixteen million, seven hundred and ninety thousand pounds)

Our valuation of the 120 leasehold properties that have been valued on the basis of MV-T, in aggregate as at the date of valuation, is:

£12,670,000

(twelve million, six hundred and seventy thousand pounds)

6.3 Asset Value by Tenure

Our valuation of each individual tenure is shown in the following table:

Freehold Properties

| Category | Unit Count | Basis of Value | EUV-SH | MV-T |
|--|---------------|----------------|--------------|--------------|
| Affordable Rent Restricted | 207 | EUV-SH | £20,970,000 | - |
| Affordable Rent Unrestricted | 108 | MV-T | £12,420,000 | £16,860,000 |
| General Needs Restricted | 844 | EUV-SH | £66,090,000 | - |
| General Needs Unrestricted | 1,355 | MV-T | £90,450,000 | £162,560,000 |
| Housing for Older Persons Restricted | 20 | EUV-SH | £1,060,000 | - |
| Housing for Older Persons Unrestricted | 160 | MV-T | £6,550,000 | £9,870,000 |
| Intermediate Rent Restricted | 28 | EUV-SH | £3,370,000 | - |
| Intermediate Rent Unrestricted | 17 | MV-T | £1,680,000 | £2,500,000 |
| Market Rent Unrestricted | 40 | MV-T | - | £5,740,000 |
| Mortgage Rescue Unrestricted | 51 | MV-T | £5,150,000 | £7,310,000 |
| Supported Restricted | 14 | EUV-SH | £670,000 | - |
| Supported Unrestricted | 21 | MV-T | £1,110,000 | £1,770,000 |
| Shared Ownership | 947 | EUV-SH | £70,450,000 | - |
| Total | 3,812 | - | £279,970,000 | £206,610,000 |

Leasehold Properties

| Category | Unit Count | Basis of Value | EUV-SH | MV-T |
|--------------------------------|---------------|----------------|-------------|-------------|
| Affordable Rent Restricted | 6 | EUV-SH | £700,000 | - |
| Affordable Rent Unrestricted | 17 | MV-T | £1,240,000 | £1,590,000 |
| General Needs Restricted | 52 | EUV-SH | £4,210,000 | - |
| General Needs Unrestricted | 98 | MV-T | £6,140,000 | £10,430,000 |
| Intermediate Rent Restricted | 71 | EUV-SH | £5,910,000 | - |
| Intermediate Rent Unrestricted | 3 | MV-T | £300,000 | £460,000 |
| Mortgage Rescue Unrestricted | 1 | MV-T | £70,000 | £100,000 |
| Supported Restricted | 8 | EUV-SH | £450,000 | - |
| Supported Unrestricted | 1 | MV-T | £60,000 | £90,000 |
| Shared Ownership | 81 | EUV-SH | £5,520,000 | - |
| Total | 338 | - | £24,600,000 | £12,670,000 |

7 Bases of Valuation

Our valuations have been prepared in accordance with the RICS Red Book.

7.1 Existing Use Value for Social Housing

The basis of Existing Use Value for Social Housing is defined in UK VPGA 7 of the RICS Valuation Global Standards 2017 – UK National Supplement as follows:

"Existing use value for social housing (EUV-SH) is an opinion of the best price at which the sale of an interest in a property would have been completed unconditionally for a cash consideration on the valuation date, assuming:

- a willing seller;
- that prior to the valuation date there had been a reasonable period (having regard to the nature of the property and the state of the market) for the proper marketing of the interest for the agreement of the price and terms and for the completion of the sale;
- that the state of the market, level of values and other circumstances were on any earlier assumed date of exchange of contracts, the same as on the date of valuation;
- that no account is taken of any additional bid by a prospective purchaser with a special interest;
- that both parties to the transaction had acted knowledgeably, prudently and without compulsion;
- that the property will continue to be let by a body pursuant to delivery of a service for the existing use;
- the vendor would only be able to dispose of the property to organisations intending to manage their housing stock in accordance with the regulatory body's requirements;
- that properties temporarily vacant pending re-letting should be valued, if there is a letting demand, on the basis that the prospective purchaser intends to re-let them, rather than with vacant possession; and
- that any subsequent sale would be subject to all the same assumptions above."

7.2 Market Value

The basis of Market Value is defined in VPS 4.4 of the Red Book as follows:

"The estimated amount for which an asset or liability should exchange on the valuation date between a willing buyer and a willing seller in an arm's length transaction after proper marketing and where the parties had each acted knowledgeably, prudently and without compulsion."

Market Value subject to Tenancies is in accordance with the above definition, with the addition of the point below:

"That the properties would be subject to any secure or assured tenancies that may prevail, together with any other conditions or restrictions to which property may be subject."

7.3 Expenses

No allowance is made in our valuations for any expenses of realisation.

7.4 Tax

No allowance is made in our valuations for any liability for payment of Corporation Tax, or for any liability for Capital Gains Tax, whether existing or which may arise in the future.

The transfer of properties between RPs is exempt from Stamp Duty Land Tax ("SDLT"). Our MV-T valuations include fees of 3.0% on individual unit sales, however we have not included SDLT or other costs of acquisition within our valuation.

7.5 VAT

Our valuations are exclusive of VAT on disposal.

8 Sources of Verification of Information

8.1 General

We have relied upon the description, tenancy type and current rental income provided to us by the Borrower and we have been unable to verify the accuracy of that data.

8.2 Tenure

Unless otherwise stated in this Report, the Borrower holds a freehold interest or long leasehold interest with not less than 80 years unexpired in respect of its properties. We confirm that there will be no material difference in the MV-T and EUV-SH cashflow valuations between these two holding interests.

8.3 Title

We have reviewed the certificates of title prepared by Winckworth Sherwood LLP and Wright Hassall LLP (the "Certificates") and can confirm that our valuations fully reflect the disclosures contained therein.

In respect of each property that we have valued on the basis of MV-T we confirm that we have reviewed the Certificates and confirm that each such property can be disposed of on an unfettered basis by a mortgagee, a chargee or receiver (howsoever appointed) (meaning subject only to existing tenancies disclosed in the Certificates but not subject to any security interest, option of other encumbrance or to any restriction preventing or restricting its sale to or use by any person for residential use).

8.4 Nomination Agreements

Our valuations are prepared on the basis that there are no nomination agreements. If any nomination rights are found to be in existence, they are assumed not to be binding on a mortgagee in possession unless otherwise stated in this Report

8.5 Measurements/Floor Areas

We have not measured the properties, this being outside the scope of a valuation of a portfolio of this nature, unless otherwise stated in this Report.

However, where measurements have been undertaken, we have adhered to the RICS Code of Measuring Practice, 6th edition, except where we specifically state that we have relied on another source. The areas adopted are purely for the purpose of assisting us in forming an opinion of capital value. They should not be relied upon for other purposes nor used by other parties without our written authorisation.

Where floor areas have been provided to us, we have relied upon these and have assumed that they have been properly measured in accordance with the Code of Measuring Practice referred to above.

8.6 Structural Surveys

Unless expressly instructed, we do not carry out a structural survey, nor do we test the services and we, therefore, do not give any assurance that any property is free from defect. We seek to reflect in our valuations any readily apparent defects or items of disrepair, which we note during our inspection, or costs of repair which are brought to

our attention. Otherwise, we assume that each building is structurally sound and that there are no structural, latent or other material defects.

In our opinion the economic life of each property should exceed 50 years providing the properties are properly maintained.

8.7 Deleterious Materials

We do not normally carry out or commission investigations on site to ascertain whether any building was constructed or altered using deleterious materials or techniques (including, by way of example high alumina cement concrete, woodwool as permanent shuttering, calcium chloride or asbestos). Unless we are otherwise informed, our valuations are on the basis that no such materials or techniques have been used.

8.8 Site Conditions

We do not normally carry out or commission investigations on site in order to determine the suitability of ground conditions and services for the purposes for which they are, or are intended to be, put; nor do we undertake archaeological, ecological or environmental surveys. Unless we are otherwise informed, our valuations are on the basis that these aspects are satisfactory and that, where development is contemplated, no extraordinary expenses, delays or restrictions will be incurred during the construction period due to these matters.

8.9 Environmental Contamination

Unless expressly instructed, we do not carry out or commission site surveys or environmental assessments, or investigate historical records, to establish whether any land or premises are, or have been, contaminated. Therefore, unless advised to the contrary, our valuations are carried out on the basis that properties are not affected by environmental contamination. However, should our site inspection and further reasonable enquiries during the preparation of the valuation lead us to believe that the land is likely to be contaminated we will discuss our concerns with you.

8.10 Japanese Knotweed

Our inspections are for valuation purposes only and carried out on an external and internal sample basis only, therefore we cannot confirm whether invasive vegetation has been or is present on the site, our valuation assumes that none exists within the demise or proximity of any of the properties.

8.11 Energy Performance Certificates (EPCs)

We have not been provided with copies of any Energy Performance Certificates by the Borrower. The Energy Efficiency (Private Rented Property) (England and Wales) Regulations 2015 make it unlawful for landlords in the private rented sector to let properties that have an EPC rating of F or G, from 1 April 2018. The Regulations do not apply to the majority of properties owned by RPs. Based on our inspections and our wider knowledge of energy ratings within the social housing sector, we do not consider this issue to present a material valuation risk.

8.12 Market Rental Values

Our assessment of rental values is formed purely for the purposes of assisting in the formation of an opinion of MV-T and is generally on the basis of Market Rent, as defined in the "the Red Book". Such figures should not be used for any other purpose other than in the context of this valuation.

8.13 Insurance

Unless expressly advised to the contrary we assume that appropriate cover is and will continue to be available on commercially acceptable terms.

8.14 Planning

We have prepared our valuations on the basis that each property exists in accordance with a valid planning permission.

8.15 The Equality Act

From our inspections the properties appear to comply with the requirements of the Equality Act 2010.

8.16 Outstanding Debts

In the case of property where construction works are in hand, or have recently been completed, we do not normally make allowance for any liability already incurred, but not yet discharged, in respect of completed works, or obligations in favour of contractors, subcontractors or any members of the professional or design team.

8.17 Services

We do not normally carry out or commission investigations into the capacity or condition of services. Therefore, we assume that the services, and any associated controls or software, are in working order and free from defect. We also assume that the services are of sufficient capacity to meet current and future needs.

8.18 Plans and Maps

All plans and maps included in our Report are strictly for identification purposes only, and, whilst believed to be correct, are not guaranteed and must not form part of any contract. All are published under licence and may include mapping data from Ordnance Survey © Crown Copyright. All rights are reserved.

8.19 Compliance with Building Regulations and Statutory Requirements

Unless otherwise stated in our Report none of the properties are of 6 storeys or more or are subject to any remedial works in the wake of the Grenfell Tower disaster of June 2017. We have therefore assumed that the properties conform to the Fire Precaution Regulations and any other statutory requirements.

Appendix 1 Property Schedule

| Valuer: | JLL |
|--------------------|---------------------------------------|
| Borrower: | Sovereign Housing Association Limited |
| Issuer: | Sovereign Housing Capital Plc |
| Date of Valuation: | 31 October 2019 |

| | | | | | | | | Bedroom | Basis of | | |
|----------------------|---|------------------|----------------------------|----------------------|----------------------|------------------------|----------------|---------|--------------|--------------------|----------------------|
| New ActiveH Asset ID | Address | County | Local Authority | Postcode | Title Number | Freehold or Leasehold? | Asset Type | Numbers | Valuation | EUV-SH | MV-T |
| 53 | 17 Burnleigh Gardens, Holly Lane Ashley, New Milton | Hampshire | New Forest | BH25 5RE | HP373056 | Freehold | House | 3 | MV-T | £78,077 | £142,047 |
| 54 | 59 Keeble Road, Kinson, Bournemouth | Dorset | Bournemouth | BH10 7HX | DT212616 | Freehold | House | 3 | MV-T | £73,805 | £140,509 |
| 55 | 61 Keeble Road, Kinson, Bournemouth | Dorset | Bournemouth | BH10 7HX | DT212616 | Freehold | Bungalow | 1 | MV-T | £66,208 | £120,454 |
| 92 | 49 Keeble Road, Kinson, Bournemouth | Dorset | Bournemouth | BH10 7HX | DT212616 | Freehold | House | 2 | MV-T | £63,973 | £116,387 |
| 93 | 66 Keeble Road, Kinson, Bournemouth | Dorset | Bournemouth | BH10 7HJ | DT212616 | Freehold | Flat | 2 | MV-T | £61,957 | £112,720 |
| 155 | 65 Keeble Road, Kinson, Bournemouth | Dorset | Bournemouth | BH10 7HJ | DT212616 | Freehold | Bungalow | 1 | MV-T | £64,864 | £118,009 |
| 221 | 22 Burnleigh Gardens, Holly Lane Ashley, New Milton | Hampshire | New Forest | BH25 5RE | HP373056 | Freehold | House | 3 | MV-T | £78,077 | £142,047 |
| 252 | 69 Keeble Road, Kinson, Bournemouth | Dorset | Bournemouth | BH10 7HX | DT212616 | Freehold | Bungalow | 2 | MV-T | £65,104 | £125,974 |
| 253 | 71 Keeble Road, Kinson, Bournemouth | Dorset | Bournemouth | BH10 7HX | DT212616 | Freehold | Bungalow | 2 | MV-T | £65,104 | £125,974 |
| 297 | 63 Keeble Road, Kinson, Bournemouth | Dorset | Bournemouth | BH10 7HX | DT212616 | Freehold | Bungalow | 1 | MV-T | £66,048 | £120,164 |
| 335 | 68 Keeble Road, Kinson, Bournemouth | Dorset | Bournemouth | BH10 7HJ | DT212616 | Freehold | Flat | 2 | MV-T | £61,837 | £112,502 |
| 336 | 70 Keeble Road, Kinson, Bournemouth | Dorset | Bournemouth | BH10 7HJ | DT212616 | Freehold | Flat | 2 | MV-T | £99,729 | £132,447 |
| 410 | 67 Keeble Road, Kinson, Bournemouth | Dorset | Bournemouth | BH10 7HJ | DT212616 | Freehold | Bungalow | 2 | MV-T | £65,104 | £125,974 |
| 439 | 74 Keeble Road, Kinson, Bournemouth | Dorset | Bournemouth | BH10 7HJ | DT212616 | Freehold | Flat | 2 | MV-T | £61,837 | £112,502 |
| 515 | 73 Keeble Road, Kinson, Bournemouth | Dorset | Bournemouth | BH10 7HX | DT212616 | Freehold | Bungalow | 2 | MV-T | £65,104 | £125,974 |
| 546 | 78 Keeble Road, Kinson, Bournemouth | Dorset | Bournemouth | BH10 7HJ | DT212616 | Freehold | Flat | 2 | MV-T MV-T | £61,957 | £112,720 |
| 581 | 72 Keeble Road, Kinson, Bournemouth | Dorset | Bournemouth | BH10 7HJ | DT212616 | Freehold | Flat | - | | £61,837 | £112,502 |
| 618 | 77 Keeble Road, Kinson, Bournemouth | Dorset | Bournemouth | BH10 7HX | DT212616 | Freehold | House | 2 | MV-T | £65,104 | £118,445 |
| 681 | 76 Keeble Road, Kinson, Bournemouth | Dorset | Bournemouth | BH10 7HJ | DT212616 | Freehold | Flat | 2 | MV-T | £61,837 | £112,502 |
| 709 | 83 Keeble Road, Kinson, Bournemouth | Dorset | Bournemouth | BH10 7HX | DT212616 | Freehold | House | 2 | MV-T | £65,104 | £118,445 |
| 778 | 82 Keeble Road, Kinson, Bournemouth | Dorset | Bournemouth | BH10 7HJ | DT212616 | Freehold | House | 2 | MV-T | £65,104 | £118,445 |
| 803 | 87 Keeble Road, Kinson, Bournemouth | Dorset | Bournemouth | BH10 7HX | DT212616 | Freehold | House | 2 | MV-T | £65,104 | £118,445 |
| 844 | 79 Keeble Road, Kinson, Bournemouth | Dorset | Bournemouth | BH10 7HX | DT212616 | Freehold | House | 2 | MV-T | £65,104 | £118,445 |
| 845 | 81 Keeble Road, Kinson, Bournemouth | Dorset | Bournemouth | BH10 7HX | DT212616 | Freehold | House | 2 | MV-T | £65,104 | £118,445 |
| 879 | 86 Keeble Road, Kinson, Bournemouth | Dorset | Bournemouth | BH10 7HJ | DT212616 | Freehold | House | 3 | MV-T | £73,805 | £140,509 |
| 948 | 85 Keeble Road, Kinson, Bournemouth | Dorset | Bournemouth | BH10 7HX | DT212616 | Freehold | House | 2 | MV-T | £65,104 | £118,445 |
| 977 | 75 Keeble Road, Kinson, Bournemouth | Dorset | Bournemouth | BH10 7HX | DT212616 | Freehold | House | 2 | MV-T | £65,104 | £118,445 |
| 978 | 92 Keeble Road, Kinson, Bournemouth | Dorset | Bournemouth | BH10 7HJ | DT212616 | Freehold | House | 3 | MV-T | £73,805 | £140,509 |
| 1011 | 84 Keeble Road, Kinson, Bournemouth | Dorset | Bournemouth | BH10 7HJ | DT212616 | Freehold | House | 2 | MV-T | £111,773 | £151,029 |
| 1045 | 89 Keeble Road, Kinson, Bournemouth | Dorset | Bournemouth | BH10 7HX | DT212616 | Freehold | House | 2 | MV-T | £65,104 | £118,445 |
| 1111 | 88 Keeble Road, Kinson, Bournemouth | Dorset | Bournemouth | BH10 7HJ | DT212616 | Freehold | House | 3 | MV-T | £74,551 | £140,509 |
| 1112 | 90 Keeble Road, Kinson, Bournemouth | Dorset | Bournemouth | BH10 7HJ | DT212616 | Freehold | House | 3 | MV-T | £73,805 | £140,509 |
| 1147 | 80 Keeble Road, Kinson, Bournemouth | Dorset | Bournemouth | BH10 7HJ | DT212616 | Freehold | Flat | 2 | MV-T | £61,837 | £112,502 |
| 1213 | 94 Keeble Road, Kinson, Bournemouth | Dorset | Bournemouth | BH10 7HJ | DT212616 | Freehold | Bungalow | 2 | MV-T | £65,104 | £125,974 |
| 1312 | 98 Keeble Road, Kinson, Bournemouth | Dorset | Bournemouth | BH10 7HJ | DT212616 | Freehold | House | 2 | MV-T | £65,104 | £118,445 |
| 1375 | 100 Keeble Road, Kinson, Bournemouth | Dorset | Bournemouth | BH10 7HJ | DT212616 | Freehold | House | 2 | MV-T | £65,104 | £118,445 |
| 1401 | Flat 4 Aynsley Court, Charlton Road, Southampton | Hampshire | Southampton | SO15 5LP | HP184215 | Freehold | Flat | 1 | MV-T | £48,173 | £73,033 |
| 1464 | Flat 3 Aynsley Court, Charlton Road, Southampton | Hampshire | Southampton | SO15 5LP | HP184215 | Freehold | Flat | 1 | MV-T | £48,173 | £73,033 |
| 1478 | 104 Keeble Road, Kinson, Bournemouth | Dorset | Bournemouth | BH10 7HJ | DT212616 | Freehold | House | 2 | MV-T | £65,104 | £118,445 |
| 1539 | Flat 2 Aynsley Court, Charlton Road, Southampton | Hampshire | Southampton | SO15 5LP | HP184215 | Freehold | Flat | 1 | MV-T | £47,746 | £72,385 |
| 1567 | Flat 7 Aynsley Court, Charlton Road, Southampton | Hampshire | Southampton | SO15 5LP | HP184215 | Freehold | Flat | 1 | MV-T | £46,929 | £71,147 |
| 1604 | Flat 1 Aynsley Court, Charlton Road, Southampton | Hampshire | Southampton | SO15 5LP | HP184215 | Freehold | Flat | 1 | MV-T | £50,133 | £74,491 |
| 1618 | 102 Keeble Road, Kinson, Bournemouth | Dorset | Bournemouth | BH10 7HJ | DT212616 | Freehold | House | 2 | MV-T | £65,104 | £118,445 |
| 1644 | Flat 6 Aynsley Court, Charlton Road, Southampton | Hampshire | Southampton | SO15 5LP | HP184215 | Freehold | Flat | 1 | MV-T | £46,243 | £70,108 |
| 1678 | 1 Keeble Close, Bournemouth | Dorset | Bournemouth | BH10 7JZ | DT212616 | Freehold | House | 2 | MV-T | £65,104 | £118,445 |
| 1679 | 96 Keeble Road, Kinson, Bournemouth | Dorset | Bournemouth | BH10 7HJ | DT212616 | Freehold | House | 2 | MV-T | £65,104 | £118,445 |
| 1701 | Flat 5 Aynsley Court, Charlton Road, Southampton | Hampshire | Southampton | SO15 5LP | HP184215 | Freehold | Flat | 1 | MV-T | £48,173 | £73,033 |
| 1709 | 106 Keeble Road, Kinson, Bournemouth | Dorset | Bournemouth | BH10 7HJ | DT212616 | Freehold | House | 2 | MV-T | £65,104 | £118,445 |
| 1734 | Flat 12 Aynsley Court, Charlton Road, Southampton | Hampshire | Southampton | SO15 5LP | HP184215 | Freehold | Flat | 1 | MV-T | £48,020 | £72,801 |
| 1774 | 5 Keeble Close, Bournemouth | Dorset | Bournemouth | BH10 7JZ | DT212616 | Freehold | House | 2 | MV-T | £65,104 | £118,445 |
| 1790 | 9 Aynsley Court, Charlton Road, Southampton | Hampshire | Southampton | SO15 5LP | HP184215 | Freehold | Flat | 1 | MV-T | £48,025 | £72,809 |
| 1791 | Flat 11 Aynsley Court, Charlton Road, Southampton | Hampshire | Southampton | SO15 5LP | HP184215 | Freehold | Flat | 1 | MV-T | £48,020 | £72,801 |
| 1833 | 4 Keeble Close, Bournemouth | Dorset | Bournemouth | BH10 7JZ | DT212616 | Freehold | House | 2 | MV-T | £65,104 | £118,445 |
| 1854 | Flat 10 Aynsley Court, Charlton Road, Southampton | Hampshire | Southampton | SO15 5LP | HP184215 | Freehold | Flat | 1 | MV-T | £48,020 | £72,801 |
| 1878 | Flat 15 Aynsley Court, Charlton Road, Southampton | Hampshire | Southampton | SO15 5LP | HP184215 | Freehold | Flat | 1 | MV-T | £46,449 | £70,420 |
| 1889 | 3 Keeble Close, Bournemouth | Dorset | Bournemouth | BH10 7JZ | DT212616 | Freehold | House | 3 | MV-T | £73,805 | £140,509 |
| | | | | | | | | | | | |
| 1927 1928 | 8 Keeble Close, Bournemouth 10 Keeble Close, Bournemouth | Dorset Dorset | Bournemouth Bournemouth | BH10 7JZ BH10 7JZ | DT212616 DT212616 | Freehold Freehold | House House | 2 | MV-T MV-T | £65,104 £63.487 | £118,445 £116,283 |

| JLL |
|---------------------------------------|
| Sovereign Housing Association Limited |
| Sovereign Housing Capital Plc |
| 31 October 2019 |
| |

| | | | | | | | | Bedroom | Basis of | | |
|----------------------|--|-----------|-----------------|----------|----------------------|------------------------|---------------|---------|--------------|----------|----------------------|
| New ActiveH Asset ID | Address | County | Local Authority | Postcode | Title Number | Freehold or Leasehold? | Asset Type | Numbers | Valuation | EUV-SH | MV-T |
| 1947 | Flat 14 Aynsley Court, Charlton Road, Southampton | Hampshire | Southampton | SO15 5LP | HP184215 | Freehold | Flat | 1 | MV-T | £48,025 | £72,809 |
| 1953 | 2 Meredith Close, Christchurch, | Dorset | Christchurch | BH23 3TX | DT211652 | Freehold | House | 3 | MV-T | £80,997 | £147,360 |
| 1954 | 2 Keeble Close, Bournemouth | Dorset | Bournemouth | BH10 7JZ | DT212616 | Freehold | House | 3 | MV-T | £73,805 | £140,509 |
| 1987 | 7 Keeble Close, Bournemouth | Dorset | Bournemouth | BH10 7JZ | DT212616 | Freehold | House | 2 | MV-T | £65,104 | £118,445 |
| 2011 | 1 Meredith Close, Christchurch, | Dorset | Christchurch | BH23 3TU | DT211652 | Freehold | House | 3 | MV-T | £80,252 | £146,005 |
| 2036 | 6 Keeble Close, Bournemouth | Dorset | Bournemouth | BH10 7JZ | DT212616 | Freehold | House | 2 | MV-T | £65,104 | £118,445 |
| 2060 | Flat 8 Aynsley Court, Charlton Road, Southampton | Hampshire | Southampton | SO15 5LP | HP184215 | Freehold | Flat | 1 | MV-T | £45,384 | £68,805 |
| 2067 | 13 Keeble Close, Bournemouth | Dorset | Bournemouth | BH10 7JZ | DT212616 | Freehold | Bungalow | 2 | MV-T | £65,104 | £125,974 |
| 2097 | 5 Meredith Close, Christchurch, | Dorset | Christchurch | BH23 3TU | DT211652 | Freehold | House | 3 | MV-T | £80,997 | £147,360 |
| 2129 | 12 Keeble Close, Bournemouth | Dorset | Bournemouth | BH10 7JZ | DT212616 | Freehold | Bungalow | 2 | MV-T | £112,899 | £152,549 |
| 2159 | 4 Meredith Close, Christchurch, | Dorset | Christchurch | BH23 3TX | DT211652 | Freehold | House | 3 | MV-T | £80,997 | £147,360 |
| 2160 | 17 Keeble Close, Bournemouth | Dorset | Bournemouth | BH10 7JZ | DT212616 | Freehold | House | 3 | MV-T | £73,805 | £140,509 |
| 2187 | 9 Meredith Close, Christchurch, | Dorset | Christchurch | BH23 3TU | DT211652 | Freehold | House | 3 | MV-T | £80,997 | £147,360 |
| 2188 | 11 Keeble Close, Bournemouth | Dorset | Bournemouth | BH10 7JZ | DT212616 | Freehold | Bungalow | 2 | MV-T | £65,104 | £125,974 |
| 2213 | Flat 13 Aynsley Court, Charlton Road, Southampton | Hampshire | Southampton | SO15 5LP | HP184215 | Freehold | Flat | 1 | MV-T | £47,134 | £71,458 |
| 2222 | 3 Meredith Close, Christchurch, | Dorset | Christchurch | BH23 3TU | DT211652 | Freehold | House | 2 | MV-T | £72,907 | £132,642 |
| 2223 | 16 Keeble Close, Bournemouth | Dorset | Bournemouth | BH10 7JZ | DT212616 | Freehold | House | 3 | MV-T | £73,805 | £140,509 |
| 2257 | 8 Meredith Close, Christchurch, | Dorset | Christchurch | BH23 3TX | DT211652 | Freehold | House | 3 | MV-T | £80,997 | £147,360 |
| 2258 | 10 Meredith Close, Christchurch, | Dorset | Christchurch | BH23 3TX | DT211652 | Freehold | House | 2 | MV-T | £72,295 | £131,529 |
| 2285 | 15 Keeble Close, Bournemouth | Dorset | Bournemouth | BH10 7JZ | DT212616 | Freehold | House | 2 | MV-T | £65,104 | £118,445 |
| 2311 | 7 Meredith Close, Christchurch, | Dorset | Christchurch | BH23 3TU | DT211652 | Freehold | House | 3 | MV-T | £80,997 | £147,360 |
| 2346 | 14 Meredith Close, Christchurch, | Dorset | Christchurch | BH23 3TX | DT211652 | Freehold | Flat | 1 | MV-T | £54,712 | £99,539 |
| 2410 | 9 Keeble Close, Bournemouth | Dorset | Bournemouth | BH10 7JZ | DT212616 | Freehold | House | 2 | MV-T | £65,104 | £118,445 |
| 2438 | 18 Meredith Close, Christchurch, | Dorset | Christchurch | BH23 3TX | DT211652 | Freehold | Flat | 1 | MV-T | £54,712 | £99,539 |
| 2439 | 18 Keeble Close, Bournemouth | Dorset | Bournemouth | BH10 7JZ | DT212616 | Freehold | House | 2 | MV-T | £65,104 | £118,445 |
| 2470 | 12 Meredith Close, Christchurch, | Dorset | Christchurch | BH23 3TX | DT211652 | Freehold | House | 2 | MV-T | £72,295 | £131,529 |
| 2499 | 17 Meredith Close, Christchurch, | Dorset | Christchurch | BH23 3TU | DT211652 | Freehold | House | 3 | MV-T | £80,997 | £147,360 |
| 2500 | 35 Keeble Road, Kinson, Bournemouth | Dorset | Bournemouth | BH10 7HX | DT212616 | Freehold | House | 2 | MV-T | £65,383 | £118,953 |
| 2562 | 16 Meredith Close, Christchurch, | Dorset | Christchurch | BH23 3TX | DT211652 | Freehold | Flat | 1 | MV-T | £54,712 | £99,539 |
| 2563 | 14 Keeble Close, Bournemouth | Dorset | Bournemouth | BH10 7JZ | DT212616 | Freehold | Bungalow | 2 | MV-T | £65,104 | £125,974 |
| 2599 | 6 Meredith Close, Christchurch, | Dorset | Christchurch | BH23 3TX | DT211652 | Freehold | House | 3 | MV-T | £80,997 | £147,360 |
| 2600 | 23 Meredith Close, Christchurch, | Dorset | Christchurch | BH23 3TU | DT211652 | Freehold | Flat | 1 | MV-T | £54,712 | £99,539 |
| 2602 | 39 Keeble Road, Kinson, Bournemouth | Dorset | Bournemouth | BH10 7HJ | DT212616 | Freehold | House | 3 | MV-T | £73,805 | £140,509 |
| 2603 | 41 Keeble Road, Kinson, Bournemouth | Dorset | Bournemouth | BH10 7HX | DT212616 | Freehold | House | 3 | MV-T | £73,805 | £140,509 |
| 2626 | 15 Meredith Close, Christchurch, | Dorset | Christchurch | BH23 3TU | DT212010 | Freehold | House | 3 | MV-T | £80.997 | £147,360 |
| 2658 | 22 Meredith Close, Christchurch, | Dorset | Christchurch | BH23 3TX | DT211052 | Freehold | House | 3 | MV-T | £80,997 | £147,360 |
| 2686 | 3 Burnleigh Gardens, Holly Lane Ashley, New Milton | Hampshire | New Forest | BH25 5RE | HP373056 | Freehold | House | 3 | MV-T | £78,077 | £142,047 |
| 2687 | 45 Keeble Road, Kinson, Bournemouth | Dorset | Bournemouth | BH10 7HX | DT212616 | Freehold | House | 3 | MV-T | £73,805 | £140,509 |
| 2720 | 19 Meredith Close, Christchurch, | Dorset | Christchurch | BH23 3TU | DT212010 | Freehold | House | 2 | MV-T | £72,295 | £131,529 |
| 2721 | 21 Meredith Close, Christchurch, | Dorset | Christchurch | BH23 3TU | DT211652 | Freehold | House | 2 | MV-T | £72,295 | £131,529 |
| 2722 | 37 Keeble Road, Kinson, Bournemouth | Dorset | Bournemouth | BH10 7HX | DT212616 | Freehold | House | 2 | MV-T | £73,805 | £131,529 £140,509 |
| 2759 | 11 Meredith Close, Christchurch, | Dorset | Christchurch | BH23 3TU | DT212616 DT211652 | Freehold | House | 3 | MV-T | £80,997 | £140,309 £147,360 |
| 2759 | 26 Meredith Close, Christchurch, | Dorset | Christchurch | BH23 3TX | DT211652 | Freehold | House | 2 | MV-T | £72.295 | £131,529 |
| 2762 | 2 Burnleigh Gardens, Holly Lane Ashley, New Milton | Hampshire | New Forest | BH25 5RE | HP373056 | Freehold | House | 3 | MV-T | £78,077 | £142,047 |
| 2791 | 20 Meredith Close, Christchurch, | Dorset | Christchurch | BH23 3TX | DT211652 | Freehold | Flat | 1 | MV-T | £54,712 | £99,539 |
| 2792 | | Hampshire | New Forest | BH25 5RE | HP373056 | Freehold | | 3 | MV-T | £78,077 | £142,047 |
| 2820 | 7 Burnleigh Gardens, Holly Lane Ashley, New Milton 25 Meredith Close, Christchurch, | | Christchurch | BH23 3TU | DT211652 | Freehold | House Flat | 3 | MV-T | £54,712 | £142,047 £99,539 |
| | | Dorset | | | | | | - | | | |
| 2822 | 1 Burnleigh Gardens, Holly Lane Ashley, New Milton | Hampshire | New Forest | BH25 5RE | HP373056 | Freehold | House | 3 | MV-T | £78,077 | £142,047 |
| 2823 2860 | 43 Keeble Road, Kinson, Bournemouth | Dorset | Bournemouth | BH10 7HX | DT212616 | Freehold | House | 3 3 | MV-T MV-T | £73,805 | £140,509 |
| | 6 Burnleigh Gardens, Holly Lane Ashley, New Milton | Hampshire | New Forest | BH25 5RE | HP373056 | Freehold | House | 3 | MV-T | £78,077 | £142,047 |
| 2901 2943 | 24 Meredith Close, Christchurch, | Dorset | Christchurch | BH23 3TX | DT211652 | Freehold | House | 3 | MV-I MV-T | £80,997 | £147,360 |
| | 31 Meredith Close, Christchurch, | Dorset | Christchurch | BH23 3TU | DT211652 | Freehold | House | | | £80,997 | £147,360 |
| 2945 | 29 Meredith Close, Christchurch, | Dorset | Christchurch | BH23 3TX | DT211652 | Freehold | Flat | 1 | MV-T | £54,712 | £99,539 |
| 2948 | 5 Burnleigh Gardens, Holly Lane Ashley, New Milton | Hampshire | New Forest | BH25 5RE | HP373056 | Freehold | House | 3 | MV-T | £78,077 | £142,047 |
| 2949 | 47 Keeble Road, Kinson, Bournemouth | Dorset | Bournemouth | BH10 7HX | DT212616 | Freehold | House | 2 | MV-T | £65,104 | £118,445 |
| 2981 | 12 Burnleigh Gardens, Holly Lane Ashley, New Milton | Hampshire | New Forest | BH25 5RE | HP373056 | Freehold | House | 3 | MV-T | £76,194 | £138,621 |
| 3021 | 28 Meredith Close, Christchurch, | Dorset | Christchurch | BH23 3TX | DT211652 | Freehold | House | 2 | MV-T | £72,295 | £131,529 £131,529 |
| 3022 | 30 Meredith Close, Christchurch, | Dorset | Christchurch | BH23 3TX | DT211652 | Freehold | House | 2 | MV-T | £72,295 | |

| Valuer: | JLL |
|--------------------|---------------------------------------|
| Borrower: | Sovereign Housing Association Limited |
| Issuer: | Sovereign Housing Capital Plc |
| Date of Valuation: | 31 October 2019 |
| | |

| 35 35 Christehuch Detect Christehuch B123 JU 07121522 Freehold House 2 1 3051 11 Bornligh Garden, Holy Lane Abley, New Mitton Hough Barbay Nor Forcet HID State | | | | | | | | | Bedroom | Basis of | | |
|---|----------------------|---|-----------|-----------------|----------|--------------|------------------------|------------|---------|------------------|--------------------|----------------------|
| 1510 9 Burning Garden, Kely LackAley, New Mitton Hamphine New Forst HP15 2006 Freehold House 3 1004 13 Isoriely Garden, Kely LackAley, New Mitton Doret Burnermouth HP15 2006 Freehold House 1 1004 13 Isoriely Garden, Kely LackAley, New Mitton Hamphine New Forst HP15 2006 Freehold House 3 H 1318 11 Gardeng Garden, Kely LackAley, New Mitton Hamphine New Forst HP15 2006 Freehold House 3 H 1327 13 Surface Garden, Kely LackAley, New Mitton Hamphine New Forst HP13 2006 Freehold House 3 H 1327 13 Surface Garden, Kely LackAley, New Mitton Doort Chaurtennoth HB13 2017 H711502 Freehold House 3 H 1328 13 Burning Garden, Kely LackAley, New Mitton Hamphine New Forst HB15 2581 HP123050 Freehold House 3 H 1328 14 Burning Garden, Kely LackAley, New Mitton Hamphine New Forst HB12 2581 HP123050 Freehold House 3 <t< th=""><th>New ActiveH Asset ID</th><th>Address</th><th>County</th><th>Local Authority</th><th>Postcode</th><th>Title Number</th><th>Freehold or Leasehold?</th><th>Asset Type</th><th>Numbers</th><th>Valuation</th><th>EUV-SH</th><th>MV-T</th></t<> | New ActiveH Asset ID | Address | County | Local Authority | Postcode | Title Number | Freehold or Leasehold? | Asset Type | Numbers | Valuation | EUV-SH | MV-T |
| 3063 13 Burning Garba, May Lure Ahling, New Miton Humpshine New Forest B0125 362 Frenhold House 3 Image State Sta | | 35 Meredith Close, Christchurch, | Dorset | Christchurch | | | | House | | MV-T | £72,295 | £131,529 |
| 3054 35 Keeble Rood, Kinon, Bournemouth Normet Bunding Karren, Kolly an Adving, New Mitton Hampshire New Forst BH12 578 PF273256 Frenchold House 3 Image Marken, Kolly an Adving, New Mitton Hampshire New Forst BH23 586 PF273256 Frenchold House 3 Image Marken, Kolly an Adving, New Mitton Hampshire New Forst BH23 587 PF273256 Frenchold House 3 Image Marken, Kolly an Adving, New Mitton New Forst BH23 587 PF273256 Frenchold House 3 Image Marken, Kolly an Adving, New Mitton New Forst BH23 578 PF77166 House 3 Image Marken, Kolly an Adving, New Mitton New Forst BH23 578 PF77166 House 3 Image Marken, Kolly an Adving, New Mitton Hampshite New Forst BH23 578 HF737556 Frenchold House 3 Image Marken, House, Adving, New Mitton Hampshite New Forst BH23 578 HF737556 Frenchold House 3 Image Marken, House, Adving, New Mitton Hampshite New Forst BH23 578 HF737556 Frenchold House 3 Image Marken, House, Adving, New Mitton Hampshite New Forst< | 3062 | 9 Burnleigh Gardens, Holly Lane Ashley, New Milton | Hampshire | New Forest | BH25 5RE | HP373056 | Freehold | House | 3 | MV-T | £78,077 | £142,047 |
| 1313 15 Burnigh Garden, Holy Lane Abliny, New Milton Hampphine New Forst BH25 S42 HP372056 Frendel Moze 3 1337 13 Burnigh Garden, Holy Lane Abliny, New Milton Hampphine New Forst BH25 S42 HP372056 Frendel House 3 Image Sampet Sa | | | Hampshire | | | | | House | - | MV-T | £78,077 | £142,047 |
| 3133 8 Burning Graden, Kely Lane Akling, New Milton Hampshine New Forcet BI25 S8E HP37056 Freehold Hoaze 3 3139 13 barning Graden, Kely Lane Akling, New Milton Barning Karling, Kelw Milton Barning Karling, Kelw Milton Barning Karling, New Milton Barning Karling, Kelw Milton Barning Ka | | | | | | | | | | MV-T | £73,805 | £140,509 |
| 3137 10 Burning's Garden, Knyl, Jane Akhr, New Minon Hamphire New Forst BH25 SRE HP373056 Freehold Hoose 3 3137 15 Burning's Gardens, Knyl, Jane Akhr, New Minon Burget SR BH25 SRE HP373056 Freehold Hoose 3 Imaget SR HP373056 Freehold Hoose <t< td=""><td></td><td></td><td></td><td></td><td></td><td></td><td></td><td></td><td></td><td>MV-T</td><td>£78,077</td><td>£142,047</td></t<> | | | | | | | | | | MV-T | £78,077 | £142,047 |
| 3173 319 3192 17211652 Freehold House 3 3137 15 Jaureligh Cardine, Holy and Ahley, New Millon Barrat Bournemouth 01721652 Freehold House 3 3138 31 Meeslin Koac, Diristhurk, New Millon Borrat Christhurkh Bill 374 01721652 Freehold House 3 3134 Meeslin Koac, Diristhurkh, New Millon Bournemouth Bournemouth Bill 374 01721652 Freehold House 3 Meeslin Koac, Diristhurkh, New Millon Hampphire New Forst BH23 STM 07121652 Freehold House 3 Meeslin Koac, Diristhurkh, New Millon Hampphire New Forst BH23 STM 07121652 Freehold House 3 Meeslin 3030 12 Burneligh Carden, Holy Land Ahley, New Millon Hampphire New Forst BH23 STM 07121525 Freehold House 3 Meeslin 3145 12 Burneligh Carden, Holy Land Ahley, New Millon Hampphire New Forst BH23 STM 07125256 Freehold House 3 Meeslin House 3 Meeslin House 3 Mee | | | | | | | | | | MV-T | £78,077 | £142,047 |
| 317 315 35 Yackeli Kaxon, Suzon, | | · · · · | | | | | | | - | MV-T | £78,077 | £142,047 |
| 318 Steple Road, Knoor, Sourcemouth Dorat Bournet Orthitsuburch B103 7M OT212652 Freehold House 3 Meeting Koursemouth 3224 31 Keehol Road, Knoor, Bournemouth Dorat Bournethold B103 7M OT212652 Freehold House 3 Meeting Koursemouth House< | | | | | | | | | | MV-T | £80,997 | £147,360 |
| 3223 33 Meedih Cole, Christhaurch, Doorst Bournemouth Bourst Bhurney Ad, Kono, Bournemouth House 8 Manual Standar, Manual Standar, Manual Manual Standar, Manual Manual Standar, Manual Manual, New Mino Hamphire New Forest BH10 7MK H8737856 Freehold House 3 Manual Standar, Manual Manual, New Mino Hamphire New Forest BH25 St8 H8737856 Freehold House 3 Manual Standar, Manual Manual, New Mino Hamphire New Forest BH25 St8 H8737856 Freehold House 3 Manual Standar, Manual Manual, New Mino Hamphire New Forest BH25 St8 H8737856 Freehold House 3 Manual Standar, Manual Manuul Manuul Manuul Manual Manual Manuul Manual Manual Manuul Manuu | | | | | | | | | | MV-T | £78,077 | £142,047 |
| 3224 51 Keehe Rod, Kinzon, Sourcemouth Dorst Burny Keyn Kars, Keyn Keyn Keyn Keyn Keyn Keyn Keyn Keyn | | | | | | | | | | MV-T | £73,805 | £140,509 |
| 12.16 14.8urnleigh Garders, holy Lune Abley, New Millon Hamphire New Yorst BH25 SRC H#373056 Freehold House 3 3302 19.8urnleigh Garders, holy Lune Abley, New Millon Hamphire New Yorst BH25 SRC H#373056 Freehold House 3 0 3303 12.8urnleigh Garders, holy Lune Abley, New Millon Hamphire New Yorst BH25 SRC H#373056 Freehold House 2 0 3345 35 Keele Rook, Kinon, Bournenouth Dorst Bournehouth BH25 SRC H#373056 Freehold House 3 0 3387 13 Romitegin Garders, holy Lune Abley, New Millon Hamphire New Yorst BH25 SRC H#373056 Freehold House 3 0 3387 13 Romitegin Garders, holy Lune Abley, New Millon Hamphire New Yorst BH2 SRC H#373056 Freehold House 3 0 3374 13 Romitegin Garders, Holy Lune Abley, New Millon Hamphire New Yorst SFS Lake H#35 Kolfs Freehold House 3 0 3374 13 Romitegin Garders, Holy Lune Abley, New Millon Ha | | | | | | | | | | MV-T | £80,997 | £147,360 |
| B301 4 kurnley Garden, kuly Lane Ahley, New Mitton Hamphire New Forst BH25 SR He737056 Freehold House B B302 21 Burnleyb Garden, kuly Lune Ahley, New Mitton Hamphire New Forst BH25 SR He737056 Freehold House 2 Media B305 37 Merdift Garden, kuly Lune Ahley, New Mitton Barnleyb Christhwart BH23 SID D7212656 Freehold House 2 Media B305 27 Merdift Goes, Christhwart, New Mitton Hamphire New Forst BH23 SID D7211663 Freehold House 3 Merdift Goes, Christhwart, New Mitton Hamphire New Forst BH25 SIE H#937056 Freehold House 3 Merdift Goes | | | | | | | | | | MV-T | £73,805 | £140,509 |
| 19 19 Jurniegi Cardres, Holy Lare Ahler, New Mitton Hampshire New Forst BH25 SRE HP373055 Freehold House 2 3345 21 Streeding Fordres, Holy Lane Ahler, New Mitton Dorset BH25 SRE HP373055 Freehold House 2 P 3345 55 Steele Read, Kison, Summouth Dorset Burinegin Cardres, Holy Lane Ahler, New Mitton Hampshire New Forset BH23 STU PT211552 Freehold House 3 4 3387 Dis Unrikegi Gardres, Holy Lane Ahler, New Mitton Hampshire New Forset BH25 SRE HP373055 Freehold House 3 4 338 Dis Unrikegin Gardres, Holy Lane Ahler, New Mitton Hampshire New Forset SPE LAW HP31315 Freehold House 3 4 | | | | | | | | | | MV-T | £78,077 | £142,047 |
| 3103 21 Jurnleigh Gardens, Holly Lane Ahlely, New Mitton Hampphire New Forst BH25 SRE HP373065 Freehold House 2 Media 3346 53 Keeble Road, Kinson, Bournemouth Dorst Buinteigh Gardens, Holly Lane Ahler, New Mitton Dorst BH10 7HX DT212616 Freehold House 2 Media 3357 13 Burnleigh Gardens, Holly Lane Ahler, New Mitton Hampphire New Forst BH25 SRE HP373056 Freehold House 3 Media Media 3 Media Media 3 Media Media 3 Media | | o , , , | | | | | | | - | MV-T | £78,077 | £142,047 |
| 334637 Meredith Cose, Chrischurch, 55 Keelle Koad, Kinna, Buennaruh, Bass, Chrischurch, 18 Burnlegh Garder, Johly, Lane Adhley, New MiltonDorset NormetBurley Struck New ForestB123 37UOP212456FreeholdHouse2Mer Mer338718 Burnlegh Garder, Johly, Lane Adhley, New MiltonHampshire HampshireNew ForestB123 57EH973056FreeholdHouse3Mer338420 Burnlegh Garder, Johly, Lane Adhley, New MiltonHampshire HampshireNew ForestSP6 JAWH933175FreeholdHouse3Mer527525 Johns Farm Cottage, FordingbridgeHampshire HampshireNew ForestSP6 JAWH933175FreeholdHouse3Mer5343Flat Calcoss House, 18 Wellington Road, BournemouthDorsetBournemouthBH8 JND749225FreeholdFlat2EE5344Flat Calcoss House, 18 Wellington Road, BournemouthDorsetBournemouthBH8 JND749225FreeholdFlat2EE5345Flat Calcoss House, 18 Wellington Road, BournemouthDorsetBournemouthBH8 JND749225FreeholdFlat2EE5346Flat Calcoss House, 18 Wellington Road, BournemouthDorsetBournemouthBH8 JND749225FreeholdFlat2EE5347Flat Calcoss House, 18 Wellington Road, BournemouthDorsetBournemouthBH8 JND749225FreeholdFlat2EE5348Flat S Lalcos House, 18 Wellington Road, Bournemo | | | | | | | | | | MV-T | £78,077 | £142,047 |
| 1346 S5 Keele Road, Kinon, Bournemouth Dorset Bournemouth BH10 7kK D7211652 Freehold House 2 4 1337 13 Bournleigh Gardens, Killy Lane Akhly, New Mitton Hampshire New Forest BH23 StR HP370365 Freehold House 3 0 1338 20 Bournleigh Gardens, Killy Lane Akhly, New Mitton Hampshire New Forest SP6 1AW HP370356 Freehold House 3 0 5276 23 Slohns farm Cottages, Fordingbridge Hampshire New Forest SP6 1AW HP331715 Freehold Hause 3 0 5276 33 Slohns farm Cottages, Fordingbridge Hampshire New Forest SP6 1AW HP331715 Freehold Hat 2 EB 5346 Hait 4 Culoris House, 18 Willington Road, Bournemouth Dorset Bournemouth HB 84N D1742225 Freehold Flat 2 EB 5346 Flat 5 Culoris House, 18 Willington Road, Bournemouth Dorset Bournemouth BH8 8N D1742225 Freehold Flat 2 EB 5347 Flat 5 Culoris House, 18 Willington Road, Bournemouth | | | | | | | | | | MV-T | £78,077 | £142,047 |
| 38827 Meredint Ciose, Christchurch,DarsetChristchurch,81/23 3TU0721652FreeholdFiat11138820 Burnleigh Gardens, Hully Lane Akithe, Wer MiltonHampchireNew Forest81/25 StRHP32056FreeholdHouse30372712 St.bhns farm Cottages, FordingbridgeHampchireNew ForestSFG 1AWHP531715FreeholdHouse30572623 St.bhns farm Cottages, FordingbridgeHampchireNew ForestSFG 1AWHP531715FreeholdHau30573613 St.bhns farm Cottages, FordingbridgeHampchireNew ForestSFG 1AWHP531715FreeholdFiat2005746Hat 3 Curos House, 18 Wellington Road, BournemouthDorsetBournemouthBH8 ND764225FreeholdFiat20005746Hat 5 Curos House, 18 Wellington Road, BournemouthDorsetBournemouthBH8 ND764225FreeholdFiat2000 | | | | | | | | | | MV-T | £72,295 | £131,529 |
| 1387 13 Bunnleigh Gardens, Holly Lane, Abley, New Milton Hampshire New Forest BH25 SRE HP372056 Freehold House 3 Mouse 3 Mouse <t< td=""><td></td><td></td><td></td><td></td><td></td><td></td><td></td><td></td><td>-</td><td>MV-T</td><td>£65,104</td><td>£118,445</td></t<> | | | | | | | | | - | MV-T | £65,104 | £118,445 |
| 338 20 Burnleigh Greden, Holly Lane Ashley, New Milton Hamphire New Forest SP12 M HP37306 Freehold House 3 Mest SP24 5274 12 Stuhns Farm Ottages, Fordingbridge Hamphire New Forest SP6 LAW HP53175 Freehold House 3 Mest SP24 5276 2 Stuhns Farm Ottages, Fordingbridge Hamphire New Forest SP6 LAW HP53175 Freehold House 3 Mest SP4 5343 Flat S Culross House, 18 Wellington Road, Bournenouth Dorset Bournenouth BH8 BN D749225 Freehold Flat C EE 5346 Flat S Culross House, 18 Wellington Road, Bournenouth Dorset Bournenouth BH8 BN D749225 Freehold Flat C EE 5347 Flat S Culross House, 18 Wellington Road, Bournenouth Dorset Bournenouth BH8 BN D749225 Freehold Flat C EE 5347 Flat S Culross House, 18 Wellington Road, Bournenouth Dorset Bournenouth BH8 BN D749225 Freehold Flat< | | | | | | | | | - | MV-T | £54,712 | £99,539 |
| 15274 151.Johns Farm Cottages, Fordingbridge Hampshire New Forest SP6 JAW HP53175 Freehold House 3 5275 251.Johns Farm Cottages, Fordingbridge Hampshire New Forest SP6 JAW HP53175 Freehold House 3 M 5276 351.Johns Farm Cottages, Fordingbridge Hampshire New Forest SP6 JAW HP531715 Freehold Hat 2 CE 5343 Flat 3 Cuiross House, 18 Wellington Road, Bournemouth Dorset Bournemouth BH8 81N D7149225 Freehold Flat 2 CE 5346 Flat 5 Cuiross House, 18 Wellington Road, Bournemouth Dorset Bournemouth BH8 81N D7149225 Freehold Flat 2 CE 5347 Flat 7 Cuiross House, 18 Wellington Road, Bournemouth Dorset Bournemouth BH8 81N D7149225 Freehold Flat 2 CE 5348 Flat 3 Cuiross House, 18 Wellington Road, Bournemouth Dorset Bournemouth BH8 81N D7149225 Freehold Flat 2 CE 5341 Flat 10 Cuiross House, 18 Wellington Road, Bournemouth Do | | o . , , , , , | | | | | | | - | MV-T | £78,077 | £142,047 |
| 12752 St Johns Farm Cottages, FordingbridgeHampshireNew ForestSP6 1AWHP531715FreeholdHouse345343Flat 3 Culross House, 18 Wellington Road, BournemouthDorsetBournemouthBH8 BNDT49225FreeholdFlat2EB5344Flat 4 Culross House, 18 Wellington Road, BournemouthDorsetBournemouthBH8 BNDT49225FreeholdFlat2EB5345Flat 5 Culross House, 18 Wellington Road, BournemouthDorsetBournemouthBH8 BNDT49225FreeholdFlat2EB5346Flat 6 Culross House, 18 Wellington Road, BournemouthDorsetBournemouthBH8 BNDT49225FreeholdFlat2EB5347Flat 7 Culross House, 18 Wellington Road, BournemouthDorsetBournemouthBH8 BNDT49225FreeholdFlat2EB5350Flat 11 Culross House, 18 Wellington Road, BournemouthDorsetBournemouthBH8 BNDT49225FreeholdFlat2EB5351Flat 11 Culross House, 18 Wellington Road, BournemouthDorsetBournemouthBH8 BNDT49225FreeholdFlat2EB54211 Arbutron Close, Diden, SouthhamptonHampshireNew ForestSO45 SU2HP5SD517FreeholdHouse3ME54233 Arbutron Close, Diden, SouthhamptonHampshireNew ForestSO45 SU2HP5SD517FreeholdHouse3ME54245 Arbutron Close, Diden, Southhampt | | | | | | | | | | MV-T MV-T | £78,077 | £142,047 |
| 52763 St Johns Fam Cottages, FordingbridgeHamgshireNew ForestSP6 JAWHPS3 J175FreeholdHouse345343Flat A Cuiross House, 18 Wellington Road, BournemouthDorsetBournemouthBH8 81NDT49225FreeholdFlat2E5346Flat 5 Cuiros House, 18 Wellington Road, BournemouthDorsetBournemouthBH8 81NDT49225FreeholdFlat2E5347Flat 5 Cuiros House, 18 Wellington Road, BournemouthDorsetBournemouthBH8 81NDT49225FreeholdFlat2E5348Flat 5 Cuiros House, 18 Wellington Road, BournemouthDorsetBournemouthBH8 81NDT49225FreeholdFlat2E5350Flat 10 Cuiros House, 18 Wellington Road, BournemouthDorsetBournemouthBH8 81NDT49225FreeholdFlat2E5351Flat 10 Cuiros House, 18 Wellington Road, BournemouthDorsetBournemouthBH8 81NDT49225FreeholdFlat2E54211 Ashburton Close, Dibden, SouthhamptonHamgshireNew ForestSO45 SUZHP550517FreeholdHouse3M54222 Ashburton Close, Dibden, SouthhamptonHamgshireNew ForestSO45 SUZHP550517FreeholdHouse3M5423G Ashburton Close, Dibden, SouthhamptonHamgshireNew ForestSO45 SUZHP550517FreeholdHouse2M5424Ashburton Close, Dibden, SouthhamptonH | | | | | | | | | | MV-T | £77,425 £77,425 | £140,861 |
| 1343Flat 3 Culross House, 18 Wellington Road, BournemouthDorsetBournemouthBH8 BINDT49225FreeholdFlat2E5344Flat 5 Culross House, 18 Wellington Road, BournemouthDorsetBournemouthBH8 BINDT49225FreeholdFlat2E5345Flat 5 Culross House, 18 Wellington Road, BournemouthDorsetBournemouthBH8 BINDT49225FreeholdFlat2E5346Flat 5 Culross House, 18 Wellington Road, BournemouthDorsetBournemouthBH8 BINDT49225FreeholdFlat2E5347Flat 5 Culross House, 18 Wellington Road, BournemouthDorsetBournemouthBH8 BINDT49225FreeholdFlat2E5348Flat 5 Culross House, 18 Wellington Road, BournemouthDorsetBournemouthBH8 BINDT49225FreeholdFlat2E5350Flat 11 Culross House, 18 Wellington Road, BournemouthDorsetBournemouthBH8 BINDT49225FreeholdHat2E54211 Ashburton Close, Dibden, SouthhamptonHampshireNew ForestSO45 SU2HP5S0517FreeholdHouse3M54222 Ashburton Close, Dibden, SouthhamptonHampshireNew ForestSO45 SU2HP5S0517FreeholdHouse3M54233 Ashburton Close, Dibden, SouthhamptonHampshireNew ForestSO45 SU2HP5S0517FreeholdHouse3M54245 Ashburton Close, Dibden, Southha | | | | | | | | | | MV-T | £77,425 £77,425 | £140,861 £140,861 |
| S344Flat & Luinos House, 18 Wellington Road, BournemouthDorsetBournemouthBH8 BINDT49225FreeholdFlat2EBS346Flat & Cuiross House, 18 Wellington Road, BournemouthDorsetBournemouthBH8 BINDT49225FreeholdFlat2EBS347Flat Z Cuiross House, 18 Wellington Road, BournemouthDorsetBournemouthBH8 BINDT49225FreeholdFlat2EBS348Flat Cuiross House, 18 Wellington Road, BournemouthDorsetBournemouthBH8 BINDT49225FreeholdFlat2EBS350Flat 10 Cuiross House, 18 Wellington Road, BournemouthDorsetBournemouthBH8 BINDT49225FreeholdFlat2EBS351Flat 11 Cuiross House, 18 Wellington Road, BournemouthDorsetBournemouthBH8 BINDT49225FreeholdFlat2EBS4211 Ashburton Close, Dibden, SouthhamptonHampshireNew ForestSO45 SU2HP5SDS17FreeholdHouse3PFS4232 Ashburton Close, Dibden, SouthhamptonHampshireNew ForestSO45 SU2HP5SDS17FreeholdHouse3PFS4241 Ashburton Close, Dibden, SouthhamptonHampshireNew ForestSO45 SU2HP5SDS17FreeholdHouse3PFS4256 Ashburton Close, Dibden, SouthhamptonHampshireNew ForestSO45 SU2HP5SDS17FreeholdHouse3PFS42610 Ashburton Close, Dibden, Southh | | | | | | | | | | EUV-SH | £77,425 £52,900 | 1140,801 |
| S345Flat 5 Curioss House, 13 Wellington Road, BournemouthDorsetBournemouthBH8 81NDT49225FreeholdFlat2ES346Flat 7 Curioss House, 13 Wellington Road, BournemouthDorsetBournemouthBH8 81NDT49225FreeholdFlat2ES347Flat 7 Curioss House, 13 Wellington Road, BournemouthDorsetBournemouthBH8 81NDT49225FreeholdFlat2ES348Flat 8 Curioss House, 18 Wellington Road, BournemouthDorsetBournemouthBH8 81NDT49225FreeholdFlat2ES351Flat 11 Curioss House, 18 Wellington Road, BournemouthDorsetBournemouthBH8 81NDT49225FreeholdFlat2ES4211 Akhutron Close, Dibden, SouthhamptonHampshireNew ForestS045 SUZHP550517FreeholdHouse3PS4222 Akhutron Close, Dibden, SouthhamptonHampshireNew ForestS045 SUZHP550517FreeholdHouse3PS4243 Akhutron Close, Dibden, SouthhamptonHampshireNew ForestS045 SUZHP550517FreeholdHouse3PS4256 Akhutron Close, Dibden, SouthhamptonHampshireNew ForestS045 SUZHP550517FreeholdHouse3PS42610 Akhutron Close, Dibden, SouthhamptonHampshireNew ForestS045 SUZHP550517FreeholdHouse2PS4271 Sakhutron Close, Dibden, SouthhamptonHampshi | | | | | | | | | | EUV-SH | £52,900 £54,800 | |
| 5346Flat 6 Cuross House, 18 Wellington Road, BournemouthDorsetBournemouthBH8 BINDT49225FreeholdFlat2El5347Flat 8 Cuross House, 18 Wellington Road, BournemouthDorsetBournemouthBH8 BINDT49225FreeholdFlat2El5350Flat 10 Cuross House, 18 Wellington Road, BournemouthDorsetBournemouthBH8 BINDT49225FreeholdFlat2El5351Flat 11 Cuross House, 18 Wellington Road, BournemouthDorsetBournemouthBH8 BINDT49225FreeholdFlat2El54211 Ashburton Close, Dibden, SouthhamptonHampshireNew ForestS045 SU2HP5S0517FreeholdHouse3M54222 Ashburton Close, Dibden, SouthhamptonHampshireNew ForestS045 SU2HP5S0517FreeholdHouse3M54233 Ashburton Close, Dibden, SouthhamptonHampshireNew ForestS045 SU2HP5S0517FreeholdHouse3M54245 Ashburton Close, Dibden, SouthhamptonHampshireNew ForestS045 SU2HP5S0517FreeholdHouse3M54256 Ashburton Close, Dibden, SouthhamptonHampshireNew ForestS045 SU2HP5S0517FreeholdHouse3M542610 Ashburton Close, Dibden, SouthhamptonHampshireNew ForestS045 SU2HP5S0517FreeholdHouse2M542715 Ashburton Close, Dibden, SouthhamptonHampshire | | | | | | | | | | EUV-SH EUV-SH | £54,800 £54,800 | |
| S347Flat 7 Culross House, 18 Wellington Road, BournemouthDorsetBournemouthBH8 8INDT49225FreeholdFlat2ElS348Flat 8 Culross House, 18 Wellington Road, BournemouthDorsetBournemouthBH8 8INDT49225FreeholdFlat2ElS351Flat 11 Culross House, 18 Wellington Road, BournemouthDorsetBournemouthBH8 8INDT49225FreeholdFlat2ElS4211 Akburton Close, Dibden, SouthhamptonHampshireNew ForestSO45 SU2HP550S17FreeholdHouse3MS4222 Akburton Close, Dibden, SouthhamptonHampshireNew ForestSO45 SU2HP550S17FreeholdHouse3MS4233 Akburton Close, Dibden, SouthhamptonHampshireNew ForestSO45 SU2HP550S17FreeholdHouse3MS4246 Akburton Close, Dibden, SouthhamptonHampshireNew ForestSO45 SU2HP550S17FreeholdHouse3MS4256 Akburton Close, Dibden, SouthhamptonHampshireNew ForestSO45 SU2HP550S17FreeholdHouse3MS42610 Akburton Close, Dibden, SouthhamptonHampshireNew ForestSO45 SU2HP550S17FreeholdHouse2MS4275 Akburton Close, Dibden, SouthhamptonHampshireNew ForestSO45 SU2HP550S17FreeholdHouse2MS4284 Akburton Close, Dibden, SouthhamptonHampshireNew For | | | | | | | | | | EUV-SH EUV-SH | £54,800 £54,600 | |
| 5348Flat 8 Cursos House, 18 Wellington Road, BournemouthDorsetBournemouthBH8 8INDT49225FreeholdFlat2E5350Flat 10 Cursos House, 18 Wellington Road, BournemouthDorsetBournemouthBH8 8INDT49225FreeholdFlat2E54211 Ashburton Close, Dibden, SouthhamptonHampshireNew ForestS045 SUZHP5S0517FreeholdHouse3M54222 Ashburton Close, Dibden, SouthhamptonHampshireNew ForestS045 SUZHP5S0517FreeholdHouse3M54233 Ashburton Close, Dibden, SouthhamptonHampshireNew ForestS045 SUZHP5S0517FreeholdHouse3M54245 Ashburton Close, Dibden, SouthhamptonHampshireNew ForestS045 SUZHP5S0517FreeholdHouse3M54256 Ashburton Close, Dibden, SouthhamptonHampshireNew ForestS045 SUZHP5S0517FreeholdHouse3M542610 Ashburton Close, Dibden, SouthhamptonHampshireNew ForestS045 SUZHP5S0517FreeholdHouse3M54284 Ashburton Close, Dibden, SouthhamptonHampshireNew ForestS045 SUZHP5S0517FreeholdHouse2M54297 Ashburton Close, Dibden, SouthhamptonHampshireNew ForestS045 SUZHP5S0517FreeholdHouse2M54308 Ashburton Close, Dibden, SouthhamptonHampshireNew Forest <td></td> <td></td> <td></td> <td></td> <td></td> <td></td> <td></td> <td></td> <td></td> <td>EUV-SH</td> <td>£53,900</td> <td></td> | | | | | | | | | | EUV-SH | £53,900 | |
| 5350Flat 10 Culross House, 18 Wellington Road, BournemouthDorsetBournemouthDT 49225FreeholdFlat2Et5351Flat 11 Culross House, 18 Wellington Road, BournemouthDorsetBournemouthBH8 BINDT49225FreeholdFlat2Et54211 Arbhurton Close, Dibden, SouthhamptonHampshireNew ForestS045 SU2HPSS0517FreeholdHouse3M54222 Arbhurton Close, Dibden, SouthhamptonHampshireNew ForestS045 SU2HPSS0517FreeholdHouse3M54245 Ashburton Close, Dibden, SouthhamptonHampshireNew ForestS045 SU2HPSS0517FreeholdHouse3M54256 Arbhurton Close, Dibden, SouthhamptonHampshireNew ForestS045 SU2HPSS0517FreeholdHouse3M542610 Ashburton Close, Dibden, SouthhamptonHampshireNew ForestS045 SU2HPSS0517FreeholdHouse3M542715 Ashburton Close, Dibden, SouthhamptonHampshireNew ForestS045 SU2HPSS0517FreeholdHouse2M54284 Ashburton Close, Dibden, SouthhamptonHampshireNew ForestS045 SU2HPSS0517FreeholdHouse2M54297 Ashburton Close, Dibden, SouthhamptonHampshireNew ForestS045 SU2HPSS0517FreeholdHouse2M54297 Ashburton Close, Dibden, SouthhamptonHampshireNew ForestS04 | | | | | | | | | | EUV-SH | £53,900 | |
| 5351Flat 11 Culross House, 18 Wellington Road, BournemouthDorsetBournemouthBH8 8JNDT49225FreeholdFlat2Eff54211 Ashburton Close, Dibden, SouthhamptonHampshireNew ForestSO45 5U2HP550517FreeholdHouse3M54222 Ashburton Close, Dibden, SouthhamptonHampshireNew ForestSO45 5U2HP550517FreeholdHouse3M54233 Ashburton Close, Dibden, SouthhamptonHampshireNew ForestSO45 5U2HP550517FreeholdHouse3M54245 Ashburton Close, Dibden, SouthhamptonHampshireNew ForestSO45 5U2HP550517FreeholdHouse3M54256 Ashburton Close, Dibden, SouthhamptonHampshireNew ForestSO45 5U2HP550517FreeholdHouse3M542610 Ashburton Close, Dibden, SouthhamptonHampshireNew ForestSO45 5U2HP550517FreeholdHouse3M542715 Ashburton Close, Dibden, SouthhamptonHampshireNew ForestSO45 5U2HP550517FreeholdHouse2M54284 Ashburton Close, Dibden, SouthhamptonHampshireNew ForestSO45 5U2HP550517FreeholdHouse2M54319 Ashburton Close, Dibden, SouthhamptonHampshireNew ForestSO45 5U2HP550517FreeholdHouse2M543314 Ashburton Close, Dibden, SouthhamptonHampshireNew Forest< | | | | | | | | | | EUV-SH | £53,900 | |
| 54211 Ashburton Close, Dibden, SouthhamptonHampshireNew ForestSO45 5UZHP550517FreeholdHouse3A54222 Ashburton Close, Dibden, SouthhamptonHampshireNew ForestSO45 5UZHP550517FreeholdHouse3M54233 Ashburton Close, Dibden, SouthhamptonHampshireNew ForestSO45 5UZHP550517FreeholdHouse3M54245 Ashburton Close, Dibden, SouthhamptonHampshireNew ForestSO45 5UZHP550517FreeholdHouse3M54256 Ashburton Close, Dibden, SouthhamptonHampshireNew ForestSO45 5UZHP550517FreeholdHouse3M542610 Ashburton Close, Dibden, SouthhamptonHampshireNew ForestSO45 5UZHP550517FreeholdHouse3M542715 Ashburton Close, Dibden, SouthhamptonHampshireNew ForestSO45 5UZHP550517FreeholdHouse3M54284 Ashburton Close, Dibden, SouthhamptonHampshireNew ForestSO45 5UZHP550517FreeholdHouse2M54308 Ashburton Close, Dibden, SouthhamptonHampshireNew ForestSO45 5UZHP550517FreeholdHouse2M54319 Ashburton Close, Dibden, SouthhamptonHampshireNew ForestSO45 5UZHP550517FreeholdHouse2M543312 Ashburton Close, Dibden, SouthhamptonHampshireNew ForestSO45 5UZ< | | | | | | | | | - | EUV-SH | £53,900 | |
| 54222 Ashburton Close, Dibden, SouthhamptonHampshireNew ForestSO45 SUZHP550517FreeholdHouse3A54233 Ashburton Close, Dibden, SouthhamptonHampshireNew ForestSO45 SUZHP550517FreeholdHouse3M54245 Ashburton Close, Dibden, SouthhamptonHampshireNew ForestSO45 SUZHP550517FreeholdHouse3M54256 Ashburton Close, Dibden, SouthhamptonHampshireNew ForestSO45 SUZHP550517FreeholdHouse3M542610 Ashburton Close, Dibden, SouthhamptonHampshireNew ForestSO45 SUZHP550517FreeholdHouse3M542715 Ashburton Close, Dibden, SouthhamptonHampshireNew ForestSO45 SUZHP550517FreeholdHouse2M54284 Ashburton Close, Dibden, SouthhamptonHampshireNew ForestSO45 SUZHP550517FreeholdHouse2M54297 Ashburton Close, Dibden, SouthhamptonHampshireNew ForestSO45 SUZHP550517FreeholdHouse2M54319 Ashburton Close, Dibden, SouthhamptonHampshireNew ForestSO45 SUZHP550517FreeholdHouse2M543212 Ashburton Close, Dibden, SouthhamptonHampshireNew ForestSO45 SUZHP550517FreeholdHouse2M543314 Ashburton Close, Dibden, SouthhamptonHampshireNew ForestSO45 SUZ | | | | | | | | | | MV-T | £82,002 | £149,188 |
| 54233 Ashburton Close, Dibden, SouthhamptonHampshireNew ForestSO45 5UZHP550517FreeholdHouse3A54245 Ashburton Close, Dibden, SouthhamptonHampshireNew ForestSO45 5UZHP550517FreeholdHouse3M54256 Ashburton Close, Dibden, SouthhamptonHampshireNew ForestSO45 5UZHP550517FreeholdHouse3M542610 Ashburton Close, Dibden, SouthhamptonHampshireNew ForestSO45 5UZHP550517FreeholdHouse3M542715 Ashburton Close, Dibden, SouthhamptonHampshireNew ForestSO45 5UZHP550517FreeholdHouse2M54284 Ashburton Close, Dibden, SouthhamptonHampshireNew ForestSO45 5UZHP550517FreeholdHouse2M54297 Ashburton Close, Dibden, SouthhamptonHampshireNew ForestSO45 5UZHP550517FreeholdHouse2M54308 Ashburton Close, Dibden, SouthhamptonHampshireNew ForestSO45 5UZHP550517FreeholdHouse2M54319 Ashburton Close, Dibden, SouthhamptonHampshireNew ForestSO45 5UZHP550517FreeholdHouse2M543314 Ashburton Close, Dibden, SouthhamptonHampshireNew ForestSO45 5UZHP550517FreeholdHouse2M543314 Ashburton Close, Dibden, SouthhamptonHampshireNew ForestSO45 5UZ | | | | | | | | | | MV-T | £82,002 | £149,188 |
| 54245 Ashburton Close, Dibden, SouthhamptonHampshireNew ForestS045 SUZHP5S0517FreeholdHouse3454256 Ashburton Close, Dibden, SouthhamptonHampshireNew ForestS045 SUZHP5S0517FreeholdHouse30542610 Ashburton Close, Dibden, SouthhamptonHampshireNew ForestS045 SUZHP5S0517FreeholdHouse30542715 Ashburton Close, Dibden, SouthhamptonHampshireNew ForestS045 SUZHP5S0517FreeholdHouse2054284 Ashburton Close, Dibden, SouthhamptonHampshireNew ForestS045 SUZHP5S0517FreeholdHouse2054297 Ashburton Close, Dibden, SouthhamptonHampshireNew ForestS045 SUZHP5S0517FreeholdHouse2054308 Ashburton Close, Dibden, SouthhamptonHampshireNew ForestS045 SUZHP5S0517FreeholdHouse2054319 Ashburton Close, Dibden, SouthhamptonHampshireNew ForestS045 SUZHP5S0517FreeholdHouse20543314 Ashburton Close, Dibden, SouthhamptonHampshireNew ForestS045 SUZHP5S0517FreeholdHouse20543411 Ashburton Close, Dibden, SouthhamptonHampshireNew ForestS045 SUZHP5S0517FreeholdHouse20543411 Ashburton Close, Dibden, SouthhamptonHampshireNew ForestS045 SU | | | | | | | | | | MV-T | £82,002 | £149,188 |
| 54256 Ashburton Close, Dibden, SouthhamptonHampshireNew ForestSO45 5UZHP550517FreeholdHouse3A542610 Ashburton Close, Dibden, SouthhamptonHampshireNew ForestSO45 5UZHP550517FreeholdHouse3M542715 Ashburton Close, Dibden, SouthhamptonHampshireNew ForestSO45 5UZHP550517FreeholdHouse3M54284 Ashburton Close, Dibden, SouthhamptonHampshireNew ForestSO45 5UZHP550517FreeholdHouse2M54297 Ashburton Close, Dibden, SouthhamptonHampshireNew ForestSO45 5UZHP550517FreeholdHouse2M54308 Ashburton Close, Dibden, SouthhamptonHampshireNew ForestSO45 5UZHP550517FreeholdHouse2M54319 Ashburton Close, Dibden, SouthhamptonHampshireNew ForestSO45 5UZHP550517FreeholdHouse2M543212 Ashburton Close, Dibden, SouthhamptonHampshireNew ForestSO45 5UZHP550517FreeholdHouse2M543314 Ashburton Close, Dibden, SouthhamptonHampshireNew ForestSO45 5UZHP550517FreeholdHouse2M543314 Ashburton Close, Dibden, SouthhamptonHampshireNew ForestSO45 5UZHP550517FreeholdHouse2M543411 Ashburton Close, Dibden, SouthhamptonHampshireNew ForestSO45 5 | | | | | | | | | | MV-T | £82,002 | £149,188 |
| 542610 Ashburton Close, Dibden, SouthhamptonHampshireNew ForestS045 SUZHP5S0517FreeholdHouse3Me542715 Ashburton Close, Dibden, SouthhamptonHampshireNew ForestS045 SUZHP5S0517FreeholdHouse3Me54284 Ashburton Close, Dibden, SouthhamptonHampshireNew ForestS045 SUZHP5S0517FreeholdHouse2Me54297 Ashburton Close, Dibden, SouthhamptonHampshireNew ForestS045 SUZHP5S0517FreeholdHouse2Me54308 Ashburton Close, Dibden, SouthhamptonHampshireNew ForestS045 SUZHP5S0517FreeholdHouse2Me54319 Ashburton Close, Dibden, SouthhamptonHampshireNew ForestS045 SUZHP5S0517FreeholdHouse2Me543312 Ashburton Close, Dibden, SouthhamptonHampshireNew ForestS045 SUZHP5S0517FreeholdHouse2Me543411 Ashburton Close, Dibden, SouthhamptonHampshireNew Forest <td></td> <td></td> <td></td> <td></td> <td></td> <td></td> <td></td> <td></td> <td></td> <td>MV-T</td> <td>£111,385</td> <td>£150,505</td> | | | | | | | | | | MV-T | £111,385 | £150,505 |
| 542715 Ashburton Close, Dibden, SouthhamptonHampshireNew ForestSO45 SUZHP550517FreeholdHouse3454284 Ashburton Close, Dibden, SouthhamptonHampshireNew ForestSO45 SUZHP550517FreeholdHouse2M54297 Ashburton Close, Dibden, SouthhamptonHampshireNew ForestSO45 SUZHP550517FreeholdHouse2M54308 Ashburton Close, Dibden, SouthhamptonHampshireNew ForestSO45 SUZHP550517FreeholdHouse2M54319 Ashburton Close, Dibden, SouthhamptonHampshireNew ForestSO45 SUZHP550517FreeholdHouse2M543212 Ashburton Close, Dibden, SouthhamptonHampshireNew ForestSO45 SUZHP550517FreeholdHouse2M543314 Ashburton Close, Dibden, SouthhamptonHampshireNew ForestSO45 SUZHP550517FreeholdHouse2M543411 Ashburton Close, Dibden, SouthhamptonHampshireNew ForestSO45 SUZHP550517FreeholdHouse2M543411 Ashburton Close, Dibden, SouthhamptonHampshireNew ForestSO45 SUZHP550517FreeholdHouse2M543411 Ashburton Close, Dibden, SouthhamptonHampshireNew ForestSO45 SUZHP550517FreeholdHouse2M55971 Lundy Court, 5 Wellington Road, BournemouthDorsetBournemouthBH | | | | | | | | | | MV-T | £82,002 | £149,188 |
| 54284 Ashburton Close, Dibden, SouthhamptonHampshireNew ForestSO45 SUZHP550517FreeholdHouse2Mes54297 Ashburton Close, Dibden, SouthhamptonHampshireNew ForestSO45 SUZHP550517FreeholdHouse2Mes54308 Ashburton Close, Dibden, SouthhamptonHampshireNew ForestSO45 SUZHP550517FreeholdHouse2Mes54319 Ashburton Close, Dibden, SouthhamptonHampshireNew ForestSO45 SUZHP550517FreeholdHouse2Mes543212 Ashburton Close, Dibden, SouthhamptonHampshireNew ForestSO45 SUZHP550517FreeholdHouse2Mes543314 Ashburton Close, Dibden, SouthhamptonHampshireNew ForestSO45 SUZHP550517FreeholdHouse2Mes543411 Ashburton Close, Dibden, SouthhamptonHampshireNew ForestSO45 SUZHP550517FreeholdHouse2Mes55971 Lundy Court, 5 Wellington Road, BournemouthDorsetBournemouthBH8 8JDDT2S0496LeaseholdFlat2E56004 Lundy Court, 5 Wellington Road, BournemouthDorsetBournemouthBH8 8JDDT2S0496LeaseholdFlat2E56037 Lundy Court, 5 Wellington Road, BournemouthDorsetBournemouthBH8 8JDDT2S0496LeaseholdFlat2E | | | | | | | | | 3 | MV-T | £82,002 | £149,188 |
| 54297 Ashburton Close, Dibden, SouthhamptonHampshireNew ForestSO45 SUZHP550517FreeholdHouse2Median54308 Ashburton Close, Dibden, SouthhamptonHampshireNew ForestSO45 SUZHP550517FreeholdHouse2Median54319 Ashburton Close, Dibden, SouthhamptonHampshireNew ForestSO45 SUZHP550517FreeholdHouse2Median543212 Ashburton Close, Dibden, SouthhamptonHampshireNew ForestSO45 SUZHP550517FreeholdHouse2Median543314 Ashburton Close, Dibden, SouthhamptonHampshireNew ForestSO45 SUZHP550517FreeholdHouse2Median543411 Ashburton Close, Dibden, SouthhamptonHampshireNew ForestSO45 SUZHP550517FreeholdHouse2Median55971 Lundy Court, 5 Wellington Road, BournemouthDorsetBournemouthBH8 8JDDT250496LeaseholdFlat2Edian56004 Lundy Court, 5 Wellington Road, BournemouthDorsetBournemouthBH8 8JDDT250496LeaseholdFlat2Edian56037 Lundy Court, 5 Wellington Road, BournemouthDorsetBournemouthBH8 8JDDT250496LeaseholdFlat2Edian56037 Lundy Court, 5 Wellington Road, BournemouthDorsetBournemouthBH8 8JDDT250496LeaseholdFlat2Edian | | | | | | | | | 2 | MV-T | £74,185 | £134,966 |
| 54308 Ashburton Close, Dibden, SouthhamptonHampshireNew ForestSO45 SUZHP550517FreeholdHouse2Median54319 Ashburton Close, Dibden, SouthhamptonHampshireNew ForestSO45 SUZHP550517FreeholdHouse2Median543212 Ashburton Close, Dibden, SouthhamptonHampshireNew ForestSO45 SUZHP550517FreeholdHouse2Median543314 Ashburton Close, Dibden, SouthhamptonHampshireNew ForestSO45 SUZHP550517FreeholdHouse2Median543411 Ashburton Close, Dibden, SouthhamptonHampshireNew ForestSO45 SUZHP550517FreeholdHouse2Median55971 Lundy Court, S Vellington Road, BournemouthDorsetBournemouthBH8 8JDDT250496LeaseholdFlat2Edian56004 Lundy Court, S Vellington Road, BournemouthDorsetBournemouthBH8 8JDDT250496LeaseholdFlat2Edian56037 Lundy Court, S Wellington Road, BournemouthDorsetBournemouthBH8 8JDDT250496LeaseholdFlat2Edian | 5429 | | | | | | | House | 2 | MV-T | £73,513 | £133,744 |
| 543212 Ashburton Close, Dibden, SouthhamptonHampshireNew ForestSO45 5UZHP550517FreeholdHouse2Me543314 Ashburton Close, Dibden, SouthhamptonHampshireNew ForestSO45 5UZHP550517FreeholdHouse2Me543411 Ashburton Close, Dibden, SouthhamptonHampshireNew ForestSO45 5UZHP550517FreeholdHouse2Me554311 Ashburton Close, Dibden, SouthhamptonHampshireNew ForestSO45 5UZHP550517FreeholdHouse2Me55971 Lundy Court, 5 Wellington Road, BournemouthDorsetBournemouthBH8 8JDDT250496LeaseholdFlat2EU55093 Lundy Court, 5 Wellington Road, BournemouthDorsetBournemouthBH8 8JDDT250496LeaseholdFlat2EU56004 Lundy Court, 5 Wellington Road, BournemouthDorsetBournemouthBH8 8JDDT250496LeaseholdFlat2EU56037 Lundy Court, 5 Wellington Road, BournemouthDorsetBournemouthBH8 8JDDT250496LeaseholdFlat2EU | 5430 | | | | | | | House | 2 | MV-T | £73,513 | £133,744 |
| 543314 Ashburton Close, Dibden, SouthhamptonHampshireNew ForestSO45 SUZHP550517FreeholdHouse2Mes543411 Ashburton Close, Dibden, SouthhamptonHampshireNew ForestSO45 SUZHP550517FreeholdHouse2Mes55971 Lindy Court, 5 Wellington Road, BournemouthDorsetBournemouthBH8 8JDDT250496LeaseholdFlat2El55993 Lundy Court, 5 Wellington Road, BournemouthDorsetBournemouthBH8 8JDDT250496LeaseholdFlat2El56004 Lundy Court, 5 Wellington Road, BournemouthDorsetBournemouthBH8 8JDDT250496LeaseholdFlat2El56037 Lundy Court, 5 Wellington Road, BournemouthDorsetBournemouthBH8 8JDDT250496LeaseholdFlat2El | 5431 | | | | SO45 5UZ | HP550517 | Freehold | House | 2 | MV-T | £73,513 | £133,744 |
| 543411 Ashburton Close, Dibden, SouthhamptonHampshireNew ForestSO45 SUZHP550517FreeholdHouse2M55971 Lundy Court, 5 Wellington Road, BournemouthDorsetBournemouthBH8 8JDDT250496LeaseholdFlat2EL55993 Lundy Court, 5 Wellington Road, BournemouthDorsetBournemouthBH8 8JDDT250496LeaseholdFlat2EL56004 Lundy Court, 5 Wellington Road, BournemouthDorsetBournemouthBH8 8JDDT250496LeaseholdFlat2EL56037 Lundy Court, 5 Wellington Road, BournemouthDorsetBournemouthBH8 8JDDT250496LeaseholdFlat2EL | 5432 | | | | | | | House | 2 | MV-T | £109,180 | £147,525 |
| 55971 Lundy Court, 5 Wellington Road, BournemouthDorsetBournemouthBH8 & BJDDT250496LeaseholdFlat2El55993 Lundy Court, 5 Wellington Road, BournemouthDorsetBournemouthBH8 & BJDDT250496LeaseholdFlat2El56004 Lundy Court, 5 Wellington Road, BournemouthDorsetBournemouthBH8 & BJDDT250496LeaseholdFlat2El56037 Lundy Court, 5 Wellington Road, BournemouthDorsetBournemouthBH8 & BJDDT250496LeaseholdFlat2El | 5433 | 14 Ashburton Close, Dibden, Southhampton | Hampshire | New Forest | SO45 5UZ | HP550517 | Freehold | House | 2 | MV-T | £73,513 | £133,744 |
| 55993 Lundy Court, 5 Wellington Road, BournemouthDorsetBournemouthBH8 8JDDT250496LeaseholdFlat2El56004 Lundy Court, 5 Wellington Road, BournemouthDorsetBournemouthBH8 8JDDT250496LeaseholdFlat2El56037 Lundy Court, 5 Wellington Road, BournemouthDorsetBournemouthBH8 8JDDT250496LeaseholdFlat2El | 5434 | 11 Ashburton Close, Dibden, Southhampton | Hampshire | New Forest | SO45 5UZ | HP550517 | Freehold | House | 2 | MV-T | £73,513 | £133,744 |
| 56004 Lundy Court, 5 Wellington Road, BournemouthDorsetBournemouthBH8 8JDDT250496LeaseholdFlat2El56037 Lundy Court, 5 Wellington Road, BournemouthDorsetBournemouthBH8 8JDDT250496LeaseholdFlat2El | 5597 | 1 Lundy Court, 5 Wellington Road, Bournemouth | Dorset | Bournemouth | BH8 8JD | DT250496 | Leasehold | Flat | 2 | EUV-SH | £60,000 | |
| 5603 7 Lundy Court, 5 Wellington Road, Bournemouth Dorset Bournemouth BH8 8JD DT250496 Leasehold Flat 2 El | 5599 | 3 Lundy Court, 5 Wellington Road, Bournemouth | Dorset | Bournemouth | BH8 8JD | DT250496 | Leasehold | Flat | 2 | EUV-SH | £60,000 | |
| | 5600 | 4 Lundy Court, 5 Wellington Road, Bournemouth | Dorset | Bournemouth | BH8 8JD | DT250496 | Leasehold | Flat | 2 | EUV-SH | £60,000 | |
| 5605 9 Lundy Court, 5 Wellington Road, Bournemouth Dorset Bournemouth BH8 & JD DT250496 Leasehold Flat 2 EU | | | | | BH8 8JD | | | Flat | 2 | EUV-SH | £60,000 | |
| | 5605 | 9 Lundy Court, 5 Wellington Road, Bournemouth | Dorset | Bournemouth | BH8 8JD | DT250496 | Leasehold | Flat | 2 | EUV-SH | £60,000 | |
| 5786 1 Eastman'S Field, Chilbolton, Stockbridge, Andover Hampshire Test Valley SO20 6AT HP549925 Freehold House 2 EU | 5786 | 1 Eastman'S Field, Chilbolton, Stockbridge, Andover | Hampshire | Test Valley | SO20 6AT | HP549925 | Freehold | House | 2 | EUV-SH | £84,564 | |
| 5787 2 Eastman'S Field, Chilbolton, Stockbridge, Andover Hampshire Test Valley SO20 6AT HP549925 Freehold House 2 EU | 5787 | 2 Eastman'S Field, Chilbolton, Stockbridge, Andover | Hampshire | Test Valley | SO20 6AT | HP549925 | Freehold | House | 2 | EUV-SH | £84,564 | |
| 5788 3 Eastman'S Field, Chilbolton, Stockbridge, Andover Hampshire Test Valley SO20 6AT HP549925 Freehold House 3 EU | 5788 | 3 Eastman'S Field, Chilbolton, Stockbridge, Andover | Hampshire | Test Valley | SO20 6AT | HP549925 | Freehold | House | 3 | EUV-SH | £92,563 | |
| 5789 4 Eastman'S Field, Chilbolton, Stockbridge, Andover Hampshire Test Valley SO20 6AT HP549925 Freehold House 2 EU | 5789 | 4 Eastman'S Field, Chilbolton, Stockbridge, Andover | Hampshire | Test Valley | SO20 6AT | HP549925 | Freehold | House | 2 | EUV-SH | £84,564 | |
| 5790 5 Eastman'S Field, Chilbolton, Stockbridge, Andover Hampshire Test Valley SO20 6AT HP549925 Freehold House 3 EU | 5790 | 5 Eastman'S Field, Chilbolton, Stockbridge, Andover | Hampshire | Test Valley | SO20 6AT | HP549925 | Freehold | House | 3 | EUV-SH | £92,563 | |
| 5791 6 Eastman'S Field, Chilbolton, Stockbridge, Andover Hampshire Test Valley SO20 6AT HP549925 Freehold House 3 El | 5791 | 6 Eastman'S Field, Chilbolton, Stockbridge, Andover | Hampshire | Test Valley | SO20 6AT | HP549925 | Freehold | House | 3 | EUV-SH | £92,563 | |
| 5792 7 Eastman'S Field, Chilbolton, Stockbridge, Andover Hampshire Test Valley SO20 6AT HP549925 Freehold House 3 El | 5792 | 7 Eastman'S Field, Chilbolton, Stockbridge, Andover | Hampshire | Test Valley | SO20 6AT | HP549925 | Freehold | House | 3 | EUV-SH | £91,614 | |

| JLL |
|---------------------------------------|
| Sovereign Housing Association Limited |
| Sovereign Housing Capital Plc |
| 31 October 2019 |
| |

| | | | | | | | | Bedroom | Basis of | | |
|----------------------|--|------------------------|--------------------------|----------------------|----------------------|------------------------|----------------|---------|------------------|---------------------|----------|
| New ActiveH Asset ID | Address | County | Local Authority | Postcode | Title Number | Freehold or Leasehold? | Asset Type | Numbers | Valuation | EUV-SH | MV-T |
| 5793 | 8 Eastman'S Field, Chilbolton, Stockbridge, Andover | Hampshire | Test Valley | SO20 6AT | HP549925 | Freehold | House | 3 | EUV-SH | £92,563 | |
| 5794 | 9 Eastman'S Field, Chilbolton, Stockbridge, Andover | Hampshire | Test Valley | SO20 6AT | HP549925 | Freehold | House | 3 | EUV-SH | £92,563 | |
| 5795 | 10 Eastman'S Field, Chilbolton, Stockbridge, Andover | Hampshire | Test Valley | SO20 6AT | HP549925 | Freehold | House | 3 | EUV-SH | £91,933 | |
| 6005 | 116 Haymoor Road, Poole | Dorset | Poole | BH15 3NU | DT256536 | Freehold | House | 3 | MV-T | £69,228 | £125,974 |
| 6006 | 118 Haymoor Road, Poole | Dorset | Poole | BH15 3NU | DT256536 | Freehold | House | 3 | MV-T | £69,228 | £125,974 |
| 6007 | 120 Haymoor Road, Poole | Dorset | Poole | BH15 3NU | DT256536 | Freehold | House | 3 | MV-T | £69,228 | £125,974 |
| 6008 | 122 Haymoor Road, Poole | Dorset | Poole | BH15 3NU | DT256536 | Freehold | House | 3 | MV-T | £69,228 | £125,974 |
| 6009 | 124 Haymoor Road, Poole | Dorset | Poole | BH15 3NU | DT256536 | Freehold | House | 3 | MV-T | £69,228 | £125,974 |
| 6010 | 126 Haymoor Road, Poole | Dorset | Poole | BH15 3NU | DT256536 | Freehold | House | 3 | MV-T | £69,228 | £125,974 |
| 6064 | 15 Barons Mead, Lower Brownhill Road, Millbrook, Southampton | Hampshire | Southampton | SO16 9TB | HP563102 | Freehold | House | 3 | EUV-SH | £87,334 | |
| 6065 | 16 Barons Mead, Lower Brownhill Road, Millbrook, Southampton | Hampshire | Southampton | SO16 9TB | HP563102 | Freehold | House | 3 | EUV-SH | £87,334 | |
| 6066 | 17 Barons Mead, Lower Brownhill Road, Millbrook, Southampton | Hampshire | Southampton | SO16 9TB | HP563102 | Freehold | House | 3 | EUV-SH | £87,334 | |
| 6067 | 18 Barons Mead, Lower Brownhill Road, Millbrook, Southampton | Hampshire | Southampton | SO16 9TB | HP563102 | Freehold | House | 3 | EUV-SH | £87,334 | |
| 6068 | 21 Barons Mead, Lower Brownhill Road, Millbrook, Southampton | Hampshire | Southampton | SO16 9TB | HP563102 | Freehold | House | 3 | EUV-SH | £87,334 | |
| 6069 | 22 Barons Mead, Lower Brownhill Road, Millbrook, Southampton | Hampshire | Southampton | SO16 9TB | HP563102 | Freehold | House | 3 | EUV-SH | £87,334 | |
| 6070 | 25 Barons Mead, Lower Brownhill Road, Millbrook, Southampton | Hampshire | Southampton | SO16 9TB | HP563102 | Freehold | House | 3 | EUV-SH | £87,334 | |
| 6071 | 26 Barons Mead, Lower Brownhill Road, Millbrook, Southampton | Hampshire | Southampton | SO16 9TB | HP563102 | Freehold | House | 3 | EUV-SH | £87,334 | |
| 6072 | 27 Barons Mead, Lower Brownhill Road, Millbrook, Southampton | Hampshire | Southampton | SO16 9TB | HP563102 | Freehold | House | 3 | EUV-SH | £87,334 | |
| 6073 | 30 Barons Mead, Lower Brownhill Road, Millbrook, Southampton | Hampshire | Southampton | SO16 9TB | HP563102 | Freehold | House | 3 | EUV-SH | £87,334 | |
| 6074 | 31 Barons Mead, Lower Brownhill Road, Millbrook, Southampton | Hampshire | Southampton | SO16 9TB | HP563102 | Freehold | House | 3 | EUV-SH | £87,264 | |
| 6075 | 32 Barons Mead, Lower Brownhill Road, Millbrook, Southampton | Hampshire | Southampton | SO16 9TB | HP563102 | Freehold | House | 3 | EUV-SH | £77,514 | |
| 6076 | 14 Barons Mead, Lower Brownhill Road, Millbrook, Southampton | Hampshire | Southampton | SO16 9TB | HP563102 | Freehold | House | 3 | EUV-SH | £82,481 | |
| 6077 | 19 Barons Mead, Lower Brownhill Road, Millbrook, Southampton | Hampshire | Southampton | SO16 9TB | HP563102 | Freehold | House | 3 | EUV-SH | £87,334 | |
| 6078 | 20 Barons Mead, Lower Brownhill Road, Millbrook, Southampton | Hampshire | Southampton | SO16 9TB | HP563102 | Freehold | House | 3 | EUV-SH | £87,334 | |
| 6079 | 23 Barons Mead, Lower Brownhill Road, Millbrook, Southampton | Hampshire | Southampton | SO16 9TB | HP563102 | Freehold | House | 3 | EUV-SH | £87,334 | |
| 6080 | 24 Barons Mead, Lower Brownhill Road, Millbrook, Southampton | Hampshire | Southampton | SO16 9TB | HP563102 | Freehold | House | 3 | EUV-SH | £87,334 | |
| 6081 | 28 Barons Mead, Lower Brownhill Road, Millbrook, Southampton | Hampshire | Southampton | SO16 9TB | HP563102 | Freehold | House | 3 | EUV-SH | £87,334 | |
| 6082 | 29 Barons Mead, Lower Brownhill Road, Millbrook, Southampton | Hampshire | Southampton | SO16 9TB | HP563102 | Freehold | House | 3 | EUV-SH | £87,334 | |
| 6083 | 33 Barons Mead, Lower Brownhill Road, Millbrook, Southampton | Hampshire | Southampton | SO16 9TB | HP563102 | Freehold | House | 3 | EUV-SH | £87,334 | |
| 6084 | 9 Barons Mead, Lower Brownhill Road, Millbrook, Southampton | Hampshire | Southampton | SO16 9TB | HP563102 | Freehold | House | 2 | EUV-SH | £75,870 | |
| 6085 | 10 Barons Mead, Lower Brownhill Road, Millbrook, Southampton | Hampshire | Southampton | SO16 9TB | HP563102 | Freehold | House | 2 | EUV-SH | £77,599 | |
| 6086 | 11 Barons Mead, Lower Brownhill Road, Millbrook, Southampton | Hampshire | Southampton | SO16 9TB | HP563102 | Freehold | House | 2 | EUV-SH | £77,599 | |
| 6087 | 12 Barons Mead, Lower Brownhill Road, Millbrook, Southampton | Hampshire | Southampton | SO16 9TB | HP563102 | Freehold | House | 2 | EUV-SH | £77,599 | |
| 6088 | 8 Barons Mead, Lower Brownhill Road, Millbrook, Southampton | Hampshire | Southampton | SO16 9TB | HP563102 | Freehold | House | 2 | EUV-SH | £75,870 | |
| 6089 | 13 Barons Mead, Lower Brownhill Road, Millbrook, Southampton | Hampshire | Southampton | SO16 9TB | HP563102 | Freehold | House | 2 | EUV-SH | £77,599 | |
| 6090 | 34 Barons Mead, Lower Brownhill Road, Millbrook, Southampton | Hampshire | Southampton | SO16 9TB | HP563102 | Freehold | House | 2 | EUV-SH | £77,599 | |
| 6091 | 35 Barons Mead, Lower Brownhill Road, Millbrook, Southampton | Hampshire | Southampton | SO16 9TB | HP563102 | Freehold | House | 2 | EUV-SH | £99,024 | |
| 6093 | 42 Maritime Avenue, Marchwood, Southampton | Hampshire | New Forest | SO40 4AS | HP568336 | Freehold | Flat | 1 | EUV-SH | £61,578 | |
| 6094 | 44 Maritime Avenue, Marchwood, Southampton | Hampshire | New Forest | SO40 4AS | HP568336 | Freehold | Flat | 1 | EUV-SH | £61,578 | |
| 6095 | 46 Maritime Avenue, Marchwood, Southampton | Hampshire | New Forest | SO40 4AS | HP568336 | Freehold | Flat | 1 | EUV-SH | £61,578 | |
| 6096 | 48 Maritime Avenue, Marchwood, Southampton | Hampshire | New Forest | SO40 4AS | HP568336 | Freehold | Flat | 1 | EUV-SH | £61,578 | |
| 6097 | 26 Maritime Avenue, Marchwood, Southampton | Hampshire | New Forest | SO40 4AS | HP568336 | Freehold | Flat | 1 | EUV-SH | £61,578 | |
| 6098 | 28 Maritime Avenue, Marchwood, Southampton | Hampshire | New Forest | SO40 4AS | HP568336 | Freehold | Flat | 1 | EUV-SH | £61,578 | |
| 6099 | 30 Maritime Avenue, Marchwood, Southampton | Hampshire | New Forest | SO40 4AS | HP568336 | Freehold | Flat | 1 | EUV-SH | £61,578 | |
| 6101 | 34 Maritime Avenue, Marchwood, Southampton | Hampshire | New Forest | SO40 4AS | HP568336 | Freehold | Flat | 1 | EUV-SH | £59,184 | |
| 6102 | 36 Maritime Avenue, Marchwood, Southampton | Hampshire | New Forest | SO40 4AS | HP568336 | Freehold | Flat | - | EUV-SH | £61,578 | |
| 6103 | 38 Maritime Avenue, Marchwood, Southampton | Hampshire | New Forest | SO40 4AS | HP568336 | Freehold | Flat | 1 | EUV-SH | £61,578 | |
| 6104 6106 | 40 Maritime Avenue, Marchwood, Southampton | Hampshire | New Forest | SO40 4AS SO40 4AR | HP568336 HP568336 | Freehold Freehold | Flat | 1 3 | EUV-SH EUV-SH | £61,578 £94.661 | |
| 6106 | 12 Ordnance Way, Marchwood, Southampton 14 Ordnance Way, Marchwood, Southampton | Hampshire Hampshire | New Forest New Forest | SO40 4AR SO40 4AR | HP568336 HP568336 | Freehold | House House | 3 | EUV-SH EUV-SH | £94,661 £94,625 | |
| 6107 | | | | SO40 4AR | | Freehold | | 3 | EUV-SH | £94,625 £94,625 | |
| 6108 | 32 Ordnance Way, Marchwood, Southampton | Hampshire | New Forest | SO40 4AR | HP568336 HP568336 | Freehold | House House | 3 | EUV-SH | £94,625 £94,625 | |
| 6109 | 34 Ordnance Way, Marchwood, Southampton 20 Ordnance Way, Marchwood, Southampton | Hampshire | New Forest New Forest | SO40 4AR SO40 4AR | HP568336 HP568336 | Freehold | House | 3 | EUV-SH EUV-SH | £94,625 £94,661 | |
| 6111 | 22 Ordnance Way, Marchwood, Southampton 22 Ordnance Way, Marchwood, Southampton | Hampshire | New Forest | SO40 4AR | HP568336 | Freehold | House | 3 | EUV-SH | £94,661 £94,661 | |
| 6111 | | Hampshire | | SO40 4AR SO40 4AR | HP568336 HP568336 | Freehold | | 3 | EUV-SH EUV-SH | £94,661 £94,661 | |
| 6112 | 24 Ordnance Way, Marchwood, Southampton 26 Ordnance Way, Marchwood, Southampton | Hampshire Hampshire | New Forest New Forest | SO40 4AR SO40 4AR | HP568336 HP568336 | Freehold | House House | 3 | EUV-SH EUV-SH | £94,661 £94,661 | |
| 6113 | 8 Ordnance Way, Marchwood, Southampton | Hampshire | New Forest | SO40 4AR | HP568336 | Freehold | House | 3 | EUV-SH | £94,661 £100,563 | |
| 6115 | 18 Ordnance Way, Marchwood, Southampton | Hampshire | New Forest | SO40 4AR | HP568336 | Freehold | House | 4 | EUV-SH | £99,677 | |
| | 20 oranance way, warenwood, southampton | numpsinie | New Forest | 50-10 -1/11 | 111 300330 | Treenoid | nouse | - | 201 311 | 233,077 | |

| Valuer: | JLL |
|--------------------|---------------------------------------|
| Borrower: | Sovereign Housing Association Limited |
| Issuer: | Sovereign Housing Capital Plc |
| Date of Valuation: | 31 October 2019 |

| best hunter in the start set of a binance in the start set of a binane binance in the start set of a binanee in the start set of a bi | | | | | | | | | Bedroom | Basis of | | |
|---|----------------------|---|-----------|-----------------|----------|--------------|------------------------|------------|---------|-----------|----------|----------------------|
| 617 30 Octones We, Machesol. Submargence Hamplate Nov Ford 503 40 PPERADE Frended House 1 Prof. C50,400 010 - Octones We, Machesol. Submargence Hemplate Nov Ford 0.004 40 PPESADE Frended House 1 0.004 50 C50,400 C50,400 C50,400 PPESADE Frended House 1 0.004 50 C50,400 PPESADE Frended House 1 0.004 40 PPESADE Frended House 1 0.004 40 PPESADE Frended House 1 0.004 40 PPESADE | New ActiveH Asset ID | Address | County | Local Authority | Postcode | Title Number | Freehold or Leasehold? | Asset Type | Numbers | Valuation | EUV-SH | MV-T |
| Bit Process Bit Process France Process France Process | 6116 | 28 Ordnance Way, Marchwood, Southampton | Hampshire | New Forest | SO40 4AR | HP568336 | Freehold | House | 4 | EUV-SH | £100,563 | |
| 61134. Dinker May, Judrawah, JudinggringHangkingNar Jeers'5.001.401.958335FinderdNar Jeers'5.001.401.958355FinderdNar Jeers'5.001.401.958355FinderdNar Jeers'1.95931.9 | | | | | | | | | | | | |
| 6191 2 Duburst We, Markhood, Southargion Hangbore Name forst 5004 (PSB35) Fredd Name 1 (PSB45) 6104 (Duburst We, Markhood, Southargion Hangbore Name forst 5004 44 (PSB35) Fredd House 1 (DV34) (PSB45) 6104 (Duburst We, Markhood, Southargion Hangbore Name forst 5004 44 (PSB35) Fredd House 1 (DV34) (PSB45) 6104 Statukenod, Southargion Hangbore Name forst 5004 44 (PSB35) Fredd House 1 (DV34) (PSB35) 6104 Statupe forst, Markhood, Southargion Hangbore Name forst 5004 40 (PSB35) Freddd House 2 (DV34) (PSB35) 6131 Statupe forst, Markhood, Southargion Hangbore Name forst 5004 40 (PSB35) Freddd House 2 (DV34) (PSB35) 6131 Statupe forst, Markhood, Southargion Hangbore Name forst 5004 40 (PSB35) Freddd <td>6118</td> <td>4 Ordnance Way, Marchwood, Southampton</td> <td></td> <td>New Forest</td> <td>SO40 4AR</td> <td>HP568336</td> <td>Freehold</td> <td>House</td> <td>2</td> <td>EUV-SH</td> <td>£85,613</td> <td></td> | 6118 | 4 Ordnance Way, Marchwood, Southampton | | New Forest | SO40 4AR | HP568336 | Freehold | House | 2 | EUV-SH | £85,613 | |
| 6.20 6.000000000000000000000000000000000000 | 6119 | | | New Forest | | | Freehold | | 3 | EUV-SH | | |
| 011 010 distant Way, Matchenes, Subhampion Heng birs New Forst 0104 bit Prenetal No.as 3 U/V 0234 013 010 distant Way, Matchenes, Subhampion Heng birs No.as 010 distant Way, Matchenes, Subhampion Heng birs 010 distant Way, Matchenes, Subhampion Heng birs 010 distant Way, Matchenes, Subhampion Heng birs | | | | | | | | | | | | |
| ib Contract Wey, Matchaood, Sathangebon Hamphrin New Farts Schleid Prediction No.ad 1 PU/Ve PAGA 121 Di Ontract Wey, Marchaood, Sathangebon Hamphrin New Farts Schleid Hendels Freedel Hood 10 UNV FAGA 121 Di Stopper Coor, Marchaood, Sathangebon Hamphrin New Farts SCHL Hood 10 UNV FAGA 123 Di Stopper Coor, Marchaood, Sathangebon Hamphrin New Farts SCHL Hindelshit Hood 10 UNV FAGA 123 Di Stopper Coor, Marchaood, Sathangebon Hamphrin New Farts SCHL Hindelshit Hood New Farts SCHL Hindelshit Hood 10 UNV FAGA 123 Di Stopper Coor, Marchaood, Sathangebon Hamphrin New Farts SCHL Hindelshit Hondelshit Hood Ho | | | | | | | | | 3 | EUV-SH | | |
| 0.21 0.30 drunce Win, Marchwood, Sochwanpton Hempolie New Ferst 500 dluk (Mired) Mone 1 Mund Mund <td></td> | | | | | | | | | | | | |
| 61.44 81 of others Win, Markhweid, Sochampton Hamphe New Force 0004 MI H958336 Freebid Husse 9 U/9 64.56.3 51 Singer Cote, Markhweid, Sochampton Hamphe New Force 504.40 H958336 Freebid Husse 2 U/9 63.56.3 51 Singer Cote, Markhweid, Sochampton Hamphe New Force 504.40 H958336 Freebid Husse 2 U/9 63.56.3 51 Singer Cote, Markhweid, Sochampton Hamphe New Force 504.40 H958336 Freebid Husse 2 U/9 63.56.3 51 Singer Cote, Markhweid, Sochampton Hamphe New Force 504.40 H958356 Freebid Husse 2 U/9 63.56.3 51 Singer Cote, Markhweid, Sochampton Hamphe New Force 504.40 H958356 Freebid Husse 2 U/9 63.56.3 51 Singer Cote, Markhweid, Sochampton Hamphe New Force 504.40 H958356 Freebid Huss 2 U/9 16.4.5.3 | | | | | | | | | | | | |
| 6126 2 Siguri Clos, Marchaod, Schmington Hengbler New Torett 5004 400 H55338 Freed M House 2 EU-S4 6554. 6128 4 Siguri Clos, Marchaod, Schmington Hangbler New Torett 5004 400 H755338 Freed M House 2 EU-S4 655. 6139 5 Siguri Clos, Marchaod, Schmington Hangbler New Forett 5004 400 H755338 Freed M House 2 EU-S4 655. 6139 O Siguri Clos, Marchaod, Schmington Hangbler New Forett 5004.400 H755338 Freed M House 3 EU-S4 655. 6139 O Siguri Clos, Marchaod, Schmington Hangbler New Forett 5004.400 H755338 Freed M House 3 EU-S4 655. 6139 Clos Marchaod, Schmington Hangbler New Forett 5004.400 H755338 Freed M House 3 EU-S4 64.040 6139 Clos Marchaod, Schmington Hangbler New Forett 5004.400 H755338 Freed M House 4 EU-S4 64.040 H755338 Free | | | | | | | | | | | | |
| 5127 3 Suger Cox, Murchwood, Southamjoon Hamphile New Fores S000 400 H958338 Freehold Nouse 2 EU-041 ES543 623 Suger Cox, Murchwood, Southamjoon Hamphile New Fores S000 400 H958338 Freehold Nouse 2 EU-041 ES543 613 Suger Cox, Murchwood, Southamjoon Hamphile New Fores S000 400 H958338 Freehold Nouse 2 EU-041 ES543 613 11 Sigger Cox, Murchwood, Southamjoon Hamphile New Fores S000 401 H958336 Freehold House 2 EU-041 ES543 613 11 Sigger Cox, Murchwood, Southamjoon Hamphile New Fores S000 401 H958336 Freehold House 3 EU-041 ES543 613 12 Sigger Cox, Murchwood, Southamjoon Hamphile New Fores S000 401 H958336 Freehold House 3 EU-041 ES543 613 20 Barcak Saad, Fita 2, Christhuman Boese Christhuman H958336 Freehold Hista 2 Murc ES5448 613 | | | | | | | | | | | | |
| 1232 4 Suger Case, Marchwood, Southampion Hampabine New Forcel S000 4/0 HIS0333 Freehod House 2 EU-04 E56.31 6134 Stapper Case, Marchwood, Southampton Hampabine New Forcel S00.40.40 HIS03334 Freehod House 2 EU-04 E56.31 6134 Stapper Case, Marchwood, Southampton Hampabine New Forcel S00.40.40 HIS03334 Freehod House 3 EU-04 E56.31 6134 Stapper Case, Marchwood, Southampton Hampabine New Forcel S00.40.40 HIS03334 Freehod House 3 EU-04 E45.43 6134 Stapper Case, Marchwood, Southampton Hampabine New Forcel S00.40.40 HIS03334 Freehod House 3 EU-04 E45.44 6134 Stapper Case, Marchwood, Southampton Bampabine New Forcel S00.40.40 HIS03370 Freehod House 4 Mort E45.44 6134 Case Stapper Case, Marchwood, Southampton Dorae Christonuch HD13377 Freehod Hst Case Stapper Case, Marchwood, Southampton H | | | | | | | | | | | | |
| 6139 5 käper Coss, Marchword, Sustampton Hamppite New Forst S0404 U MPS8335 Frenhod House 2 EU-04 E85.03 6131 3 Japper Coss, Marchword, Sustampton Hamppite New Forst S0404 U MPS8335 Frenhod House 2 EU-04 E85.03 6131 13 Signer Coss, Marchword, Sustampton Hamppite New Forst S0404 U MPS8335 Frenhod House 3 EU-04 E85.03 6134 G Slaper Coss, Marchword, Sustampton Hamppite New Forst S0404 U MPS8335 Frenhod House 3 EU-04 E85.03 6136 G Slaper Coss, Marchword, Sustampton Hamppite New Forst S0404 U MPS8335 Frenhod House 3 EU-04 E85.03 6137 C Slaper Coss, Marchword, Sustampton Hamppite New Forst S0404 U MPS8335 Frenhod House 3 EU-04 E85.03 6138 C Slaper Coss, Marchword, Sustampton Hamppite New Forst S0404 U MPS8335 Frenhod House 3 EU-04 Hous5.03 Ho | | | | | | | | | | | | |
| 6131 9 Singer Clas, Narchwood, Soxhangton Hempeline New Feets S040 4.01 9958325 Freehold House 2 U.V.S.F 655.31 6132 9 Singer Clas, Narchwood, Soxhangton Hempeline New Feets S040 4.01 9958325 Freehold House 2 U.V.S.F 655.31 6132 1 Singer Clas, Narchwood, Soxhangton Hempeline New Feets S040 4.01 9958355 Freehold House 3 U.V.S.F 654.01 6137 1 Singer Clas, Narchwood, Soxhangton Hempeline New Feets S040 4.01 19958355 Freehold House 3 U.V.S.F 654.02 6137 1 Singer Clas, Narchwood, Soxhangton Hempeline New Feets S040 4.01 19963356 Freehold House 3 U.V.S.F 654.02 6137 1 Singer Clas, Narchwood, Soxhangton Dame Class Long Dame | | | | | | | | | | | | |
| Bill Bysinger Case, Marchwood, Suchhangton Hengebire New Freet Gold Aul Hreshold Hengebire Heng | | | | | | | | | | | | |
| 5132 13 Supper Cose, Marchwood, Southampton Hampelnie New Forst SOU0 AU HPS6335 Freehod House 2 EUX-91 ES5.01 6134 1 Supper Cose, Marchwood, Southampton Hampelnie New Forst SOU0 AU HPS6335 Freehod House 3 EUX-91 E35.01 6134 1 Supper Cose, Marchwood, Southampton Hampelnie New Forst SOU0 AU HPS6335 Freehod House 3 EUX-91 E35.02 6137 1 Supper Cose, Marchwood, Southampton Hampelnie New Forst SOU0 AU HPS6335 Freehod Hat 3 EUX-91 E35.02 6137 208 Barask Asou, Frat A, Oritischurch Dorst Chrickhurch B123.20 DT143772 Freehod Fat 3 MVT E55.03 6138 208 Barask Asou, Frat A, Oritischurch Dorst Chrickhurch B123.20 DT143772 Freehod Fat 3 MVT E55.03 6138 208 Barask Asou, Frat A, Oritischurch Dorst Chrickhurch B123.20 DT143772 Freehod Fat 3 MVT E55.03 | | | | | | | | | | | | |
| 13.1 13.1 14.1 14.000000000000000000000000000000000000 | | | | | | | | | | | | |
| 6134 15/19per Coss, Marchwood, Sonhampton Hamphire New Forest 5040 AU HP56336 Preebol Nouse 3 EUV-54 65466 6135 75/sper Coss, Marchwood, Sonhampton Hamphire New Forest 5040 AU HP56336 Freehold Nouse 3 EUV-54 65466 6137 208 Barrak Road, Flat J. Christhurch Dorst Christhurch B8123 200 DT143772 Freehold Frat 2 M-7 E55.04 6137 208 Barrak Road, Flat J. Christhurch Dorst Christhurch B8123 200 DT143772 Freehold Frat 2 M-7 E55.04 6138 208 Barrak Road, Flat J. Christhurch Dorst Christhurch B8123 200 DT143772 Freehold Frat 2 M-7 E55.04 6138 208 Barrak Road, Flat J. Christhurch Dorst Christhurch B8123 200 DT143772 Freehold Frat 2 M-7 E55.104 6138 208 Barrak Road, Flat J. Christhurch Dorst Christhurch B812 200 DT143772 Freehold Frat 2 M-7 E55.104 | | | | | | | | | | | | |
| 6135 6136 730per Cose, Marchwood, Southampton Hamphrie Never Forest 5000 AU HP56335 Freebid Hoose 3 EUV-54 6254 6137 123 Super Cose, Marchwood, Southampton Hamphrie Never Forest 5000 AU HP56335 Freebid Hoose 3 EUV-54 EEV-54 6137 208 Barrak Road, Hat J, Christhurch Donest Christhurch B03 300. OT143772 Freebid Hat 3 MAV EES, 104 6138 208 Barrak Road, Hat J, Christhurch Donest Christhurch B03 300. OT143772 Freebid Hat 2 MAV EES, 104 6138 208 Barrak Road, Hat J, Christhurch Dorest Christhurch B03 300. OT143772 Freebid Filt 2 MAV EES, 104 6138 208 Barrak Road, Hat J, Christhurch Dorest Christhurch B03 300. OT143772 Freebid Filt 2 MAV EES, 104 6138 208 Barrak Road, Filt A, Christhurch Dorest Christhurch B03 300. OT143772 Freebid Filt Cirt MAV EES, 104 | | | | | | | | | | | | |
| 6135 7.5 Miger Closs, Marchwood, Southampton Hampihire New Forst S040 40.0 HP56335 Freehold Houze 3 EUV-SH P55456 6176 228 Barrak Roaf, Fla1. (hristhurch Dorset Christchurch BH2 280.0 D1143772 Freehold Flat 2 NWT F655.04 6136 228 Barrak Road, Fla1. (hristhurch Dorset Christchurch BH2 280.0 D1143772 Freehold Flat 2 NWT F653.04 6130 228 Barrak Road, Fla1. (hristhurch Dorset Christchurch BH2 280.0 D1143772 Freehold Flat 2 NWT F653.04 6136 228 Barrak Road, Flat 2. (hristhurch Dorset Christchurch BH2 280.0 D1143772 Freehold Flat 2 NWT F655.38 6136 228 Barrak Road, Flat 2. (hristhurch Dorset Christchurch BH2 280.0 D1143772 Freehold Flat 2 NWT F655.38 6136 228 Barrak Road, Flat 2. (hristhurch Dorset Christchurch BH2 280.0 D1143772 Freehold Flat 2 NWT F655.34 | | | | | | | | | | | | |
| 6137 12 Suppar Clare, Marchwand, Suuthampton Humphine New point 5049 MPSG330 Prehold Haue 1 EUV-SH 6554 6137 208 Barrak Ross, Flat J. Christhurch Dorset Christhurch BH2 22 R0 DT143772 Freehold Flat 2 NV/T E55,104 6138 208 Barrak Ross, Flat J. Christhurch Dorset Christhurch BH2 28 R0 DT143772 Freehold Flat 2 NV/T E55,104 6138 208 Barrak Ross, Flat J. Christhurch Dorset Christhurch BH2 28 R0 DT143772 Freehold Flat 2 NV/T E55,104 6138 208 Barrak Ross, Flat J. Christhurch Dorset Christhurch BH2 28 R0 DT143772 Freehold Flat 2 NV/T E55,104 6138 208 Barrak Ross, Flat J. Christhurch Dorset Christhurch BH2 28 R0 DT143772 Freehold Flat 2 NV/T E55,104 6137 208 Barrak Ross, Flat J. Christhurch Dorset Christhurch BH2 28 R0 DT143772 Freehold Flat 2 NV/T E55,104 <td></td> <td></td> <td></td> <td></td> <td></td> <td></td> <td></td> <td></td> <td>-</td> <td></td> <td></td> <td></td> | | | | | | | | | - | | | |
| 6178 208 mrack koad, Faiz 1, Christhurch Donest Christhurch BH22 280, OT143772, Freehold Faiz 2, N/T (E55.)4 6136 208 mrack koad, Faiz 1, Christhurch Donest Christhurch BH22 280, OT143772, Freehold Faiz 2, N/T (E55.)4 6136 208 mrack koad, Faiz 1, Christhurch Donest Christhurch BH22 280, OT143772, Freehold Faiz 2, N/T (E55.)4 6136 208 mrack koad, Faiz 1, Christhurch Donest Christhurch BH22 280, OT143772, Freehold Faiz 2, N/T (E55.)4 6136 208 mrack koad, Faiz 1, Christhurch Donest Christhurch BH22 280, OT143772, Freehold Faiz 2, N/T (E55.)5 6136 208 barrack koad, Faiz 1, Christhurch Donest Christhurch BH23 280, OT143772, Freehold Faiz 2, N/T (E55.)5 6136 208 barrack koad, Faiz 1, Christhurch Donest Christhurch BH32 280, OT143772, Freehold Faiz 2, N/T (E | | | | | | | | | | | | |
| 6179 208 barrak koal, Faiz, Orintkhurch Donet Orintkhurch BH23 280, OTI43772 Freehold Flat. 2 MVT (ED30) 6180 208 barrak koal, Faiz, Orintkhurch Donet Orintshurch BH23 280, OTI43772 Freehold Flat. 1 MVT (EE510) 6181 208 barrak koal, Faiz, Orintkhurch Dorset Orintshurch BH23 280, OTI43772, Freehold Flat. 2 MVT (EE530) 6183 208 barrak koal, Faiz, Orintkhurch Dorset Orintkhurch BH32 280, OTI43772, Freehold Flat. 2 MVT (EE538) 6183 208 barrak koal, Faiz, Orintkhurch Dorset Orintkhurch BH32 280, OTI43772, Freehold Flat. 2 MVT (EE538) 6183 208 barrak koal, Faiz, Orintkhurch Dorset Orintkhurch BH32 280, OTI43772, Freehold Flat. 2 MVT (EE538) 6184 208 barrak koal, Faiz, Orintkhurch Dorset Orintkhurch BH32 280, OTI43772, Freehold Flat. 2 MVT (E53.34) | | | | | | | | | | | | |
| 6180 208 Barack Soc, Flat, Christhurch Dorset Christhurch BH2 22 BQ, DT143772 Freehold Flat, 1 MVT F653A3 6181 208 Barack Soc, Flat, S, Christhurch Dorset Christhurch BH2 22 BQ, DT143772 Freehold Flat, 2 MVT F653A4 6184 208 Barack Soc, Flat, S, Christhurch Dorset Christhurch BH2 22 BQ, DT143772 Freehold Flat, 2 MVT F653A4 6184 208 Barack Soc, Flat, S, Christhurch Dorset Christhurch BH2 22 BQ, DT143772 Freehold Flat, 2 MVT F653A4 6184 208 Barack Soc, Flat, S, Christhurch Dorset Christhurch BH2 28 BQ, DT143772 Freehold Flat, 2 MVT F653A4 6184 208 Barack Soc, Flat, J, Christhurch Dorset Christhurch BH2 28 BQ, DT143772 Freehold Flat, 2 MVT F653A4 6184 218 Barack Soc, Flat, J, Christhurch Dorset Christhurch BH2 28 BQ, DT143772 Freehold Flat, 3 MVT F753A7 7133 218 Barack Soc, Flat, J, Christhurch Dorset Borsec DT143772 Freehold Flat, | | | | | | | | | | | | £118,445 |
| 61.81 208 Barrack Road, Fai S, Christchurch Dorset Christchurch BH2 2 200 Or143772 Freehol Filt 2 M-VT E65.104 6138 208 Barrack Road, Fai S, Christchurch Dorset Christchurch BH2 2 200 Or143772 Freehol Filt 2 M-VT E65.104 6136 208 Barrack Road, Fai S, Christchurch Dorset Christchurch BH2 2 200 Or143772 Freehol Filt 2 M-VT E65.104 6136 208 Barrack Road, Fai L, Christchurch Dorset Christchurch BH2 2 200 Or143772 Freehol Filt 2 M-VT E65.104 6136 208 Barrack Road, Fai L, Christchurch Dorset Christchurch BH2 2 200 Or143772 Freehol Filt 2 M-VT E65.104 6138 208 Barrack Road, Fai L, Christchurch Dorset Bournemouth BH1 450 D712077 Freehol House 3 M-VT E75.172 7137 23 Northcotz Road, Bournemouth Dorost Bournemouth BH1 45 | | | | | | | | | | | | £118,445 |
| 6132 208 Barrack Road, Fill 2, Nirkthurch Dorst Christhurch BH22 200 D114772 Freehold Falz 2 M-V1 655,04 6138 208 Barrack Road, Fill 2, Nirkthurch Dorst Christhurch BH22 200 D114772 Freehold Falz 2 M-V1 655,383 6136 208 Barrack Road, Fill 2, Nirkthurch Dorst Christhurch BH22 200 D114772 Freehold Falz 2 M-V1 655,383 6136 208 Barrack Road, Fill 2, Oritsthurch Dorst Christhurch BH22 200 D114772 Freehold Falz 2 M-V1 655,044 6137 208 Barrack Road, Fill 2, Oritsthurch Dorst Christhurch BH23 200 D114772 Freehold Houz 3 M-V1 655,044 6138 238 Narthote Road, Bournemouth Dorst Bournemouth BH1456 D728979 Freehold Houz 3 M-V1 677,072 7138 23 Narthote Road, Bournemouth Dorst Bournemouth BH1456 D728979 Freehold Houz 3 M-V1 677,072 7 | | | | | | | | | | | | £139,417 |
| 6183 208 Barrak koad, Flat 7, Christhurch Drist Christhurch BH2 200 DT143772 Freehol Flat 2 M-V 655333 6186 208 Barrak koad, Flat 7, Christhurch Dorset Christhurch BH2 3280 DT143772 Freehold Flat 2 M-V 655333 6186 208 Barrak koad, Flat 1, Christhurch Dorset Christhurch BH2 3280 DT143772 Freehold Flat 2 M-V 655144 6187 208 Barrak koad, Flat 1, Christhurch Dorset Christhurch BH2 3280 DT143772 Freehold Flat 2 M-V 655144 6188 208 Barrak koad, Flat 1, Christhurch Dorset Bournemouth BH2 3280 DT143772 Freehold Haus 3 M-V 655144 7137 23 Northocte Road, Bournemouth Dorset Bournemouth BH1 456 DT289279 Freehold House 3 M-V 677072 7140 23 Northocte Road, Bournemouth Dorset Bournemouth BH1 456 DT289279 Freehold House 3 M-V 677072 | | | | | | | | | | | | £111,728 |
| 1518 208 Barack Road, Flat, Christhurch Danzet Christhurch BH23 280 OTH3772 Freehold Flat 2 NVT E65335 6186 208 Barack Road, Flat, Christhurch Doraet Christhurch BH23 280 OTH3772 Freehold Flat 2 NVT E65335 6186 208 Barack Road, Flat 10, Christhurch Doraet Christhurch BH23 280 OTH3772 Freehold Flat 2 NVT E65340 6187 208 Barack Road, Flat 10, Christhurch Doraet Christhurch BH23 280 OTH3772 Freehold Flat 2 NVT E55,172 7137 23 Northoce Road, Bournemouth Doraet Bournemouth BH1456 OT280979 Freehold House 3 NVT E77,072 7138 23 Northoce Road, Bournemouth Doraet Bournemouth BH1456 OT280979 Freehold House 3 NVT E77,072 7140 23 Northoce Road, Bournemouth Doraet Bournemouth BH1456 OT280979 Freehold House 3 NVT E77,072 7144 | | 208 Barrack Road, Flat 5, Christchurch | Dorset | Christchurch | | | | Flat | 2 | | | £118,445 |
| 6186208 Barack Road, Hai S, ChristhurchDoretChristhurchBit2 2800714377FreeholdFlat2NFT610346187208 Barack Road, Hai J, ChristhurchDoretChristhurchBit2 2800714377FreeholdFlat2NFT653.046188208 Barack Road, Hai J, ChristhurchDoretChristhurchBit2 2800714377FreeholdFlat2NFT653.046189208 Barack Road, Flat J, ChristhurchDoretChristhurchBit2 2800714377FreeholdBurgalow1MFT653.046189210 Barack Road, BurnemouthDoretDoretBurnemouthBit4550728079FreeholdHouse3MFT677.077714021 Northorte Road, BournemouthDoretBournemouthBit4550728079FreeholdHouse3MFT677.077714121 Northorte Road, BournemouthDoretBournemouthBit4560728079FreeholdHouse3MFT677.077714229 Northorte Road, BournemouthDoretBournemouthBit4560728079FreeholdHouse3MFT67.077714325 Northorte Road, BournemouthDoretBournemouthBit4560728079FreeholdHouse3MFT67.077714425 Northorte Road, BournemouthDoretBournemouthBit4560728079FreeholdHouse3MFT67.077714425 Northorte Road, Bournemouth< | | 208 Barrack Road, Flat 7, Christchurch | Dorset | Christchurch | | | | | 2 | | | £118,445 |
| 6186208 Barack Road, Hild Y, ChristchurchDorsetChristchurchBH23 200DT143772FreeholFlat2MVT1618.146187208 Barack Road, Hild Y, ChristchurchDorsetChristchurchBH23 200DT143772FreeholdFlat2MVT1655.1046188208 Barack Road, ChristchurchDorsetChristchurchBH23 200DT143772FreeholdHua3MVT1655.1046189218 Northcate Road, BournemouthDorsetChristchurchBH14 56DT280979FreeholdHouse3MVT171072714021 Northcate Road, BournemouthDorsetBournemouthBH14 56DT280979FreeholdHouse3MVT1771072714127 Northcate Road, BournemouthDorsetBournemouthBH14 56DT280979FreeholdHouse3MVT1771072714227 Northcate Road, BournemouthDorsetBournemouthBH14 56DT280979FreeholdHouse3MVT1771072714328 Northcate Road, BournemouthDorsetBournemouthBH14 56DT280979FreeholdHouse3MVT1771072714423 Northcate Road, BournemouthDorsetBournemouthBH14 56DT280979FreeholdHouse3MVT1771072714519 Northcate Road, BournemouthDorsetBournemouthBH14 56DT280979FreeholdHouse3MVT1771072714612 Northcate Road, B | | 208 Barrack Road, Flat 8, Christchurch | Dorset | Christchurch | BH23 2BQ | DT143772 | | Flat | 2 | MV-T | £65,383 | £118,953 |
| 16187208 Barrak Road, Flat 10, ChrischurchDorsetChrischurchBH2 22 R0Dr14 372FreeholdFlat2M-T665, 1046188210 Barrak Road, ChrischurchDorsetChrischurchBH2 32 R0Dr14 377.FreeholdBungalow1M-T65, 104713723 Northocte Road, BournemouthDorsetBournemouthBH1 456D7280979FreeholdHouse3M-TF77, 072713823 Northocte Road, BournemouthDorsetBournemouthBH1 456D7280979FreeholdHouse3M-TF77, 072714021 Northocte Road, BournemouthDorsetBournemouthBH1 456D7280979FreeholdHouse3M-TF77, 072714127 Northocte Road, BournemouthDorsetBournemouthBH1 456D7280979FreeholdHouse3M-TF77, 072714223 Northocte Road, BournemouthDorsetBournemouthBH1 456D7280979FreeholdHouse3M-TF77, 072714425 Northocte Road, BournemouthDorsetBournemouthBH1 456D7280979FreeholdHouse3M-TF77, 072714519 Northocte Road, BournemouthDorsetBournemouthBH1 456D728079FreeholdHouse3M-TF77, 072714619 Northocte Road, BournemouthDorsetBournemouthBH1 456D728079FreeholdHouse3M-TF77, 072714721 Northocte Road | 6185 | 208 Barrack Road, Flat 6, Christchurch | Dorset | Christchurch | BH23 2BQ | DT143772 | Freehold | Flat | 2 | MV-T | £61,525 | £111,933 |
| 1618208 Barrack Road, Fjart 1, ChristchurchDorsetChristchurchBH23 200DT143772FreeholdFjart2MVT665,102713723 Northocte Road, BournemouthDorsetBournemouthBH1 456DT280979FreeholdHouse3MV-T€15,172713823 A Northocte Road, BournemouthDorsetBournemouthBH1 456DT280979FreeholdHouse3MV-T€77,072714021 Northocte Road, BournemouthDorsetBournemouthBH1 456DT280979FreeholdHouse3MV-T€77,072714127 Northocte Road, BournemouthDorsetBournemouthBH1 456DT280979FreeholdHouse3MV-T€77,072714229 Northocte Road, BournemouthDorsetBournemouthBH1 456DT280979FreeholdHouse3MV-T€77,072714325 Northocte Road, BournemouthDorsetBournemouthBH1 456DT280979FreeholdHouse3MV-T€77,072714425 Northocte Road, BournemouthDorsetBournemouthBH1 456DT280979FreeholdHouse3MV-T€77,072714727 Northocte Road, BournemouthDorsetBournemouthBH1 456DT280979FreeholdHouse3MV-T€77,0727146124 Northocte Road, BournemouthDorsetBournemouthBH1 456DT280979FreeholdHouse3MV-T€77,072714727 Northocte R | 6186 | 208 Barrack Road, Flat 9, Christchurch | Dorset | Christchurch | BH23 2BQ | DT143772 | Freehold | Flat | 2 | MV-T | £108,414 | £139,417 |
| 1619210 Barrack Road, ChristchurchDorsetChristchurchBH23 2RQDT143772FreeholdBungalow1MV-T51,712713723 Northocte Road, BournenouthDorsetBournenouthBH1 456DT280979FreeholdHouse3MV-T677,0727138134 Northocte Road, BournenouthDorsetBournenouthBH1 456DT280979FreeholdHouse3MV-T677,072714021 Northocte Road, BournenouthDorsetBournenouthBH1 456DT280979FreeholdHouse3MV-T677,072714127 Northocte Road, BournenouthDorsetBournenouthBH1 456DT280979FreeholdHouse3MV-T677,072714229 Northocte Road, BournenouthDorsetBournenouthBH1 456DT280979FreeholdHouse3MV-T677,072714425 Northocte Road, BournenouthDorsetBournenouthBH1 456DT280979FreeholdHouse3MV-T677,072714425 Northocte Road, BournenouthDorsetBournenouthBH1 456DT280979FreeholdHouse3MV-T677,072714429 Northocte Road, BournenouthDorsetBournenouthBH1 456DT280979FreeholdHouse3MV-T677,072714429 Northocte Road, BournenouthDorsetBournenouthBH1 456DT280979FreeholdHouse3MV-T672,072714429 Northocte Road, Bou | 6187 | 208 Barrack Road, Flat 10, Christchurch | Dorset | Christchurch | BH23 2BQ | DT143772 | Freehold | Flat | 2 | MV-T | £65,104 | £118,445 |
| 113723 Northoote Road, BournemouthDorsetBournemouthBH1 456DT280979FreeholdHouse3MV-T€107.4727138139 Northoote Road, BournemouthDorsetBournemouthBH1 456DT280979FreeholdHouse3MV-T€77.072714021 Northoote Road, BournemouthDorsetBournemouthBH1 456DT280979FreeholdHouse3MV-T€77.072714127 Northoote Road, BournemouthDorsetBournemouthBH1 456DT280979FreeholdHouse3MV-T€77.072714229 Northoote Road, BournemouthDorsetBournemouthBH1 456DT280979FreeholdHouse3MV-T€77.072714325 Northoote Road, BournemouthDorsetBournemouthBH1 456DT280979FreeholdHouse3MV-T€17.072714425A Northoote Road, BournemouthDorsetBournemouthBH1 456DT280979FreeholdHouse3MV-T€17.072714519 Northoote Road, BournemouthDorsetBournemouthBH1 456DT280979FreeholdHouse3MV-T€17.072714621 Northoote Road, BournemouthDorsetBournemouthBH1 456DT280979FreeholdHouse3MV-T€17.072714727 Northoote Road, BournemouthDorsetBournemouthBH1 456DT280979FreeholdHouse3MV-T€17.072714829 Northoote Road, Bourn | 6188 | 208 Barrack Road, Flat 11, Christchurch | Dorset | Christchurch | BH23 2BQ | DT143772 | Freehold | Flat | 2 | MV-T | £65,104 | £118,445 |
| 13823A Northocte Road, BournenouthDorsetBournenouthBH1 4SGDT28079FreeholdHouse3MV-7677.072714021 Northocte Road, BournenouthDorsetBournenouthBH1 4SGDT280979FreeholdHouse3MV-7677.072714127 A Northocte Road, BournenouthDorsetBournenouthBH1 4SGDT280979FreeholdHouse3MV-7677.072714229 Northocte Road, BournenouthDorsetBournenouthBH1 4SGDT280979FreeholdHouse3MV-7677.072714325 Northocte Road, BournenouthDorsetBournenouthBH1 4SGDT280979FreeholdHouse3MV-7677.072714425 Northocte Road, BournenouthDorsetBournenouthBH1 4SGDT280979FreeholdHouse3MV-7677.072714619 Northocte Road, BournenouthDorsetBournenouthBH1 4SGDT280979FreeholdHouse3MV-7677.072714727 Northocte Road, BournenouthDorsetBournenouthBH1 4SGDT28079FreeholdHouse3MV-7677.072714823 Northocte Road, BournenouthDorsetBournenouthBH1 4SGDT28079FreeholdHouse3MV-7675.079716612 Haviland Koad, East, Boscombe,BournenouthDorsetBournenouthBH1 4SGDT280740FreeholdHouse1MV-7655.045716711 Haviland Ko | 6189 | 210 Barrack Road, Christchurch | Dorset | Christchurch | BH23 2BQ | DT143772 | Freehold | Bungalow | 1 | MV-T | £51,712 | £94,081 |
| 13919A Northote Road, BournemouthDorsetBournemouthBH1 45GDT280979FreeholdHouse3MV-T677.072714021 Northote Road, BournemouthDorsetBournemouthBH1 45GDT280979FreeholdHouse3MV-T677.072714127 Northote Road, BournemouthDorsetBournemouthBH1 45GDT280979FreeholdHouse3MV-T677.072714325 Northote Road, BournemouthDorsetBournemouthBH1 45GDT280979FreeholdHouse3MV-T677.072714425A Northote Road, BournemouthDorsetBournemouthBH1 45GDT280979FreeholdHouse3MV-T677.072714521A Northote Road, BournemouthDorsetBournemouthBH1 45GDT280979FreeholdHouse3MV-T677.072714621A Northote Road, BournemouthDorsetBournemouthBH1 45GDT280979FreeholdHouse3MV-T677.072714727 Northote Road, BournemouthDorsetBournemouthBH1 45GDT280979FreeholdHouse3MV-T677.072714823 Northote Road, BournemouthDorsetBournemouthBH1 45GDT280979FreeholdHouse3MV-T675.079714824 Northote Road, BournemouthDorsetBournemouthBH1 45GDT28079FreeholdHouse4MV-T657.979714614 Nailand Road, fast, Boscombe,Bou | 7137 | 23 Northcote Road, Bournemouth | Dorset | Bournemouth | BH1 4SG | DT280979 | Freehold | House | 3 | MV-T | £108,414 | £139,417 |
| 74021 Northcote Road, BournemouthDorsetBournemouthBH1 45GDT280979FreeholdHouse3MV-T£77,072714227 Northcote Road, BournemouthDorsetBournemouthBH1 45GDT280979FreeholdHouse3MV-T£77,072714325 Northcote Road, BournemouthDorsetBournemouthBH1 45GDT280979FreeholdHouse3MV-T£77,072714325 Northcote Road, BournemouthDorsetBournemouthBH1 45GDT280979FreeholdHouse3MV-T£77,072714419 Northcote Road, BournemouthDorsetBournemouthBH1 45GDT280979FreeholdHouse3MV-T£77,072714621A Northcote Road, BournemouthDorsetBournemouthBH1 45GDT280979FreeholdHouse3MV-T£77,072714727 Northcote Road, BournemouthDorsetBournemouthBH1 45GDT280979FreeholdHouse3MV-T£77,072714829A Northcote Road, BournemouthDorsetBournemouthBH1 45GDT280979FreeholdHouse3MV-T£77,0727146123 Haviland Road, East, Boscombe,BournemouthDorsetBournemouthBH1 45GDT280979FreeholdHouse3MV-T£75,2097146123 Haviland Road, East, Boscombe,BournemouthDorsetBournemouthBH1 45GDT28079FreeholdHouse1MV-T£55,4057156< | 7138 | 23A Northcote Road, Bournemouth | Dorset | Bournemouth | BH1 4SG | DT280979 | Freehold | House | 3 | MV-T | £77,072 | £136,903 |
| 714127A Northcote Road, BournemouthDorsetBournemouthBH1 4SGDT280979FreeholdHouse3MV-T€71,577714229 Northcote Road, BournemouthDorsetBournemouthBH1 4SGDT280979FreeholdHouse3MV-T€76,287714325 Northcote Road, BournemouthDorsetBournemouthBH1 4SGDT280979FreeholdHouse3MV-T€108,414714519 Northcote Road, BournemouthDorsetBournemouthBH1 4SGDT280979FreeholdHouse3MV-T€108,414714621 Northcote Road, BournemouthDorsetBournemouthBH1 4SGDT280979FreeholdHouse3MV-T€77,072714727 Northcote Road, BournemouthDorsetBournemouthBH1 4SGDT280979FreeholdHouse3MV-T€75,099714829A Northcote Road, BournemouthDorsetBournemouthBH1 4SGDT280979FreeholdHouse3MV-T€75,0997146125 Haviland Road, East, Boscombe,BournemouthDorsetBournemouthBH7 6HNDT263740FreeholdFalt1MV-T€58,0457165125 Haviland Road, East, Boscombe,BournemouthDorsetBournemouthBH7 6HLDT263740FreeholdBunglow1MV-T€58,045716413 Haviland Mews, Haviland Road, East, Boscombe,BournemouthDorsetBournemouthBH7 6HLDT263740FreeholdBunglow1MV-T <td< td=""><td>7139</td><td>19A Northcote Road, Bournemouth</td><td>Dorset</td><td>Bournemouth</td><td>BH1 4SG</td><td>DT280979</td><td>Freehold</td><td>House</td><td>3</td><td>MV-T</td><td>£77,072</td><td>£136,903</td></td<> | 7139 | 19A Northcote Road, Bournemouth | Dorset | Bournemouth | BH1 4SG | DT280979 | Freehold | House | 3 | MV-T | £77,072 | £136,903 |
| 714229 Northote Road, BournemouthDorsetBournemouthBH1 45GDT280979FreeholdHouse3MV-T£77,072714325 Northote Road, BournemouthDorsetBournemouthBH1 45GDT280979FreeholdHouse3MV-T£76,287714425 Northote Road, BournemouthDorsetBournemouthBH1 45GDT280979FreeholdHouse3MV-T£77,072714519 Northote Road, BournemouthDorsetBournemouthBH1 45GDT280979FreeholdHouse3MV-T£77,072714621A Northote Road, BournemouthDorsetBournemouthBH1 45GDT280979FreeholdHouse3MV-T£77,072714727 Northote Road, BournemouthDorsetBournemouthBH1 45GDT280979FreeholdHouse3MV-T£77,072714829A Northote Road, BournemouthDorsetBournemouthBH1 45GDT280979FreeholdHouse3MV-T£77,072716512 Haviland Road, East, Boscombe, BournemouthDorsetBournemouthBH1 6HNDT263740FreeholdHouse1MV-T£58,045716611 Haviland Mews, Haviland Road, East, Boscombe, BournemouthDorsetBournemouthBH7 6HLDT263740FreeholdBungalow1MV-T£58,045716913 Haviland Mews, Haviland Road, East, Boscombe, BournemouthDorsetBournemouthBH7 6HLDT263740FreeholdBungalow1MV | 7140 | 21 Northcote Road, Bournemouth | Dorset | Bournemouth | BH1 4SG | DT280979 | Freehold | House | 3 | MV-T | £77,072 | £136,903 |
| 714325 Northocte Road, BournemouthDorsetBournemouthBH1 45GDT280979FreeholdHouse3MV-T£76,287714425A Northocte Road, BournemouthDorsetBournemouthBH1 45GDT280979FreeholdHouse3MV-T£108,414714519 Northocte Road, BournemouthDorsetBournemouthBH1 45GDT280979FreeholdHouse3MV-T£77,072714621 A Northocte Road, BournemouthDorsetBournemouthBH1 45GDT280979FreeholdHouse3MV-T£77,072714727 Northocte Road, BournemouthDorsetBournemouthBH1 45GDT280979FreeholdHouse3MV-T£77,072714829 Northocte Road, BournemouthDorsetBournemouthBH1 45GDT280979FreeholdHouse3MV-T£77,072714512 Haviland Road, East, Boscombe,BournemouthDorsetBournemouthBH1 45GDT28079FreeholdFlat1MV-T£58,045716612 Haviland Road, East, Boscombe,BournemouthDorsetBournemouthBH7 6H1DT263740FreeholdBungalow1MV-T£58,04571686 Haviland Mews, Haviland Road, East, Boscombe,BournemouthDorsetBournemouthBH7 6H1DT263740FreeholdBungalow1MV-T£58,045717013 Haviland Mews, Haviland Road, East, Boscombe,BournemouthDorsetBournemouthBH7 6H1DT263740FreeholdBungalow< | 7141 | 27A Northcote Road, Bournemouth | Dorset | Bournemouth | BH1 4SG | DT280979 | Freehold | House | 3 | MV-T | £71,557 | £130,185 |
| 714425A Northcote Road, BournemouthDorsetBournemouthBH1 45GDT280979FreeholdHouse3MV-Tf108,414714519 Northcote Road, BournemouthDorsetBournemouthBH1 45GDT280979FreeholdHouse3MV-Tf77,072714727 Northcote Road, BournemouthDorsetBournemouthBH1 45GDT280979FreeholdHouse3MV-Tf77,072714727 Northcote Road, BournemouthDorsetBournemouthBH1 45GDT280979FreeholdHouse3MV-Tf77,072714629A Northcote Road, BournemouthDorsetBournemouthBH1 45GDT28079FreeholdHouse3MV-Tf77,0727165123 Haviland Road, East, Boscombe,BournemouthDorsetBournemouthBH7 6HNDT263740FreeholdFlat1MV-Tf58,045716613 Haviland Kead, East, Boscombe,BournemouthDorsetBournemouthBH7 6HLDT263740FreeholdBungalow1MV-Tf58,045716711 Haviland Mews, Haviland Road, East, Boscombe,BournemouthDorsetBournemouthBH7 6HLDT263740FreeholdBungalow1MV-Tf58,045716913 Haviland Mews, Haviland Road, East, Boscombe,BournemouthDorsetBournemouthBH7 6HLDT263740FreeholdBungalow1MV-Tf58,045717018 Haviland Mews, Haviland Road, East, Boscombe,BournemouthDorsetBournemouthBH7 6HLDT263740 </td <td>7142</td> <td>29 Northcote Road, Bournemouth</td> <td>Dorset</td> <td>Bournemouth</td> <td>BH1 4SG</td> <td>DT280979</td> <td>Freehold</td> <td>House</td> <td>3</td> <td>MV-T</td> <td>£77,072</td> <td>£136,903</td> | 7142 | 29 Northcote Road, Bournemouth | Dorset | Bournemouth | BH1 4SG | DT280979 | Freehold | House | 3 | MV-T | £77,072 | £136,903 |
| 714519 Northcote Road, BournemouthDorsetBournemouthBH1 4SGDT280979FreeholdHouse3MV-TF77,072714621A Northcote Road, BournemouthDorsetBournemouthBH1 4SGDT280979FreeholdHouse3MV-TF77,072714727 Northcote Road, BournemouthDorsetBournemouthBH1 4SGDT280979FreeholdHouse3MV-TF77,072714829A Northcote Road, BournemouthDorsetBournemouthBH1 4SGDT263740FreeholdFlat1MV-TF77,0727165123 Haviland Road, East, Boscombe,BournemouthDorsetBournemouthBH7 6HNDT263740FreeholdFlat1MV-TF58,045716711 Haviland Mews, Haviland Road, East, Boscombe,BournemouthDorsetBournemouthBH7 6HLDT263740FreeholdBungalow1MV-TF58,045716913 Haviland Mews, Haviland Road, East, Boscombe,BournemouthDorsetBournemouthBH7 6HLDT263740FreeholdBungalow1MV-TF58,045716913 Haviland Mews, Haviland Road, East, Boscombe,BournemouthDorsetBournemouthBH7 6HLDT263740FreeholdBungalow1MV-TF58,045716018 Haviland Mews, Haviland Road, East, Boscombe,BournemouthDorsetBournemouthBH7 6HLDT263740FreeholdBungalow1MV-TF58,045717018 Haviland Mews, Haviland Road, East, Boscombe,BournemouthDorset | 7143 | 25 Northcote Road, Bournemouth | Dorset | Bournemouth | BH1 4SG | DT280979 | Freehold | House | 3 | MV-T | £76,287 | £136,903 |
| 714621A Northcote Road, BournemouthDorsetBournemouthBH1 4SGDT280979FreeholdHouse3MV-T\$77,072714727 Northcote Road, BournemouthDorsetBournemouthBH1 4SGDT280979FreeholdHouse3MV-T\$77,072714829A Northcote Road, BournemouthDorsetBournemouthBH1 4SGDT280979FreeholdHouse3MV-T\$77,0727165123 Haviland Road, East, Boscombe,BournemouthDorsetBournemouthBH7 6HNDT263740FreeholdFlat2MV-T\$58,045716611 Haviland Mews, Haviland Road, East, Boscombe,BournemouthDorsetBournemouthBH7 6HNDT263740FreeholdBungalow1MV-T\$58,045716913 Haviland Mews, Haviland Road, East, Boscombe,BournemouthDorsetBournemouthBH7 6HLDT263740FreeholdBungalow1MV-T\$58,045716913 Haviland Mews, Haviland Road, East, Boscombe,BournemouthDorsetBournemouthBH7 6HLDT263740FreeholdBungalow1MV-T\$55,045717018 Haviland Mews, Haviland Road, East, Boscombe,BournemouthDorsetBournemouthBH7 6HLDT263740FreeholdBungalow1MV-T\$55,045717119 Haviland Mews, Haviland Road, East, Boscombe,BournemouthDorsetBournemouthBH7 6HLDT263740FreeholdBungalow1MV-T\$55,73571732 Haviland Mews, Haviland Road, East, Boscombe,Bou | 7144 | 25A Northcote Road, Bournemouth | Dorset | Bournemouth | BH1 4SG | DT280979 | Freehold | House | 3 | MV-T | £108,414 | £139,417 |
| 714621A Northcote Road, BournemouthDorsetBournemouthBH1 4SGDT280979FreeholdHouse3MV-T£77,072714727 Northcote Road, BournemouthDorsetBournemouthBH1 4SGDT280979FreeholdHouse3MV-T£77,072714829A Northcote Road, BournemouthDorsetBournemouthBH1 4SGDT280979FreeholdHouse3MV-T£77,0727165123 Haviland Road, East, Boscombe,BournemouthDorsetBournemouthBH7 6HNDT263740FreeholdFlat2MV-T£58,045716711 Haviland Mews, Haviland Road, East, Boscombe,BournemouthDorsetBournemouthBH7 6HLDT263740FreeholdBungalow1MV-T£58,045716913 Haviland Mews, Haviland Road, East, Boscombe,BournemouthDorsetBournemouthBH7 6HLDT263740FreeholdBungalow1MV-T£58,045716913 Haviland Mews, Haviland Road, East, Boscombe,BournemouthDorsetBournemouthBH7 6HLDT263740FreeholdBungalow1MV-T£58,045717119 Haviland Mews, Haviland Road, East, Boscombe,BournemouthDorsetBournemouthBH7 6HLDT263740FreeholdBungalow1MV-T£58,045717214 Haviland Mews, Haviland Road, East, Boscombe,BournemouthDorsetBournemouthBH7 6HLDT263740FreeholdBungalow1MV-T£58,04571732 Haviland Mews, Haviland Road, East, Boscombe,Bou | 7145 | 19 Northcote Road, Bournemouth | Dorset | Bournemouth | BH1 4SG | DT280979 | Freehold | House | 3 | MV-T | £77,072 | £136,903 |
| 714727 Northocte Road, BournemouthDorsetBournemouthBH1 4SGDT280979FreeholdHouse3MV-T£75,099714829A Northocte Road, BournemouthDorsetBournemouthBH1 4SGDT280979FreeholdHouse3MV-T£77,0727165123 Haviland Road, East, Boscombe,BournemouthDorsetBournemouthBH7 6HNDT263740FreeholdFlat1MV-T£58,045716711 Haviland Road, East, Boscombe,BournemouthDorsetBournemouthBH7 6HLDT263740FreeholdBungalow1MV-T£58,04571686 Haviland Mews, Haviland Road, East, Boscombe,BournemouthDorsetBournemouthBH7 6HLDT263740FreeholdBungalow1MV-T£58,045716913 Haviland Mews, Haviland Road, East, Boscombe,BournemouthDorsetBournemouthBH7 6HLDT263740FreeholdBungalow1MV-T£58,045717018 Haviland Mews, Haviland Road, East, Boscombe,BournemouthDorsetBournemouthBH7 6HLDT263740FreeholdBungalow1MV-T£58,045717119 Haviland Mews, Haviland Road, East, Boscombe,BournemouthDorsetBournemouthBH7 6HLDT263740FreeholdBungalow1MV-T£58,045717214 Haviland Mews, Haviland Road, East, Boscombe,BournemouthDorsetBournemouthBH7 6HLDT263740FreeholdBungalow1MV-T£58,045717214 Haviland Mews, Haviland Road, Ea | 7146 | | | | BH1 4SG | | Freehold | | 3 | MV-T | | £136,903 |
| 714829A Northcote Road, BournemouthDorsetBournemouthBH1 4SGDT280979FreeholdHouse3MV-T£77,0727165123 Haviland Road, East, Boscombe,BournemouthDorsetBournemouthBH7 6HNDT263740FreeholdFlat1MV-T£57,9797166125 Haviland Road, East, Boscombe,BournemouthDorsetBournemouthBH7 6HNDT263740FreeholdFlat2MV-T£58,045716711 Haviland Mews, Haviland Road, East, Boscombe,BournemouthDorsetBournemouthBH7 6HLDT263740FreeholdBungalow1MV-T£58,04571686 Haviland Mews, Haviland Road, East, Boscombe,BournemouthDorsetBournemouthBH7 6HLDT263740FreeholdBungalow1MV-T£58,045716913 Haviland Mews, Haviland Road, East, Boscombe,BournemouthDorsetBournemouthBH7 6HLDT263740FreeholdBungalow1MV-T£58,045717018 Haviland Mews, Haviland Road, East, Boscombe,BournemouthDorsetBournemouthBH7 6HLDT263740FreeholdBungalow1MV-T£58,045717214 Haviland Mews, Haviland Road, East, Boscombe,BournemouthDorsetBournemouthBH7 6HLDT263740FreeholdBungalow1MV-T£58,04571732 Haviland Mews, Haviland Road, East, Boscombe,BournemouthDorsetBournemouthBH7 6HLDT263740FreeholdBungalow1MV-T£58,04571743 Havil | 7147 | | | | | | Freehold | House | 3 | MV-T | | £136,830 |
| 7165123 Haviland Road, East, Boscombe,BournemouthDorsetBournemouthBH7 6HNDT263740FreeholdFlat1MV-T£57,9797166125 Haviland Road, East, Boscombe,BournemouthDorsetBournemouthBH7 6HNDT263740FreeholdFlat2MV-T£58,045716711 Haviland Mews, Haviland Road, East, Boscombe,BournemouthDorsetBournemouthBH7 6HLDT263740FreeholdBungalow1MV-T£58,04571686 Haviland Mews, Haviland Road, East, Boscombe,BournemouthDorsetBournemouthBH7 6HLDT263740FreeholdBungalow1MV-T£58,045716913 Haviland Mews, Haviland Road, East, Boscombe,BournemouthDorsetBournemouthBH7 6HLDT263740FreeholdBungalow1MV-T£55,979717018 Haviland Mews, Haviland Road, East, Boscombe,BournemouthDorsetBournemouthBH7 6HLDT263740FreeholdBungalow1MV-T£58,045717214 Haviland Mews, Haviland Road, East, Boscombe,BournemouthDorsetBournemouthBH7 6HLDT263740FreeholdBungalow1MV-T£58,04571732 Haviland Mews, Haviland Road, East, Boscombe,BournemouthDorsetBournemouthBH7 6HLDT263740FreeholdBungalow1MV-T£58,04571732 Haviland Mews, Haviland Road, East, Boscombe,BournemouthDorsetBournemouthBH7 6HLDT263740FreeholdHouse1MV-T£58,045< | | | | | | | | | 3 | MV-T | | £136,903 |
| 7166125 Haviland Road, East, Boscombe,BournemouthDorsetBournemouthBH7 6HLD7263740FreeholdFlat2MV-T£58,045716711 Haviland Mews, Haviland Road, East, Boscombe,BournemouthDorsetBournemouthBH7 6HLD7263740FreeholdBungalow1MV-T£58,04571686 Haviland Mews, Haviland Road, East, Boscombe,BournemouthDorsetBournemouthBH7 6HLD7263740FreeholdBungalow1MV-T£58,045716913 Haviland Mews, Haviland Road, East, Boscombe,BournemouthDorsetBournemouthBH7 6HLD7263740FreeholdBungalow1MV-T£57,979717018 Haviland Mews, Haviland Road, East, Boscombe,BournemouthDorsetBournemouthBH7 6HLD7263740FreeholdBungalow1MV-T£57,979717119 Haviland Mews, Haviland Road, East, Boscombe,BournemouthDorsetBournemouthBH7 6HLD7263740FreeholdBungalow1MV-T£56,71571732 Haviland Mews, Haviland Road, East, Boscombe,BournemouthDorsetBournemouthBH7 6HLD7263740FreeholdBungalow1MV-T£55,97571732 Haviland Mews, Haviland Road, East, Boscombe,BournemouthDorsetBournemouthBH7 6HLD7263740FreeholdHouse1MV-T£55,97571743 Haviland Mews, Haviland Road, East, Boscombe,BournemouthDorsetBournemouthBH7 6HLD7263740FreeholdHouse1MV-T£55, | | | | | | | | | - | | | £105,482 |
| 716711 Haviland News, Haviland Road, East, Boscombe,BournemouthDorsetBournemouthBH7 6HLDT263740FreeholdBungalow1MV-T£58,04571686 Haviland Mews, Haviland Road, East, Boscombe,BournemouthDorsetBournemouthBH7 6HLDT263740FreeholdBungalow1MV-T£58,045716913 Haviland Mews, Haviland Road, East, Boscombe,BournemouthDorsetBournemouthBH7 6HLDT263740FreeholdBungalow1MV-T£57,979717018 Haviland Mews, Haviland Road, East, Boscombe,BournemouthDorsetBournemouthBH7 6HLDT263740FreeholdBungalow1MV-T£57,979717119 Haviland Mews, Haviland Road, East, Boscombe,BournemouthDorsetBournemouthBH7 6HLDT263740FreeholdBungalow1MV-T£58,045717214 Haviland Mews, Haviland Road, East, Boscombe,BournemouthDorsetBournemouthBH7 6HLDT263740FreeholdBungalow1MV-T£58,04571732 Haviland Mews, Haviland Road, East, Boscombe,BournemouthDorsetBournemouthBH7 6HLDT263740FreeholdHouse1MV-T£55,91071743 Haviland Mews, Haviland Road, East, Boscombe,BournemouthDorsetBournemouthBH7 6HLDT263740FreeholdHouse1MV-T£55,91071754 Haviland Mews, Haviland Road, East, Boscombe,BournemouthDorsetBournemouthBH7 6HLDT263740FreeholdHouse1MV | | | | | | | | | - | | | £105,603 |
| 71686 Haviland Mews, Haviland Road, East, Boscombe,BournemouthDorsetBournemouthBH7 6HLDT263740FreeholdBungalow1MV-T£58,045716913 Haviland Mews, Haviland Road, East, Boscombe,BournemouthDorsetBournemouthBH7 6HLDT263740FreeholdBungalow1MV-T£55,417717018 Haviland Mews, Haviland Road, East, Boscombe,BournemouthDorsetBournemouthBH7 6HLDT263740FreeholdBungalow1MV-T£57,979717119 Haviland Mews, Haviland Road, East, Boscombe,BournemouthDorsetBournemouthBH7 6HLDT263740FreeholdBungalow1MV-T£58,075717214 Haviland Mews, Haviland Road, East, Boscombe,BournemouthDorsetBournemouthBH7 6HLDT263740FreeholdBungalow1MV-T£56,73571732 Haviland Mews, Haviland Road, East, Boscombe,BournemouthDorsetBournemouthBH7 6HLDT263740FreeholdHouse1MV-T£55,91071743 Haviland Mews, Haviland Road, East, Boscombe,BournemouthDorsetBournemouthBH7 6HLDT263740FreeholdHouse1MV-T£58,04571754 Haviland Mews, Haviland Road, East, Boscombe,BournemouthDorsetBournemouthBH7 6HLDT263740FreeholdHouse1MV-T£58,04571754 Haviland Mews, Haviland Road, East, Boscombe,BournemouthDorsetBournemouthBH7 6HLDT263740FreeholdHouse1MV-T </td <td></td> <td>£105,603</td> | | | | | | | | | | | | £105,603 |
| 716913 Haviland News, Haviland Road, East, Boscombe,BournemouthDorsetBournemouthBH7 6HLDT263740FreeholdBungalow1MV-T£55,471717018 Haviland Mews, Haviland Road, East, Boscombe,BournemouthDorsetBournemouthBH7 6HLDT263740FreeholdBungalow1MV-T£57,979717119 Haviland Mews, Haviland Road, East, Boscombe,BournemouthDorsetBournemouthBH7 6HLDT263740FreeholdBungalow1MV-T£58,045717214 Haviland Mews, Haviland Road, East, Boscombe,BournemouthDorsetBournemouthBH7 6HLDT263740FreeholdBungalow1MV-T£55,91071732 Haviland Mews, Haviland Road, East, Boscombe,BournemouthDorsetBournemouthBH7 6HLDT263740FreeholdHouse1MV-T£55,91071743 Haviland Mews, Haviland Road, East, Boscombe,BournemouthDorsetBournemouthBH7 6HLDT263740FreeholdHouse1MV-T£55,91071754 Haviland Mews, Haviland Road, East, Boscombe,BournemouthDorsetBournemouthBH7 6HLDT263740FreeholdHouse1MV-T£58,04571757 Haviland Mews, Haviland Road, East, Boscombe,BournemouthDorsetBournemouthBH7 6HLDT263740FreeholdHouse1MV-T£58,04571767 Haviland Mews, Haviland Road, East, Boscombe,BournemouthDorsetBournemouthBH7 6HLDT263740FreeholdHouse1MV-T | | | | | | | | - | | | | £105,603 |
| 717018 Haviland Mews, Haviland Road, East, Boscombe,BournemouthDorsetBournemouthBH7 6HLDT263740FreeholdBungalow1MV-T£57,979717119 Haviland Mews, Haviland Road, East, Boscombe,BournemouthDorsetBournemouthBH7 6HLDT263740FreeholdBungalow1MV-T£58,045717214 Haviland Mews, Haviland Road, East, Boscombe,BournemouthDorsetBournemouthBH7 6HLDT263740FreeholdBungalow1MV-T£56,73571732 Haviland Mews, Haviland Road, East, Boscombe,BournemouthDorsetBournemouthBH7 6HLDT263740FreeholdHouse1MV-T£55,91071743 Haviland Mews, Haviland Road, East, Boscombe,BournemouthDorsetBournemouthBH7 6HLDT263740FreeholdHouse1MV-T£58,04571754 Haviland Mews, Haviland Road, East, Boscombe,BournemouthDorsetBournemouthBH7 6HLDT263740FreeholdHouse1MV-T£58,04571757 Haviland Mews, Haviland Road, East, Boscombe,BournemouthDorsetBournemouthBH7 6HLDT263740FreeholdHouse1MV-T£58,04571767 Haviland Mews, Haviland Road, East, Boscombe,BournemouthDorsetBournemouthBH7 6HLDT263740FreeholdHouse1MV-T£58,04571767 Haviland Mews, Haviland Road, East, Boscombe,BournemouthDorsetBournemouthBH7 6HLDT263740FreeholdHouse1MV-T | | | | | | | | 0 | - | | / | £100,822 |
| 717119 Haviland Mews, Haviland Road, East, Boscombe,BournemouthDorsetBournemouthBH7 6HLDT263740FreeholdBungalow1MV-T£58,045717214 Haviland Mews, Haviland Road, East, Boscombe,BournemouthDorsetBournemouthBH7 6HLDT263740FreeholdBungalow1MV-T£56,73571732 Haviland Mews, Haviland Road, East, Boscombe,BournemouthDorsetBournemouthBH7 6HLDT263740FreeholdHouse1MV-T£55,91071743 Haviland Mews, Haviland Road, East, Boscombe,BournemouthDorsetBournemouthBH7 6HLDT263740FreeholdHouse1MV-T£58,04571754 Haviland Mevs, Haviland Road, East, Boscombe,BournemouthDorsetBournemouthBH7 6HLDT263740FreeholdHouse1MV-T£58,04571767 Haviland Mevs, Haviland Road, East, Boscombe,BournemouthDorsetBournemouthBH7 6HLDT263740FreeholdHouse1MV-T£58, | | | | | | | | • | _ | | | £100,822 £105,482 |
| 717214 Haviland Mews, Haviland Road, East, Boscombe,BournemouthDorsetBournemouthBH7 6HLDT263740FreeholdBungalow1MV-T£56,73571732 Haviland Mews, Haviland Road, East, Boscombe,BournemouthDorsetBournemouthBH7 6HLDT263740FreeholdHouse1MV-T£55,91071743 Haviland Mews, Haviland Road, East, Boscombe,BournemouthDorsetBournemouthBH7 6HLDT263740FreeholdHouse1MV-T£58,04571754 Haviland Mews, Haviland Road, East, Boscombe,BournemouthDorsetBournemouthBH7 6HLDT263740FreeholdHouse1MV-T£58,04571767 Haviland Mews, Haviland Road, East, Boscombe,BournemouthDorsetBournemouthBH7 6HLDT263740FreeholdHouse1MV-T£58,04571767 Haviland Mews, Haviland Road, East, Boscombe,BournemouthDorsetBournemouthBH7 6HLDT263740FreeholdHouse1MV-T£58,045 | | | | | | | | - | | | | £105,482 £105,603 |
| 71732 Haviland Mews, Haviland Road, East, Boscombe, BournemouthDorsetBournemouthBH7 6HLDT263740FreeholdHouse1MV-T£55,91071743 Haviland Mews, Haviland Road, East, Boscombe, BournemouthDorsetBournemouthBH7 6HLDT263740FreeholdHouse1MV-T£58,04571754 Haviland Mews, Haviland Road, East, Boscombe, BournemouthDorsetBournemouthBH7 6HLDT263740FreeholdHouse1MV-T£58,04571767 Haviland Mews, Haviland Road, East, Boscombe, BournemouthDorsetBournemouthBH7 6HLDT263740FreeholdHouse1MV-T£58,04571767 Haviland Mews, Haviland Road, East, Boscombe, BournemouthDorsetBournemouthBH7 6HLDT263740FreeholdHouse1MV-T£58,045 | | | | | | | | - | | | | £105,603 £103,219 |
| 7174 3 Haviland Mews, Haviland Road, East, Boscombe,Bournemouth Dorset Bournemouth BH7 6HL DT263740 Freehold House 1 MV-T £58,045 7175 4 Haviland Mews, Haviland Road, East, Boscombe,Bournemouth Dorset Bournemouth BH7 6HL DT263740 Freehold House 1 MV-T £58,045 7176 7 Haviland Mews, Haviland Road, East, Boscombe,Bournemouth Dorset Bournemouth BH7 6HL DT263740 Freehold House 1 MV-T £58,045 7176 7 Haviland Mews, Haviland Road, East, Boscombe,Bournemouth Dorset Bournemouth BH7 6HL DT263740 Freehold House 1 MV-T £58,045 7176 7 Haviland Mews, Haviland Road, East, Boscombe,Bournemouth Dorset Bournemouth BH7 6HL DT263740 Freehold House 1 MV-T £58,045 | | | | | | | | - | | | | |
| 7175 4 Haviland Mews, Haviland Road, East, Boscombe,Bournemouth Dorset Bournemouth BH7 6HL DT263740 Freehold House 1 MV-T £58,045 7176 7 Haviland Mews, Haviland Road, East, Boscombe,Bournemouth Dorset Bournemouth BH7 6HL DT263740 Freehold House 1 MV-T £58,045 7176 7 Haviland Mews, Haviland Road, East, Boscombe,Bournemouth Dorset Bournemouth BH7 6HL DT263740 Freehold House 1 MV-T £58,045 | | | | | | | | | _ | | | £101,718 |
| 7176 7 Haviland Mews, Haviland Road, East, Boscombe,Bournemouth Dorset Bournemouth BH7 6HL DT263740 Freehold House 1 MV-T £58,045 | | | | | | | | | | | | £105,603 |
| | | | | | | | | | _ | | | £105,603 |
| /1// 15 Havilang Wews, Havilang Koag, Hast, Boscombe Bournemouth Dorset Bournemouth BH / 6HL D1263/40 Ereehold House 1 MV-T £58.564 | | | | | | | | | _ | | | £105,603 |
| | /1// | 15 Haviland Mews, Haviland Road, East, Boscombe,Bournemouth | Dorset | Bournemouth | BH/6HL | D1263740 | Freehold | House | 1 | IVIV-I | £58,564 | £106,547 |

| JLL |
|---------------------------------------|
| Sovereign Housing Association Limited |
| Sovereign Housing Capital Plc |
| 31 October 2019 |
| |

| | | | | | | | | Bedroom | Basis of | | |
|----------------------|--|-----------|-----------------|----------|--------------|------------------------|------------|---------|-----------|----------|----------|
| New ActiveH Asset ID | Address | County | Local Authority | Postcode | Title Number | Freehold or Leasehold? | Asset Type | Numbers | Valuation | EUV-SH | MV-T |
| 7178 | 16 Haviland Mews, Haviland Road, East, Boscombe, Bournemouth | Dorset | Bournemouth | BH7 6HL | DT263740 | Freehold | House | 1 | MV-T | £58,045 | £105,603 |
| 7179 | 17 Haviland Mews, Haviland Road, East, Boscombe, Bournemouth | Dorset | Bournemouth | BH7 6HL | DT263740 | Freehold | House | 1 | MV-T | £58,045 | £105,603 |
| 7180 | 8 Haviland Mews, Haviland Road, East, Boscombe, Bournemouth | Dorset | Bournemouth | BH7 6HL | DT263740 | Freehold | Bungalow | 1 | MV-T | £57,979 | £105,482 |
| 7181 | 9 Haviland Mews, Haviland Road, East, Boscombe, Bournemouth | Dorset | Bournemouth | BH7 6HL | DT263740 | Freehold | Bungalow | 1 | MV-T | £58,045 | £105,603 |
| 7182 | 10 Haviland Mews, Haviland Road, East, Boscombe, Bournemouth | Dorset | Bournemouth | BH7 6HL | DT263740 | Freehold | Bungalow | 1 | MV-T | £58,045 | £105,603 |
| 7183 | 1 Haviland Mews, Haviland Road, East, Boscombe,Bournemouth | Dorset | Bournemouth | BH7 6HL | DT263740 | Freehold | House | 1 | MV-T | £57,979 | £105,482 |
| 7184 | 5 Haviland Mews, Haviland Road, East, Boscombe,Bournemouth | Dorset | Bournemouth | BH7 6HL | DT263740 | Freehold | House | 1 | MV-T | £58,045 | £105,603 |
| 7185 | 12 Haviland Mews, Haviland Road, East, Boscombe, Bournemouth | Dorset | Bournemouth | BH7 6HL | DT263740 | Freehold | House | 1 | MV-T | £53,249 | £96,876 |
| 7186 | 20 Haviland Mews, Haviland Road, East, Boscombe, Bournemouth | Dorset | Bournemouth | BH7 6HL | DT263740 | Freehold | House | 1 | MV-T | £58,045 | £105,603 |
| 8450 | Bedspace 2, 30 Montague Close, Southampton | Hampshire | Southampton | SO19 0QD | HP126338 | Freehold | Bed Space | 0 | MV-T | £37,878 | £59,632 |
| 10162 | 24 Walking Field Lane, Seldown Park, Poole | Dorset | Poole | BH15 1RE | DT318842 | Freehold | Flat | 1 | EUV-SH | £51,700 | |
| 10163 | 23 Walking Field Lane, Seldown Park, Poole | Dorset | Poole | BH15 1RE | DT318842 | Freehold | Flat | 2 | EUV-SH | £59,200 | |
| 10164 | 9 Walking Field Lane, Seldown Park, Poole | Dorset | Poole | BH15 1RE | DT318842 | Freehold | Flat | 1 | EUV-SH | £51,700 | |
| 10165 | 5 Walking Field Lane, Seldown Park, Poole | Dorset | Poole | BH15 1RE | DT318842 | Freehold | Flat | 2 | EUV-SH | £59,200 | |
| 10166 | 38 Acorn Avenue, Seldown Park, Poole | Dorset | Poole | BH15 1RG | DT318842 | Freehold | Flat | 1 | EUV-SH | £51,700 | |
| 10168 | 20 Acorn Avenue, Seldown Park, Poole | Dorset | Poole | BH15 1RG | DT318842 | Freehold | Flat | 1 | EUV-SH | £51,700 | |
| 10169 | 17 Acorn Avenue, Seldown Park, Poole | Dorset | Poole | BH15 1RG | DT318842 | Freehold | Flat | 1 | EUV-SH | £51,700 | |
| 10170 | 15 Acorn Avenue, Seldown Park, Poole | Dorset | Poole | BH15 1RG | DT318842 | Freehold | Flat | 1 | EUV-SH | £51,700 | |
| 10172 | 37 Acorn Avenue, Seldown Park, Poole | Dorset | Poole | BH15 1RG | DT318842 | Freehold | Flat | 2 | EUV-SH | £59,200 | |
| 10173 | 1 Walking Field Lane, Seldown Park Poole | Dorset | Poole | BH15 1RE | DT318842 | Freehold | Flat | 1 | EUV-SH | £59,602 | |
| 10174 | 3 Walking Field Lane, Seldown Park Poole | Dorset | Poole | BH15 1RE | DT318842 | Freehold | Flat | 1 | EUV-SH | £59,602 | |
| 10175 | 1 Hornbeam Square, Seldown Park Poole | Dorset | Poole | BH15 1RB | DT318842 | Freehold | House | 4 | EUV-SH | £89,609 | |
| 10176 | 3 Hornbeam Square, Seldown Park Poole | Dorset | Poole | BH15 1RB | DT318842 | Freehold | House | 4 | EUV-SH | £89,609 | |
| 10177 | 3 Oak Drive, Seldown Park Poole | Dorset | Poole | BH15 1RF | DT318842 | Freehold | House | 3 | EUV-SH | £76,111 | |
| 10178 | 19 Walking Field Lane, Seldown Park Poole | Dorset | Poole | BH15 1RE | DT318842 | Freehold | Flat | 1 | EUV-SH | £59,602 | |
| 10179 | 2 Acorn Avenue, Seldown Park Poole | Dorset | Poole | BH15 1RG | DT318842 | Freehold | Flat | 1 | EUV-SH | £55,904 | |
| 10180 | 2 Oak Drive, Seldown Park Poole | Dorset | Poole | BH15 1RF | DT318842 | Freehold | House | 3 | EUV-SH | £80,575 | |
| 10181 | 20 Walking Field Lane, Seldown Park Poole | Dorset | Poole | BH15 1RE | DT318842 | Freehold | Flat | 1 | EUV-SH | £56,478 | |
| 10182 | 2 Hornbeam Square, Seldown Park Poole | Dorset | Poole | BH15 1RB | DT318842 | Freehold | House | 4 | EUV-SH | £89,609 | |
| 10183 | 10 Hornbeam Square, Seldown Park Poole | Dorset | Poole | BH15 1RB | DT318842 | Freehold | House | 3 | EUV-SH | £80,575 | |
| 10184 | 4 Hornbeam Square, Seldown Park Poole | Dorset | Poole | BH15 1RB | DT318842 | Freehold | House | 3 | EUV-SH | £80,575 | |
| 10185 | 9 Oak Drive, Seldown Park Poole | Dorset | Poole | BH15 1RF | DT318842 | Freehold | Flat | 1 | EUV-SH | £58,164 | |
| 10186 | 7 Oak Drive, Seldown Park Poole | Dorset | Poole | BH15 1RF | DT318842 | Freehold | Flat | 1 | EUV-SH | £58,164 | |
| 10187 | 6 Hornbeam Square, Seldown Park Poole | Dorset | Poole | BH15 1RB | DT318842 | Freehold | House | 2 | EUV-SH | £71,938 | |
| 10188 | 5 Hornbeam Square, Seldown Park Poole | Dorset | Poole | BH15 1RB | DT318842 | Freehold | House | 2 | EUV-SH | £71,938 | |
| 10189 | 5 Acorn Avenue, Seldown Park Poole | Dorset | Poole | BH15 1RG | DT318842 | Freehold | Flat | 1 | EUV-SH | £56,478 | |
| 10190 | 5 Oak Drive, Seldown Park Poole | Dorset | Poole | BH15 1RF | DT318842 | Freehold | House | 3 | EUV-SH | £80,575 | |
| 10191 | 41 Acorn Avenue, Seldown Park Poole | Dorset | Poole | BH15 1RG | DT318842 | Freehold | House | 3 | EUV-SH | £80,575 | |
| 10192 | 40 Acorn Avenue, Seldown Park Poole | Dorset | Poole | BH15 1RG | DT318842 | Freehold | House | 3 | EUV-SH | £80,575 | |
| 10193 | 6 Oak Drive, Seldown Park Poole | Dorset | Poole | BH15 1RF | DT318842 | Freehold | House | 3 | EUV-SH | £80,575 | |
| 10194 | 4 Oak Drive, Seldown Park Poole | Dorset | Poole | BH15 1RF | DT318842 | Freehold | House | 3 | EUV-SH | £80,575 | |
| 10195 | 8 Oak Drive, Seldown Park Poole | Dorset | Poole | BH15 1RF | DT318842 | Freehold | House | 3 | EUV-SH | £80,575 | |
| 10196 | 16 Walking Field Lane, Seldown Park Poole | Dorset | Poole | BH15 1RE | DT318842 | Freehold | Maisonette | 2 | EUV-SH | £70,478 | |
| 10197 | 15 Walking Field Lane, Seldown Park Poole | Dorset | Poole | BH15 1RE | DT318842 | Freehold | Maisonette | 2 | EUV-SH | £70,478 | |
| 10198 | 14 Walking Field Lane, Seldown Park Poole | Dorset | Poole | BH15 1RE | DT318842 | Freehold | Maisonette | 2 | EUV-SH | £70,478 | |
| 10199 | 12 Walking Field Lane, Seldown Park Poole | Dorset | Poole | BH15 1RE | DT318842 | Freehold | Maisonette | 2 | EUV-SH | £69,288 | |
| 10200 | 11 Walking Field Lane, Seldown Park Poole | Dorset | Poole | BH15 1RE | DT318842 | Freehold | Maisonette | 2 | EUV-SH | £70,478 | |
| 10201 | 31 Acorn Avenue, Seldown Park Poole | Dorset | Poole | BH15 1RG | DT318842 | Freehold | Maisonette | 2 | EUV-SH | £102,054 | |
| 10202 | 30 Acorn Avenue, Seldown Park Poole | Dorset | Poole | BH15 1RG | DT318842 | Freehold | Maisonette | 2 | EUV-SH | £70,478 | |
| 10203 | 29 Acorn Avenue, Seldown Park Poole | Dorset | Poole | BH15 1RG | DT318842 | Freehold | Maisonette | 2 | EUV-SH | £70,478 | |
| 10204 | 32 Acorn Avenue, Seldown Park Poole | Dorset | Poole | BH15 1RG | DT318842 | Freehold | Maisonette | 2 | EUV-SH | £70,804 | |
| 10205 | 14 Acorn Avenue, Seldown Park Poole | Dorset | Poole | BH15 1RG | DT318842 | Freehold | Maisonette | 2 | EUV-SH | £70,478 | |
| 10206 | 21 Acorn Avenue, Seldown Park Poole | Dorset | Poole | BH15 1RG | DT318842 | Freehold | Maisonette | 2 | EUV-SH | £70,478 | |
| 10200 | 22 Acorn Avenue, Seldown Park Poole | Dorset | Poole | BH15 1RG | DT318842 | Freehold | Maisonette | 2 | EUV-SH | £70,478 | |
| 10208 | 23 Acorn Avenue, Seldown Park Poole | Dorset | Poole | BH15 1RG | DT318842 | Freehold | Maisonette | 2 | EUV-SH | £70,478 | |
| 10209 | 24 Acorn Avenue, Seldown Park Poole | Dorset | Poole | BH15 1RG | DT318842 | Freehold | Maisonette | 2 | EUV-SH | £70,478 | |
| 10210 | 25 Walking Field Lane, Seldown Park, Poole | Dorset | Poole | BH15 1RE | DT318842 | Freehold | Flat | 1 | EUV-SH | £51,700 | |
| 10210 | 27 Walking Field Lane, Seldown Park, Poole | Dorset | Poole | BH15 1RE | DT318842 | Freehold | Flat | 2 | EUV-SH | £59,200 | |
| | | | | | | | | - | | | |

| JLL |
|---------------------------------------|
| Sovereign Housing Association Limited |
| Sovereign Housing Capital Plc |
| 31 October 2019 |
| |

| | | | | | | | | Bedroom | Basis of | | |
|----------------------|---|----------------|----------------------|--------------------|----------------------|------------------------|----------------|---------|-----------|--------------------|---------------------|
| New ActiveH Asset ID | Address | County | Local Authority | Postcode | Title Number | Freehold or Leasehold? | Asset Type | Numbers | Valuation | EUV-SH | MV-T |
| 10213 | 21 Walking Field Lane, Seldown Park, Poole | Dorset | Poole | BH15 1RE | DT318842 | Freehold | Flat | 2 | EUV-SH | £59,200 | |
| 10215 | 17 Walking Field Lane, Seldown Park, Poole | Dorset | Poole | BH15 1RE | DT318842 | Freehold | Maisonette | 2 | EUV-SH | £73,100 | |
| 10216 | 18 Walking Field Lane, Seldown Park, Poole | Dorset | Poole | BH15 1RE | DT318842 | Freehold | Maisonette | 2 | EUV-SH | £73,100 | |
| 10217 | 8 Walking Field Lane, Seldown Park, Poole | Dorset | Poole | BH15 1RE | DT318842 | Freehold | Flat | 2 | EUV-SH | £59,200 | |
| 10218 | 6 Walking Field Lane, Seldown Park, Poole | Dorset | Poole | BH15 1RE | DT318842 | Freehold | Flat | 1 | EUV-SH | £51,700 | |
| 10219 | 4 Walking Field Lane, Seldown Park, Poole | Dorset | Poole | BH15 1RE | DT318842 | Freehold | Flat | 1 | EUV-SH | £51,700 | |
| 10220 | 7 Walking Field Lane, Seldown Park, Poole | Dorset | Poole | BH15 1RE | DT318842 | Freehold | Flat | 1 | EUV-SH | £51,700 | |
| 10221 | 2 Walking Field Lane, Seldown Park, Poole | Dorset | Poole | BH15 1RE | DT318842 | Freehold | Flat | 2 | EUV-SH | £59,200 | |
| 10222 | 9 Acorn Avenue, Seldown Park, Poole | Dorset | Poole | BH15 1RG | DT318842 | Freehold | Flat | 2 | EUV-SH | £59,200 | |
| 10223 | 27 Acorn Avenue, Seldown Park, Poole | Dorset | Poole | BH15 1RG | DT318842 | Freehold | Flat | 2 | EUV-SH | £92,971 | |
| 10224 | 7 Acorn Avenue, Seldown Park, Poole | Dorset | Poole | BH15 1RG | DT318842 | Freehold | Flat | 1 | EUV-SH | £51,700 | |
| 10225 | 33 Acorn Avenue, Seldown Park, Poole | Dorset | Poole | BH15 1RG | DT318842 | Freehold | Maisonette | 2 | EUV-SH | £73,100 | |
| 10226 | 34 Acorn Avenue, Seldown Park, Poole | Dorset | Poole | BH15 1RG | DT318842 | Freehold | Maisonette | 2 | EUV-SH | £73,100 | |
| 10227 | 16 Acorn Avenue, Seldown Park, Poole | Dorset | Poole | BH15 1RG | DT318842 | Freehold | Flat | 2 | EUV-SH | £59,200 | |
| 10228 | 26 Acorn Avenue, Seldown Park, Poole | Dorset | Poole | BH15 1RG | DT318842 | Freehold | Flat | 2 | EUV-SH | £59,200 | |
| 10229 | 25 Acorn Avenue, Seldown Park, Poole | Dorset | Poole | BH15 1RG | DT318842 | Freehold | Flat | 2 | EUV-SH | £59,200 | |
| 10232 | 39 Acorn Avenue, Seldown Park, Poole | Dorset | Poole | BH15 1RG | DT318842 | Freehold | House | 3 | EUV-SH | £82,300 | |
| 10233 | 35 Acorn Avenue, Seldown Park, Poole | Dorset | Poole | BH15 1RG | DT318842 | Freehold | Flat | 2 | EUV-SH | £59,200 | |
| 10234 | 3 Acorn Avenue, Seldown Park, Poole | Dorset | Poole | BH15 1RG | DT318842 | Freehold | Flat | 2 | EUV-SH | £59,200 | |
| 10235 | 19 Acorn Avenue, Seldown Park, Poole | Dorset | Poole | BH15 1RG | DT318842 | Freehold | Flat | 2 | EUV-SH | £59,200 | |
| 10236 | 18 Acorn Avenue, Seldown Park, Poole | Dorset | Poole | BH15 1RG | DT318842 | Freehold | Flat | 2 | EUV-SH | £59,200 | |
| 10237 | 12 Acorn Avenue, Seldown Park, Poole | Dorset | Poole | BH15 1RG | DT318842 | Freehold | Maisonette | 2 | EUV-SH | £73,100 | |
| 10238 | 11 Acorn Avenue, Seldown Park, Poole | Dorset | Poole | BH15 1RG | DT318842 | Freehold | Maisonette | 2 | EUV-SH | £73,100 | |
| 10239 | 28 Acorn Avenue, Seldown Park, Poole | Dorset | Poole | BH15 1RG | DT318842 | Freehold | Flat | 2 | EUV-SH | £70,478 | |
| 10240 | 36 Acorn Avenue, Seldown Park, Poole | Dorset | Poole | BH15 1RG | DT318842 | Freehold | Flat | 2 | EUV-SH | £59,200 | |
| 10241 | 10 Acorn Avenue, Seldown Park, Poole | Dorset | Poole | BH15 1RG | DT318842 | Freehold | Flat | 1 | EUV-SH | £51,700 | |
| 10241 | 1 Oak Drive, Seldown Park, Poole | Dorset | Poole | BH15 1RG | DT318842 | Freehold | House | 3 | EUV-SH | £82,300 | |
| 10245 | 10 Oak Drive, Seldown Park, Poole | Dorset | Poole | BH15 1RF | DT318842 | Freehold | House | 3 | EUV-SH | £82,300 | |
| 10245 | 7 Hornbeam Square, Seldown Park, Poole | Dorset | Poole | BH15 1RB | DT318842 | Freehold | House | 2 | EUV-SH | £75,800 | |
| 10248 | 8 Hornbeam Square, Seldown Park, Poole | Dorset | Poole | BH15 1RB | DT318842 | Freehold | House | 2 | EUV-SH | £44,500 | |
| 12882 | 30 Montague Close, Southampton | Hampshire | Southampton | SO19 0QD | HP126338 | Freehold | Shared House | 0 | MV-T | £37,878 | £59,632 |
| 19171 | 45 Wantage Gardens, East Stonehouse, Plymouth | Devon | Plymouth | PL1 5DN | DN400843 | Freehold | Flat | 2 | MV-T | £42,637 | £68,451 |
| 19172 | 46 Wantage Gardens, East Stonehouse, Plymouth | Devon | Plymouth | PL1 5DN | DN400843 | Freehold | Flat | 2 | MV-T | £54,207 | £69,709 |
| 22096 | 1 Wantage Gardens, East Stonehouse, Plymouth | Devon | Plymouth | PL1 5DN | DN381940 | Freehold | House | 3 | MV-T | £90,947 | £122,888 |
| 22098 | 2 Wantage Gardens, East Stonehouse, Plymouth | Devon | Plymouth | PL1 5DN | DN381940 | Freehold | House | 3 | MV-T | £60,101 | £109,343 |
| 22097 | 3 Wantage Gardens, East Stonehouse, Plymouth | Devon | Plymouth | PL1 5DN | DN381940 | Freehold | House | 2 | MV-T | £51,878 | £94,383 |
| 22098 | 4 Wantage Gardens, East Stonehouse, Plymouth | Devon | Plymouth | PL1 5DN | DN381940 | Freehold | House | 2 | MV-T | £56,275 | £102,384 |
| 22100 | 5 Wantage Gardens, East Stonehouse, Plymouth | Devon | Plymouth | PL1 5DN | DN381940 | Freehold | House | 2 | MV-T | £54,825 | £99,745 |
| 22100 | 6 Wantage Gardens, East Stonehouse, Plymouth | Devon | Plymouth | PL1 5DN | DN381940 | Freehold | House | 2 | MV-T | £56,801 | £103,340 |
| 22101 | 7 Wantage Gardens, East Stonehouse, Plymouth | | | PL1 5DN | DN381940 | Freehold | House | 3 | MV-T | £60,141 | £109,416 |
| 22102 | | Devon Devon | Plymouth | PL1 5DN | DN381940 | Freehold | House | 2 | MV-T | £54,825 | |
| 22103 | 8 Wantage Gardens, East Stonehouse, Plymouth | | Plymouth | PL1 5DN PL1 5DN | DN381940 DN381940 | Freehold | | 2 | MV-T | £54,825 | £99,745 |
| 22104 | 9 Wantage Gardens, East Stonehouse, Plymouth 10 Wantage Gardens, East Stonehouse, Plymouth | Devon Devon | Plymouth Plymouth | PL1 5DN | DN381940 DN381940 | Freehold | House House | 2 | MV-T | £60,141 | £99,455 £109,416 |
| 22105 | | | , | PL1 5DN | DN381940 DN381940 | Freehold | | 3 | MV-T | £60,141 £60,101 | |
| | 11 Wantage Gardens, East Stonehouse, Plymouth | Devon | Plymouth | | | | House | | | | £109,343 |
| 22107 | 12 Wantage Gardens, East Stonehouse, Plymouth | Devon | Plymouth | PL1 5DN | DN381940 | Freehold | House | 3 | MV-T | £60,101 | £109,343 |
| 22108 | 14 Wantage Gardens, East Stonehouse, Plymouth | Devon | Plymouth | PL1 5DN | DN381940 | Freehold | House | 3 | MV-T | £58,804 | £106,983 |
| 22109 | 15 Wantage Gardens, East Stonehouse, Plymouth | Devon | Plymouth | PL1 5DN | DN381940 | Freehold | House | 3 | MV-T | £60,101 | £109,343 |
| 22110 | 16 Wantage Gardens, East Stonehouse, Plymouth | Devon | Plymouth | PL1 5DN | DN381940 | Freehold | House | 3 | MV-T | £60,101 | £109,343 |
| 22111 | 17 Wantage Gardens, East Stonehouse, Plymouth | Devon | Plymouth | PL1 5DN | DN381940 | Freehold | House | 3 | MV-T | £60,101 | £109,343 |
| 22112 | 18 Wantage Gardens, East Stonehouse, Plymouth | Devon | Plymouth | PL1 5DN | DN381940 | Freehold | House | 4 | MV-T | £65,323 | £118,844 |
| 22113 | 19 Wantage Gardens, East Stonehouse, Plymouth | Devon | Plymouth | PL1 5DN | DN381940 | Freehold | House | 3 | MV-T | £60,101 | £109,343 |
| 22114 | 20 Wantage Gardens, East Stonehouse, Plymouth | Devon | Plymouth | PL1 5DN | DN381940 | Freehold | House | 3 | MV-T | £60,101 | £109,343 |
| 22115 | 21 Wantage Gardens, East Stonehouse, Plymouth | Devon | Plymouth | PL1 5DN | DN381940 | Freehold | House | 3 | MV-T | £60,101 | £109,343 |
| 22116 | 22 Wantage Gardens, East Stonehouse, Plymouth | Devon | Plymouth | PL1 5DN | DN381940 | Freehold | House | 3 | MV-T | £60,134 | £109,404 |
| 22117 | 23 Wantage Gardens, East Stonehouse, Plymouth | Devon | Plymouth | PL1 5DN | DN381940 | Freehold | House | 3 | MV-T | £60,101 | £109,343 |
| 22118 | 24 Wantage Gardens, East Stonehouse, Plymouth | Devon | Plymouth | PL1 5DN | DN381940 | Freehold | House | 3 | MV-T | £60,101 | £109,343 |
| 22119 | 25 Wantage Gardens, East Stonehouse, Plymouth | Devon | Plymouth | PL1 5DN | DN381940 | Freehold | House | 3 | MV-T | £56,801 | £103,340 |
| 22120 | 26 Wantage Gardens, East Stonehouse, Plymouth | Devon | Plymouth | PL1 5DN | DN381940 | Freehold | House | 4 | MV-T | £65,323 | £118,844 |
| | | | | | | | | | | | |

| Valuer: | JLL |
|--------------------|---------------------------------------|
| Borrower: | Sovereign Housing Association Limited |
| Issuer: | Sovereign Housing Capital Plc |
| Date of Valuation: | 31 October 2019 |
| | |

| | | | | | | | | Bedroom | Basis of | | |
|----------------------|---|---------------|-----------------|----------------------|----------------------|------------------------|---------------|---------|------------------|--------------------|----------------------|
| New ActiveH Asset ID | Address | County | Local Authority | Postcode | Title Number | Freehold or Leasehold? | Asset Type | Numbers | Valuation | EUV-SH | MV-T |
| 22121 | 27 Wantage Gardens, East Stonehouse, Plymouth | Devon | Plymouth | PL1 5DN | DN381940 | Freehold | House | 3 | MV-T | £60,101 | £109,343 |
| 22122 | 28 Wantage Gardens, East Stonehouse, Plymouth | Devon | Plymouth | PL1 5DN | DN381940 | Freehold | House | 3 | MV-T | £60,101 | £109,343 |
| 22123 | 29 Wantage Gardens, East Stonehouse, Plymouth | Devon | Plymouth | PL1 5DN | DN381940 | Freehold | House | 3 | MV-T | £60,101 | £109,343 |
| 22124 | 30 Wantage Gardens, East Stonehouse, Plymouth | Devon | Plymouth | PL1 5DN | DN381940 | Freehold | House | 3 | MV-T | £60,101 | £109,343 |
| 22125 | 31 Wantage Gardens, East Stonehouse, Plymouth | Devon | Plymouth | PL1 5DN | DN381940 | Freehold | House | 3 | MV-T | £56,801 | £103,340 |
| 22126 | 32 Wantage Gardens, East Stonehouse, Plymouth | Devon | Plymouth | PL1 5DN | DN381940 | Freehold | House | 3 | MV-T | £57,985 | £105,494 |
| 22127 | 33 Wantage Gardens, East Stonehouse, Plymouth | Devon | Plymouth | PL1 5DN | DN381940 | Freehold | House | 3 | MV-T | £76,746 | £123,213 |
| 22128 | 34 Wantage Gardens, East Stonehouse, Plymouth | Devon | Plymouth | PL1 5DN | DN381940 | Freehold | House | 3 | MV-T | £60,101 | £109,343 |
| 22129 | 35 Wantage Gardens, East Stonehouse, Plymouth | Devon | Plymouth | PL1 5DN | DN381940 | Freehold | House | 3 | MV-T | £60,101 | £109,343 |
| 22130 | 36 Wantage Gardens, East Stonehouse, Plymouth | Devon | Plymouth | PL1 5DN | DN381940 | Freehold | House | 3 | MV-T | £56,801 | £103,340 |
| 22131 | 47 Wantage Gardens, East Stonehouse, Plymouth | Devon | Plymouth | PL1 5DN | DN400843 | Freehold | House | 3 | MV-T | £60,101 | £109,343 |
| 22132 | 48 Wantage Gardens, East Stonehouse, Plymouth | Devon | Plymouth | PL1 5DN | DN400843 | Freehold | House | 3 | MV-T | £60.101 | £109,343 |
| 22133 | 49 Wantage Gardens, East Stonehouse, Plymouth | Devon | Plymouth | PL1 5DN | DN400843 | Freehold | House | 4 | MV-T | £65.323 | £118.844 |
| 22133 | 50 Wantage Gardens, East Stonehouse, Plymouth | Devon | Plymouth | PL1 5DN | DN400843 | Freehold | House | 3 | MV-T | £60,241 | £109,597 |
| 22135 | 51 Wantage Gardens, East Stonehouse, Plymouth | Devon | Plymouth | PL1 5DN | DN400843 | Freehold | House | 3 | MV-T | £60,101 | £109,343 |
| 22135 | 52 Wantage Gardens, East Stonehouse, Plymouth | Devon | Plymouth | PL1 5DN | DN400843 | Freehold | House | 3 | MV-T | £60,141 | £109,416 |
| 22130 | 53 Wantage Gardens, East Stonehouse, Plymouth | Devon | Plymouth | PL1 5DN | DN400843 | Freehold | House | 4 | MV-T | £61,704 | £112,260 |
| 22137 | 54 Wantage Gardens, East Stonehouse, Plymouth | Devon | Plymouth | PL1 5DN | DN400843 | Freehold | House | 3 | MV-T | £60,101 | £109,343 |
| 22138 | | | , | PL1 5DN | DN400843 | Freehold | | 4 | MV-T | £65,323 | £109,545 £118,844 |
| 22139 | 55 Wantage Gardens, East Stonehouse, Plymouth | Devon | Plymouth | PL1 5DN | DN400843 | Freehold | House | 4 | MV-T | £65,323 | |
| 25367 | 56 Wantage Gardens, East Stonehouse, Plymouth | Devon | Plymouth | | | Freehold | House | 4 | EUV-SH | £82,020 | £118,844 |
| 25367 | 70 Porlock Road, Millbrook, Southampton 70A Porlock Road, Millbrook, Southampton | Hampshire | Southampton | SO16 9JD SO16 9JD | HP736830 HP736830 | Freehold | House Flat | 3 | EUV-SH EUV-SH | £82,020 £76,441 | |
| 25368 | | Hampshire | Southampton | | HP736830 | | | 3 | EUV-SH | | |
| | 70B Porlock Road, Millbrook, Southampton | Hampshire | Southampton | SO16 9JD | | Freehold | House | - | | £82,020 | |
| 25370 | 72 Porlock Road, Millbrook, Southampton | Hampshire | Southampton | SO16 9JD | HP736830 | Freehold | House | 3 | EUV-SH | £82,020 | |
| 25371 | 72A Porlock Road, Millbrook, Southampton | Hampshire | Southampton | SO16 9JD | HP736830 | Freehold | Flat | 3 | EUV-SH | £76,441 | |
| 25372 | 72B Porlock Road, Millbrook, Southampton | Hampshire | Southampton | SO16 9JD | HP736830 | Freehold | House | 3 | EUV-SH | £82,020 | |
| 25374 | 74A Porlock Road, Millbrook, Southampton | Hampshire | Southampton | SO16 9JD | HP736830 | Freehold | Flat | 3 | EUV-SH | £76,441 | |
| 25375 | 74B Porlock Road, Millbrook, Southampton | Hampshire | Southampton | SO16 9JD | HP736830 | Freehold | House | 3 | EUV-SH | £82,020 | |
| 25376 | 76 Porlock Road, Millbrook, Southampton | Hampshire | Southampton | SO16 9JD | HP736830 | Freehold | House | 3 | EUV-SH | £82,913 | |
| 25377 | 78 Porlock Road, Millbrook, Southampton | Hampshire | Southampton | SO16 9JD | HP736830 | Freehold | House | 3 | EUV-SH | £66,400 | |
| 30402 | 1 Anchorage Way, , East Cowes | Isle Of Wight | Isle Of Wight | PO32 6LQ | IW50611 | Freehold | Flat | 1 | MV-T | £44,769 | £71,874 |
| 30403 | 2 Anchorage Way, , East Cowes | Isle Of Wight | Isle Of Wight | PO32 6LQ | IW50611 | Freehold | Flat | 1 | MV-T | £44,769 | £71,874 |
| 30404 | 3 Anchorage Way, , East Cowes | Isle Of Wight | Isle Of Wight | PO32 6LQ | IW50611 | Freehold | Flat | 2 | MV-T | £57,681 | £104,940 |
| 30405 | 4 Anchorage Way, , East Cowes | Isle Of Wight | Isle Of Wight | PO32 6LQ | IW50611 | Freehold | Flat | 2 | MV-T | £56,542 | £102,868 |
| 30406 | 5 Anchorage Way, , East Cowes | Isle Of Wight | Isle Of Wight | PO32 6LQ | IW50611 | Freehold | Flat | 2 | MV-T | £58,346 | £106,150 |
| 30407 | 6 Anchorage Way, , East Cowes | Isle Of Wight | Isle Of Wight | PO32 6LQ | IW50611 | Freehold | Flat | 2 | MV-T | £58,344 | £106,148 |
| 30408 | 7 Anchorage Way, , East Cowes | Isle Of Wight | Isle Of Wight | PO32 6LQ | IW50611 | Freehold | Flat | 1 | MV-T | £44,769 | £71,874 |
| 30409 | 8 Anchorage Way, , East Cowes | Isle Of Wight | Isle Of Wight | PO32 6LQ | IW50611 | Freehold | Flat | 1 | MV-T | £44,769 | £71,874 |
| 30410 | 9 Anchorage Way, , East Cowes | Isle Of Wight | Isle Of Wight | PO32 6LQ | IW50611 | Freehold | Flat | 1 | MV-T | £44,769 | £71,874 |
| 30411 | 10 Anchorage Way, , East Cowes | Isle Of Wight | Isle Of Wight | PO32 6LQ | IW50611 | Freehold | Flat | 1 | MV-T | £44,769 | £71,874 |
| 30412 | 11 Anchorage Way, East Cowes | Isle Of Wight | Isle Of Wight | PO32 6LQ | IW50611 | Freehold | Flat | 1 | MV-T | £44,769 | £71,874 |
| 30413 | 12 Anchorage Way, , East Cowes | Isle Of Wight | Isle Of Wight | PO32 6LQ | IW50611 | Freehold | Flat | 1 | MV-T | £44,769 | £71,874 |
| 30414 | 13 Anchorage Way, , East Cowes | Isle Of Wight | Isle Of Wight | PO32 6LQ | IW50611 | Freehold | House | 1 | MV-T | £49,646 | £90,322 |
| 30415 | 14 Anchorage Way, , East Cowes | Isle Of Wight | Isle Of Wight | PO32 6LQ | IW50611 | Freehold | House | 1 | MV-T | £49,646 | £90,322 |
| 30416 | 15 Anchorage Way, , East Cowes | Isle Of Wight | Isle Of Wight | PO32 6LQ | IW50611 | Freehold | House | 2 | MV-T | £58,531 | £106,488 |
| 30417 | 16 Anchorage Way, , East Cowes | Isle Of Wight | Isle Of Wight | PO32 6LQ | IW50611 | Freehold | House | 2 | MV-T | £82,803 | £111,885 |
| 30418 | 17 Anchorage Way, , East Cowes | Isle Of Wight | Isle Of Wight | PO32 6LQ | IW50611 | Freehold | House | 2 | MV-T | £81,975 | £110,765 |
| 30419 | 18 Anchorage Way, , East Cowes | Isle Of Wight | Isle Of Wight | PO32 6LQ | IW50611 | Freehold | House | 3 | MV-T | £64,436 | £117,229 |
| 30420 | 19 Anchorage Way, , East Cowes | Isle Of Wight | Isle Of Wight | PO32 6LQ | IW50611 | Freehold | House | 3 | MV-T | £64,438 | £117,235 |
| 30421 | 20 Anchorage Way, , East Cowes | Isle Of Wight | Isle Of Wight | PO32 6LQ | IW50611 | Freehold | House | 2 | MV-T | £58,672 | £106,744 |
| 30422 | 21 Anchorage Way, , East Cowes | Isle Of Wight | Isle Of Wight | PO32 6LQ | IW50611 | Freehold | House | 1 | MV-T | £49,646 | £90,322 |
| 30423 | 22 Anchorage Way, , East Cowes | Isle Of Wight | Isle Of Wight | PO32 6LQ | IW50611 | Freehold | House | 1 | MV-T | £49,646 | £90,322 |
| 31123 | Flat 32, 4 Owls Road, Boscombe, Bournemouth | Dorset | Bournemouth | BH5 1FE | DT391277 | Leasehold | Flat | 2 | MV-T | £97,573 | £125,476 |
| 31124 | Flat 33, 4 Owls Road, Boscombe, Bournemouth | Dorset | Bournemouth | BH5 1FE | DT391275 | Leasehold | Flat | 1 | MV-T | £73,180 | £94,107 |
| 31125 | Flat 34, 4 Owls Road, Boscombe, Bournemouth | Dorset | Bournemouth | BH5 1FE | DT391274 | Leasehold | Flat | 1 | MV-T | £73,180 | £94,107 |
| 31126 | Flat 36, 4 Owls Road, Boscombe, Bournemouth | Dorset | Bournemouth | BH5 1FE | DT391282 | Leasehold | Flat | 1 | MV-T | £73,180 | £94,107 |
| 31127 | Flat 37, 4 Owls Road, Boscombe, Bournemouth | Dorset | Bournemouth | BH5 1FE | DT391279 | Leasehold | Flat | 2 | MV-T | £97,573 | £125,476 |
| 31128 | Flat 38, 4 Owls Road, Boscombe, Bournemouth | Dorset | Bournemouth | BH5 1FE | DT391278 | Leasehold | Flat | 1 | MV-T | £73,180 | £94,107 |
| | | | | | | | | | | | |

| Valuer: | JLL |
|--------------------|---------------------------------------|
| Borrower: | Sovereign Housing Association Limited |
| Issuer: | Sovereign Housing Capital Plc |
| Date of Valuation: | 31 October 2019 |

| | | | | | | | | Bedroom | Basis of | | |
|----------------------|---|-----------------|-----------------|---------------------|----------------------|------------------------|------------|---------|------------------|--------------------|----------|
| New ActiveH Asset ID | Address | County | Local Authority | Postcode | Title Number | Freehold or Leasehold? | Asset Type | Numbers | Valuation | EUV-SH | MV-T |
| 31129 | Flat 45, 4 Owls Road, Boscombe, Bournemouth | Dorset | Bournemouth | BH5 1FE | DT391286 | Leasehold | Flat | 1 | MV-T | £73,180 | £94,107 |
| 31130 | Flat 46, 4 Owls Road, Boscombe, Bournemouth | Dorset | Bournemouth | BH5 1FE | DT391285 | Leasehold | Flat | 1 | MV-T | £73,180 | £94,107 |
| 31131 | Flat 47, 4 Owls Road, Boscombe, Bournemouth | Dorset | Bournemouth | BH5 1FE | DT391283 | Leasehold | Flat | 1 | MV-T | £73,180 | £94,107 |
| 31132 | Flat 53, 4 Owls Road, Boscombe, Bournemouth | Dorset | Bournemouth | BH5 1FE | DT391289 | Leasehold | Flat | 1 | EUV-SH | £43,000 | |
| 31133 | Flat 54, 4 Owls Road, Boscombe, Bournemouth | Dorset | Bournemouth | BH5 1FE | DT391288 | Leasehold | Flat | 1 | MV-T | £73,180 | £94,107 |
| 31164 | 28 Woodland House Opie Lane, Lipson, Plymouth | Devon | Plymouth | PL4 8ED | DN31177 | Freehold | Flat | 1 | MV-T | £42,637 | £68,451 |
| 31165 | 30 Woodland House Opie Lane, Lipson, Plymouth | Devon | Plymouth | PL4 8ED | DN31177 | Freehold | Flat | 1 | MV-T | £42,637 | £68,451 |
| 31166 | 12 Woodland House Opic Lane, Lipson, Plymouth | Devon | Plymouth | PL4 8ED | DN409352 | Freehold | Flat | 1 | MV-T | £42,637 | £68,451 |
| 31167 | 14 Woodland House Opie Lane, Lipson, Plymouth | Devon | Plymouth | PL4 8ED | DN409352 | Freehold | Flat | 1 | MV-T | £42,637 | £68,451 |
| 31168 | 20 Woodland House Opie Lane, Lipson, Plymouth | Devon | Plymouth | PL4 8ED | DN468670 | Freehold | Flat | 2 | MV-T | £51,164 | £82,142 |
| 31169 | 22 Woodland House Opie Lane, Lipson, Plymouth | Devon | Plymouth | PL4 8ED | DN468670 | Freehold | Flat | 2 | MV-T | £51,164 | £82,142 |
| 31109 | | Devon | Plymouth | PL4 8ED | DN409352 | Freehold | Flat | 2 | MV-T | £42,637 | £68,451 |
| | 16 Woodland House Opie Lane, Lipson, Plymouth | | , | | | | Flat | 1 | MV-T | | |
| 31171 | 18 Woodland House Opie Lane, Lipson, Plymouth | Devon | Plymouth | PL4 8ED | DN468670 | Freehold | | 1 | | £42,637 | £68,451 |
| 31172 | 32 Woodland House Opie Lane, Lipson, Plymouth | Devon | Plymouth | PL4 8ED | DN31177 | Freehold | Flat | - | MV-T | £42,637 | £68,451 |
| 31173 | 34 Woodland House Opie Lane, Lipson, Plymouth | Devon | Plymouth | PL4 8ED | DN31177 | Freehold | Flat | 1 | MV-T | £42,637 | £68,451 |
| 31174 | 24 Woodland House Opie Lane, Lipson, Plymouth | Devon | Plymouth | PL4 8ED | DN31177 | Freehold | Flat | - | MV-T | £51,164 | £82,142 |
| 31175 | 26 Woodland House Opie Lane, Lipson, Plymouth | Devon | Plymouth | PL4 8ED | DN31177 | Freehold | Flat | 2 | MV-T | £51,164 | £82,142 |
| 34532 | 9 Dukes Crescent Exmouth | Devon | East Devon | EX8 4HS | DN178535 | Freehold | House | 2 | MV-T | £54,114 | £98,452 |
| 34538 | 97 Salisbury Road Exmouth | Devon | East Devon | EX8 1SN | DN386551 | Freehold | House | 3 | MV-T | £65,598 | £119,344 |
| 34550 | 97A Salisbury Road Exmouth | Devon | East Devon | EX8 1SN | DN390458 | Freehold | House | 2 | MV-T | £58,155 | £105,803 |
| 34571 | 8 Dukes Crescent Exmouth | Devon | East Devon | EX8 4RQ | DN121578 | Freehold | House | 2 | MV-T | £58,155 | £105,803 |
| 34574 | 5 Dukes Crescent Exmouth | Devon | East Devon | EX8 4HS | DN122252 | Freehold | House | 2 | MV-T | £58,155 | £105,803 |
| 34594 | 38A Dukes Crescent Exmouth | Devon | East Devon | EX8 4RH | DN410958 | Freehold | House | 2 | MV-T | £58,155 | £105,803 |
| 34596 | 38 Dukes Crescent Exmouth | Devon | East Devon | EX8 4RH | DN410959 | Freehold | House | 2 | MV-T | £58,155 | £105,803 |
| 34598 | 52 Dukes Crescent Exmouth | Devon | East Devon | EX8 4SD | DN202812 | Freehold | House | 2 | MV-T | £58,155 | £105,803 |
| 34652 | 98 King Arthurs Road Exeter | Devon | Exeter | EX4 9DS | DN149697 | Freehold | House | 3 | MV-T | £63,400 | £115,345 |
| 34653 | 97 King Arthurs Road Exeter | Devon | Exeter | EX4 9DS | DN133155 | Freehold | House | 2 | MV-T | £57,449 | £104,518 |
| 50574 | 3, St Andrews View, Fontmell Magna | Dorset | North Dorset | SP7 0QY | DT289717 | Freehold | House | 3 | EUV-SH | £78,636 | |
| 50575 | 4, St Andrews View, Fontmell Magna | Dorset | North Dorset | SP7 0QY | DT289717 | Freehold | House | 3 | EUV-SH | £78,636 | |
| 51097 | 33, Pennine Close, Quedgeley | Gloucestershire | Gloucester City | GL2 6TP | GR50148 | Freehold | House | 3 | MV-T | £66,384 | £116,367 |
| 51861 | 40, Salisbury Avenue, Torquay | Devon | Torbay B.C. | TQ2 8AT | DN177320 | Freehold | House | 3 | MV-T | £62,663 | £102,677 |
| 51864 | 48, Warbro Road, Babbacombe | Devon | Torbay B.C. | TQ1 3PW | DN217679 | Freehold | House | 3 | MV-T | £66,366 | £120,741 |
| 52228 | 87A, Alphington Road, Exeter | Devon | Exeter | EX2 8JD | DN331756 | Freehold | Flat | 1 | MV-T | £52,459 | £80,677 |
| 52229 | 87B, Alphington Road, Exeter | Devon | Exeter | EX2 8JD | DN331756 | Freehold | Flat | 1 | MV-T | £52,459 | £80,677 |
| 54330 | 3, Roundfield, Upper Bucklebury | Berkshire | West Berkshire | RG7 6RA | BK275325 | Leasehold | Flat | 1 | MV-T | £56,712 | £89,282 |
| 54749 | 17, Matthews Close, Thatcham | Berkshire | West Berkshire | RG19 3UD | BK334023 | Freehold | Flat | 1 | MV-T | £65,048 | £100,846 |
| 54750 | 18, Matthews Close, Thatcham | Berkshire | West Berkshire | RG19 3UD | BK334023 | Freehold | Flat | 1 | MV-T | £63,984 | £100,731 |
| 54751 | 19, Matthews Close, Thatcham | Berkshire | West Berkshire | RG19 3UD | BK334023 | Freehold | Flat | 1 | MV-T | £60,605 | £95,411 |
| 54752 | 20, Matthews Close, Thatcham | Berkshire | West Berkshire | RG19 3UD | BK334023 | Freehold | Flat | 1 | MV-T | £54,357 | £85,575 |
| 56531 | 18A, Rowan Drive, Newbury | Berkshire | West Berkshire | RG14 1LY | BK282794 | Freehold | Flat | 3 | MV-T | £84,089 | £143,748 |
| 56532 | 20A, Rowan Drive, Newbury | Berkshire | West Berkshire | RG14 1LY | BK282794 | Freehold | Maisonette | 3 | MV-T | £81,878 | £143,748 |
| 56534 | 24A, Rowan Drive, Newbury | Berkshire | West Berkshire | RG14 1LY | BK282794 | Freehold | Maisonette | 3 | MV-T | £81,878 | £143,748 |
| 59982 | 1, Bartholomew Court, Bartholomew Street | Berkshire | West Berkshire | RG14 5HF | BK368643 | Freehold | Flat | 1 | EUV-SH | £60,013 | 2210,710 |
| 59983 | 2, Bartholomew Court, Bartholomew Street | Berkshire | West Berkshire | RG14 5HF | BK368643 | Freehold | Flat | 1 | EUV-SH | £59,727 | |
| 59984 | 3, Bartholomew Court, Bartholomew Street | Berkshire | West Berkshire | RG14 5HF | BK368643 | Freehold | Flat | 1 | EUV-SH | £39,727 £84,139 | |
| 59984 59985 | 4, Bartholomew Court, Bartholomew Street | Berkshire | West Berkshire | RG14 5HF | BK368643 BK368643 | Freehold | Flat | 1 | EUV-SH EUV-SH | £60,008 | |
| 59986 | | Berkshire | West Berkshire | RG14 5HF | BK368643 | Freehold | Flat | 1 | EUV-SH | £60,008 | |
| | 5, Bartholomew Court, Bartholomew Street | | | | | | | 1 | | | |
| 59987 | 6, Bartholomew Court, Bartholomew Street | Berkshire | West Berkshire | RG14 5HF | BK368643 | Freehold | Flat | - | EUV-SH | £60,008 | |
| 59988 | 7, Bartholomew Court, Bartholomew Street | Berkshire | West Berkshire | RG14 5HF | BK368643 | Freehold | Flat | 1 | EUV-SH | £59,723 | |
| 59989 | 8, Bartholomew Court, Bartholomew Street | Berkshire | West Berkshire | RG14 5HF | BK368643 | Freehold | Flat | 1 | EUV-SH | £60,001 | |
| 59991 | 99, Bartholomew Street, Newbury | Berkshire | West Berkshire | RG14 5DY | BK368643 | Freehold | Flat | 1 | EUV-SH | £60,001 | |
| 60927 | 21, Long Hill, Mere | Wiltshire | Wiltshire | BA12 6LR | WT223703 | Freehold | Bungalow | 3 | EUV-SH | £90,000 | |
| 60929 | 27, Primrose Walk, Warminster | Wiltshire | Wiltshire | BA12 8RL | WT126632 | Freehold | House | 3 | EUV-SH | £92,000 | |
| 60949 | 5, St Andrews View, Fontmell Magna | Dorset | North Dorset | SP7 0QY | DT289717 | Freehold | House | 3 | EUV-SH | £70,000 | |
| 61315 | 6, Prestbury Park, 4 Vansittart Road | Devon | Torbay B.C. | TQ2 5BJ | DN400069 | Freehold | House | 4 | EUV-SH | £58,500 | |
| 61317 | 8, Prestbury Park, 4 Vansittart Road | Devon | Torbay B.C. | TQ2 5BJ | DN400069 | Freehold | House | 2 | EUV-SH | £61,900 | |
| | | | | | | | | | | | |
| 61318 61334 | 40, King Arthurs Road, Exeter | Devon | Exeter | EX4 9BH EX13 5JA | DN281256 DN412027 | Freehold Freehold | House | 3 2 | EUV-SH EUV-SH | £52,600 | |

| Valuer: | JLL |
|--------------------|---------------------------------------|
| Borrower: | Sovereign Housing Association Limited |
| Issuer: | Sovereign Housing Capital Plc |
| Date of Valuation: | 31 October 2019 |
| | |

| | | | | | | | | Bedroom | Basis of | | |
|----------------------|------------------------------------|-------------|---------------------|----------|--------------|------------------------|------------|---------|-----------|----------|------|
| New ActiveH Asset ID | Address | County | Local Authority | Postcode | Title Number | Freehold or Leasehold? | Asset Type | Numbers | Valuation | EUV-SH | MV-T |
| 61335 | 27, Kirby Close, Axminster | Devon | East Devon | EX13 5JA | DN412028 | Freehold | House | 2 | EUV-SH | £39,300 | - |
| 61336 | 28, Kirby Close, Axminster | Devon | East Devon | EX13 5JA | DN412028 | Freehold | House | 2 | EUV-SH | £39,300 | |
| 61355 | 8, All Saints Court, Honiton | Devon | East Devon | EX14 1ZA | DN266591 | Freehold | House | 3 | EUV-SH | £41,300 | |
| 61356 | 21, Redhills Close, Exeter | Devon | Exeter | EX4 1SD | DN197428 | Freehold | House | 2 | EUV-SH | £57,200 | |
| 61358 | 107, Rifford Road, Exeter | Devon | Exeter | EX2 5LW | DN211263 | Freehold | House | 3 | EUV-SH | £63,000 | |
| 61372 | 53, Lamb Park, Chagford | Devon | West Devon | TQ13 8DN | DN405020 | Freehold | House | 3 | EUV-SH | £62,300 | |
| 61373 | 54, Lamb Park, Chagford | Devon | West Devon | TQ13 8DN | DN405020 | Freehold | House | 2 | EUV-SH | £58,500 | |
| 61374 | 55, Lamb Park, Chagford | Devon | West Devon | TQ13 8DN | DN405020 | Freehold | House | 2 | EUV-SH | £66,600 | |
| 61375 | 56, Lamb Park, Chagford | Devon | West Devon | TQ13 8DN | DN405020 | Freehold | House | 3 | EUV-SH | £42,200 | |
| 61393 | 3, The Green, Shrivenham | Wiltshire | Vale Of White Horse | SN6 8AR | ON195119 | Freehold | House | 3 | EUV-SH | £82,800 | |
| 61394 | 9, The Green, Shrivenham | Wiltshire | Vale Of White Horse | SN6 8AR | ON195119 | Freehold | House | 3 | EUV-SH | £77,500 | |
| 61396 | 15, The Green, Shrivenham | Wiltshire | Vale Of White Horse | SN6 8AR | ON195119 | Freehold | House | 3 | EUV-SH | £74,300 | |
| 61398 | 10, Lancaster Place, Carterton | Oxfordshire | West Oxfordshire | OX18 3ET | ON188768 | Freehold | House | 3 | EUV-SH | £124,100 | |
| 61415 | 30, Abbey Road, Witney | Oxfordshire | West Oxfordshire | OX8 7LE | ON16633 | Freehold | House | 3 | EUV-SH | £78,800 | |
| 61417 | 1, Allder Close, Abingdon | Oxfordshire | Vale Of White Horse | OX14 1YG | ON107214 | Freehold | House | 3 | EUV-SH | £81,600 | |
| 61418 | 33, Allder Close, Abingdon | Oxfordshire | Vale Of White Horse | OX14 1YG | ON108988 | Freehold | House | 3 | EUV-SH | £114,900 | |
| 61421 | 27, Ampney Orchard, Bampton | Oxfordshire | West Oxfordshire | OX18 2AD | ON98564 | Freehold | House | 3 | EUV-SH | £76,900 | |
| 61422 | 50, Ampney Orchard, Aston Road | Oxfordshire | West Oxfordshire | OX18 2AE | ON98289 | Freehold | House | 3 | EUV-SH | £89,800 | |
| 61424 | 27, Barfield Road, Thatcham | Berkshire | West Berkshire | RG18 3BL | BK13233 | Freehold | House | 3 | EUV-SH | £86,000 | |
| 61428 | 55, Bracken Close, Carterton | Oxfordshire | West Oxfordshire | OX18 1UD | ON87223 | Freehold | House | 2 | EUV-SH | £55,400 | |
| 61430 | 230, Burwell Meadow, Witney | Oxfordshire | West Oxfordshire | OX28 5JJ | ON101999 | Freehold | House | 2 | EUV-SH | £70,000 | |
| 61439 | 176, Colwell Drive, Witney | Oxfordshire | West Oxfordshire | OX28 5NN | ON24794 | Freehold | House | 3 | EUV-SH | £66,500 | |
| 61440 | 254, Colwell Drive, Witney | Oxfordshire | West Oxfordshire | OX28 5LW | ON26029 | Freehold | House | 3 | EUV-SH | £87,300 | |
| 61441 | 4, Conigre, Chinnor | Oxfordshire | South Oxfordshire | OX39 4JY | ON35106 | Freehold | House | 3 | EUV-SH | £86,000 | |
| 61442 | 42, Coopers Green, Bicester | Oxfordshire | Cherwell | OX26 4US | ON178860 | Freehold | House | 3 | EUV-SH | £41,600 | |
| 61444 | 30, Cresswell Road, Newbury | Berkshire | West Berkshire | RG14 2PH | BK228043 | Freehold | House | 3 | EUV-SH | £87,600 | |
| 61445 | 42, Curtis Avenue, Abingdon | Oxfordshire | Vale Of White Horse | OX14 3UL | ON74393 | Freehold | House | 3 | EUV-SH | £126,200 | |
| 61447 | 7, Derwent Avenue, Didcot | Oxfordshire | South Oxfordshire | OX11 7RF | ON142555 | Freehold | House | 3 | EUV-SH | £137,800 | |
| 61451 | 82, Evedon, Bracknell | Berkshire | Bracknell Forest | RG12 7NQ | BK237739 | Freehold | House | 3 | EUV-SH | £119,200 | |
| 61453 | 118, Farmers Close, Witney | Oxfordshire | West Oxfordshire | OX28 1NR | ON29883 | Freehold | House | 3 | EUV-SH | £68,900 | |
| 61454 | 195, Farmers Close, Witney | Oxfordshire | West Oxfordshire | OX28 1NS | ON31185 | Freehold | House | 3 | EUV-SH | £66,200 | |
| 61455 | 203, Farmers Close, Witney | Oxfordshire | West Oxfordshire | OX28 1NS | ON31105 | Freehold | House | 3 | EUV-SH | £69,700 | |
| 61456 | 24, Finham Brook, Didcot | Oxfordshire | South Oxfordshire | OX11 7YE | ON180971 | Freehold | House | 2 | EUV-SH | £85,000 | |
| 61457 | 124, Flatford Place, Kidlington | Oxfordshire | Cherwell | OX5 1TJ | ON91676 | Freehold | House | 3 | EUV-SH | £131,700 | |
| 61459 | 26, Francis Little Drive, Abingdon | Oxfordshire | Vale Of White Horse | OX14 5PN | BK126754 | Freehold | House | 3 | EUV-SH | £73,500 | |
| 61464 | 6, Hawthorn Way, Kidlington | Oxfordshire | Cherwell | OX5 1EZ | ON52209 | Freehold | House | 3 | EUV-SH | £75,800 | |
| 61466 | 5, Heron Road, Woosehill | Berkshire | Wokingham | RG41 3HF | BK200127 | Freehold | House | 3 | EUV-SH | £42,800 | |
| 61469 | 9, Jubilee Road, Newbury | Berkshire | West Berkshire | RG14 7NN | BK52313 | Freehold | House | 3 | EUV-SH | £112,800 | |
| 61471 | 4A, Lewis Road, Chipping Norton | Oxfordshire | West Oxfordshire | OX7 5JS | ON32604 | Freehold | House | 3 | EUV-SH | £100,600 | |
| 61472 | 1, Longore, The Ridings | Oxfordshire | West Oxfordshire | OX29 8EF | ON83293 | Freehold | House | 3 | EUV-SH | £58,200 | |
| 61473 | 50, Mannock Way, Woodley | Berkshire | Wokingham | RG5 4XW | BK290691 | Freehold | House | 2 | EUV-SH | £93,000 | |
| 61474 | 120, Manor Road, Witney | Oxfordshire | West Oxfordshire | OX28 3SS | ON92515 | Freehold | House | 2 | EUV-SH | £57,700 | |
| 61479 | 65, Cornish Road, Chipping Norton | Oxfordshire | West Oxfordshire | OX7 5JX | ON120616 | Freehold | House | 3 | EUV-SH | £89,300 | |
| 61480 | 2, Newport Road, Newbury | Berkshire | West Berkshire | RG14 2AR | BK165934 | Freehold | House | 3 | EUV-SH | £135,900 | |
| 61481 | 32, Nimrod Close, Woodley | Berkshire | Wokingham | RG5 4UW | BK242992 | Freehold | House | 3 | EUV-SH | £77,000 | |
| 61488 | 10, Pipit Close, Thatcham | Berkshire | West Berkshire | RG19 3SB | BK256202 | Freehold | House | 3 | EUV-SH | £86,300 | |
| 61489 | 171, Queen Emmas Dyke, Witney | Oxfordshire | West Oxfordshire | OX28 4EU | ON47430 | Freehold | House | 3 | EUV-SH | £68,400 | |
| 61496 | 62, Roundhead Drive, Thame | Oxfordshire | South Oxfordshire | OX9 3DJ | ON42606 | Freehold | House | 3 | EUV-SH | £114,100 | |
| 61498 | 150, Sagecroft Road, Thatcham | Berkshire | West Berkshire | RG18 3BQ | BK160510 | Freehold | House | 3 | EUV-SH | £69,300 | |
| 61501 | 93, Shannon Road, Bicester | Oxfordshire | Cherwell | OX26 2RL | ON111039 | Freehold | House | 3 | EUV-SH | £79,400 | |
| 61503 | 19, Southend, Cold Ash | Berkshire | West Berkshire | RG18 3BW | BK239402 | Freehold | House | 3 | EUV-SH | £72,900 | |
| 61504 | 2, Spitfire Close, Bicester | Oxfordshire | Cherwell | OX26 4XU | ON113536 | Freehold | House | 3 | EUV-SH | £38,700 | |
| 61505 | 8, Springfield Gardens, Chinnor | Oxfordshire | South Oxfordshire | OX39 4DX | ON61178 | Freehold | House | 3 | EUV-SH | £130,800 | |
| 61509 | 26, The Quantocks, Thatcham | Berkshire | West Berkshire | RG19 3SF | BK190891 | Freehold | House | 3 | EUV-SH | £115,000 | |
| 61511 | 108, Thorney Leys, Witney | Oxfordshire | West Oxfordshire | OX28 5LS | ON77031 | Freehold | House | 2 | EUV-SH | £58,200 | |
| 61512 | 124, Thorney Leys, Witney | Oxfordshire | West Oxfordshire | OX28 5LS | ON75580 | Freehold | House | 1 | EUV-SH | £59,600 | |
| 61514 | 93, Wadards Meadow, Witney | Oxfordshire | West Oxfordshire | OX28 3YH | ON116709 | Freehold | House | 2 | EUV-SH | £86,300 | |
| 61520 | 4, Wilmot Close, Witney | Oxfordshire | West Oxfordshire | OX28 5NL | ON24237 | Freehold | House | 3 | EUV-SH | £64,000 | |
| | | | | | | | | | | | |

| Valuer: | JLL |
|--------------------|---------------------------------------|
| Borrower: | Sovereign Housing Association Limited |
| Issuer: | Sovereign Housing Capital Plc |
| Date of Valuation: | 31 October 2019 |
| | |

| | | | | | | | | Bedroom | Basis of | | |
|----------------------|-----------------------------------|-------------|---------------------|----------------------|----------------------|------------------------|------------|---------|------------------|----------|------|
| New ActiveH Asset ID | Address | County | Local Authority | Postcode | Title Number | Freehold or Leasehold? | Asset Type | Numbers | Valuation | EUV-SH | MV-T |
| 61523 | 8, Winters Way, Bloxham | Oxfordshire | Cherwell | OX15 4QS | ON160170 | Freehold | House | 2 | EUV-SH | £67,900 | |
| 61524 | 64, Roding Way, Ladygrove Estate | Oxfordshire | South Oxfordshire | OX11 7RQ | ON195118 | Freehold | House | 2 | EUV-SH | £85,500 | |
| 61525 | 66, Roding Way, Ladygrove Estate | Oxfordshire | South Oxfordshire | OX11 7RQ | ON195118 | Freehold | House | 2 | EUV-SH | £85,500 | |
| 61526 | 70, Roding Way, Ladygrove Estate | Oxfordshire | South Oxfordshire | OX11 7RQ | ON180906 | Freehold | House | 2 | EUV-SH | £85,500 | |
| 61527 | 72, Roding Way, Ladygrove Estate | Oxfordshire | South Oxfordshire | OX11 7RQ | ON195118 | Freehold | House | 2 | EUV-SH | £85,500 | |
| 61528 | 82, Roding Way, Ladygrove Estate | Oxfordshire | South Oxfordshire | OX11 7RQ | ON180948 | Freehold | House | 2 | EUV-SH | £85,500 | |
| 61529 | 11, Myton Walk, Theale | Berkshire | West Berkshire | RG7 5EW | BK253858 | Freehold | House | 3 | EUV-SH | £88,200 | |
| 61532 | 19, Lambourne Gardens, Earley | Berkshire | Wokingham | RG6 7EG | BK77221 | Freehold | House | 3 | EUV-SH | £73,100 | |
| 61535 | 18, Loder Road, Harwell | Oxfordshire | Vale Of White Horse | OX11 0HR | ON134314 | Freehold | House | 2 | EUV-SH | £72,400 | |
| 61536 | 36, Laurel Close, Chalgrove | Oxfordshire | South Oxfordshire | OX44 7RE | ON42675 | Freehold | House | 2 | EUV-SH | £86.600 | |
| 61537 | 15, Barley Close, Lewknor | Oxfordshire | South Oxfordshire | OX49 5UA | ON81088 | Freehold | House | 3 | EUV-SH | £89,300 | |
| 61540 | 68, Naseby, Hanworth | Berkshire | Bracknell Forest | RG12 7HD | BK270407 | Freehold | House | 3 | EUV-SH | £36,000 | |
| 61549 | 18, Haldene Road, Blackbird Leys | Oxfordshire | Oxford | OX4 6BN | ON109101 | Freehold | House | 3 | EUV-SH | £45,500 | |
| 61550 | 28, Nettlecombe, Crown Wood | Berkshire | Bracknell Forest | RG12 OUG | BK227455 | Freehold | House | 3 | EUV-SH | £88,000 | |
| 61552 | 35, Wheble Drive, Woodley | Berkshire | Wokingham | RG5 3DX | BK60667 | Freehold | House | 3 | EUV-SH | £81,200 | |
| 61555 | 15, Pike Street, Newbury | Berkshire | West Berkshire | RG14 2BJ | BK149743 | Freehold | House | 3 | EUV-SH | £72,900 | |
| 61556 | 14, Speyside Close, Carterton | Oxfordshire | West Oxfordshire | OX18 1TT | ON165155 | Freehold | House | 3 | EUV-SH | £64,600 | |
| 61557 | 115, Stockham Park, Wantage | Oxfordshire | Vale Of White Horse | OX12 9HJ | ON159890 | Freehold | House | 3 | EUV-SH | £71,400 | |
| 61559 | 23, Waxes Close, Abingdon | Oxfordshire | Vale Of White Horse | OX12 515 OX14 1XN | ON42455 | Freehold | House | 3 | EUV-SH | £75,000 | |
| 61560 | 2A, Ashfield Road, Carterton | Oxfordshire | West Oxfordshire | OX14 1XN OX18 3QY | ON201234 | Freehold | House | 3 | EUV-SH | £73,000 | |
| 61562 | 19, Sandringham Road, Didcot | Oxfordshire | South Oxfordshire | OX18 SQ1 | ON114139 | Freehold | House | 3 | EUV-SH | £110.200 | |
| 61573 | 83, Andersey Way, Abingdon | Oxfordshire | Vale Of White Horse | OX11 5NW | ON114139 ON203848 | Freehold | House | 3 | EUV-SH EUV-SH | £67,300 | |
| 61588 | | Berkshire | | RG41 1EP | BK36127 | Freehold | | 3 | EUV-SH | £34,100 | |
| 61590 | 12A, Mill Close, Wokingham | | Wokingham | | | | House | 3 | | | |
| | 10, May Close, Owlsmoor | Berkshire | Bracknell Forest | GU47 0UG | BK189217 | Freehold | House | 3 | EUV-SH | £63,300 | |
| 61592 | 23, Swansdown Walk, Thatcham | Berkshire | West Berkshire | RG19 3SL | BK97488 | Freehold | House | | EUV-SH | £114,400 | |
| 61604 | 12, Robertsfield, Thatcham | Berkshire | West Berkshire | RG19 3TW | BK240018 | Freehold | House | 3 | EUV-SH | £61,700 | |
| 61605 | 23, Robertsfield, Thatcham | Berkshire | West Berkshire | RG19 3TW | BK129736 | Freehold | House | 3 | EUV-SH | £63,300 | |
| 61608 | 86, Underwood, Bracknell | Berkshire | Bracknell Forest | RG12 8XN | BK329515 | Freehold | House | 4 | EUV-SH | £61,200 | |
| 61611 | 22, Green Lane, Newbury | Berkshire | West Berkshire | RG14 5NU | BK257137 | Freehold | House | 3 | EUV-SH | £63,300 | |
| 61612 | 5, Millmoor Crescent, Eynsham | Oxfordshire | West Oxfordshire | OX29 4LW | ON19390 | Freehold | House | 3 | EUV-SH | £66,600 | |
| 61613 | 42, The Crescent, Theale | Berkshire | West Berkshire | RG7 5AZ | BK269392 | Freehold | House | 3 | EUV-SH | £63,300 | |
| 61614 | 57, Pattern Ash Drive, Wokingham | Berkshire | Wokingham | RG40 1SH | BK213101 | Freehold | House | 3 | EUV-SH | £78,000 | |
| 61619 | 12, Evenlode Close, Grove | Oxfordshire | Vale Of White Horse | OX12 ONW | ON49077 | Freehold | House | 2 | EUV-SH | £58,700 | |
| 61622 | 16, Toll Gardens, Harmans Water | Berkshire | Bracknell Forest | RG12 9EX | BK218546 | Freehold | House | 2 | EUV-SH | £58,000 | |
| 61645 | 18, Ottery Way, Didcot | Oxfordshire | South Oxfordshire | OX11 7UG | ON179157 | Freehold | House | 1 | EUV-SH | £52,600 | |
| 61646 | 29, Ottery Way, Didcot | Oxfordshire | South Oxfordshire | OX11 7UG | ON193945 | Freehold | House | 3 | EUV-SH | £64,700 | |
| 61647 | 34, Derwent Road, Thatcham | Berkshire | West Berkshire | RG19 3UT | BK167090 | Freehold | House | 2 | EUV-SH | £63,300 | |
| 61648 | 18, Masefield Road, Thatcham | Berkshire | West Berkshire | RG18 3AF | BK132283 | Freehold | House | 2 | EUV-SH | £57,700 | |
| 61649 | 8, Brent Close, Thatcham | Berkshire | West Berkshire | RG19 3YP | BK343113 | Freehold | House | 2 | EUV-SH | £58,200 | |
| 61653 | 82, Youens Drive, Thame | Oxfordshire | South Oxfordshire | OX9 3ZQ | ON216771 | Freehold | House | 3 | EUV-SH | £67,900 | |
| 61655 | 84, Roebuck Court, Didcot | Oxfordshire | South Oxfordshire | OX11 8UU | ON134431 | Leasehold | House | 2 | EUV-SH | £60,500 | |
| 61664 | 17, Beales Farm Road, Lambourn | Berkshire | West Berkshire | RG17 8PZ | BK302719 | Freehold | House | 3 | EUV-SH | £66,100 | |
| 61667 | 36, Weavers Close, Witney | Oxfordshire | West Oxfordshire | OX28 4TF | ON125047 | Freehold | House | 3 | EUV-SH | £31,000 | |
| 61677 | 57, Willow Tree Glade, Calcot | Berkshire | West Berkshire | RG31 7AZ | BK229790 | Freehold | House | 2 | EUV-SH | £59,000 | |
| 61679 | 6, Hewitts Close, Leafield | Oxfordshire | West Oxfordshire | OX29 9QN | ON217203 | Freehold | House | 3 | EUV-SH | £83,800 | |
| 61680 | 8, Hewitts Close, Leafield | Oxfordshire | West Oxfordshire | OX29 9QN | ON217203 | Freehold | House | 2 | EUV-SH | £69,500 | |
| 61681 | 10, Hewitts Close, Leafield | Oxfordshire | West Oxfordshire | OX29 9QN | ON217203 | Freehold | House | 3 | EUV-SH | £80,200 | |
| 61682 | 73, Kings Road, Newbury | Berkshire | West Berkshire | RG14 5RA | BK242753 | Freehold | House | 3 | EUV-SH | £62,800 | |
| 61784 | 6, Maynard Close, Thatcham | Berkshire | West Berkshire | RG18 3SU | BK189381 | Freehold | House | 3 | EUV-SH | £67,500 | |
| 61873 | 14A, Beechgate, Witney | Oxfordshire | West Oxfordshire | OX28 4JL | ON149066 | Leasehold | House | 2 | EUV-SH | £55,000 | |
| 61897 | 71, Bluebell Way, Carterton | Oxfordshire | West Oxfordshire | OX18 1JG | ON236196 | Freehold | House | 2 | EUV-SH | £28,300 | |
| 61907 | 40, Adkin Way, Wantage | Oxfordshire | Vale Of White Horse | OX12 9HW | ON48315 | Freehold | House | 3 | EUV-SH | £68,500 | |
| 61908 | 134, Greenwood Avenue, Laverstock | Wiltshire | Wiltshire | SP1 1PE | WT169729 | Freehold | House | 3 | EUV-SH | £70,300 | |
| 61910 | 49, Coronation Road, Durrington | Wiltshire | Wiltshire | SP4 8EE | WT39965 | Freehold | House | 3 | EUV-SH | £102,200 | |
| 61976 | 9, Ypres Way, Abingdon | Oxfordshire | Vale Of White Horse | OX14 1NG | ON127461 | Freehold | House | 1 | EUV-SH | £56,200 | |
| 61977 | 9, Boucher Close, Grove | Oxfordshire | Vale Of White Horse | OX12 ONE | ON37158 | Freehold | House | 3 | EUV-SH | £71,600 | |
| 61978 | 118, Wessex Road, Didcot | Oxfordshire | South Oxfordshire | OX11 8BL | ON98741 | Freehold | House | 3 | EUV-SH | £73,500 | |
| 61996 | 68, Tower Hill, Witney | Oxfordshire | West Oxfordshire | OX28 5ES | ON92627 | Freehold | House | 3 | EUV-SH | £73,500 | |
| | | | | | | | | | | | |

| JLL |
|---------------------------------------|
| Sovereign Housing Association Limited |
| Sovereign Housing Capital Plc |
| 31 October 2019 |
| |

| | | | | | | | | Bedroom | Basis of | | |
|----------------------|------------------------------------|-----------------|---------------------|----------|--------------|------------------------|------------|---------|-----------|----------|------|
| New ActiveH Asset ID | Address | County | Local Authority | Postcode | Title Number | Freehold or Leasehold? | Asset Type | Numbers | Valuation | EUV-SH | MV-T |
| 62000 | 46, Millstream Meadow, Chudleigh | Devon | Teignbridge | TQ13 0PG | DN473159 | Freehold | House | 3 | EUV-SH | £59,200 | |
| 62001 | 48, Millstream Meadow, Chudleigh | Devon | Teignbridge | TQ13 0PG | DN473157 | Freehold | House | 3 | EUV-SH | £59,200 | |
| 62039 | 13, Chandlers Close, Wantage | Oxfordshire | Vale Of White Horse | OX12 8EW | ON239995 | Freehold | House | 1 | EUV-SH | £54,600 | |
| 62040 | 22, Thomas Mead, Chippenham | Wiltshire | Wiltshire | SN15 3YS | WT129326 | Freehold | House | 1 | EUV-SH | £54,600 | |
| 62041 | 25, Cooper Close, Chipping Norton | Oxfordshire | West Oxfordshire | OX7 5BQ | ON203169 | Freehold | House | 1 | EUV-SH | £65,700 | |
| 62049 | 17, Marlborough Place, Charlbury | Oxfordshire | West Oxfordshire | OX7 3SH | ON102936 | Freehold | House | 3 | EUV-SH | £94,700 | |
| 62307 | 6, Ely Court, High Street | Wiltshire | Swindon | SN4 9JP | WT225690 | Freehold | Flat | 2 | EUV-SH | £63,000 | |
| 62308 | 7, Ely Court, High Street | Wiltshire | Swindon | SN4 9JP | WT225690 | Freehold | Flat | 2 | EUV-SH | £52,500 | |
| 62490 | 3, Chapel Orchard, | Gloucestershire | South Gloucester | BS37 7PL | GR268623 | Freehold | House | 3 | EUV-SH | £80,300 | |
| 62491 | 8, Chapel Orchard, North Road | Gloucestershire | South Gloucester | BS37 7PL | GR284735 | Freehold | Flat | 2 | EUV-SH | £81,000 | |
| 62492 | 9, Chapel Orchard, North Road | Gloucestershire | South Gloucester | BS37 7PL | GR284735 | Freehold | Flat | 2 | EUV-SH | £81,000 | |
| 62494 | 11, Chapel Orchard, North Road | Gloucestershire | South Gloucester | BS37 7PL | GR284735 | Freehold | Flat | 2 | EUV-SH | £60,900 | |
| 62495 | 12, Chapel Orchard, North Road | Gloucestershire | South Gloucester | BS37 7PL | GR284735 | Freehold | House | 3 | EUV-SH | £115,200 | |
| 62606 | 69, Chestnut Crescent, Chudleigh | Devon | Teignbridge | TQ13 0PT | DN502576 | Freehold | House | 4 | EUV-SH | £72,400 | |
| 62607 | 71, Chestnut Crescent, Chudleigh | Devon | Teignbridge | TQ13 OPT | DN502578 | Freehold | House | 4 | EUV-SH | £108,600 | |
| 62608 | 73, Chestnut Crescent, Chudleigh | Devon | Teignbridge | TQ13 OPT | DN502578 | Freehold | House | 4 | EUV-SH | £88,800 | |
| 62618 | 9, Sycamore Way, Chudleigh | Devon | Teignbridge | TQ13 OPZ | DN504644 | Freehold | House | 2 | EUV-SH | £77,100 | |
| 62619 | 10, Sycamore Way, Chudleigh | Devon | Teignbridge | TQ13 0PZ | DN504643 | Freehold | House | 2 | EUV-SH | £75,500 | |
| 62620 | | Devon | | TQ13 0PZ | DN504642 | Freehold | House | 2 | EUV-SH | £87,800 | |
| 62621 | 11, Sycamore Way, Chudleigh | | Teignbridge | EX13 5GA | | | | 2 | | | |
| | 5, Catnip Close, Axminster | Devon | East Devon | | DN504913 | Freehold | House | | EUV-SH | £63,800 | |
| 62622 | 6, Catnip Close, Axminster | Devon | East Devon | EX13 5QA | DN504912 | Freehold | House | 3 | EUV-SH | £63,800 | |
| 62623 | 8, Catnip Close, Axminster | Devon | East Devon | EX13 5QA | DN504911 | Freehold | House | 3 | EUV-SH | £63,800 | |
| 62684 | 31, Crown Way, Exeter | Devon | Exeter | EX2 7QJ | DN506487 | Freehold | House | 3 | EUV-SH | £93,800 | |
| 62687 | 37, Crown Way, Exeter | Devon | Exeter | EX2 7QJ | DN505151 | Freehold | House | 3 | EUV-SH | £112,500 | |
| 62689 | 41, Crown Way, Exeter | Devon | Exeter | EX2 7QJ | DN504577 | Freehold | House | 3 | EUV-SH | £75,000 | |
| 62836 | 21, Deadmans Lane, Greenham | Berkshire | West Berkshire | RG19 8XS | BK397641 | Freehold | House | 2 | EUV-SH | £105,200 | |
| 62837 | 22, Deadmans Lane, Greenham | Berkshire | West Berkshire | RG19 8XS | BK397640 | Freehold | House | 2 | EUV-SH | £95,600 | |
| 62924 | 19, Stenter Lane, Witney | Oxfordshire | West Oxfordshire | OX28 6AW | ON256414 | Freehold | House | 3 | EUV-SH | £132,700 | |
| 62925 | 21, Stenter Lane, Witney | Oxfordshire | West Oxfordshire | OX28 6AW | ON256414 | Freehold | House | 3 | EUV-SH | £127,900 | |
| 62926 | 23, Stenter Lane, Witney | Oxfordshire | West Oxfordshire | OX28 6AW | ON256414 | Freehold | House | 3 | EUV-SH | £125,100 | |
| 62927 | 43, Stenter Lane, Witney | Oxfordshire | West Oxfordshire | OX28 6AW | ON256414 | Freehold | House | 2 | EUV-SH | £109,600 | |
| 62928 | 9, Stenter Square, Witney | Oxfordshire | West Oxfordshire | OX28 6BN | ON256414 | Freehold | House | 3 | EUV-SH | £121,100 | |
| 62978 | 20, Dorset Close, Highbridge | Somerset | Sedgemoor | TA9 4AU | ST248539 | Freehold | House | 3 | EUV-SH | £76,500 | |
| 62980 | 24, Dorset Close, Highbridge | Somerset | Sedgemoor | TA9 4AU | ST242990 | Freehold | House | 3 | EUV-SH | £72,600 | |
| 62981 | 26, Dorset Close, Highbridge | Somerset | Sedgemoor | TA9 4AU | ST242990 | Freehold | House | 3 | EUV-SH | £76,500 | |
| 62982 | 28, Dorset Close, Highbridge | Somerset | Sedgemoor | TA9 4AU | ST242990 | Freehold | House | 3 | EUV-SH | £73,800 | |
| 62983 | 30, Dorset Close, Highbridge | Somerset | Sedgemoor | TA9 4AU | ST242990 | Freehold | House | 3 | EUV-SH | £76,500 | |
| 62984 | 32, Dorset Close, Highbridge | Somerset | Sedgemoor | TA9 4AU | ST242990 | Freehold | House | 3 | EUV-SH | £63,800 | |
| 62999 | 5, Heath End, Crays Pond | Berkshire | South Oxfordshire | RG8 7SQ | ON254069 | Freehold | House | 2 | EUV-SH | £145,100 | |
| 63000 | 6, Heath End, Crays Pond | Berkshire | South Oxfordshire | RG8 7SQ | ON254069 | Freehold | House | 2 | EUV-SH | £143,000 | |
| 63030 | 6, Laurel Gardens, Greenham | Berkshire | West Berkshire | RG19 8XU | BK405420 | Freehold | House | 2 | EUV-SH | £114,800 | |
| 63031 | 7, Laurel Gardens, Greenham | Berkshire | West Berkshire | RG19 8XU | BK405420 | Freehold | House | 2 | EUV-SH | £114,800 | |
| 63032 | 9, Laurel Gardens, Greenham | Berkshire | West Berkshire | RG19 8XU | BK405420 | Freehold | House | 2 | EUV-SH | £114,800 | |
| 63033 | 10, Laurel Gardens, Greenham | Berkshire | West Berkshire | RG19 8XU | BK405420 | Freehold | House | 2 | EUV-SH | £114,800 | |
| 63034 | 12, Laurel Gardens, Greenham | Berkshire | West Berkshire | RG19 8XU | BK405420 | Freehold | House | 2 | EUV-SH | £114,800 | |
| 63035 | 14, Laurel Gardens, Greenham | Berkshire | West Berkshire | RG19 8XU | BK405420 | Freehold | House | 2 | EUV-SH | £95,600 | |
| 63036 | 15, Laurel Gardens, Greenham | Berkshire | West Berkshire | RG19 8XU | BK402616 | Freehold | House | 3 | EUV-SH | £127,700 | |
| 63037 | 18, Laurel Gardens, Greenham | Berkshire | West Berkshire | RG19 8XU | BK405420 | Freehold | House | 3 | EUV-SH | £137,300 | |
| 63038 | 19, Laurel Gardens, Greenham | Berkshire | West Berkshire | RG19 8XU | BK405420 | Freehold | House | 3 | EUV-SH | £137,300 | |
| 63039 | 20, Laurel Gardens, Greenham | Berkshire | West Berkshire | RG19 8XU | BK405420 | Freehold | House | 3 | EUV-SH | £137,300 | |
| 63040 | 21, Laurel Gardens, Greenham | Berkshire | West Berkshire | RG19 8XU | BK405420 | Freehold | House | 3 | EUV-SH | £137,300 | |
| 63055 | 16, Laurel Gardens, Greenham | Berkshire | West Berkshire | RG19 8XU | BK402616 | Freehold | House | 3 | EUV-SH | £134,368 | |
| 63056 | 17, Laurel Gardens, Greenham | Berkshire | West Berkshire | RG19 8XU | BK402616 | Freehold | House | 3 | EUV-SH | £101,016 | |
| 63165 | 5, The Saracens, Radnor Road | Bristol | Bristol | BS7 8QL | BL86423 | Freehold | House | 3 | EUV-SH | £106,300 | |
| 63623 | 1, Oxford Close, Kingston Bagpuize | Oxfordshire | Vale Of White Horse | OX13 5FY | ON263580 | Freehold | House | 3 | EUV-SH | £130,500 | |
| 63624 | 2, Oxford Close, Kingston Bagpuize | Oxfordshire | Vale Of White Horse | OX13 5FY | ON263580 | Freehold | House | 2 | EUV-SH | £109,700 | |
| 63625 | 3, Oxford Close, Kingston Bagpuize | Oxfordshire | Vale Of White Horse | OX13 5FY | ON263580 | Freehold | House | 2 | EUV-SH | £112,300 | |
| 63967 | 1, Waylands, Broad Street | Oxfordshire | Vale Of White Horse | SN7 7RR | ON268757 | Freehold | Flat | 1 | EUV-SH | £39.000 | |
| | , .,, | | | | | | | - | | | |

| Valuer: | JLL |
|--------------------|---------------------------------------|
| Borrower: | Sovereign Housing Association Limited |
| Issuer: | Sovereign Housing Capital Plc |
| Date of Valuation: | 31 October 2019 |
| | |

| | | | | | | | | Bedroom | Basis of | | |
|----------------------|--|-----------------------|---------------------|--------------------|----------------------|------------------------|------------|---------|-----------|----------|----------------------|
| New ActiveH Asset ID | Address | County | Local Authority | Postcode | Title Number | Freehold or Leasehold? | Asset Type | Numbers | Valuation | EUV-SH | MV-T |
| 63968 | 2, Waylands, Broad Street | Oxfordshire | Vale Of White Horse | SN7 7RR | ON268757 | Freehold | Flat | 1 | EUV-SH | £58,500 | |
| 63969 | 5, Waylands, Broad Street | Oxfordshire | Vale Of White Horse | SN7 7RR | ON268757 | Freehold | Flat | 1 | EUV-SH | £58,500 | |
| 63970 | 6, Waylands, Broad Street | Oxfordshire | Vale Of White Horse | SN7 7RR | ON268757 | Freehold | Flat | 1 | EUV-SH | £58,500 | |
| 64155 | 96, Jack Russell Close, Stroud | Gloucestershire | Stroud | GL5 4EJ | GR354239 | Freehold | House | 3 | EUV-SH | £86,500 | |
| 64156 | 97, Jack Russell Close, Stroud | Gloucestershire | Stroud | GL5 4EJ | GR354239 | Freehold | House | 3 | EUV-SH | £83,800 | |
| 64157 | 98, Jack Russell Close, Stroud | Gloucestershire | Stroud | GL5 4EJ | GR354239 | Freehold | House | 3 | EUV-SH | £85,400 | |
| 64161 | 17, Boundary Place, Plymouth | Devon | Plymouth | PL6 7FD | DN600394 | Freehold | House | 2 | EUV-SH | £60,900 | |
| 64162 | 23, Boundary Place, Plymouth | Devon | Plymouth | PL6 7FD | DN600394 | Freehold | House | 3 | EUV-SH | £72,100 | |
| 64163 | 25, Boundary Place, Plymouth | Devon | Plymouth | PL6 7FD | DN600394 | Freehold | House | 3 | EUV-SH | £67,900 | |
| 64164 | 27, Boundary Place, Plymouth | Devon | Plymouth | PL6 7FD | DN600394 | Freehold | House | 2 | EUV-SH | £56,300 | |
| 64165 | 29, Boundary Place, Plymouth | Devon | Plymouth | PL6 7FD | DN600394 | Freehold | House | 2 | EUV-SH | £60,900 | |
| 64177 | 49, Norton Farm Road, Henbury | Bristol | Bristol | BS10 7DE | BL108751 | Freehold | House | 2 | EUV-SH | £44.000 | |
| 64179 | | Bristol | Bristol | BS10 7DE | BL108751 BL108751 | Freehold | | 2 | EUV-SH | £44,000 | |
| | 53, Norton Farm Road, Henbury | | | | | | House | 2 | | | |
| 64214 | 39, North View, Staple Hill | Bristol | South Gloucester | BS16 5RU | GR324627 | Freehold | House | | EUV-SH | £68,400 | |
| 64215 | 40, North View, Staple Hill | Bristol | South Gloucester | BS16 5RU | GR324627 | Freehold | House | 2 | EUV-SH | £57,600 | |
| 64216 | 41, North View, Staple Hill | Bristol | South Gloucester | BS16 5RU | GR324627 | Freehold | House | 2 | EUV-SH | £57,600 | |
| 64217 | 42, North View, Staple Hill | Bristol | South Gloucester | BS16 5RU | GR324627 | Freehold | House | 3 | EUV-SH | £68,400 | |
| 65121 | 2, Bramley Lane, Trowbridge | Wiltshire | Wiltshire | BA14 7AG | WT116152 | Freehold | House | 2 | EUV-SH | £54,900 | |
| 65122 | 3, Bramley Lane, Trowbridge | Wiltshire | Wiltshire | BA14 7AG | WT116152 | Freehold | House | 2 | EUV-SH | £58,000 | |
| 65123 | 6, Bramley Lane, Trowbridge | Wiltshire | Wiltshire | BA14 7AG | WT116152 | Freehold | House | 2 | EUV-SH | £54,900 | |
| 65124 | 7, Bramley Lane, Trowbridge | Wiltshire | Wiltshire | BA14 7AG | WT116152 | Freehold | House | 2 | EUV-SH | £53,300 | |
| 65125 | 8, Bramley Lane, Trowbridge | Wiltshire | Wiltshire | BA14 7AG | WT116152 | Freehold | House | 3 | EUV-SH | £69,700 | |
| 65138 | 22, Bramley Lane, Trowbridge | Wiltshire | Wiltshire | BA14 7AG | WT116152 | Freehold | House | 3 | EUV-SH | £68,300 | |
| 65139 | 23, Bramley Lane, Trowbridge | Wiltshire | Wiltshire | BA14 7AG | WT116152 | Freehold | House | 2 | EUV-SH | £53,400 | |
| 65140 | 24, Bramley Lane, Trowbridge | Wiltshire | Wiltshire | BA14 7AG | WT116152 | Freehold | House | 2 | EUV-SH | £52,900 | |
| 65141 | 28, Bramley Lane, Trowbridge | Wiltshire | Wiltshire | BA14 7AG | WT116152 | Freehold | House | 2 | EUV-SH | £58,000 | |
| 65142 | 29, Bramley Lane, Trowbridge | Wiltshire | Wiltshire | BA14 7AG | WT116152 | Freehold | House | 2 | EUV-SH | £54,900 | |
| 65143 | 31, Bramley Lane, Trowbridge | Wiltshire | Wiltshire | BA14 7AG | WT116152 | Freehold | House | 2 | EUV-SH | £58,000 | |
| 66072 | 1, Wall Tyning Gardens, Bitton | South Gloucestershire | South Gloucester | BS30 6AB | GR345857 | Freehold | House | 2 | EUV-SH | £70,283 | |
| 66073 | 2, Wall Tyning Gardens, Bitton | South Gloucestershire | South Gloucester | BS30 6AB | GR345857 | Freehold | House | 2 | EUV-SH | £70,283 | |
| 66074 | 3, Wall Tyning Gardens, Bitton | South Gloucestershire | South Gloucester | BS30 6AB | GR345857 | Freehold | House | 2 | EUV-SH | £70,283 | |
| 66190 | 15, Mayflower Court, Staple Hill | Gloucestershire | South Gloucester | BS16 5FD | GR324627 | Freehold | House | 2 | MV-T | £70,320 | £127,936 |
| 66191 | 17, Mayflower Court, Staple Hill | Bristol | South Gloucester | BS16 5FD | GR324627 | Freehold | House | 2 | MV-T | £68,836 | £125,235 |
| 66192 | 19, Mayflower Court, Staple Hill | Bristol | South Gloucester | BS16 5FD | GR324627 | Freehold | House | 2 | MV-T | £70.320 | £127,936 |
| 66193 | 21, Mayflower Court, Staple Hill | Bristol | South Gloucester | BS16 5FD | GR324627 | Freehold | House | 3 | MV-T | £79,636 | £144.885 |
| 66194 | 23, Mayflower Court, Staple Hill | Bristol | South Gloucester | BS16 5FD | GR324627 | Freehold | House | 3 | MV-T | £79,636 | £144,885 |
| 66289 | 28, Whitehall Avenue, Speedwell | Bristol | Bristol | BS5 7DF | BL118703 | Freehold | House | 3 | MV-T | £94,600 | £141,855 |
| 66290 | 30, Whitehall Avenue, Speedwell | Bristol | Bristol | BS5 7DF | BL118703 | Freehold | House | 3 | MV-T | £124,474 | £186,236 |
| 66291 | 32, Whitehall Avenue, Speedwell | Bristol | Bristol | BS5 7DF | BL118703 | Freehold | House | 3 | MV-T | £112,856 | £168,854 |
| 66292 | 34, Whitehall Avenue, Speedwell | Bristol | Bristol | BS5 7DF | BL118703 | Freehold | House | 3 | MV-T | £106,218 | £158,921 |
| 66293 | 36, Whitehall Avenue, Speedwell | Bristol | Bristol | BS5 7DF | BL118703 | Freehold | House | 3 | MV-T | £87,962 | £141,855 |
| 66296 | 78, Snowberry Walk, Speedwell | Bristol | Bristol | BS5 7DG | BL118762 | Leasehold | House | 2 | MV-T | £102,898 | £153,955 |
| 66297 | 79, Snowberry Walk, Speedwell | Bristol | Bristol | BS5 7DG | BL118702 BL118703 | Freehold | Flat | 2 | MV-T | 1102,090 | £137,919 |
| 66298 | 80, Snowberry Walk, Speedwell | Bristol | Bristol | BS5 7DG BS5 7DG | BL118703 BL118703 | Freehold | Flat | 2 | MV-T | £84,007 | £125,689 |
| 66299 | | Bristol | Bristol | BS5 7DG | BL118703 BL118703 | Freehold | Flat | 2 | MV-T | £94,600 | £123,089 £138,135 |
| | 81, Snowberry Walk, Speedwell | | | | | | | - | | | |
| 66300 | 82, Snowberry Walk, Speedwell | Bristol | Bristol | BS5 7DG | BL118703 | Freehold | Flat | 2 | MV-T | £97,919 | £138,135 |
| 66301 | 83, Snowberry Walk, Speedwell | Bristol | Bristol | BS5 7DG | BL118703 | Freehold | Flat | 2 | MV-T | £98,361 | £138,135 |
| 66302 | 84, Snowberry Walk, Speedwell | Bristol | Bristol | BS5 7DG | BL118703 | Freehold | Flat | 2 | MV-T | £78,863 | £117,994 |
| 66443 | 101, Bramley Close, Wellington | Somerset | Taunton Deane | TA21 9AE | ST302167 | Freehold | House | 3 | EUV-SH | £89,300 | |
| 66444 | 103, Bramley Close, Wellington | Somerset | Taunton Deane | TA21 9AE | ST302167 | Freehold | House | 2 | EUV-SH | £78,200 | |
| 66445 | 105, Bramley Close, Wellington | Somerset | Taunton Deane | TA21 9AE | ST302167 | Freehold | House | 2 | EUV-SH | £78,200 | |
| 66446 | 107, Bramley Close, Wellington | Somerset | Taunton Deane | TA21 9AE | ST302167 | Freehold | House | 3 | EUV-SH | £85,900 | |
| 66521 | 135, Wooton Road, St Annes | Bristol | Bristol | BS4 4AT | AV204445 | Freehold | Bungalow | 2 | MV-T | £89,421 | £128,926 |
| 66522 | 26, Little Herberts Road, Charlton Kings | Gloucestershire | Cheltenham | GL53 8LZ | GR217474 | Freehold | House | 4 | MV-T | £111,777 | £158,565 |
| 66523 | 39, Guernsey Road, Alderney East | Dorset | Poole | BH12 4LL | DT297950 | Freehold | House | 3 | MV-T | £103,358 | £139,658 |
| 66524 | 70, Curlew Road, Abbeydale | Gloucestershire | Gloucester City | GL4 4TF | GR50740 | Freehold | House | 3 | MV-T | £96,874 | £137,422 |
| 66527 | 51, Kenmore Drive, Horfield | Bristol | Bristol | BS7 0TS | BL88963 | Freehold | House | 3 | MV-T | £96,874 | £137,422 |
| 66528 | 20, Chessel Close, Bradley Stoke | Bristol | South Gloucester | BS32 OBZ | AV177187 | Freehold | House | 4 | MV-T | £119,229 | £169,134 |
| 66528 | 20, Chessel Close, Bradley Stoke | Bristol | South Gloucester | BS32 OBZ | AV177187 | Freehold | House | 4 | MV-T | £119,229 | Э |

| Valuer: | JLL |
|--------------------|---------------------------------------|
| Borrower: | Sovereign Housing Association Limited |
| Issuer: | Sovereign Housing Capital Plc |
| Date of Valuation: | 31 October 2019 |
| | |

| | | | | | | | | Bedroom | Basis of | | |
|----------------------|--|-----------------------|------------------|----------|--------------------|------------------------|------------|---------|-----------|----------------------|----------------------|
| New ActiveH Asset ID | Address | County | Local Authority | Postcode | Title Number | Freehold or Leasehold? | Asset Type | Numbers | Valuation | EUV-SH | MV-T |
| 66529 | 16, Box Lane, Minchinhampton | Gloucestershire | Stroud | GL6 9DH | GR242487 | Freehold | House | 3 | MV-T | £103,458 | £159,868 |
| 66530 | 38, Wavell Road, Bournemouth | Dorset | Bournemouth | BH11 8AN | DT316012 | Freehold | House | 3 | MV-T | £113,002 | £152,689 |
| 66531 | 76, Parkwall Road, Bristol | Bristol | South Gloucester | BS30 8HE | AV255045 | Freehold | House | 3 | MV-T | £104,325 | £147,992 |
| 66542 | 3, Greenfield Road, Poole | Dorset | Poole | BH15 3LR | DT504 | Freehold | House | 4 | MV-T | £113,269 | £160,680 |
| 66543 | 32, Avebury Road, Chippenham | Wiltshire | Wiltshire | SN14 ONX | WT155293 | Freehold | House | 3 | MV-T | £93,147 | £132,136 |
| 66544 | 12, St Bedes Road, Kingswood | Bristol | Bristol | BS15 1QA | AV154390 | Freehold | House | 3 | MV-T | £96,874 | £137,422 |
| 66548 | 63, Parks Road, Mitcheldean | Gloucestershire | Forest Of Deane | GL17 0DQ | GR87113 | Freehold | House | 3 | MV-T | £74,723 | £100,199 |
| 66549 | 49, Fernsteed Road, Bishopsworth | Bristol | Bristol | BS13 8HE | BL73416 | Freehold | House | 4 | MV-T | £104,325 | £147,992 |
| 66550 | 9, Kingsway Close, Swindon | Wiltshire | Swindon | SN3 2HR | WT39934 | Freehold | House | 3 | MV-T | £78,244 | £110,994 |
| 66551 | 1, Hollyleigh Avenue, Filton Park | Bristol | South Gloucester | BS34 7QU | AV200916 | Freehold | House | 5 | MV-T | £163,940 | £232,561 |
| 66552 | 18, Ashley Close, Ashley Down | Bristol | Bristol | BS7 9HF | AV33431 | Freehold | House | 3 | MV-T | £120,113 | £170,389 |
| 66556 | 8, Keats Avenue, Gloucester | Gloucestershire | Gloucester City | GL2 5BQ | GR61166 | Freehold | House | 3 | MV-T | £81,972 | £116,283 |
| 66557 | 12, Wise Close, Swindon | Wiltshire | Swindon | SN2 7LT | WT228175 | Freehold | House | 3 | MV-T | £96,874 | £137,422 |
| 66562 | 12, Wise close, Swindon 12, Katherine Close, Churchdown | Gloucestershire | Tewkesbury | GL3 1PB | GR180680 | Freehold | House | 3 | MV-T | £96,874 | £135,984 |
| | | Wiltshire | Wiltshire | BA13 4LP | WT79734 | | | 3 | MV-T | | |
| 66563 | 7, Church Road, Heywood | | | | | Freehold | House | 3 | | £104,325 | £147,992 |
| 66564 | Bayhead House, Central Lydbrook | Gloucestershire | Forest Of Deane | GL17 9PP | GR199653 | Freehold | House | | MV-T | £89,421 | £128,926 |
| 66565 | 165, Leinster Avenue, Knowle | Bristol | Bristol | BS4 1NP | BL75732 | Freehold | House | 3 | MV-T | £89,421 | £126,850 |
| 66566 | 42, Affleck Close, Toothill | Wiltshire | Swindon | SN5 8DG | WT113388 | Freehold | House | 2 | MV-T | £74,519 | £105,710 |
| 66568 | 8, Colwell Avenue, Gloucester | Gloucestershire | Gloucester City | GL3 3LY | GR75834 | Freehold | House | 3 | MV-T | £85,696 | £121,566 |
| 66569 | 55, Mount Hill Road, Hanham | Bristol | South Gloucester | BS15 8QT | GR30856 | Freehold | House | 3 | MV-T | £104,325 | £147,992 |
| 66570 | 29, Wrington Crescent, Bedminster | Bristol | Bristol | BS13 7EW | BL77462 | Freehold | House | 3 | MV-T | £96,874 | £137,422 |
| 66571 | 36, Derwent Road, Speedwell | Bristol | Bristol | BS5 7SL | BL62377 | Freehold | House | 3 | MV-T | £85,696 | £128,926 |
| 66572 | 99, Ellicks Close, Bradley Stoke | Bristol | South Gloucester | BS32 OER | AV215995 | Freehold | House | 3 | MV-T | £120,687 | £163,073 |
| 66573 | 69, Springfield, Dursley | Gloucestershire | Stroud | GL11 6PL | GR169294 | Freehold | House | 3 | MV-T | £93,404 | £125,248 |
| 66574 | 36, Shackleton Avenue, Yate | Bristol | South Gloucester | BS37 4NW | AV184868 | Freehold | House | 4 | MV-T | £130,406 | £184,990 |
| 66576 | 5, Enborne Close, Tuffley | Gloucestershire | Gloucester City | GL4 ORE | GR166976 | Freehold | House | 3 | MV-T | £96,874 | £137,422 |
| 66588 | 403, Devizes Road, Salisbury | Wiltshire | Wiltshire | SP2 9EN | WT88664 | Freehold | House | 2 | MV-T | £96,874 | £137,422 |
| 66590 | 13, Barnstaple Road, Knowle | Bristol | Bristol | BS4 1JG | BL81908 | Freehold | House | 3 | MV-T | £96,874 | £135,984 |
| 66593 | 475, Long Cross, Lawrence Weston | Bristol | Bristol | BS11 OSJ | BL109411 | Leasehold | Flat | 2 | MV-T | £67,066 | £95,138 |
| 66594 | 6, Countess Lilias Road, Cirencester | Gloucestershire | Cotswold | GL7 1UB | GR231668 | Freehold | House | 3 | MV-T | £111,777 | £157,455 |
| 66597 | 40, Leinster Avenue, Knowle | Bristol | Bristol | BS4 1NJ | AV187718 | Freehold | House | 3 | MV-T | £96,874 | £135,984 |
| 66598 | 119, Village Road, Cheltenham | Gloucestershire | Cheltenham | GL51 0AE | GR313081 | Freehold | House | 3 | MV-T | £105,109 | £149,105 |
| 66599 | 7, Maytree Close, Headley Park | Bristol | Bristol | BS13 7PG | BL63999 | Freehold | House | 3 | MV-T | £119,229 | £169,134 |
| 66600 | 44, Linwell Close, Cheltenham | Gloucestershire | Cheltenham | GL50 4SD | GR45010 | Freehold | House | 3 | MV-T | £81,972 | £116,283 |
| 66601 | 14, Ravenshill Avenue, Lower Knowle | Bristol | Bristol | BS3 5DU | BL66670 | Freehold | House | 4 | MV-T | £119,229 | £169,134 |
| 66603 | 8, Staffords Court, Warmley | Bristol | South Gloucester | BS30 8GD | AV93290 | Freehold | House | 3 | MV-T | £109,051 | £154,697 |
| 66604 | 27, Coronation Avenue, Fishponds | Bristol | Bristol | BS16 3TS | BL42788 | Freehold | House | 2 | MV-T | £115,504 | £163,851 |
| 66605 | 19, Winterway, Blockley | Gloucestershire | Cotswold | GL56 9EF | GR102194 | Freehold | House | 3 | MV-T | £96,874 | £137,422 |
| 66606 | 88, Tanorth Road, Bristol | Bristol | Bristol | BS14 ONE | AV225736 | Freehold | House | 3 | MV-T | £104,325 | £147,992 |
| 66607 | 11, Riverside Way, Hanham | Bristol | South Gloucester | BS15 3TF | AV23653 | Freehold | House | 3 | MV-T | £108,051 | £153,278 |
| 66608 | 9, Roosevelt Avenue, Charlton Kings | Gloucestershire | Cheltenham | GL52 6JL | GR160903 | Freehold | House | 3 | MV-T | £100,600 | £142,709 |
| 66611 | 49, Barrowhill Crescent, Shirehampton | Bristol | Bristol | BS11 9RD | BL69898 | Freehold | House | 3 | MV-T | £96,874 | £137,422 |
| 66612 | 4, Cornish Road, Stockwood | Bristol | Bristol | BS14 8LR | BL09898 BL22575 | Freehold | House | 3 | MV-T | £104,325 | £147,992 |
| 66613 | | Bristol | South Gloucester | BS37 6JE | GR26975 | Freehold | House | 3 | MV-T | £104,323 £102,837 | £147,992 £145,882 |
| | 54, Finch Road, Chipping Sodbury | | | BS11 0HU | | | | 3 | MV-T | £96,874 | |
| 66614 | 18, Mancroft Avenue, Bristol | Bristol | Bristol | | BL73663 | Freehold | House | 3 | | | £137,422 |
| 66615 | 39, Syston Way, Kingswood | Bristol | South Gloucester | BS15 1UE | GR26418 | Freehold | House | | MV-T | £96,874 | £137,422 |
| 66616 | 10, Holly Close, Speedwell | Bristol | Bristol | BS5 7XP | AV53845 | Freehold | House | 3 | MV-T | £96,874 | £137,422 |
| 66617 | 90, Longs Drive, Yate | Bristol | South Gloucester | BS37 5XP | AV157465 | Freehold | House | 2 | MV-T | £90,911 | £128,963 |
| 66619 | 47, Hayward Road, Staple Hill | Bristol | South Gloucester | BS16 4NZ | AV66252 | Freehold | House | 2 | MV-T | £111,777 | £157,455 |
| 66667 | 3, Hazlewood Close, Staple Hill | South Gloucestershire | South Gloucester | BS16 5FE | GR324627 | Freehold | House | 4 | MV-T | £92,637 | £168,537 |
| 66668 | 5, Hazlewood Close, Staple Hill | South Gloucestershire | South Gloucester | BS16 5FE | GR324627 | Freehold | House | 4 | MV-T | £92,637 | £168,537 |
| 66669 | 7, Hazlewood Close, Staple Hill | South Gloucestershire | South Gloucester | BS16 5FE | GR324627 | Freehold | House | 4 | MV-T | £91,894 | £167,185 |
| 66670 | 8, Hazlewood Close, Staple Hill | South Gloucestershire | South Gloucester | BS16 5FE | GR324627 | Freehold | House | 2 | MV-T | £71,057 | £129,277 |
| 66671 | 10, Hazlewood Close, Staple Hill | South Gloucestershire | South Gloucester | BS16 5FE | GR324627 | Freehold | House | 2 | MV-T | £71,057 | £129,277 |
| 66672 | 12, Hazlewood Close, Staple Hill | South Gloucestershire | South Gloucester | BS16 5FE | GR324627 | Freehold | Flat | 1 | MV-T | £55,484 | £100,943 |
| 66673 | 14, Hazlewood Close, Staple Hill | South Gloucestershire | South Gloucester | BS16 5FE | GR324627 | Freehold | Flat | 1 | MV-T | £55,484 | £100,943 |
| 66674 | 16, Hazlewood Close, Staple Hill | South Gloucestershire | South Gloucester | BS16 5FE | GR324627 | Freehold | Flat | 1 | MV-T | £55,484 | £100,943 |
| 66675 | 18, Hazlewood Close, Staple Hill | South Gloucestershire | South Gloucester | BS16 5FE | GR324627 | Freehold | Flat | 1 | MV-T | £55,484 | £100,943 |
| | · · | | | | | | | | | | |

| Valuer: | JLL |
|--------------------|---------------------------------------|
| Borrower: | Sovereign Housing Association Limited |
| Issuer: | Sovereign Housing Capital Plc |
| Date of Valuation: | 31 October 2019 |

| New ActiveH Asset ID 66677 66678 66679 66680 66681 66682 66683 66684 66684 66685 66685 66686 | Address 19, White Horse Way, Devizes 20, White Horse Way, Devizes 23, White Horse Way, Devizes 24, White Horse Way, Devizes 27, White Horse Way, Devizes 28, White Horse Way, Devizes 29, White Horse Way, Devizes 29, White Horse Way, Devizes | County Wiltshire Wiltshire Wiltshire Wiltshire Wiltshire | Local Authority Wiltshire Wiltshire Wiltshire | Postcode SN10 2HQ SN10 2HQ | Title Number WT265334 WT265335 | Freehold or Leasehold? Leasehold Leasehold | Asset Type Flat Flat | Numbers 2 | Valuation MV-T | EUV-SH £63,955 | MV-T £102,677 |
|--|---|---|--|----------------------------------|--------------------------------------|--|----------------------------|--------------|-------------------|--------------------|----------------------|
| 66678 66679 66680 66681 66682 66683 66683 66684 66685 66685 | 20, White Horse Way, Devizes 23, White Horse Way, Devizes 24, White Horse Way, Devizes 27, White Horse Way, Devizes 28, White Horse Way, Devizes 29, White Horse Way, Devizes | Wiltshire Wiltshire Wiltshire Wiltshire Wiltshire | Wiltshire Wiltshire Wiltshire | SN10 2HQ | | Leasehold | Flat | 2 | | | £102,677 |
| 66679 66680 66681 66682 66683 66684 66685 66685 | 20, White Horse Way, Devizes 23, White Horse Way, Devizes 24, White Horse Way, Devizes 27, White Horse Way, Devizes 28, White Horse Way, Devizes 29, White Horse Way, Devizes | Wiltshire Wiltshire Wiltshire | Wiltshire | | WT265335 | Leasehold | Flat | | | - | |
| 66679 66680 66681 66682 66683 66684 66685 66685 | 23, White Horse Way, Devizes 24, White Horse Way, Devizes 27, White Horse Way, Devizes 28, White Horse Way, Devizes 29, White Horse Way, Devizes | Wiltshire Wiltshire Wiltshire | Wiltshire | | | | i idl | 2 | MV-T | £63,955 | £102,677 |
| 66680 66681 66682 66683 66684 66685 66685 | 24, White Horse Way, Devizes 27, White Horse Way, Devizes 28, White Horse Way, Devizes 29, White Horse Way, Devizes | Wiltshire Wiltshire | | SN10 2HQ | WT265336 | Leasehold | Flat | 2 | MV-T | £63,955 | £102,677 |
| 66681 66682 66683 66684 66685 66685 | 27, White Horse Way, Devizes 28, White Horse Way, Devizes 29, White Horse Way, Devizes | Wiltshire | Wiltshire | SN10 2HQ | WT265339 | Leasehold | Flat | 2 | MV-T | £63,955 | £102,677 |
| 66682 66683 66684 66685 66686 | 28, White Horse Way, Devizes 29, White Horse Way, Devizes | | Wiltshire | SN10 2HQ | WT265340 | Leasehold | Flat | 2 | MV-T | £60,010 | £102,677 |
| 66683 66684 66685 66686 | 29, White Horse Way, Devizes | Wiltshire | Wiltshire | SN10 2HQ | WT265342 | Leasehold | Flat | 2 | MV-T | £63,955 | £102,677 |
| 66684 66685 66686 | | Wiltshire | Wiltshire | SN10 2HQ | WT265345 | Leasehold | Flat | 2 | MV-T | £63,955 | £102,677 |
| 66685 66686 | | Wiltshire | Wiltshire | SN10 2HQ SN10 2HQ | WT265344 | Leasehold | Flat | 2 | MV-T | £60,010 | £102,677 |
| 66686 | 30, White Horse Way, Devizes | | | | | | Flat | 2 | MV-T | | |
| | 33, White Horse Way, Devizes | Wiltshire | Wiltshire | SN10 2HQ | WT265348 | Leasehold | | 2 | | £60,010 | £102,677 |
| 66687 | 34, White Horse Way, Devizes | Wiltshire | Wiltshire | SN10 2HQ | WT265346 | Leasehold | Flat | - | MV-T | £63,955 | £102,677 |
| | 37, White Horse Way, Devizes | Wiltshire | Wiltshire | SN10 2HQ | WT265351 | Leasehold | Flat | 2 | MV-T | £63,955 | £102,677 |
| 66688 | 38, White Horse Way, Devizes | Wiltshire | Wiltshire | SN10 2HQ | WT265350 | Leasehold | Flat | 2 | MV-T | £62,975 | £102,677 |
| 66689 | 41, White Horse Way, Devizes | Wiltshire | Wiltshire | SN10 2HQ | WT265353 | Leasehold | Flat | 1 | MV-T | £53,296 | £85,564 |
| 66690 | 42, White Horse Way, Devizes | Wiltshire | Wiltshire | SN10 2HQ | WT265352 | Leasehold | Flat | 1 | MV-T | £53,296 | £85,564 |
| 66691 | 43, White Horse Way, Devizes | Wiltshire | Wiltshire | SN10 2HQ | WT265359 | Leasehold | Flat | 2 | MV-T | £63,955 | £102,677 |
| 66692 | 44, White Horse Way, Devizes | Wiltshire | Wiltshire | SN10 2HQ | WT265360 | Leasehold | Flat | 2 | MV-T | £63,955 | £102,677 |
| 66693 | 45, White Horse Way, Devizes | Wiltshire | Wiltshire | SN10 2HQ | WT265356 | Leasehold | Flat | 1 | MV-T | £53,296 | £85,564 |
| 66694 | 46, White Horse Way, Devizes | Wiltshire | Wiltshire | SN10 2HQ | WT265354 | Leasehold | Flat | 1 | MV-T | £53,296 | £85,564 |
| 66695 | 47, White Horse Way, Devizes | Wiltshire | Wiltshire | SN10 2HQ | WT265361 | Leasehold | Flat | 2 | MV-T | £63,955 | £102,677 |
| 66696 | 48, White Horse Way, Devizes | Wiltshire | Wiltshire | SN10 2HQ | WT265362 | Leasehold | Flat | 2 | MV-T | £63,955 | £102,677 |
| 66697 | 49, White Horse Way, Devizes | Wiltshire | Wiltshire | SN10 2HQ | WT265358 | Leasehold | Flat | 1 | MV-T | £53,296 | £85,564 |
| 66698 | 50, White Horse Way, Devizes | Wiltshire | Wiltshire | SN10 2HQ | WT265357 | Leasehold | Flat | 1 | MV-T | £53,296 | £85,564 |
| 66699 | 51, White Horse Way, Devizes | Wiltshire | Wiltshire | SN10 2HQ | WT265363 | Leasehold | Flat | 2 | MV-T | £63,955 | £102,677 |
| 66700 | 52, White Horse Way, Devizes | Wiltshire | Wiltshire | SN10 2HQ | WT265364 | Leasehold | Flat | 2 | MV-T | £63,955 | £102,677 |
| 66736 | 18, Combe Walk, Devizes | Wiltshire | Wiltshire | SN10 2HE | WT265331 | Leasehold | Flat | 2 | MV-T | £63,955 | £102,677 |
| 66737 | 20, Combe Walk, Devizes | Wiltshire | Wiltshire | SN10 2HE | WT265217 | Leasehold | Flat | 2 | MV-T | £63,320 | £102,677 |
| 66738 | 26, Combe Walk, Devizes | Wiltshire | Wiltshire | SN10 2HE | WT265333 | Leasehold | Flat | 2 | MV-T | £63,955 | £102,677 |
| 66739 | 28, Combe Walk, Devizes | Wiltshire | Wiltshire | SN10 2HE | WT265332 | Leasehold | Flat | 2 | MV-T | £63,955 | £102,677 |
| 66740 | 34, Combe Walk, Devizes | Wiltshire | Wiltshire | SN10 2HE SN10 2HE | WT265338 | Leasehold | Flat | 2 | MV-T | £63,955 | £102,677 |
| 66741 | 36, Combe Walk, Devizes | Wiltshire | Wiltshire | SN10 2HE | WT265337 | Leasehold | Flat | 2 | MV-T | £63,955 | £102,677 |
| 66757 | 52, Mill Road Netheravon, Salisbury | Wiltshire | Wiltshire | SP4 9QB | WT162126 | Freehold | House | 3 | MV-T | £76,099 | £126,635 |
| 66758 | | | | SP4 9QB | | | | 3 | MV-T | £72,163 | |
| | 649, Pigott Close Netheravon, Salisbury | Wiltshire | Wiltshire | | WT154373 | Freehold | House | | | | £126,635 |
| 66759 | 25, Court Farm Close Netheravon, Salisbury | Wiltshire | Wiltshire | SP4 9QX | WT186416 | Freehold | House | 3 | MV-T | £76,099 | £126,635 |
| 66760 | 2, Boundary Place, Plymouth | Devon | Plymouth | PL6 7FD | DN612015 | Freehold | Flat | 2 | MV-T | £49,032 | £78,719 |
| 66761 | 4, Boundary Place, Plymouth | Devon | Plymouth | PL6 7FD | DN612015 | Freehold | Flat | 2 | MV-T | £49,032 | £78,719 |
| 66762 | 6, Boundary Place, Plymouth | Devon | Plymouth | PL6 7FD | DN612015 | Freehold | Flat | 2 | MV-T | £49,032 | £78,719 |
| 66763 | 8, Boundary Place, Plymouth | Devon | Plymouth | PL6 7FD | DN612015 | Freehold | Flat | 2 | MV-T | £49,032 | £78,719 |
| 66764 | 10, Boundary Place, Plymouth | Devon | Plymouth | PL6 7FD | DN612015 | Freehold | Flat | 2 | MV-T | £49,032 | £78,719 |
| 66765 | 12, Boundary Place, Plymouth | Devon | Plymouth | PL6 7FD | DN612015 | Freehold | Flat | 2 | MV-T | £49,032 | £78,719 |
| 66766 | 39, Boundary Place, Plymouth | Devon | Plymouth | PL6 7FD | DN600394 | Freehold | House | 3 | MV-T | £63,406 | £115,356 |
| 66767 | 41, Boundary Place, Plymouth | Devon | Plymouth | PL6 7FD | DN600394 | Freehold | House | 3 | MV-T | £63,406 | £115,356 |
| 66887 | 1, The Cottages, Snuff Court | Wiltshire | Wiltshire | SN10 1HU | WT125698 | Freehold | House | 3 | MV-T | £73,027 | £132,860 |
| 66888 | 2, The Cottages, Snuff Court | Wiltshire | Wiltshire | SN10 1HU | WT125698 | Freehold | House | 3 | MV-T | £71,783 | £130,597 |
| 66889 | 3, The Cottages, Snuff Court | Wiltshire | Wiltshire | SN10 1HU | WT125698 | Freehold | House | 3 | MV-T | £74,251 | £135,087 |
| 66890 | 4, The Cottages, Snuff Court | Wiltshire | Wiltshire | SN10 1HU | WT125698 | Freehold | House | 2 | MV-T | £67,086 | £122,052 |
| 66891 | 5, The Cottages, Snuff Court | Wiltshire | Wiltshire | SN10 1HU | WT125698 | Freehold | House | 2 | MV-T | £67,086 | £122,052 |
| 66892 | 6, The Cottages, Snuff Court | Wiltshire | Wiltshire | SN10 1HU | WT125698 | Freehold | House | 2 | MV-T | £68,165 | £124,014 |
| 66894 | 76, New Park Street, Devizes | Wiltshire | Wiltshire | SN10 1DR | WT125698 | Freehold | House | 4 | MV-T | £80,126 | £157,467 |
| 66896 | 1, Longs Building, Snuff Court | Wiltshire | Wiltshire | SN10 1HU | WT125698 | Freehold | Flat | 2 | MV-T | £62.343 | £109.522 |
| 66897 | 2, Longs Building, Snuff Court | Wiltshire | Wiltshire | SN10 1HU | WT125698 | Freehold | Flat | 2 | MV-T | £61,977 | £109,522 |
| 66898 | 3, Longs Building, Snuff Court | Wiltshire | Wiltshire | SN10 1HU | WT125698 | Freehold | Maisonette | 3 | MV-T | £71,783 | £130,597 |
| 66899 | 4, Longs Building, Snuff Court | Wiltshire | Wiltshire | SN10 1HU SN10 1HU | WT125698 WT125698 | Freehold | Flat | 3 | MV-T | £71,783 £62,649 | £130,597 £109,522 |
| | | | | | | | | | | | |
| 66900 | 5, Longs Building, Snuff Court | Wiltshire | Wiltshire | SN10 1HU | WT125698 | Freehold | Flat | 2 | MV-T | £67,606 | £109,522 |
| 66901 | 6, Longs Building, Snuff Court | Wiltshire | Wiltshire | SN10 1HU | WT125698 | Freehold | Flat | 1 | MV-T | £53,296 | £85,564 |
| 66902 | 7, Longs Building, Snuff Court | Wiltshire | Wiltshire | SN10 1HU | WT125698 | Freehold | Flat | 1 | MV-T | £53,296 | £85,564 |
| 66903 | 8, Longs Building, Snuff Court | Wiltshire | Wiltshire | SN10 1HU | WT125698 | Freehold | Flat | 2 | MV-T | £61,099 | £109,522 |
| 66904 | 9, Longs Building, Snuff Court | Wiltshire | Wiltshire | SN10 1HU | WT125698 | Freehold | Flat | 2 | MV-T | £59,489 | £108,230 |
| 66905 | 10, Longs Building, Snuff Court | Wiltshire | Wiltshire | SN10 1HU | WT125698 | Freehold | Flat | 2 | MV-T | £59,666 | £108,552 |

| Valuer: | JLL |
|--------------------|---------------------------------------|
| Borrower: | Sovereign Housing Association Limited |
| Issuer: | Sovereign Housing Capital Plc |
| Date of Valuation: | 31 October 2019 |
| | |

| | | | | | | | | Bedroom | Basis of | | |
|----------------------|---|-----------|-----------------|----------|----------------------|------------------------|------------|---------|------------------|--------------------|----------------------|
| New ActiveH Asset ID | Address | County | Local Authority | Postcode | Title Number | Freehold or Leasehold? | Asset Type | Numbers | Valuation | EUV-SH | MV-T |
| 66908 | 1, The Pavilion, Snuff Court | Wiltshire | Wiltshire | SN10 1HU | WT125698 | Freehold | Flat | 1 | MV-T | £53,296 | £85,564 |
| 66909 | 2, The Pavilion, Snuff Court | Wiltshire | Wiltshire | SN10 1HU | WT125698 | Freehold | Flat | 2 | MV-T | £62,137 | £109,522 |
| 66910 | 3, The Pavilion, Snuff Court | Wiltshire | Wiltshire | SN10 1HU | WT125698 | Freehold | Flat | 1 | MV-T | £53,296 | £85,564 |
| 66911 | 4, The Pavilion, Snuff Court | Wiltshire | Wiltshire | SN10 1HU | WT125698 | Freehold | Flat | 2 | MV-T | £62,137 | £109,522 |
| 66914 | 1, The Old School Building, Snuff Court | Wiltshire | Wiltshire | SN10 1HU | WT125698 | Freehold | House | 4 | MV-T | £75,515 | £157,467 |
| 66915 | 2, The Old School Building, Snuff Court | Wiltshire | Wiltshire | SN10 1HU | WT125698 | Freehold | House | 3 | MV-T | £71,630 | £130,318 |
| 66916 | 3, The Old School Building, Snuff Court | Wiltshire | Wiltshire | SN10 1HU | WT125698 | Freehold | House | 3 | MV-T | £71,783 | £130,597 |
| 66917 | 4, The Old School Building, Snuff Court | Wiltshire | Wiltshire | SN10 1HU | WT125698 | Freehold | House | 3 | MV-T | £71,783 | £130,597 |
| 66919 | 1, The Tobacco Building, Snuff Court | Wiltshire | Wiltshire | SN10 1HU | WT125698 | Freehold | House | 2 | MV-T | £67,086 | £122,052 |
| 66921 | 9, Snuff Street, Devizes | Wiltshire | Wiltshire | SN10 1DU | WT125698 | Freehold | House | 3 | MV-T | £73,120 | £133,030 |
| 66980 | F1, Siena House, 4 St Catherines Close | Berkshire | Wokingham | RG41 5RG | BK108161 | Freehold | Flat | 1 | MV-T | £73,034 | £132,872 |
| 66981 | F2, Siena House, 4 St Catherines Close | Berkshire | Wokingham | RG41 5RG | BK108161 | Freehold | Flat | 2 | MV-T | £85,308 | £155,203 |
| 66982 | F3, Siena House, 4 St Catherines Close | Berkshire | Wokingham | RG41 5RG | BK108161 | Freehold | Flat | 2 | MV-T | £85,308 | £155,203 |
| 66983 | F4, Siena House, 4 St Catherines Close | Berkshire | Wokingham | RG41 5RG | BK108161 | Freehold | Flat | 1 | MV-T | £73,287 | £133,332 |
| 66984 | F5, Siena House, 4 St Catherines Close | Berkshire | Wokingham | RG41 5RG | BK108161 | Freehold | Flat | 2 | MV-T | £85,341 | £155,264 |
| 66985 | F6, Siena House, 4 St Catherines Close | Berkshire | Wokingham | RG41 5RG | BK108161 | Freehold | Flat | 2 | MV-T | £130,927 | £174,272 |
| 66986 | | | 0 | RG41 5RG | | | Flat | 2 | MV-T | £85,311 | £174,272 £155,208 |
| | F7, Siena House, 4 St Catherines Close | Berkshire | Wokingham | | BK108161 | Freehold | | 2 | | | |
| 66987 | F8, Siena House, 4 St Catherines Close | Berkshire | Wokingham | RG41 5RG | BK108161 | Freehold | Flat | | MV-T | £85,311 | £155,208 |
| 66988 | F9, Siena House, 4 St Catherines Close | Berkshire | Wokingham | RG41 5RG | BK108161 | Freehold | Flat | 1 | MV-T | £73,280 | £133,321 |
| 66989 | F10, Siena House, 4 St Catherines Close | Berkshire | Wokingham | RG41 5RG | BK108161 | Freehold | Flat | 1 | MV-T | £73,280 | £133,321 |
| 67056 | 64, Russet Close, Wellington | Somerset | Taunton Deane | TA21 9BJ | ST288310 | Freehold | House | 3 | EUV-SH | £88,100 | |
| 67057 | 66, Russet Close, Wellington | Somerset | Taunton Deane | TA21 9BJ | ST288310 | Freehold | House | 2 | EUV-SH | £62,300 | |
| 67058 | 68, Russet Close, Wellington | Somerset | Taunton Deane | TA21 9BJ | ST288310 | Freehold | House | 2 | EUV-SH | £77,400 | |
| 67059 | 80, Russet Close, Wellington | Somerset | Taunton Deane | TA21 9BJ | ST290325 | Freehold | House | 3 | EUV-SH | £88,100 | |
| 67060 | 82, Russet Close, Wellington | Somerset | Taunton Deane | TA21 9BJ | ST290325 | Freehold | House | 3 | EUV-SH | £88,100 | |
| 67061 | 84, Russet Close, Wellington | Somerset | Taunton Deane | TA21 9BJ | ST290325 | Freehold | House | 3 | EUV-SH | £88,100 | |
| 67062 | 86, Russet Close, Wellington | Somerset | Taunton Deane | TA21 9BJ | ST290325 | Freehold | House | 2 | EUV-SH | £62,300 | |
| 67063 | 88, Russet Close, Wellington | Somerset | Taunton Deane | TA21 9BJ | ST290325 | Freehold | House | 3 | EUV-SH | £88,100 | |
| 67064 | 98, Russet Close, Wellington | Somerset | Taunton Deane | TA21 9BJ | ST290885 | Freehold | House | 3 | EUV-SH | £85,700 | |
| 67065 | 100, Russet Close, Wellington | Somerset | Taunton Deane | TA21 9BJ | ST290885 | Freehold | House | 2 | EUV-SH | £62,300 | |
| 67066 | 102, Russet Close, Wellington | Somerset | Taunton Deane | TA21 9BJ | ST290885 | Freehold | House | 3 | EUV-SH | £88,100 | |
| 67083 | 6, Mundy Close, Burghfield Common | Berkshire | West Berkshire | RG30 3DQ | BK438296 | Freehold | Flat | 2 | EUV-SH | £70,422 | |
| 67084 | 7, Mundy Close, Burghfield Common | Berkshire | West Berkshire | RG30 3DQ | BK438296 | Freehold | Flat | 2 | EUV-SH | £70,675 | |
| 67085 | 8, Mundy Close, Burghfield Common | Berkshire | West Berkshire | RG30 3DQ | BK438296 | Freehold | House | 2 | EUV-SH | £81,159 | |
| 67086 | 9, Mundy Close, Burghfield Common | Berkshire | West Berkshire | RG30 3DQ | BK438296 | Freehold | House | 2 | EUV-SH | £78,746 | |
| 67087 | 10, Mundy Close, Burghfield Common | Berkshire | West Berkshire | RG30 3DQ | BK438296 | Freehold | House | 2 | EUV-SH | £81,159 | |
| 67234 | 1, Pride Court, Edinburgh Road | Berkshire | Reading | RG30 2UZ | BK339249 | Freehold | Flat | 1 | EUV-SH | £54,021 | |
| 67235 | 2, Pride Court, Edinburgh Road | Berkshire | Reading | RG30 2UZ | BK339249 | Freehold | Flat | 1 | EUV-SH | £54,021 | |
| 67236 | 3, Pride Court, Edinburgh Road | Berkshire | Reading | RG30 2UZ | BK339249 | Freehold | Flat | 1 | EUV-SH | £54,021 | |
| 67237 | 4, Pride Court, Edinburgh Road | Berkshire | Reading | RG30 2UZ | BK339249 | Freehold | Flat | 1 | EUV-SH | £64,899 | |
| 67238 | 5, Pride Court, Edinburgh Road | Berkshire | Reading | RG30 2UZ | BK339249 | Freehold | Flat | 1 | EUV-SH | £54,021 | |
| 67239 | 6, Pride Court, Edinburgh Road | Berkshire | Reading | RG30 2UZ | BK339249 | Freehold | Flat | 1 | EUV-SH | £64,812 | |
| 67262 | F1, 68 Barkham Road, Wokingham | Berkshire | Wokingham | RG41 2RD | BK320122 | Leasehold | Flat | 1 | EUV-SH | £56,416 | |
| 67263 | F2, 68 Barkham Road, Wokingham | Berkshire | Wokingham | RG41 2RD | BK320122 | Leasehold | Flat | 1 | EUV-SH | £56,416 | |
| 67264 | F3, 68 Barkham Road, Wokingham | Berkshire | Wokingham | RG41 2RD | BK320122 | Leasehold | Flat | 0 | EUV-SH | £56,411 | |
| 67265 | F4, 68 Barkham Road, Wokingham | Berkshire | Wokingham | RG41 2RD | BK320122 | Leasehold | Flat | 1 | EUV-SH | £56,416 | |
| 67266 | F5, 68 Barkham Road, Wokingham | Berkshire | Wokingham | RG41 2RD | BK320122 | Leasehold | Flat | 1 | EUV-SH | £56,416 | |
| 67267 | F6, 68 Barkham Road, Wokingham | Berkshire | Wokingham | RG41 2RD | BK320122 | Leasehold | Flat | 1 | EUV-SH | £56,416 | |
| 67268 | F7. 68 Barkham Road. Wokingham | Berkshire | Wokingham | RG41 2RD | BK320122 | Leasehold | Flat | 1 | EUV-SH | £56.362 | |
| 67270 | 70, Barkham Road, Wokingham | Berkshire | Wokingham | RG41 2RD | BK320122 | Leasehold | Flat | 1 | EUV-SH | £53,699 | |
| 67299 | 33, Pear Tree Way, Wellington | Somerset | Taunton Deane | TA21 9AB | ST288928 | Freehold | House | 3 | EUV-SH | £90,000 | |
| 67300 | 35, Pear Tree Way, Wellington | Somerset | Taunton Deane | TA21 9AB | ST288928 | Freehold | House | 3 | EUV-SH | £71,200 | |
| 67301 | 48, Pear Tree Way, Wellington | Somerset | Taunton Deane | TA21 9AB | ST288928 | Freehold | House | 3 | EUV-SH | £97,500 | |
| 67338 | 75, Shutewater Orchard, Bishops Hull | Somerset | Taunton Deane | TA1 5FA | ST298827 | Freehold | House | 2 | EUV-SH | £78,800 | |
| 67339 | 77, Shutewater Orchard, Bishops Hull | Somerset | Taunton Deane | TA1 5FA | ST298792 | Freehold | House | 2 | EUV-SH | £78,800 | |
| 67340 | 79, Shutewater Orchard, Bishops Hull | Somerset | Taunton Deane | TA1 5FA | ST298792 ST298791 | Freehold | House | 2 | EUV-SH EUV-SH | £78,800 £89,300 | |
| 67341 | 81, Shutewater Orchard, Bishops Hull | Somerset | Taunton Deane | TA1 5FA | ST298791 ST298790 | Freehold | House | 3 | EUV-SH EUV-SH | £89,300 £90,600 | |
| 67342 | 83, Shutewater Orchard, Bishops Hull | Somerset | Taunton Deane | TA1 5FA | ST298790 ST298789 | Freehold | House | 3 | EUV-SH EUV-SH | £90,600 | |
| 07342 | os, shutewater Ortifatu, bishops null | Jonnerser | raunton Deafle | TAT 2LA | 31230/03 | Fleeholu | nouse | 5 | EUV-SH | 190,000 | |
| | | | | | | | | | | | |

| JLL |
|---------------------------------------|
| Sovereign Housing Association Limited |
| Sovereign Housing Capital Plc |
| 31 October 2019 |
| |

| | | | | | | | | Bedroom | Basis of | | |
|----------------------|--|-----------------------|--------------------|----------------------|----------------------|------------------------|------------|---------|------------------|----------|------|
| New ActiveH Asset ID | Address | County | Local Authority | Postcode | Title Number | Freehold or Leasehold? | Asset Type | Numbers | Valuation | EUV-SH | MV-T |
| 67343 | 95, Shutewater Orchard, Bishops Hull | Somerset | Taunton Deane | TA1 5FA | ST299737 | Freehold | House | 3 | EUV-SH | £90,600 | |
| 67344 | 97, Shutewater Orchard, Bishops Hull | Somerset | Taunton Deane | TA1 5FA | ST299736 | Freehold | House | 3 | EUV-SH | £90,600 | |
| 67345 | 105, Shutewater Orchard, Bishops Hull | Somerset | Taunton Deane | TA1 5FA | ST309248 | Freehold | House | 2 | EUV-SH | £30,200 | |
| 67346 | 52, Quartly Drive, Bishops Hull | Somerset | Taunton Deane | TA1 5BF | ST295905 | Freehold | House | 3 | EUV-SH | £103,500 | |
| 67347 | 54, Quartly Drive, Bishops Hull | Somerset | Taunton Deane | TA1 5BF | ST298828 | Freehold | House | 2 | EUV-SH | £78,800 | |
| 67348 | 56, Quartly Drive, Bishops Hull | Somerset | Taunton Deane | TA1 5BF | ST298829 | Freehold | House | 2 | EUV-SH | £78,800 | |
| 67349 | 73, Quartly Drive, Bishops Hull | Somerset | Taunton Deane | TA1 5BF | ST308855 | Freehold | House | 2 | EUV-SH | £50,200 | |
| 67350 | 75, Quartly Drive, Bishops Hull | Somerset | Taunton Deane | TA1 5BF | ST308406 | Freehold | House | 2 | EUV-SH | £78.100 | |
| 67382 | 40, Wylington Road, Frampton Cotterell | South Gloucestershire | South Gloucester | BS36 2FN | GR371728 | Freehold | Flat | 2 | EUV-SH | £72,561 | |
| 67383 | 42, Wylington Road, Frampton Cotterell | South Gloucestershire | South Gloucester | BS36 2FN | GR371728 | Freehold | Flat | 2 | EUV-SH | £72,561 | |
| 67384 | 44, Wylington Road, Frampton Cotterell | South Gloucestershire | South Gloucester | BS36 2FN | GR371728 | Freehold | Flat | 2 | EUV-SH | £72,389 | |
| 67385 | 46, Wylington Road, Frampton Cotterell | South Gloucestershire | South Gloucester | BS36 2FN | GR371728 | Freehold | Flat | 2 | EUV-SH | £72,389 | |
| 67386 | 48, Wylington Road, Frampton Cotterell | South Gloucestershire | South Gloucester | BS36 2FN | GR371728 | Freehold | Flat | 2 | EUV-SH | £72,561 | |
| 67387 | 50, Wylington Road, Frampton Cotterell | South Gloucestershire | South Gloucester | BS36 2FN | GR371728 | Freehold | Flat | 2 | EUV-SH | £72,561 | |
| 67519 | 4, Coppers Road, Quakers Walk | Wiltshire | Wiltshire | SN10 2FL | WT291646 | Freehold | House | 3 | EUV-SH | £84,495 | |
| 67520 | 23, Coppers Road, Quakers Walk | Wiltshire | Wiltshire | SN10 2FL | WT291646 | Freehold | House | 4 | EUV-SH | £93,710 | |
| 67521 | 25, Coppers Road, Quakers Walk | Wiltshire | Wiltshire | SN10 2FL | WT291646 | Freehold | House | 4 | EUV-SH | £93,710 | |
| 67522 | 20, Palmer Road, Quakers Walk | Wiltshire | Wiltshire | SN10 2FL SN10 2FJ | WT291646 | Freehold | House | 4 | EUV-SH | £84,501 | |
| 67523 | | | Wiltshire | SN10 2FJ | WT291646 WT291646 | Freehold | | 3 | EUV-SH EUV-SH | £84,089 | |
| | 22, Palmer Road, Quakers Walk | Wiltshire | | | | | House | 3 | | | |
| 67524 | 30, Palmer Road, Quakers Walk | Wiltshire | Wiltshire | SN10 2FJ | WT291646 | Freehold | House | | EUV-SH | £86,378 | |
| 67525 | 32, Palmer Road, Quakers Walk | Wiltshire | Wiltshire | SN10 2FJ | WT291646 | Freehold | House | 3 | EUV-SH | £86,378 | |
| 67526 | 34, Palmer Road, Quakers Walk | Wiltshire | Wiltshire | SN10 2FJ | WT291646 | Freehold | House | 3 3 | EUV-SH | £86,378 | |
| 67869 | 3, Portland Street, Staple Hill | Bristol | South Gloucester | BS16 4PT | GR29477 | Freehold | House | | EUV-SH | £79,132 | |
| 67870 | 5, Portland Street, Staple Hill | Bristol | South Gloucester | BS16 4PT | GR29477 | Freehold | House | 3 | EUV-SH | £79,132 | |
| 67871 | 7, Portland Street, Staple Hill | Bristol | South Gloucester | BS16 4PT | GR29477 | Freehold | House | 4 | EUV-SH | £86,208 | |
| 67872 | 9, Portland Street, Staple Hill | Bristol | South Gloucester | BS16 4PT | GR29477 | Freehold | House | 2 | EUV-SH | £69,792 | |
| 67873 | 11, Portland Street, Staple Hill | Bristol | South Gloucester | BS16 4PT | GR29477 | Freehold | House | 2 | EUV-SH | £69,792 | |
| 67874 | 15, Portland Street, Staple Hill | Bristol | South Gloucester | BS16 4PT | GR29477 | Freehold | House | 2 | EUV-SH | £70,642 | |
| 67875 | 17, Portland Street, Staple Hill | Bristol | South Gloucester | BS16 4PT | GR29477 | Freehold | House | 2 | EUV-SH | £69,792 | |
| 67876 | 19, Portland Street, Staple Hill | Bristol | South Gloucester | BS16 4PT | GR29477 | Freehold | House | 2 | EUV-SH | £69,792 | |
| 67877 | 3A, Portland Street, Staple Hill | Bristol | South Gloucester | BS16 4PT | GR29477 | Freehold | House | 3 | EUV-SH | £79,132 | |
| 67878 | 11A, Portland Street, Staple Hill | Bristol | South Gloucester | BS16 4PT | GR29477 | Freehold | House | 2 | EUV-SH | £69,792 | |
| 67879 | 19A, Portland Street, Staple Hill | Bristol | South Gloucester | BS16 4PT | GR29477 | Freehold | House | 2 | EUV-SH | £69,792 | |
| 67880 | 19B, Portland Street, Staple Hill | Bristol | South Gloucester | BS16 4PT | GR29477 | Freehold | House | 2 | EUV-SH | £69,792 | |
| 67881 | 1, Phoenix Grove, Staple Hill | Bristol | South Gloucester | BS16 4DS | GR29477 | Freehold | Flat | 2 | EUV-SH | £64,576 | |
| 67882 | 2, Phoenix Grove, Staple Hill | Bristol | South Gloucester | BS16 4DS | GR29477 | Freehold | Flat | 1 | EUV-SH | £57,150 | |
| 67883 | 3, Phoenix Grove, Staple Hill | Bristol | South Gloucester | BS16 4DS | GR29477 | Freehold | Flat | 2 | EUV-SH | £64,250 | |
| 67884 | 4, Phoenix Grove, Staple Hill | Bristol | South Gloucester | BS16 4DS | GR29477 | Freehold | Flat | 1 | EUV-SH | £57,150 | |
| 67885 | 5, Phoenix Grove, Staple Hill | Bristol | South Gloucester | BS16 4DS | GR29477 | Freehold | Flat | 2 | EUV-SH | £64,259 | |
| 67886 | 6, Phoenix Grove, Staple Hill | Bristol | South Gloucester | BS16 4DS | GR29477 | Freehold | Flat | 1 | EUV-SH | £57,150 | |
| 67887 | 7, Phoenix Grove, Staple Hill | Bristol | South Gloucester | BS16 4DS | GR29477 | Freehold | House | 4 | EUV-SH | £86,208 | |
| 67888 | 8, Phoenix Grove, Staple Hill | Bristol | South Gloucester | BS16 4DS | GR29477 | Freehold | House | 4 | EUV-SH | £90,741 | |
| 67889 | 9, Phoenix Grove, Staple Hill | Bristol | South Gloucester | BS16 4DS | GR29477 | Freehold | House | 4 | EUV-SH | £86,208 | |
| 67890 | 10, Phoenix Grove, Staple Hill | Bristol | South Gloucester | BS16 4DS | GR29477 | Freehold | House | 4 | EUV-SH | £86,208 | |
| 67891 | 11, Phoenix Grove, Staple Hill | Bristol | South Gloucester | BS16 4DS | GR29477 | Freehold | House | 2 | EUV-SH | £69,792 | |
| 67892 | 12, Phoenix Grove, Staple Hill | Bristol | South Gloucester | BS16 4DS | GR29477 | Freehold | House | 2 | EUV-SH | £69,792 | |
| 67893 | 14, Phoenix Grove, Staple Hill | Bristol | South Gloucester | BS16 4DS | GR29477 | Freehold | House | 3 | EUV-SH | £79,132 | |
| 67894 | 15, Phoenix Grove, Staple Hill | Bristol | South Gloucester | BS16 4DS | GR29477 | Freehold | House | 3 | EUV-SH | £79,132 | |
| 67895 | 16, Phoenix Grove, Staple Hill | Bristol | South Gloucester | BS16 4DS | GR29477 | Freehold | House | 3 | EUV-SH | £79,132 | |
| 67896 | 17, Phoenix Grove, Staple Hill | Bristol | South Gloucester | BS16 4DS | GR29477 | Freehold | House | 3 | EUV-SH | £79,132 | |
| 67897 | 18, Phoenix Grove, Staple Hill | Bristol | South Gloucester | BS16 4DS | GR29477 | Freehold | House | 4 | EUV-SH | £84,116 | |
| 67898 | 19, Phoenix Grove, Staple Hill | Bristol | South Gloucester | BS16 4DS | GR29477 | Freehold | House | 4 | EUV-SH | £84,116 | |
| 67902 | 2, Pigeon Field, Paulton | Bristol | Bath & Ne Somerset | BS39 7AL | ST296783 | Freehold | Flat | 2 | EUV-SH | £34,800 | |
| 67903 | 4, Pigeon Field, Paulton | Bristol | Bath & Ne Somerset | BS39 7AL | ST296783 | Freehold | Flat | 2 | EUV-SH | £34,800 | |
| 67906 | 1, Shoe Lane, Paulton | Bristol | Bath & Ne Somerset | BS39 7AN | ST296783 | Freehold | Flat | 2 | EUV-SH | £61,578 | |
| 67907 | 3, Shoe Lane, Paulton | Bristol | Bath & Ne Somerset | BS39 7AN | ST296783 | Freehold | Flat | 2 | EUV-SH | £61,578 | |
| 67908 | 5, Shoe Lane, Paulton | Bristol | Bath & Ne Somerset | BS39 7AN | ST296783 | Freehold | Flat | 2 | EUV-SH | £61,578 | |
| 67909 | 7, Shoe Lane, Paulton | Bristol | Bath & Ne Somerset | BS39 7AN | ST296783 | Freehold | Flat | 2 | EUV-SH | £61,578 | |
| | , | | | | | | | - | | | |

| JLL |
|---------------------------------------|
| Sovereign Housing Association Limited |
| Sovereign Housing Capital Plc |
| 31 October 2019 |
| |

| | | | | | | | | Bedroom | Basis of | | |
|----------------------|--|-----------|--|----------------------|----------------------|------------------------|------------|---------|------------------|--------------------|----------------------|
| New ActiveH Asset ID | Address | County | Local Authority | Postcode | Title Number | Freehold or Leasehold? | Asset Type | Numbers | Valuation | EUV-SH | MV-T |
| 67910 | 9, Shoe Lane, Paulton | Bristol | Bath & Ne Somerset | BS39 7AN | ST296783 | Freehold | Flat | 2 | EUV-SH | £61,578 | |
| 67911 | 11, Shoe Lane, Paulton | Bristol | Bath & Ne Somerset | BS39 7AN | ST296783 | Freehold | Flat | 2 | EUV-SH | £61,578 | |
| 67912 | 15, Shoe Lane, Paulton | Bristol | Bath & Ne Somerset | BS39 7AN | ST296783 | Freehold | Flat | 2 | EUV-SH | £61,578 | |
| 67913 | 17, Shoe Lane, Paulton | Bristol | Bath & Ne Somerset | BS39 7AN | ST296783 | Freehold | Flat | 2 | EUV-SH | £61,578 | |
| 67914 | 19, Shoe Lane, Paulton | Bristol | Bath & Ne Somerset | BS39 7AN | ST296783 | Freehold | Flat | 2 | EUV-SH | £61,578 | |
| 67915 | 21, Shoe Lane, Paulton | Bristol | Bath & Ne Somerset | BS39 7AN | ST296783 | Freehold | House | 3 | EUV-SH | £57,600 | |
| 67916 | 23, Shoe Lane, Paulton | Bristol | Bath & Ne Somerset | BS39 7AN | ST296783 | Freehold | House | 3 | EUV-SH | £57,600 | |
| 67917 | 25, Shoe Lane, Paulton | Bristol | Bath & Ne Somerset | BS39 7AN | ST296783 | Freehold | House | 2 | EUV-SH | £48,000 | |
| 67918 | 27, Shoe Lane, Paulton | Bristol | Bath & Ne Somerset | BS39 7AN | ST296783 | Freehold | House | 2 | EUV-SH | £48,000 | |
| 67919 | 29, Shoe Lane, Paulton | Bristol | Bath & Ne Somerset | BS39 7AN | ST296783 | Freehold | House | 3 | EUV-SH | £57,600 | |
| 67923 | 1, Twelve Acres Close, Paulton | Bristol | Bath & Ne Somerset | BS39 7AL | ST296783 | Freehold | Flat | 2 | EUV-SH | £29,000 | |
| 67924 | 14, Twelve Acres Close, Paulton | Bristol | Bath & Ne Somerset | BS39 7AP | ST306919 | Freehold | House | 3 | MV-T | £81,116 | £147,577 |
| 67925 | 16, Twelve Acres Close, Paulton | Bristol | Bath & Ne Somerset | BS39 7AP | ST306919 | Freehold | House | 3 | MV-T | £81,116 | £147,577 |
| 67926 | 18, Twelve Acres Close, Paulton | Bristol | Bath & Ne Somerset | BS39 7AP | ST306919 | Freehold | House | 2 | EUV-SH | £48,000 | 1147,577 |
| 67927 | 20, Twelve Acres Close, Paulton | Bristol | | BS39 7AP | ST306919 | Freehold | House | 2 | EUV-SH | £48,000 | |
| 67928 | 22, Twelve Acres Close, Paulton 22, Twelve Acres Close, Paulton | Bristol | Bath & Ne Somerset Bath & Ne Somerset | BS39 7AP BS39 7AP | ST306919 ST306919 | Freehold | House | 2 | EUV-SH EUV-SH | £48,000 | |
| | | | | | | | | 2 | MV-T | | £147,577 |
| 67929 | 31, Twelve Acres Close, Paulton | Bristol | Bath & Ne Somerset | BS39 7AP | ST306919 | Freehold | House | | | £81,116 | |
| 67930 | 33, Twelve Acres Close, Paulton | Bristol | Bath & Ne Somerset | BS39 7AP | ST306919 | Freehold | House | 3 | MV-T | £81,116 | £147,577 |
| 67931 | 35, Twelve Acres Close, Paulton | Bristol | Bath & Ne Somerset | BS39 7AP | ST306919 | Freehold | Flat | 2 | MV-T | £61,823 | £99,255 |
| 67932 | 37, Twelve Acres Close, Paulton | Bristol | Bath & Ne Somerset | BS39 7AP | ST306919 | Freehold | Flat | 2 | MV-T | £61,823 | £99,255 |
| 67933 | 39, Twelve Acres Close, Paulton | Bristol | Bath & Ne Somerset | BS39 7AP | ST306919 | Freehold | Flat | 2 | MV-T | £61,823 | £99,255 |
| 67934 | 41, Twelve Acres Close, Paulton | Bristol | Bath & Ne Somerset | BS39 7AP | ST306919 | Freehold | Flat | 2 | MV-T | £61,823 | £99,255 |
| 67935 | 43, Twelve Acres Close, Paulton | Bristol | Bath & Ne Somerset | BS39 7AP | ST306919 | Freehold | Flat | 2 | MV-T | £61,823 | £99,255 |
| 67936 | 45, Twelve Acres Close, Paulton | Bristol | Bath & Ne Somerset | BS39 7AP | ST306919 | Freehold | Flat | 2 | MV-T | £61,823 | £99,255 |
| 68078 | 6, Abbey View Road, Swindon | Wiltshire | Swindon | SN25 3DN | WT53918 | Freehold | House | 3 | MV-T | £74,251 | £119,790 |
| 68127 | 1, Bank Row, Church Street | Wiltshire | Wiltshire | SN11 0SG | WT129138 | Freehold | House | 2 | MV-T | £64,259 | £116,908 |
| 68128 | 2, Bank Row, Church Street | Wiltshire | Wiltshire | SN11 0SG | WT129138 | Freehold | House | 2 | MV-T | £64,252 | £116,896 |
| 68129 | 3, Bank Row, Church Street | Wiltshire | Wiltshire | SN11 0SG | WT129138 | Freehold | House | 2 | MV-T | £64,252 | £116,896 |
| 68130 | 4, Bank Row, Church Street | Wiltshire | Wiltshire | SN11 0SG | WT129138 | Freehold | House | 3 | MV-T | £72,149 | £131,263 |
| 68131 | 5, Bank Row, Church Street | Wiltshire | Wiltshire | SN11 0SG | WT129138 | Freehold | House | 3 | MV-T | £72,150 | £131,265 |
| 68132 | 9, Bank Row, Church Street | Wiltshire | Wiltshire | SN11 0SG | WT146804 | Leasehold | Flat | 2 | MV-T | £61,225 | £102,677 |
| 68133 | 10, Bank Row, Church Street | Wiltshire | Wiltshire | SN11 0SG | WT146804 | Leasehold | Flat | 2 | MV-T | £63,955 | £102,677 |
| 68134 | 11, Bank Row, Church Street | Wiltshire | Wiltshire | SN11 0SG | WT146804 | Leasehold | Flat | 2 | MV-T | £61,225 | £102,677 |
| 68135 | 12, Bank Row, Church Street | Wiltshire | Wiltshire | SN11 0SG | WT146804 | Leasehold | Flat | 2 | MV-T | £58,145 | £102,677 |
| 68136 | 14, Bank Row, Church Street | Wiltshire | Wiltshire | SN11 0SG | WT146804 | Leasehold | Flat | 2 | MV-T | £61,220 | £102,677 |
| 68137 | 15, Bank Row, Church Street | Wiltshire | Wiltshire | SN11 0SG | WT146804 | Leasehold | Flat | 2 | MV-T | £61,226 | £102,677 |
| 68138 | 16, Bank Row, Church Street | Wiltshire | Wiltshire | SN11 0SG | WT146804 | Leasehold | Flat | 2 | MV-T | £61,232 | £102,677 |
| 68139 | 17, Bank Row, Church Street | Wiltshire | Wiltshire | SN11 0SG | WT146804 | Leasehold | Flat | 2 | MV-T | £60,939 | £102,677 |
| 68148 | 1, Birds Marsh View, Chippenham | Wiltshire | Wiltshire | SN15 1TH | WT112818 | Freehold | Flat | 2 | EUV-SH | £57,331 | |
| 68149 | 2, Birds Marsh View, Chippenham | Wiltshire | Wiltshire | SN15 1TH | WT112818 | Freehold | Flat | 2 | EUV-SH | £57,331 | |
| 68150 | 3, Birds Marsh View, Chippenham | Wiltshire | Wiltshire | SN15 1TH | WT112818 | Freehold | Flat | 2 | EUV-SH | £57,331 | |
| 68151 | 4, Birds Marsh View, Chippenham | Wiltshire | Wiltshire | SN15 1TH | WT112818 | Freehold | Flat | 2 | EUV-SH | £57,331 | |
| 68152 | 5, Birds Marsh View, Chippenham | Wiltshire | Wiltshire | SN15 1TH | WT112818 | Freehold | House | 2 | EUV-SH | £68,884 | |
| 68153 | 6, Birds Marsh View, Chippenham | Wiltshire | Wiltshire | SN15 1TH | WT112818 | Freehold | House | 2 | EUV-SH | £68,884 | |
| 68154 | 7, Birds Marsh View, Chippenham | Wiltshire | Wiltshire | SN15 1TH | WT112818 | Freehold | House | 2 | EUV-SH | £68,884 | |
| 68155 | 8, Birds Marsh View, Chippenham | Wiltshire | Wiltshire | SN15 1TH | WT112818 | Freehold | House | 2 | EUV-SH | £71,045 | |
| 68156 | 9, Birds Marsh View, Chippenham | Wiltshire | Wiltshire | SN15 1TH | WT112818 | Freehold | House | 2 | EUV-SH | £71,052 | |
| 68201 | 7, Carnegie Mews, New Road | Wiltshire | Wiltshire | SN15 111 | WT129138 | Freehold | House | 3 | MV-T | £72,149 | £131,263 |
| 68202 | 8, Carnegie Mews, New Road | Wiltshire | Wiltshire | SN11 0SQ SN11 0SQ | WT129138 WT129138 | Freehold | House | 3 | MV-T | £72,149 £72,149 | £131,263 £131,263 |
| 68203 | 9, Carnegie Mews, New Road | Wiltshire | Wiltshire | SN11 05Q SN11 05Q | WT129138 WT129138 | Freehold | House | 2 | MV-T | £64,252 | £116,896 |
| 68203 | | Wiltshire | Wiltshire | | WT129138 WT129138 | Freehold | House | 2 | MV-T | £72,149 | |
| | 10, Carnegie Mews, New Road | | | SN11 0SQ | | | | | | | £131,263 |
| 68205 | 11, Carnegie Mews, New Road | Wiltshire | Wiltshire | SN11 OSQ | WT129138 | Freehold | House | 3 | MV-T | £72,149 | £131,263 |
| 68206 | 12, Carnegie Mews, New Road | Wiltshire | Wiltshire | SN11 0SQ | WT129138 | Freehold | House | 2 | MV-T | £64,252 | £116,896 |
| 68207 | 14, Carnegie Mews, New Road | Wiltshire | Wiltshire | SN11 0SQ | WT129138 | Freehold | House | 3 | MV-T | £68,724 | £125,031 |
| 68208 | 15, Carnegie Mews, New Road | Wiltshire | Wiltshire | SN11 0SQ | WT129138 | Freehold | House | 4 | MV-T | £80,447 | £146,359 |
| 68209 | 16, Carnegie Mews, New Road | Wiltshire | Wiltshire | SN11 OSQ | WT129138 | Freehold | House | 3 | MV-T | £71,816 | £130,657 |
| 68210 | 7, Charfield Close, Park South | Wiltshire | Swindon | SN3 2JD | WT48178 | Freehold | House | 3 | MV-T | £71,670 | £119,790 |
| 68270 | 28, Drakes Way, Walcot | Wiltshire | Swindon | SN3 3EF | WT19039 | Freehold | House | 3 | MV-T | £71,678 | £119,790 |
| | | | | | | | | | | | |

| JLL |
|---------------------------------------|
| Sovereign Housing Association Limited |
| Sovereign Housing Capital Plc |
| 31 October 2019 |
| |

| | | | | | | | | Bedroom | Basis of | | |
|----------------------|--|-----------|-----------------|-----------|--------------|------------------------|------------|---------|-----------|--------------------|----------|
| New ActiveH Asset ID | Address | County | Local Authority | Postcode | Title Number | Freehold or Leasehold? | Asset Type | Numbers | Valuation | EUV-SH | MV-T |
| 68322 | 2, Hertford Close, Walcot | Wiltshire | Swindon | SN3 3AU | WT41535 | Freehold | House | 3 | MV-T | £71,677 | £119,790 |
| 68323 | 34, Hewlett Close, Pewsham | Wiltshire | Wiltshire | SN15 3TL | WT48896 | Freehold | House | 2 | MV-T | £62,649 | £113,979 |
| 68332 | 1, Hill Green, Greenway Lane | Wiltshire | Wiltshire | SN15 1FE | WT155548 | Freehold | Flat | 2 | MV-T | £57,560 | £92,409 |
| 68333 | 2, Hill Green, Greenway Lane | Wiltshire | Wiltshire | SN15 1FE | WT155548 | Freehold | Flat | 2 | MV-T | £57,560 | £92,409 |
| 68334 | 3, Hill Green, Greenway Lane | Wiltshire | Wiltshire | SN15 1FE | WT155548 | Freehold | Flat | 1 | MV-T | £53,296 | £85,564 |
| 68335 | 4, Hill Green, Greenway Lane | Wiltshire | Wiltshire | SN15 1FE | WT155548 | Freehold | Flat | 2 | MV-T | £57,560 | £92,409 |
| 68336 | 5, Hill Green, Greenway Lane | Wiltshire | Wiltshire | SN15 1FE | WT155548 | Freehold | Flat | 2 | MV-T | £57,560 | £92,409 |
| 68337 | 6, Hill Green, Greenway Lane | Wiltshire | Wiltshire | SN15 1FE | WT155548 | Freehold | Flat | 2 | MV-T | £57,560 | £92,409 |
| 68338 | 7, Hill Green, Greenway Lane | Wiltshire | Wiltshire | SN15 1FE | WT155548 | Freehold | Flat | 2 | MV-T | £57,560 | £92,409 |
| 68339 | 8, Hill Green, Greenway Lane | Wiltshire | Wiltshire | SN15 1FE | WT155548 | Freehold | Flat | 2 | MV-T | £57,560 | £92,409 |
| 68340 | 9, Hill Green, Greenway Lane | Wiltshire | Wiltshire | SN15 1FE | WT155548 | Freehold | Flat | 2 | MV-T | £57,560 | £92,409 |
| 68342 | 10, Hill Green, Greenway Lane | Wiltshire | Wiltshire | SN15 1FE | WT155548 | Freehold | Flat | 2 | MV-T | £52,702 | £92,409 |
| 68343 | 21, Hill Rise, Chippenham | Wiltshire | Wiltshire | SN15 1AT | WT112818 | Freehold | House | 3 | EUV-SH | £79,874 | |
| 68344 | 23, Hill Rise, Chippenham | Wiltshire | Wiltshire | SN15 1AU | WT112818 | Freehold | House | 3 | EUV-SH | £79,874 | |
| 68345 | 25, Hill Rise, Chippenham | Wiltshire | Wiltshire | SN15 1AT | WT112818 | Freehold | Flat | 2 | EUV-SH | £57,331 | |
| 68346 | 27, Hill Rise, Chippenham | Wiltshire | Wiltshire | SN15 1AU | WT112818 | Freehold | House | 3 | EUV-SH | £79,874 | |
| 68347 | 29, Hill Rise, Chippenham | Wiltshire | Wiltshire | SN15 1AU | WT112818 | Freehold | House | 3 | EUV-SH | £79,874 | |
| 68348 | 31, Hill Rise, Chippenham | Wiltshire | Wiltshire | SN15 1AU | WT112818 | Freehold | House | 3 | EUV-SH | £79.874 | |
| 68349 | 33, Hill Rise, Chippenham | Wiltshire | Wiltshire | SN15 1AU | WT112818 | Freehold | Flat | 2 | EUV-SH | £57,331 | |
| 68350 | 35, Hill Rise, Chippenham | Wiltshire | Wiltshire | SN15 1AU | WT112818 | Freehold | House | 3 | EUV-SH | £79,874 | |
| 68351 | 21A, Hill Rise, Chippenham | Wiltshire | Wiltshire | SN15 1AT | WT112818 | Freehold | House | 3 | EUV-SH | £79,874 | |
| 68352 | 23A, Hill Rise, Chippenham | Wiltshire | Wiltshire | SN15 1AU | WT112818 | Freehold | Flat | 2 | EUV-SH | £57,331 | |
| 68353 | 25A, Hill Rise, Chippenham | Wiltshire | Wiltshire | SN15 1AU | WT112818 | Freehold | House | 3 | EUV-SH | £79,874 | |
| 68354 | 27A, Hill Rise, Chippenham | Wiltshire | Wiltshire | SN15 1AU | WT112818 | Freehold | House | 3 | EUV-SH | £79,874 | |
| 68355 | 29A, Hill Rise, Chippenham | Wiltshire | Wiltshire | SN15 1AU | WT112818 | Freehold | House | 3 | EUV-SH | £79,874 | |
| 68356 | 31A, Hill Rise, Chippenham | Wiltshire | Wiltshire | SN15 1AU | WT112818 | Freehold | Flat | 2 | EUV-SH | £57,331 | |
| 68357 | 33A, Hill Rise, Chippenham | Wiltshire | Wiltshire | SN15 1AU | WT112818 | Freehold | House | 3 | EUV-SH | £79,874 | |
| 68358 | 35A, Hill Rise, Chippenham | Wiltshire | Wiltshire | SN15 1AU | WT112818 | Freehold | House | 3 | EUV-SH | £79,874 | |
| 68406 | 14, Marshall Street, Chippenham | Wiltshire | Wiltshire | SN14 0ED | WT123322 | Freehold | House | 3 | MV-T | £70,579 | £128,406 |
| 68448 | 19, Naunton Road, Walcot | Wiltshire | Swindon | SN3 3DQ | WT39342 | Freehold | House | 3 | MV-T | £71,670 | £119,790 |
| 68453 | 7, Neville Terrace, Sutton Benger | Wiltshire | Wiltshire | SN15 4SJ | WT23386 | Freehold | House | 2 | MV-T | £65,969 | £120,018 |
| 68632 | 23, The Ridings, Kington St Michael | Wiltshire | Wiltshire | SN14 6JG | WT110789 | Freehold | House | 3 | MV-T | £74,996 | £136,443 |
| 68654 | 1, Walter Close, Tewkesbury Way | Wiltshire | Swindon | SN5 7HY | WT151635 | Leasehold | Flat | 1 | MV-T | £49,032 | £78,719 |
| 68655 | 2, Walter Close, Tewkesbury Way | Wiltshire | Swindon | SN5 7HY | WT151635 | Leasehold | Flat | 1 | MV-T | £49,032 | £78,719 |
| 68656 | 3, Walter Close, Tewkesbury Way | Wiltshire | Swindon | SN5 7HY | WT151635 | Leasehold | Flat | 1 | MV-T | £49,032 | £78,719 |
| 68657 | 4, Walter Close, Tewkesbury Way | Wiltshire | Swindon | SN5 7HY | WT151635 | Leasehold | Flat | 1 | MV-T | £49,032 | £78,719 |
| 68658 | 5, Walter Close, Tewkesbury Way | Wiltshire | Swindon | SN5 7HY | WT151635 | Leasehold | Flat | 1 | MV-T | £49,032 | £78,719 |
| 68659 | 6, Walter Close, Tewkesbury Way | Wiltshire | Swindon | SN5 7HY | WT151635 | Leasehold | Flat | 1 | MV-T | £49,032 | £78,719 |
| 68660 | 7, Walter Close, Tewkesbury Way | Wiltshire | Swindon | SN5 7HY | WT151635 | Leasehold | House | 3 | MV-T | £70,632 | £128,503 |
| 68661 | 8, Walter Close, Tewkesbury Way | Wiltshire | Swindon | SN5 7HY | WT151635 | Leasehold | House | 3 | MV-T | £75,136 | £136,697 |
| 68662 | 9, Walter Close, Tewkesbury Way | Wiltshire | Swindon | SN5 7HY | WT151635 | Leasehold | House | 3 | MV-T | £74,391 | £135,341 |
| 68671 | 10, Walter Close, Tewkesbury Way | Wiltshire | Swindon | SN5 7HY | WT151635 | Leasehold | House | 3 | MV-T | £74.391 | £135,341 |
| 68672 | 11, Walter Close, Tewkesbury Way | Wiltshire | Swindon | SN5 7HY | WT151635 | Leasehold | House | 3 | MV-T | £74,391 | £135,341 |
| 68673 | 12, Walter Close, Tewkesbury Way | Wiltshire | Swindon | SN5 7HY | WT151635 | Leasehold | House | 3 | MV-T | £74,391 | £135,341 |
| 68674 | 14, Walter Close, Tewkesbury Way | Wiltshire | Swindon | SN5 7HY | WT151635 | Leasehold | Flat | 2 | MV-T | £62,251 | £102,677 |
| 68675 | 15, Walter Close, Tewkesbury Way | Wiltshire | Swindon | SN5 7HY | WT151635 | Leasehold | Flat | 2 | MV-T | £62,250 | £102,677 |
| 68676 | 16, Walter Close, Tewkesbury Way | Wiltshire | Swindon | SN5 7HY | WT151635 | Leasehold | Flat | 2 | MV-T | £62,245 | £102,677 |
| 68677 | 17, Walter Close, Tewkesbury Way | Wiltshire | Swindon | SN5 7HY | WT151635 | Leasehold | Flat | 2 | MV-T | £62,250 | £102,677 |
| 68678 | 18, Walter Close, Tewkesbury Way | Wiltshire | Swindon | SN5 7HY | WT151635 | Leasehold | Flat | 2 | MV-T | £62,250 | £102,677 |
| 68679 | 19, Walter Close, Tewkesbury Way | Wiltshire | Swindon | SN5 7HY | WT151635 | Leasehold | Flat | 2 | MV-T | £62,250 | £102,677 |
| 68680 | 20, Walter Close, Tewkesbury Way | Wiltshire | Swindon | SN5 7HY | WT151635 | Leasehold | House | 3 | MV-T | £68,024 | £123,757 |
| 68681 | 21, Walter Close, Tewkesbury Way | Wiltshire | Swindon | SN5 7HY | WT151635 | Leasehold | House | 2 | MV-T | £64,359 | £117,089 |
| 68682 | 22, Walter Close, Tewkesbury Way | Wiltshire | Swindon | SN5 7HY | WT151635 | Leasehold | House | 2 | MV-T | £59.703 | £108,619 |
| 68683 | 23, Walter Close, Tewkesbury Way | Wiltshire | Swindon | SN5 7HY | WT151635 | Leasehold | House | 2 | MV-T | £39,703 £72,362 | £131,650 |
| 68684 | 24, Walter Close, Tewkesbury Way | Wiltshire | Swindon | SN5 7HY | WT151635 | Leasehold | House | 3 | MV-T | £72,362 | £131,650 |
| 68685 | 25, Walter Close, Tewkesbury Way | Wiltshire | Swindon | SN5 7HY | WT151635 | Leasehold | House | 2 | MV-T | £64,678 | £117,670 |
| 68686 | 26, Walter Close, Tewkesbury Way | Wiltshire | Swindon | SN5 7HY | WT151635 | Leasehold | House | 2 | MV-T | £64,678 | £117,670 |
| 68687 | 27, Walter Close, Tewkesbury Way 27, Walter Close, Tewkesbury Way | Wiltshire | Swindon | SN5 7HY | WT151635 | Leasehold | House | 2 | MV-T | £72,362 | £131,650 |
| 00007 | 27, Water close, rewicebury way | witchine | 5411001 | 5115 /111 | ***1151055 | Leasenoid | nouse | 5 | | 1,2,302 | 1131,030 |

| Valuer: | JLL |
|--------------------|---------------------------------------|
| Borrower: | Sovereign Housing Association Limited |
| Issuer: | Sovereign Housing Capital Plc |
| Date of Valuation: | 31 October 2019 |
| | |

| | | | | | | | | Bedroom | Basis of | | |
|----------------------|--|-----------|-----------------|----------|------------------|------------------------|------------|---------|-----------|--------------------|--------------------|
| New ActiveH Asset ID | Address | County | Local Authority | Postcode | Title Number | Freehold or Leasehold? | Asset Type | Numbers | Valuation | EUV-SH | MV-T |
| 68688 | 28, Walter Close, Tewkesbury Way | Wiltshire | Swindon | SN5 7HY | WT151635 | Leasehold | House | 3 | MV-T | £72,362 | £131,650 |
| 68689 | 29, Walter Close, Tewkesbury Way | Wiltshire | Swindon | SN5 7HY | WT151635 | Leasehold | House | 2 | MV-T | £64,678 | £117,670 |
| 68690 | 30, Walter Close, Tewkesbury Way | Wiltshire | Swindon | SN5 7HY | WT151635 | Leasehold | House | 3 | MV-T | £72,362 | £131,650 |
| 68691 | 31, Walter Close, Tewkesbury Way | Wiltshire | Swindon | SN5 7HY | WT151635 | Leasehold | Flat | 1 | MV-T | £49,032 | £78,719 |
| 68692 | 32, Walter Close, Tewkesbury Way | Wiltshire | Swindon | SN5 7HY | WT151635 | Leasehold | Flat | 1 | MV-T | £49,032 | £78,719 |
| 68693 | 33, Walter Close, Tewkesbury Way | Wiltshire | Swindon | SN5 7HY | WT151635 | Leasehold | Flat | 1 | MV-T | £49,032 | £78,719 |
| 68694 | 34, Walter Close, Tewkesbury Way | Wiltshire | Swindon | SN5 7HY | WT151635 | Leasehold | Flat | 1 | MV-T | £49,032 | £78,719 |
| 68695 | 35, Walter Close, Tewkesbury Way | Wiltshire | Swindon | SN5 7HY | WT151635 | Leasehold | Flat | 1 | MV-T | £49,032 | £78,719 |
| 68696 | 36, Walter Close, Tewkesbury Way | Wiltshire | Swindon | SN5 7HY | WT151635 | Leasehold | Flat | 1 | MV-T | £49,032 | £78,719 |
| 68697 | 37, Walter Close, Tewkesbury Way | Wiltshire | Swindon | SN5 7HY | WT151635 | Leasehold | House | 3 | MV-T | £72,362 | £131,650 |
| 68698 | 38, Walter Close, Tewkesbury Way | Wiltshire | Swindon | SN5 7HY | WT151635 | Leasehold | House | 2 | MV-T | £64,678 | £117,670 |
| 68699 | 39, Walter Close, Tewkesbury Way | Wiltshire | Swindon | SN5 7HY | WT151635 | Leasehold | House | 2 | MV-T | £64.678 | £117,670 |
| 68700 | 40, Walter Close, Tewkesbury Way | Wiltshire | Swindon | SN5 7HY | WT151635 | Leasehold | House | 3 | MV-T | £72,362 | £131,650 |
| 68701 | 41, Walter Close, Tewkesbury Way | Wiltshire | Swindon | SN5 7HY | WT151635 | Leasehold | Flat | 2 | MV-T | £62,250 | £102,677 |
| 68702 | 42, Walter Close, Tewkesbury Way | Wiltshire | Swindon | SN5 7HY | WT151635 | Leasehold | Flat | 2 | MV-T | £61,944 | £102,677 |
| 68703 | 43, Walter Close, Tewkesbury Way | Wiltshire | Swindon | SN5 7HY | WT151635 | Leasehold | Flat | 2 | MV-T | £60,912 | £102,677 |
| 68704 | | | | SN5 7HY | WT151635 | Leasehold | Flat | 2 | MV-T | £61,944 | £102,677 |
| | 44, Walter Close, Tewkesbury Way | Wiltshire | Swindon | | | | | | | | |
| 68705 | 45, Walter Close, Tewkesbury Way | Wiltshire | Swindon | SN5 7HY | WT151635 | Leasehold | Flat | 2 | MV-T | £62,250 | £102,677 |
| 68706 | 46, Walter Close, Tewkesbury Way | Wiltshire | Swindon | SN5 7HY | WT151635 | Leasehold | Flat | 2 | MV-T | £62,250 | £102,677 |
| 68707 | 47, Walter Close, Tewkesbury Way | Wiltshire | Swindon | SN5 7HY | WT151635 | Leasehold | House | 3 | MV-T | £72,362 | £131,650 |
| 68708 | 48, Walter Close, Tewkesbury Way | Wiltshire | Swindon | SN5 7HY | WT151635 | Leasehold | House | 2 | MV-T | £64,678 | £117,670 |
| 68709 | 49, Walter Close, Tewkesbury Way | Wiltshire | Swindon | SN5 7HY | WT151635 | Leasehold | House | 3 | MV-T | £72,362 | £131,650 |
| 68710 | 50, Walter Close, Tewkesbury Way | Wiltshire | Swindon | SN5 7HY | WT151635 | Leasehold | House | 3 | MV-T | £72,362 | £131,650 |
| 68711 | 51, Walter Close, Tewkesbury Way | Wiltshire | Swindon | SN5 7HY | WT151635 | Leasehold | House | 2 | MV-T | £64,678 | £117,670 |
| 68712 | 52, Walter Close, Tewkesbury Way | Wiltshire | Swindon | SN5 7HY | WT151635 | Leasehold | House | 2 | MV-T | £64,678 | £117,670 |
| 68713 | 53, Walter Close, Tewkesbury Way | Wiltshire | Swindon | SN5 7HY | WT151635 | Leasehold | House | 3 | MV-T | £72,362 | £131,650 |
| 68778 | 1, Windrush Road, Swindon | Wiltshire | Swindon | SN25 3BS | WT1246 | Freehold | Bungalow | 1 | MV-T | £51,164 | £82,142 |
| 68779 | 3, Windrush Road, Swindon | Wiltshire | Swindon | SN25 3BS | WT1246 | Freehold | Bungalow | 1 | MV-T | £51,164 | £82,142 |
| 68780 | 5, Windrush Road, Swindon | Wiltshire | Swindon | SN25 3BS | WT1246 | Freehold | Bungalow | 1 | MV-T | £51,164 | £82,142 |
| 68781 | 7, Windrush Road, Swindon | Wiltshire | Swindon | SN25 3BS | WT1246 | Freehold | Bungalow | 1 | MV-T | £51,164 | £82,142 |
| 68782 | 9, Windrush Road, Swindon | Wiltshire | Swindon | SN25 3BS | WT1246 | Freehold | Bungalow | 1 | MV-T | £51,164 | £82,142 |
| 68783 | 11, Windrush Road, Swindon | Wiltshire | Swindon | SN25 3BS | WT1246 | Freehold | Bungalow | 1 | MV-T | £51,164 | £82,142 |
| 68784 | 20, Windrush Road, Swindon | Wiltshire | Swindon | SN25 3BS | WT1246 | Freehold | Bungalow | 1 | MV-T | £51,164 | £82,142 |
| 68785 | 22, Windrush Road, Swindon | Wiltshire | Swindon | SN25 3BS | WT1246 | Freehold | Bungalow | 1 | MV-T | £51,164 | £82,142 |
| 68786 | 24, Windrush Road, Swindon | Wiltshire | Swindon | SN25 3BS | WT1246 | Freehold | Bungalow | 1 | MV-T | £51,164 | £82,142 |
| 68787 | 26, Windrush Road, Swindon | Wiltshire | Swindon | SN25 3BS | WT1246 | Freehold | Bungalow | 1 | MV-T | £51,164 | £82,142 |
| 68788 | 28, Windrush Road, Swindon | Wiltshire | Swindon | SN25 3BS | WT1246 | Freehold | Bungalow | 1 | MV-T | £51,164 | £82,142 |
| 68789 | 30, Windrush Road, Swindon | Wiltshire | Swindon | SN25 3BS | WT1246 | Freehold | Bungalow | 1 | MV-T | £51,164 | £82,142 |
| 68790 | 32, Windrush Road, Swindon | Wiltshire | Swindon | SN25 3BS | WT1246 | Freehold | Bungalow | 1 | MV-T | £51,164 | £82,142 |
| 68791 | 34, Windrush Road, Swindon | Wiltshire | Swindon | SN25 3BS | WT1246 | Freehold | Bungalow | 1 | MV-T | £51,164 | £82,142 |
| 68792 | 36, Windrush Road, Swindon | Wiltshire | Swindon | SN25 3BS | WT1246 | Freehold | Bungalow | 1 | MV-T | £51,164 | £82,142 |
| 68793 | 38, Windrush Road, Swindon | Wiltshire | Swindon | SN25 3BS | WT1246 | Freehold | Bungalow | 1 | MV-T | £51,164 | £82,142 |
| 68794 | 40, Windrush Road, Swindon | Wiltshire | Swindon | SN25 3BS | WT1246 | Freehold | Bungalow | 1 | MV-T | £51,164 | £82,142 |
| 68795 | 42, Windrush Road, Swindon | Wiltshire | Swindon | SN25 3BS | WT1246 | Freehold | Bungalow | 1 | MV-T | £51,164 | £82,142 |
| 68796 | 44, Windrush Road, Swindon | Wiltshire | Swindon | SN25 3BS | WT1246 | Freehold | Bungalow | 1 | MV-T | £51.164 | £82,142 |
| 68797 | 46, Windrush Road, Swindon | Wiltshire | Swindon | SN25 3BS | WT1246 | Freehold | Bungalow | 1 | MV-T | £51,164 | £82,142 |
| 68798 | 48, Windrush Road, Swindon | Wiltshire | Swindon | SN25 3BS | WT1246 | Freehold | Bungalow | 1 | MV-T | £51,164 | £82,142 |
| 68799 | 50, Windrush Road, Swindon | Wiltshire | Swindon | SN25 3BS | WT1246 | Freehold | Bungalow | 1 | MV-T | £51,164 | £82,142 |
| 68800 | 52, Windrush Road, Swindon | Wiltshire | Swindon | SN25 3B5 | WT1246 | Freehold | Bungalow | 1 | MV-T | £51,164 | £82,142 |
| 68801 | 54, Windrush Road, Swindon | Wiltshire | Swindon | SN25 3B5 | WT1246 | Freehold | Bungalow | 1 | MV-T | £51,164 | £82,142 |
| 68802 | 56, Windrush Road, Swindon | Wiltshire | Swindon | SN25 3B5 | WT1246 | Freehold | Bungalow | 1 | MV-T | £51,164 | £82,142 |
| 68803 | 58, Windrush Road, Swindon | Wiltshire | Swindon | SN25 3BS | WT1246 WT1246 | Freehold | Bungalow | 1 | MV-T | £51,164 | £82,142 £82,142 |
| 68804 | | | | SN25 3BS | WT1246 WT1246 | Freehold | - | 1 | MV-T | £51,164 £51,164 | |
| | 60, Windrush Road, Swindon | Wiltshire | Swindon | | | | Bungalow | 1 | MV-T | | £82,142 |
| 68805 | 62, Windrush Road, Swindon | Wiltshire | Swindon | SN25 3BS | WT1246 | Freehold | Bungalow | - | | £51,164 | £82,142 |
| 68806 | 64, Windrush Road, Swindon | Wiltshire | Swindon | SN25 3BS | WT1246 | Freehold | Bungalow | 1 | MV-T | £51,164 | £82,142 |
| 68807 | 66, Windrush Road, Swindon | Wiltshire | Swindon | SN25 3BS | WT1246 | Freehold | Bungalow | 1 | MV-T | £51,164 | £82,142 |
| 68808 | 22, Draycott House, Yerbury Street, Trowbridge | Wiltshire | Wiltshire | BA14 8DP | WT107647 | Freehold | House | 3 | MV-T | £70,938 | £123,213 |
| 68809 | 23, Draycott House, Yerbury Street, Trowbridge | Wiltshire | Wiltshire | BA14 8DP | WT107647 | Freehold | House | 2 | MV-T | £63,647 | £102,677 |
| | | | | | | | | | | | |

| JLL |
|---------------------------------------|
| Sovereign Housing Association Limited |
| Sovereign Housing Capital Plc |
| 31 October 2019 |
| |

| New According Addition Cody Cody Number of Cody Periodic Construction | | | | | | | | | Bedroom | Basis of | | |
|--|----------------------|--|-----------------|-----------------|----------|--------------|------------------------|------------|---------|-----------|----------|--------------------|
| dbl: 2x.Dograft max, Norsy Yaner, Tandelig Withor Wi | New ActiveH Asset ID | Address | County | Local Authority | Postcode | Title Number | Freehold or Leasehold? | Asset Type | Numbers | Valuation | EUV-SH | MV-T |
| Bill 1 2.5.Depart Huss, Yang, Yang, TangKaging Mittahu | 68810 | 24, Draycott House, Yerbury Street, Trowbridge | Wiltshire | Wiltshire | BA14 8DP | WT107647 | Freehold | House | 2 | MV-T | £63,647 | £102,677 |
| distar 4 Genz Kosz Birosz Chee Biocetterini Freedow Bisles Freedow Hanz 4 BUR 04 Bill A Genz Kosz Birosz Chee Glocetterini Freedow G.32 K5 BIRLING Freedow G.32 K5 BIRLING K K BIRLING K C.00000 C.000000 C.000000 C.000000 C.000000 C.000000 C.000000 C.000000 C.000000 C.0000000 C.0000000 C.0000000 C.0000000 C.0000000 C.000000000000 C.00000000000000000000000 C.000000000000000000000000000000000000 | 68811 | | Wiltshire | Wiltshire | BA14 8DP | WT107647 | Freehold | House | 3 | MV-T | £69,590 | £123,213 |
| delate delate delated being delated beingGlazettering transitionGlazettering transitionGlazettering delated being delated beingGlazettering delated being delated beingGlazettering delated being delated beingHendel delated beingHendel <b< td=""><td>68812</td><td>26, Draycott House, Yerbury Street, Trowbridge</td><td>Wiltshire</td><td>Wiltshire</td><td>BA14 8DP</td><td>WT107647</td><td>Freehold</td><td>House</td><td>3</td><td>MV-T</td><td>£70,938</td><td>£123,213</td></b<> | 68812 | 26, Draycott House, Yerbury Street, Trowbridge | Wiltshire | Wiltshire | BA14 8DP | WT107647 | Freehold | House | 3 | MV-T | £70,938 | £123,213 |
| distadiscrete lange la | 68817 | 4, Gorse Road, Bishops Cleeve | Gloucestershire | Tewkesbury | GL52 8ES | GR360398 | Freehold | House | 4 | EUV-SH | £108,066 | |
| 6813 6, forestand, labous Cheer Gouzetterbin's Trakettary 6123 60000 Freebild House 2 RU/8 (7).593 6623 10, dorest fact, functor Gouzetterbin's Trakettary 6123 6124000 Hrenbild House 1 0.0748 673.000 6623 11, startin Annue, Scings Cheer Gouzetterbin's Trakettary 6123 6124000 Freebild House 1 0.0749 673.000 6634 21, startin Annue, Scings Cheer Gouzetterbin's Trakettary 6123 6124000 Freebild House 1 0.0749 6123.000 6635 21, startin Annue, Storgs Cheer Deon Takettary 6123.807 Gottary House 1 0.0749 6123.000 6636 1, boots Ware, Cherkenk Deon Takettary 0.0138 Freebild House 1 0.0749 6123.000 6637 1, boots Ware, Cherkenk Deon Sant Annue, Santary Manue, Santary Manue, Santary Manue, Santary Manue, Santary Manue, Manue 1 0.0749 6123.000 6636 1, boots Ware, Cherkenk Deon <td< td=""><td>68818</td><td>6, Gorse Road, Bishops Cleeve</td><td></td><td></td><td></td><td></td><td>Freehold</td><td>House</td><td>4</td><td>EUV-SH</td><td></td><td></td></td<> | 68818 | 6, Gorse Road, Bishops Cleeve | | | | | Freehold | House | 4 | EUV-SH | | |
| 6422 12 Gene Mod Borge Deeme Good Enterhander Traketbarline Gild 2018 Prinande Nocas 2 UV/11 CP/200 6632 13 Genet Antone, Billoge Cleaner Good Enterhane Good Enterhane Good Enterhane Fill 2018 Finande Nocas 3 UV/11 CP/200 6633 12 Genet Antone, Billoge Cleaner Good Enterhane Traketbary Gild 2018 Finande Nocas 3 UV/11 CP/200 6634 12 Genet Merro, Billoge Cleaner Good Enterhane | 68819 | 8, Gorse Road, Bishops Cleeve | Gloucestershire | | GL52 8ES | GR360398 | Freehold | House | 2 | EUV-SH | £79,597 | |
| 6422 12 Gene Mod Borge Deeme Good Enterhander Traketbarline Gild 2018 Prinande Nocas 2 UV/11 CP/200 6632 13 Genet Antone, Billoge Cleaner Good Enterhane Good Enterhane Good Enterhane Fill 2018 Finande Nocas 3 UV/11 CP/200 6633 12 Genet Antone, Billoge Cleaner Good Enterhane Traketbary Gild 2018 Finande Nocas 3 UV/11 CP/200 6634 12 Genet Merro, Billoge Cleaner Good Enterhane | 68820 | | Gloucestershire | | | GR360398 | | House | 2 | EUV-SH | | |
| Bits Signato Annue, Biogic Chevie Onuesdervire Transbarry Gits 21 PF OR 56058 Pretod Name 3 EUX /s 68124 21, samte Annue, Biogic Chevie Gioscatterritire Transbarry Gid 21 PF Gid 20 PF Notact 3 EUX /s | | | | | | | | | | | | |
| 6802 21, Sunita Avanus, Biologi Chevel Gibscottershim Tweekeluny 615 287 OR56038 Prechod Nonze 3 FUX-56 6812 23, Sunita Avanus, Biologi Chevel Gibscottershim Tweekeluny 615 287 OR56038 Prechod Nonze 3 FUX-56 77.20 6813 21, Sunita Avanus, Biologi Chevel Gibscottershim Tweekeluny 615 287 OR56038 Prechod Nonze 3 FUX-56 | | | | | | | | | 3 | | | |
| Bible Calescalescale Concelescalescale Tewlescale Gible Calescalescale Feeded | | | | | | | | | | | | |
| BB25 2, Suriuk Amung, Biology Cherrer, Biology Cherrer, Cardwards Object (astrike Amung, Sardwards, Sardward | | | | | | | | | | | | |
| B325 2, Soria Merne, Bibling Control GBU Mark Tewkenbary GBU Mark Frendbill Net EL123 B484 1, Brock Marrer, Charbonk Deven East Deven BX 7/H DBWAHG1 Frendbill Main EL123 B485 3, Ronck Marrer, Charbonk Deven East Deven K67 131 B4212373 Frendbill Main L10 AV GERSS B495 3, Hohohorne Mak, Lee MII Deven Sauft Herns P.21 97 DMS1381 Frendbill Main H.21 57 B6951 4, Hahohorne Mak, Lee MII Deven Sauft Herns P.11 97 DMS1381 Frendbill Main L1 97 B6954 9, Holf gerry Mod, Lee MII Deven Sauft Herns P.11 97 DMS1381 Frendbill Main L1 97 B6954 11, Holy Merry Mod, Lee MII Deven Sauft Herns L1 917 DMS1381 Frendbill Main L1 917 B6954 F1, Hono Cons, Moreton-Marin Deven Sauft Herns L1 917 DMS1381 Frendbill Haint | | | | , | | | | | | | | |
| Bests J. Brock Warre, Crambrak Deven East Devin PG 7/M Direkted Frended House 4 MVT East Devin 6835 A., Brock Warre, Crambrak Deven SAT 07 11 Bicklar 20 Frended House 2 LUV 34 EAST 07 11 6837 A., Brock Warre, Crambrak Deven SAT 07 11 Bicklar 20 Frended House 2 WART EAST 07 11 6837 A., Hordmer Wal, Lev Mil Deven Sard Hems PL 197 Disklar 20 Frended House 2 WART EAST 07 100 6835 A., Hordmer Wal, Lev Mil Deven Sard Hems PL 197 Disklar 20 Frended House 2 WART EAST 07 100 6836 A., Houly Herry Add, Lev Mill Deven Sard Hems PL 197 Disklar 20 House 2 WART EAST 07 100 6836 A., Houng Cose, Moreterin Humh Goucesterring Castword GL 20 00 Frended Frag MART GL 20 00 House 00 Hou 10 00 | | | | | | | | | | | | |
| Billson Agency Muren, Cacharox Devon East Devon Biol/Au Biol/Au/D Frenhold Hoads 2 LUV 54 CRADOR 68940 A, Hardhranz Walk, Lew MI Devon South Hams P.12 190 Dini 1990 Frenhold Hoads 2 MAVT CRADOR 68940 A, Hardhranz Walk, Lew MI Devon South Hams P.12 190 Dini 1990 Frenhold Hoads 2 MAVT CRADOR 6995 A, Hohdher Walk, Lew MI Devon South Hams P.12 1976 Dini 1990 Frenhold Hoads 2 MAVT CRADOR 6995 A, Hohdher Wands, Lew MI Devon South Hams P.12 1976 Dini 1997 Frenhold Hoads 2 MAVT CRADOR 6995 A, Hohdy Hamr, Kad, Lew MI Devon South Hams P.12 1976 Dini 1997 Frenhold Hoads 2 MAVT CRADOR 6995 F.1 Alonco Cos, Moreton-HamrAn Ginac certon Hams CRADOR Ginads Cos fore Ginads Cos fore Ginads Cos f | | | | | | | | | | | | £148,963 |
| Bit Standby Road, Three Mile Coss. Bertahine Moling Jun M023673 Preebid House 1 UterApprox 16.0000 B359 3, Isouthorns. Waik, Lex Mil Devon Sauth Hams PL21 SP1 DNC15891 Freebid House 2 MA7 EG320 B350 4, Isouthorns. Waik, Lex Mil Devon Sauth Hams PL21 SP1 DNC15891 Freebid House 2 MA7 EG320 B351 4, Isouthorns. Waik, Lex Mil Devon Sauth Hams PL21 SP6 DNC15891 Freebid House 2 MA7 C70302 B355 11, Holy Forty Road, Lex Mil Devon Sauth Hams PL21 SP6 DNC15891 Freebid House 2 MA7 C70302 B356 11, Alono Clox, Moreton-In-Marth Gloucestrenhine CAtawal C158 GG GR36605 Freebid Fiat 2 MA7 C713392 B356 F3, Alono Clox, Moreton-In-Marth Gloucestrenhine CAtawal C158 GG GR36605 Freebid Fiat 2 | | | | | | | | | | | | 1148,903 |
| Bits Nature Nature Part Mail | | | | | | | | | | | | |
| 61950 3, Hawnbrane Kuki, Le Mill Devon South Hams PL1 9F1 DNK1591 Freehold Hausz 2 MVT 673,343 60951 7, Holyh Berry Kazi, Le Mill Devon South Hams PL1 9F6 DNK1591 Freehold Hausz 2 MVT 673,373 60951 7, Holyh Berry Kazi, Le Mill Devon South Hams PL1 9F6 DNK1591 Freehold Hausz 2 MVT 673,073 60950 71, Holyh Berry Kazi, Le Mill Devon South Hams PL1 9F6 DNK1591 Freehold Hau 2 MVT 673,073 60950 71, Holyh Berry Kazi, Le Mill Devon South Hams FL1 566 GR56005 Freehold Hau 2 MVT 673,323 60951 71, Aloon Close, Meretorin Marsh Glose Clearbirre Clearbidl GLS6016 GR56005 Freehold Hau 2 MVT 673,323 60954 71, Aloon Close, Meretorin Marsh Glose Clearbirre Clearbidl GLS6016 GR56005 Freehold Hau 2 MVT 673,323 60954 71, Alo | | | | | | | | | | | | £125,389 |
| 6951 4, Havnforne Valki, Lee Mill Deon South Hams PL2 PF Prehold Freehold House 2 MAT C53,037 60954 13, Hapla Freehold Boron South Hams PL2 1956 ONK15931 Freehold House 3 MAT C53,037 60054 13, Hapla Freehold Boron South Hams PL2 1956 ORK15931 Freehold Haus 1 MAT C53,037 60054 13, Jacon Cone, Meertoni- Marsh Gouccetershire Catawold C616,061 GR566056 Freehold Fall MAT C53,2430 69864 F3, Jacon Cone, Meertoni- Marsh Gouccetershire Catawold C616,061 GR566056 Freehold Fall MAT C53,2430 69864 F3, Jacon Cone, Meertoni- Marsh Gouccetershire Catawold C616,061 GR566056 Freehold Fall MAT C53,2430 69874 F3, Jacon Cone, Meertoni- Marsh | | | | | | | | | | | | £109,859 |
| 9.140/b Jerry Rod., Le Mil Deon Suth Jenson PL2 1976 DNE1392 Freehold Hours 2 MV-T E59,47 6855 11, Holy Berry Rod., Le Mill Deon Suth Hams PL2 1976 DNE1392 Freehold Hous 3 MV-T F70,026 6855 15, Holy Berry Rod., Le Mill Deon Suth Hams PL2 1976 DNE1392 Freehold Hous 2 MV-T E0,027 6856 17, Holy Berry Rod., Le Mill Deon Suth Hams PL2 1976 DNE1392 Freehold Hat 2 MV-T E50,37 6856 17, Holy Berry Rod., Le Mill Guescatershire Catowald GL5 G01 GR56005 Freehold Hat 2 MV-T E50,47 6856 F1, Jacon Clos, Moreton-Handrah Gloucetershire Catowald GL5 G01 GR56005 Freehold Hat 2 MV-T E50,47 6856 F1, Jacon Clos, Moreton-Handrah Gloucetershire Catowald GL5 G01 GR56005 Freehold Hat< | | | | | | | | | - | | | |
| 6983 1, holy bery Road, Le Mill Deon South Hams PL2 197 DNE1581 Freehold Hous 3 M-VT E0.027 69854 11, holy bery Road, Le Mill Deon South Hams PL2 197 DNE1581 Freehold Hous 3 M-VT E70,025 69856 17, holy bery Road, Le Mill Deon South Hams Cla US 601 GR56005 Freehold Hat 2 M-VT E71,380 69851 7, 1 hous Cox, Meeten-Markh Gloue etterhine Cla US 601 GR56005 Freehold Fat 2 M-VT E73,381 69852 7, 1 hous Cox, Meeten-Markh Gloue etterhine Cla US 601 GR56005 Freehold Fat 2 M-VT E73,373 69856 7, 1 hous Cox, Meeten-Markh Gloue etterhine Cla US 601 GR56005 Freehold Fat 2 M-VT E63,373 69856 7, 1 hous Cox, Meeten-Markh Gloue etterhine Cla US 601 GR56005 Freehold Fat 3 M-VT E53,321 <td></td> <td></td> <td></td> <td></td> <td></td> <td></td> <td></td> <td></td> <td>-</td> <td></td> <td></td> <td>£142,259</td> | | | | | | | | | - | | | £142,259 |
| 68954 11, Holy Berry Road, Lee Mil Devon South Hams PL21 976 DN61 5891 Freehol House 3 M/Y F70262 68955 17, Holy Berry Road, Lee Mil Devon South Hams PL21 976 DN61 5891 Freehol House 2 M/Y E70262 68950 F1, Lanson Cosk, Mereton-H-March Gioucestershire Cotwold GL56 GG GR360565 Freehol Fat 2 M/Y E70,261 69951 F1, Lanson Cosk, Mereton-H-March Gioucestershire Cotwold GL56 GG GR360655 Freehold Fat 1 M/Y E55,282 69954 F1, Janen Cosk, Mereton-H-March Gioucestershire Cotwold GL56 GG GR36055 Freehold Fat A M/Y E55,282 69954 F1, Janen Cosk, Moreton-H-March Gioucestershire Cotwold GL56 GG GR36055 Freehold Fat A M/Y E55,282 69954 F1, Janen Cosk, Moreton-H-March Gioucestershire Cotwold GL56 GG GR36055 Freehold Fat A M/Y E55,282 699 | | | | | | | | | | | | £102,677 |
| B6855 15, Holy Berry Road, Lee Mil Devon South Hams PL21 976 DM61.5821 Freehold House 2 M/V7 E70.367 68956 F1, Linkson Close, Moreton-In-Marsh Gloucestershire Cotwold GL66 0G GR380605 Freehold Fat 2 M/V7 E71.387 68951 F1, Linkson Close, Moreton-In-Marsh Gloucestershire Cotwold GL66 0G GR380605 Freehold Fat 2 M/V7 E69.32 69861 F1, Linkson Close, Moreton-In-Marsh Gloucestershire Cotwold GL66 0G GR380605 Freehold Fat 2 M/V7 E50.328 69864 F1, Linkson Close, Moreton-In-Marsh Gloucestershire Cotwold GL66 0G GR380605 Freehold Fat 2 M/V7 E50.328 69864 F1, Alvano Close, Moreton-In-Marsh Gloucestershire Cotwold GL66 0G GR380605 Freehold Fat 2 M/V7 E50.328 69874 F1, Alvano Close, Moreton-In-Marsh Gloucestershire Cotwold GL66 0G GR380605 Freehold Fat 3 M/V7 E50.3 | | | | | | | | | | | | £109,827 |
| 68950 17, Hork Jerry Raad, Lew Mill Deam Deam Part March House 12, Haran Cine, Moreton-H-March Gioacetterkine Catuwal GISS GG GR36055 Freehold Flat 2 M/T E7, Jaran 68952 F1, Jarano Cine, Moreton-H-March Gioacetterkine Catuwal GISS GG GR36055 Freehold Flat 2 M/T E55, Jaran 68954 F1, Jarano Cine, Moreton-H-March Gioacetterkine Catuwal GISS GG GR36055 Freehold Flat 1 M/T E55, Jaran 68956 F1, Jarano Cine, Moreton-H-March Gioacetterkine Catuwal GISS GG GR36055 Freehold Flat 2 M/T E55, Jaran 68956 F1, Jarano Cine, Moreton-H-March Gioacetterkine Catuwal GISS GG Freehold Flat 1 M/T E55, Jaran 68956 F1, Jarano Cine, Moreton-H-March Gioacetterkine Catuwal GISS GG Freehold Flat 1 M/T E75, Jaran 68957 F1, Jarano Cine, Mor | | | | | | | | | | | | £127,400 |
| 68960 F1. Auson Close, Moreton-in-March Glosecterphine Cotwold GLS6 GG Freehold Field < | | | | | | | | | - | | | £127,400 |
| 6895171. Auson Cloge, Moreton-In-MarchGloucesterhineCatwoldGLSG OGRRS6005PrecholFile2N/TF1.213468963F1. Auson Cloge, Moreton-In-MarchGloucesterhineCatwoldGLSG OGGRS6055PrecholFile1N/TE5.542668964F5. Lason Cloge, Moreton-In-MarchGloucesterhineCatwoldGLSG OGGRS6055PrecholFile1N/TE5.542668965F1. Auson Cloge, Moreton-In-MarchGloucesterhineCatwoldGLSG OGGRS6055PrecholFile2N/TE5.542668967F1. Auson Cloge, Moreton-In-MarchGloucesterhineCatwoldGLSG OGGRS6055PrecholFile2N/TE5.542668968F1. Auson Cloge, Moreton-In-MarchGloucesterhineCatwoldGLSG OGGRS6055PrecholFile1N/TE5.542668970S. Auson Cloge, Moreton-In-MarchGloucesterhineCatwoldGLSG OGGRS6055PrecholFile1N/TE5.542668971Auson Cloge, Moreton-In-MarchGloucesterhineCatwoldGLSG OGGRS6055PrecholHoue2N/TE7.842668972S. Auson Cloge, Moreton-In-MarchGloucesterhineCatwoldGLSG OGGRS6055PrecholHoue2EV.54E7.52668974P. Auson Cloge, Moreton-In-MarchGloucesterhineCatwoldGLSG OGGRS6055PrecholHoue2EV.54E7.5266897 | | | | | | | | | | | | £109,827 |
| 63892 F1,1 Ason Clos, Moreton-in-Marsh Gluczetsrchine Cutwoid Gl55 CG GR56055 Freehold Flat 1 MV-7 E55,428 68963 F1,1 Ason Clos, Moreton-in-Marsh Gluczetsrchine Cutwoid Gl55 CG GR56055 Freehold Flat 1 MV-7 E55,428 68965 F1,1 Ason Clos, Moreton-in-Marsh Gluczetsrchine Cutwoid Gl55 CG GR56055 Freehold Flat 2 MV-7 E55,428 68965 F1,1 Ason Clos, Moreton-in-Marsh Gluczetsrchine Cutwoid Gl55 CG GR56055 Freehold Flat 2 MV-7 T255,228 68970 2, Anson Clos, Moreton-in-Marsh Gluczetsrchine Cutwoid Gl55 CG GR56055 Freehold Flat 1 MV-7 T255,228 68971 4, Anson Clos, Moreton-in-Marsh Gluczetsrchine Cutwoid Gl55 CGH GR56055 Freehold Houe 2 MV-7 T278,229 68973 6, Anson Clos, Moreton-in-Marsh Gluczetsrchine Cutwoid Gl55 CGH GR56055 Freehold Houe 2 EUV-54 E01,420 | | | | | | | | | | | | £123,213 |
| eB83ciF1, 1 Anson Close, Moreton-In-MarchGioucsterstnireCotwoldGLS 600GR36605FreeholdFlat1M-V1ESS, 22868866F1, 1 Anson Close, Moreton-In-MarchGioucsterstnireCotwoldGLS 600GR36605FreeholdFlat1M-V1ESS, 22868867F1, 1 Anson Close, Moreton-In-MarchGioucsterstnireCotwoldGLS 600GR36605FreeholdFlat2M-V1ESS, 22868868F1, 1 Anson Close, Moreton-In-MarchGioucsterstnireCotwoldGLS 601GR36605FreeholdFlat1M-V1ESS, 22868869J, Anson Close, Moreton-In-MarchGioucsterstnireCotwoldGLS 6041GR36605FreeholdFlat1M-V1ESS, 22868971A, Anson Close, Moreton-In-MarchGioucsterstnireCotwoldGLS 6041GR36605FreeholdHouse2M-V1ESS, 22868972S, Anson Close, Moreton-In-MarchGioucsterstnireCotwoldGLS 6041GR36605FreeholdHouse2U-V3ESS, 22868974J, Anson Close, Moreton-In-MarchGioucsterstnireCotwoldGLS 6044GR36605FreeholdHouse2U-V3ESS, 22868974J, Anson Close, Moreton-In-MarchGioucsterstnireCotwoldGLS 6044GR36605FreeholdHouse2U-V3ESS, 22868974J, Anson Close, Moreton-In-MarchGioucsterstnireCotwoldGLS 6044GR361373FreeholdHou | | | | | | | | | - | | | £123,213 |
| 168864 F5, 1 Anson Close, Moreton-In-Marsin Gloucestershire Cotwold GLSE GGI GR36605 Freehold Flat 1 M-VT E55A28 68866 F7, 1 Anson Close, Moreton-In-Marsin Gloucestershire Cotwold GLSE GGI GR36605 Freehold Flat 2 M-VT E55A28 68867 F9, 1 Anson Close, Moreton-In-Marsin Gloucestershire Cotwold GLSE GGI GR36605 Freehold Flat 2 M-VT E55A28 68859 2, Anson Close, Moreton-In-Marsin Gloucestershire Cotwold GLSE GGI GR36605 Freehold Flat 1 M-VT E55A28 68859 2, Anson Close, Moreton-In-Marsin Gloucestershire Cotwold GLSE GGI GR36605 Freehold Haus 2 M-VT E55A28 68971 4, Anson Close, Moreton-In-Marsin Gloucestershire Cotwold GLSE GGI GR36605 Freehold House 2 M-VT E55A28 68973 7, Anson Close, Moreton-In-Marsin Gloucestershire Cotwold GLSE GGI GR36605 Freehold House 2 M-VT | | | | | | | | | - | | | £123,213 |
| 68865 F5, 1 Aroon Close, Moreton-in-Marsh Gloucestershire Cotswold G156 GG G886665 Freehold Flat 2 M-T F2,324 68867 F5, 1 Aroon Close, Moreton-in-Marsh Gloucestershire Cotswold G156 GG G886605 Freehold Flat 2 M-T E50,42 68860 2, Aroon Close, Moreton-in-Marsh Gloucestershire Cotswold G155 GG G886605 Freehold Flat 1 M-T E53,428 68870 3, Aroon Close, Moreton-in-Marsh Gloucestershire Cotswold G155 GGH G886605 Freehold Flat 1 M-T F25,428 68971 4, Aroon Close, Moreton-in-Marsh Gloucestershire Cotswold G155 GGH G886605 Freehold House 2 R-V-T F2,824 68973 6, Aroon Close, Moreton-in-Marsh Gloucestershire Cotswold G155 GGH G836605 Freehold House 2 EUV-S1 F2,824 68976 9, Aroon Close, Moreton-in-Marsh Gloucestershire Cotswold G155 GGH G836605 Freehold House 2 EUV-S1 | | | | | | | | | 1 | | | £88,987 |
| 68866F7. J Atson Closs, Moreton-in-MarshGlouzetershineCotswoldGLS GGGGR SEGGGSFreeholdFlat2MV-TF7.3.8468868P3. J Atson Closs, Moreton-in-MarshGlouzetershineCotswoldGLS GGGGR SEGGGSFreeholdFlat2MV-TF55.28688703. Atson Closs, Moreton-in-MarshGlouzetershineCotswoldGLS GGHGR SEGGSFreeholdFlat1MV-TF55.28689714. Atson Closs, Moreton-in-MarshGlouzetershineCotswoldGLS GGHGR SEGGSFreeholdHous2MV-TF57.428689725. Atson Closs, Moreton-in-MarshGlouzetershineCotswoldGLS GGHGR SEGGSFreeholdHouse2EUV-SFF78.429689736. Atson Closs, Moreton-in-MarshGlouzetershineCotswoldGLS GGHGR SEGGSFreeholdHouse2EUV-SFF58.428689747. Atson Closs, Moreton-in-MarshGlouzetershineCotswoldGLS GGHGR SEGGSFreeholdHouse2EUV-SFF58.428689759. Atson Closs, Moreton-in-MarshGlouzetershineCotswoldGLS GGHGR SEGGSFreeholdHouse2EUV-SFF58.428689769. Atson Closs, Moreton-in-MarshGlouzetershineCotswoldGLS GGHGR SEGGSFreeholdHouse2EUV-SFF58.428689769. Atson Closs, Moreton-in-MarshGlouzetershineCotswoldGLS GGHGR SEGGSFreeholdHouse | | F5, 1 Anson Close, Moreton-In-Marsh | | | | | | | 1 | | | £88,987 |
| 188.1 Auson Close, Moreton-in-Marsh Gloucestershine Cotswidt GR36065 Freehold Flat 2 MV-T PC7025 68968 P.J. Auson Close, Moreton-in-Marsh Gloucestershine Cotswidt GR36065 Freehold Flat 1 MV-T PC5025 68970 3. Arson Close, Moreton-in-Marsh Gloucestershine Cotswidt GL56 0GH GR366065 Freehold Flat 1 MV-T PC5428 68971 4. Arson Close, Moreton-in-Marsh Gloucestershine Cotswidt GL56 0GH GR366065 Freehold House 2 MV-T PC7429 68973 6. Anore Close, Moreton-in-Marsh Gloucestershine Cotswidt GL56 0GH GR366055 Freehold House 2 EUV-S FL7420 68973 6. Anore Close, Moreton-in-Marsh Gloucestershine Cotswidt GL56 0GH GR366055 Freehold House 2 EUV-S FL7420 68976 9. Anon Close, Moreton-in-Marsh Gloucestershine Cotswidt GL56 0GH GR366053 Freehold House 2 EUV-S FL7420 GL56 0GH < | 68965 | F6, 1 Anson Close, Moreton-In-Marsh | Gloucestershire | Cotswold | | | Freehold | Flat | 1 | MV-T | | £88,987 |
| 68968 F9.1 Anson Close, Moreton-In-Marsh Gloucestershire Cotswold GLS6 GGI GR366065 Freehold Flat 2 M.VT Ef5.02 68970 3, Anson Close, Moreton-In-Marsh Gloucestershire Cotswold GLS6 GGI GR366065 Freehold Flat 1 M.VT Ef5.428 68971 4, Anson Close, Moreton-In-Marsh Gloucestershire Cotswold GLS6 GGI GR366065 Freehold House 2 M.VT Ef5.428 68971 6, Anson Close, Moreton-In-Marsh Gloucestershire Cotswold GLS6 GGI GR366065 Freehold House 2 EUV-SH Ef5.050 68974 7, Anson Close, Moreton-In-Marsh Gloucestershire Cotswold GLS6 GGI GR36408 Freehold House 2 EUV-SH Ef5.050 68974 7, Anson Close, Moreton-In-Marsh Gloucestershire Cotswold GLS6 GGI GR364303 Freehold Hat 1 MV-T Ef5.268 68974 F, 2 Beaufort Road, Moreton-In-Marsh Gloucestershire Cotswold GLS6 GGW GR361373 Freehold Flat 1 MV | | F7, 1 Anson Close, Moreton-In-Marsh | Gloucestershire | Cotswold | | | | | 2 | | | £123,213 |
| 6896 2, Arson Close, Moreton-in-Marsh Gloucestershire Cotswold Gl35 0GH GR360665 Freehold Flat 1 MV-T E55,428 68971 4, Anson Close, Moreton-in-Marsh Gloucestershire Cotswold GI56 0GH GR360655 Freehold House 2 MV-T £75,429 68972 5, Anson Close, Moreton-in-Marsh Gloucestershire Cotswold GI56 0GH GR360655 Freehold House 2 MV-T £75,429 68973 6, Anson Close, Moreton-in-Marsh Gloucestershire Cotswold GI56 0GH GR360655 Freehold House 2 EUV-SH £75,208 68976 9, Anson Close, Moreton-in-Marsh Gloucestershire Cotswold GI56 0GH GR361373 Freehold House 2 EUV-SH £51,288 68976 1, 2 Beaufort Road, Moreton-in-Marsh Gloucestershire Cotswold GI56 0GW GR361373 Freehold Flat 1 MV-T £55,428 68981 F1, 2 Beaufort Road, Moreton-in-Marsh Gloucestershire Cotswold GI56 0GW GR361373 Freehold Flat MV-T | 68967 | F8, 1 Anson Close, Moreton-In-Marsh | Gloucestershire | Cotswold | GL56 0GJ | GR366065 | Freehold | Flat | 2 | MV-T | £69,142 | £123,213 |
| 689713, Arson Close, Moreton-In-MarshGloucestershireCatswoldGL56 G6HGR366055FreeholdHouse1M-VTE55, A28689725, Anson Close, Moreton-In-MarshGloucestershireCatswoldGL56 G6HGR366055FreeholdHouse2M-VTE78, A29689736, Anson Close, Moreton-In-MarshGloucestershireCatswoldGL56 G6HGR366055FreeholdHouse2EUV-SHE78, A20689747, Anson Close, Moreton-In-MarshGloucestershireCatswoldGL56 G6HGR366055FreeholdHouse2EUV-SHE73, A20689759, Anson Close, Moreton-In-MarshGloucestershireCatswoldGL56 G6HGR364805FreeholdHouse2EUV-SHE73, A28689769, Anson Close, Moreton-In-MarshGloucestershireCatswoldGL56 G6WGR361373FreeholdFlat1M-VTE55, A2868987F2, 2 Baufort Road, Moreton-In-MarshGloucestershireCatswoldGL56 G6WGR361373FreeholdFlat1M-VTE55, A2868981F4, 2 Baufort Road, Moreton-In-MarshGloucestershireCatswoldGL56 G6WGR361373FreeholdFlat1M-VTE55, A2868982F5, 2 Baufort Road, Moreton-In-MarshGloucestershireCatswoldGL56 G6WGR361373FreeholdFlat1M-VTE55, A2868983F6, 2 Baufort Road, Moreton-In-MarshGloucestershireCatswoldGL56 G6WGR361373< | 68968 | F9, 1 Anson Close, Moreton-In-Marsh | Gloucestershire | Cotswold | GL56 0GJ | GR366065 | Freehold | Flat | 2 | MV-T | £70,625 | £123,213 |
| 689714, Ason Close, Moreton-In-MarshGlouestershireCotswoldGLS 0GHGR36065FreeholdHouse2MV-TF7,8429689736, Anson Close, Moreton-In-MarshGlouestershireCotswoldGLS 0GHGR366065FreeholdHouse2EUV-SHE74,600689747, Anson Close, Moreton-In-MarshGlouestershireCotswoldGLS 0GHGR366065FreeholdHouse2EUV-SHE74,500689759, Anson Close, Moreton-In-MarshGlouestershireCotswoldGLS 0GHGR361373FreeholdHat1MV-TE55,42868975F1, 2 Beaufort Road, Moreton-In-MarshGlouestershireCotswoldGLS 0GWGR361373FreeholdFlat1MV-TE55,42868981F3, 2 Beaufort Road, Moreton-In-MarshGlouestershireCotswoldGLS 0GWGR361373FreeholdFlat1MV-TE55,42868982F3, 2 Beaufort Road, Moreton-In-MarshGlouestershireCotswoldGLS 0GWGR361373FreeholdFlat1MV-TE55,42868984F6, 2 Beaufort Road, Moreton-In-MarshGlouestershireCotswoldGLS 0GWGR361373FreeholdFlat1MV-TE55,42868984F6, 2 Beaufort Road, Moreton-In-MarshGlouestershireCotswoldGLS 0GWGR361373FreeholdFlat1MV-TE55,42868984F6, 2 Beaufort Road, Moreton-In-MarshGlouestershireCotswoldGLS 0GWGR361373Freehold< | 68969 | 2, Anson Close, Moreton-In-Marsh | Gloucestershire | Cotswold | GL56 0GH | GR366065 | Freehold | Flat | 1 | MV-T | £55,428 | £88,987 |
| 68725, Anson Close, Moreton-In-MarshGloucestershireCatswoldGL56 0GHGR366065FreeholdHouse2MV-T478, 420689747, Anson Close, Moreton-In-MarshGloucestershireCatswoldGL56 0GHGR366065FreeholdHouse2EUV-SH475, 020689769, Anson Close, Moreton-In-MarshGloucestershireCatswoldGL56 0GHGR366065FreeholdHouse2EUV-SH451, 030689769, Anson Close, Moreton-In-MarshGloucestershireCatswoldGL56 0GWGR361373FreeholdHat1MV-T455, 42868979F2, 2 Beaufort Road, Moreton-In-MarshGloucestershireCatswoldGL56 0GWGR361373FreeholdFlat1MV-T455, 42868981F4, 2 Beaufort Road, Moreton-In-MarshGloucestershireCatswoldGL56 0GWGR361373FreeholdFlat1MV-T455, 42868982F5, 2 Beaufort Road, Moreton-In-MarshGloucestershireCatswoldGL56 0GWGR361373FreeholdFlat1MV-T455, 42868983F6, 2 Beaufort Road, Moreton-In-MarshGloucestershireCatswoldGL56 0GWGR361373FreeholdFlat1MV-T455, 428689844, Beaufort Road, Moreton-In-MarshGloucestershireCatswoldGL56 0GWGR361373FreeholdHau4MV-T455, 428689856, Beaufort Road, Moreton-In-MarshGloucestershireCatswoldGL56 0GWGR361373 | 68970 | 3, Anson Close, Moreton-In-Marsh | Gloucestershire | Cotswold | GL56 0GH | GR366065 | Freehold | Flat | 1 | MV-T | £55,428 | £88,987 |
| 689736, Anson Close, Moreton-In-MarshGloucestershireCotswoldGL56 0GHGR366065FreeholdHouse2EUV-SHE47,600689769, Anson Close, Moreton-In-MarshGloucestershireCotswoldGL56 0GHGR366065FreeholdHouse2EUV-SHE55,020689769, Anson Close, Moreton-In-MarshGloucestershireCotswoldGL56 0GWGR361373FreeholdFlat1MV-TE55,42868979F2, 2 Beaufort Road, Moreton-In-MarshGloucestershireCotswoldGL56 0GWGR361373FreeholdFlat1MV-TE55,42868980F3, 2 Beaufort Road, Moreton-In-MarshGloucestershireCotswoldGL56 0GWGR361373FreeholdFlat1MV-TE55,42868981F4, 2 Beaufort Road, Moreton-In-MarshGloucestershireCotswoldGL56 0GWGR361373FreeholdFlat1MV-TE55,42868982F5, 2 Beaufort Road, Moreton-In-MarshGloucestershireCotswoldGL56 0GWGR361373FreeholdFlat1MV-TE55,42868983G, Beaufort Road, Moreton-In-MarshGloucestershireCotswoldGL56 0GWGR361373FreeholdFlat1MV-TE55,428689844, Beaufort Road, Moreton-In-MarshGloucestershireCotswoldGL56 0GWGR361373FreeholdHouse4MV-TE56,42868985G, Beaufort Road, Moreton-In-MarshGloucestershireCotswoldGL56 0GWGR361373 <td>68971</td> <td>4, Anson Close, Moreton-In-Marsh</td> <td>Gloucestershire</td> <td>Cotswold</td> <td>GL56 0GH</td> <td>GR366065</td> <td>Freehold</td> <td>House</td> <td>2</td> <td>MV-T</td> <td>£78,429</td> <td>£142,688</td> | 68971 | 4, Anson Close, Moreton-In-Marsh | Gloucestershire | Cotswold | GL56 0GH | GR366065 | Freehold | House | 2 | MV-T | £78,429 | £142,688 |
| 689747, Anson Close, Moreton-In-MarshGloucestershireCotswoldGL56 0GHGR366065FreeholdHouse2EUV-SH£95,200689769, Anson Close, Moreton-In-MarshGloucestershireCotswoldGL56 0GWGR361373FreeholdFlat1MV-TE55,42868979F2, 2 Beaufort Road, Moreton-In-MarshGloucestershireCotswoldGL56 0GWGR361373FreeholdFlat1MV-TE55,42868980F3, 2 Beaufort Road, Moreton-In-MarshGloucestershireCotswoldGL56 0GWGR361373FreeholdFlat1MV-TE55,42868981F4, 2 Beaufort Road, Moreton-In-MarshGloucestershireCotswoldGL56 0GWGR361373FreeholdFlat1MV-TE55,42868982F5, 2 Beaufort Road, Moreton-In-MarshGloucestershireCotswoldGL56 0GWGR361373FreeholdFlat1MV-TE55,42868983F6, 2 Beaufort Road, Moreton-In-MarshGloucestershireCotswoldGL56 0GWGR361373FreeholdFlat1MV-TE55,428689844, Beaufort Road, Moreton-In-MarshGloucestershireCotswoldGL56 0GWGR361373FreeholdFlat1MV-TE56,428689856, Beaufort Road, Moreton-In-MarshGloucestershireCotswoldGL56 0GWGR361373FreeholdHouse3MV-TE56,428689868, Beaufort Road, Moreton-In-MarshGloucestershireCotswoldGL56 0GWGR361373 </td <td>68972</td> <td>5, Anson Close, Moreton-In-Marsh</td> <td>Gloucestershire</td> <td>Cotswold</td> <td>GL56 0GH</td> <td>GR366065</td> <td>Freehold</td> <td>House</td> <td>2</td> <td>MV-T</td> <td>£78,420</td> <td>£142,672</td> | 68972 | 5, Anson Close, Moreton-In-Marsh | Gloucestershire | Cotswold | GL56 0GH | GR366065 | Freehold | House | 2 | MV-T | £78,420 | £142,672 |
| 689769, Anson Close, Moreton-In-MarshGloucestershireCotswoldGLS6 0GHGR364480FreeholdHouse2EUV-SHf.101,30068978F1, 2 Beaufort Road, Moreton-In-MarshGloucestershireCotswoldGLS6 0GWGR361373FreeholdFlat1MV-TES5,42868980F3, 2 Beaufort Road, Moreton-In-MarshGloucestershireCotswoldGLS6 0GWGR361373FreeholdFlat1MV-TES5,42868981F4, 2 Beaufort Road, Moreton-In-MarshGloucestershireCotswoldGLS6 0GWGR361373FreeholdFlat1MV-TES5,42868982F5, 2 Beaufort Road, Moreton-In-MarshGloucestershireCotswoldGL56 0GWGR361373FreeholdFlat1MV-TES5,42868983F6, 2 Beaufort Road, Moreton-In-MarshGloucestershireCotswoldGL56 0GWGR361373FreeholdFlat1MV-TES5,428689844, Beaufort Road, Moreton-In-MarshGloucestershireCotswoldGL56 0GWGR361373FreeholdFlat1MV-TES5,42868985G.Beaufort Road, Moreton-In-MarshGloucestershireCotswoldGL56 0GWGR361373FreeholdFlat1MV-TES5,42868986Q.Beaufort Road, Moreton-In-MarshGloucestershireCotswoldGL56 0GWGR361373FreeholdHouse3MV-TE96,8466898710, Beaufort Road, Moreton-In-MarshGloucestershireCotswoldGL56 0GWGR36137 | 68973 | 6, Anson Close, Moreton-In-Marsh | Gloucestershire | Cotswold | GL56 0GH | GR366065 | Freehold | House | 2 | EUV-SH | £47,600 | |
| 68978F1, 2 Beaufort Road, Moreton-In-MarshGloucestershireCotswoldGL56 0GWGR361373FreeholdFlat1MV-T£55,42868979F2, 2 Beaufort Road, Moreton-In-MarshGloucestershireCotswoldGL56 0GWGR361373FreeholdFlat1MV-T£55,42868980F3, 2 Beaufort Road, Moreton-In-MarshGloucestershireCotswoldGL56 0GWGR361373FreeholdFlat1MV-T£55,42868981F4, 2 Beaufort Road, Moreton-In-MarshGloucestershireCotswoldGL56 0GWGR361373FreeholdFlat1MV-T£55,42868982F5, 2 Beaufort Road, Moreton-In-MarshGloucestershireCotswoldGL56 0GWGR361373FreeholdFlat1MV-T£55,428689844, Beaufort Road, Moreton-In-MarshGloucestershireCotswoldGL56 0GWGR361373FreeholdFlat1MV-T£55,42868985G, Beaufort Road, Moreton-In-MarshGloucestershireCotswoldGL56 0GWGR361373FreeholdHouse4MV-T£96,631689868, Beaufort Road, Moreton-In-MarshGloucestershireCotswoldGL56 0GWGR361373FreeholdHouse4MV-T£96,6316898710, Beaufort Road, Moreton-In-MarshGloucestershireCotswoldGL56 0GWGR361373FreeholdHouse4MV-T£96,6316898612, Beaufort Road, Moreton-In-MarshGloucestershireCotswoldGL56 0GWGR361 | 68974 | 7, Anson Close, Moreton-In-Marsh | Gloucestershire | Cotswold | GL56 0GH | GR366065 | Freehold | House | 2 | EUV-SH | £95,200 | |
| 68979F2, 2 Beaufort Road, Moreton-In-MarshGloucestershireCotswoldGL56 0GWGR361373FreeholdFlat1MV-T£55,42868980F3, 2 Beaufort Road, Moreton-In-MarshGloucestershireCotswoldGL56 0GWGR361373FreeholdFlat1MV-T£55,42868981F4, 2 Beaufort Road, Moreton-In-MarshGloucestershireCotswoldGL56 0GWGR361373FreeholdFlat1MV-T£55,42868982F5, 2 Beaufort Road, Moreton-In-MarshGloucestershireCotswoldGL56 0GWGR361373FreeholdFlat1MV-T£55,428689844, Beaufort Road, Moreton-In-MarshGloucestershireCotswoldGL56 0GWGR361373FreeholdFlat1MV-T£55,428689856, Beaufort Road, Moreton-In-MarshGloucestershireCotswoldGL56 0GWGR361373FreeholdFlat1MV-T£56,428689868, Beaufort Road, Moreton-In-MarshGloucestershireCotswoldGL56 0GWGR361373FreeholdHouse3MV-T£86,6466898710, Beaufort Road, Moreton-In-MarshGloucestershireCotswoldGL56 0GWGR361373FreeholdHouse3MV-T£86,6466898612, Beaufort Road, Moreton-In-MarshGloucestershireCotswoldGL56 0GWGR361373FreeholdHouse2MV-T£96,6286898716, Tubshaw Way, Moreton-In-MarshGloucestershireCotswoldGL56 0GXGR361373< | 68976 | 9, Anson Close, Moreton-In-Marsh | Gloucestershire | Cotswold | GL56 0GH | GR364480 | Freehold | House | 2 | EUV-SH | £101,300 | |
| 68980F3, 2 Beaufort Road, Moreton-In-MarshGloucestershireCotswoldGL56 0GWGR361373FreeholdFlat1MV-T£55,42868981F4, 2 Beaufort Road, Moreton-In-MarshGloucestershireCotswoldGL56 0GWGR361373FreeholdFlat1MV-T£55,42868982F5, 2 Beaufort Road, Moreton-In-MarshGloucestershireCotswoldGL56 0GWGR361373FreeholdFlat1MV-T£55,42868983F6, 2 Beaufort Road, Moreton-In-MarshGloucestershireCotswoldGL56 0GWGR361373FreeholdFlat1EUV-SH£58,500689844, Beaufort Road, Moreton-In-MarshGloucestershireCotswoldGL56 0GWGR361373FreeholdHouse4MV-T£96,631689856, Beaufort Road, Moreton-In-MarshGloucestershireCotswoldGL56 0GWGR361373FreeholdHouse4MV-T£96,631689861, D Beaufort Road, Moreton-In-MarshGloucestershireCotswoldGL56 0GWGR361373FreeholdHouse2EUV-SH£96,6316898710, Beaufort Road, Moreton-In-MarshGloucestershireCotswoldGL56 0GWGR361373FreeholdHouse2EUV-SH£96,6316899216, Trubshaw Way, Moreton-In-MarshGloucestershireCotswoldGL56 0GKGR361373FreeholdHouse2EUV-SH£96,63268993F1, 18 Trubshaw Way, Moreton-In-MarshGloucestershireCotswoldGL56 0GK <td>68978</td> <td>F1, 2 Beaufort Road, Moreton-In-Marsh</td> <td>Gloucestershire</td> <td>Cotswold</td> <td>GL56 0GW</td> <td>GR361373</td> <td>Freehold</td> <td>Flat</td> <td>1</td> <td>MV-T</td> <td>£55,428</td> <td>£88,987</td> | 68978 | F1, 2 Beaufort Road, Moreton-In-Marsh | Gloucestershire | Cotswold | GL56 0GW | GR361373 | Freehold | Flat | 1 | MV-T | £55,428 | £88,987 |
| 68981F4 2 Beaufort Road, Moreton-In-MarshGloucestershireCotswoldGL56 0GWGR361373FreeholdFlat1MV-Tf55,42868982F5, 2 Beaufort Road, Moreton-In-MarshGloucestershireCotswoldGL56 0GWGR361373FreeholdFlat1MV-Tf55,42868983F6, 2 Beaufort Road, Moreton-In-MarshGloucestershireCotswoldGL56 0GWGR361373FreeholdFlat1MV-Tf55,428689844, Beaufort Road, Moreton-In-MarshGloucestershireCotswoldGL56 0GWGR361373FreeholdFlat1MV-Tf95,630689856, Beaufort Road, Moreton-In-MarshGloucestershireCotswoldGL56 0GWGR361373FreeholdHouse4MV-Tf96,631689868, Beaufort Road, Moreton-In-MarshGloucestershireCotswoldGL56 0GWGR361373FreeholdHouse4MV-Tf96,6286898710, Beaufort Road, Moreton-In-MarshGloucestershireCotswoldGL56 0GWGR361373FreeholdHouse4MV-Tf96,6286898312, Beaufort Road, Moreton-In-MarshGloucestershireCotswoldGL56 0GXGR361373FreeholdHouse2EUV-Sf96,6286899316, Trubshaw Way, Moreton-In-MarshGloucestershireCotswoldGL56 0GXGR361373FreeholdHouse2EUV-Sf55,42868994F1, 18 Trubshaw Way, Moreton-In-MarshGloucestershireCotswoldGL56 0GXGR361 | 68979 | F2, 2 Beaufort Road, Moreton-In-Marsh | Gloucestershire | Cotswold | GL56 0GW | GR361373 | Freehold | Flat | 1 | MV-T | £55,428 | £88,987 |
| 68982F5, 2 Beaufort Road, Moreton-In-MarshGloucestershireCotswoldGL56 0GWGR361373FreeholdFlat1MV-Tf55,42868983F6, 2 Beaufort Road, Moreton-In-MarshGloucestershireCotswoldGL56 0GWGR361373FreeholdFlat1MV-Tf55,428689844, Beaufort Road, Moreton-In-MarshGloucestershireCotswoldGL56 0GWGR361373FreeholdFlat1EUV-SHf55,028689856, Beaufort Road, Moreton-In-MarshGloucestershireCotswoldGL56 0GWGR361373FreeholdHouse3MV-Tf86,846689868, Beaufort Road, Moreton-In-MarshGloucestershireCotswoldGL56 0GWGR361373FreeholdHouse3MV-Tf86,8466898710, Beaufort Road, Moreton-In-MarshGloucestershireCotswoldGL56 0GWGR361373FreeholdHouse2EUV-SHf96,6286898812, Beaufort Road, Moreton-In-MarshGloucestershireCotswoldGL56 0GXGR361373FreeholdHouse2EUV-SHf98,62668993F1, 18 Trubshaw Way, Moreton-In-MarshGloucestershireCotswoldGL56 0GXGR361373FreeholdHouse2EUV-SHf55,42868994F2, 18 Trubshaw Way, Moreton-In-MarshGloucestershireCotswoldGL56 0GXGR361373FreeholdHouse1MV-Tf55,42868995F3, 18 Trubshaw Way, Moreton-In-MarshGloucestershireCotswoldGL56 0GX <td>68980</td> <td>F3, 2 Beaufort Road, Moreton-In-Marsh</td> <td>Gloucestershire</td> <td>Cotswold</td> <td>GL56 0GW</td> <td>GR361373</td> <td>Freehold</td> <td>Flat</td> <td>1</td> <td>MV-T</td> <td>£55,428</td> <td>£88,987</td> | 68980 | F3, 2 Beaufort Road, Moreton-In-Marsh | Gloucestershire | Cotswold | GL56 0GW | GR361373 | Freehold | Flat | 1 | MV-T | £55,428 | £88,987 |
| 68982F5, 2 Beaufort Road, Moreton-In-MarshGloucestershireCotswoldGL56 0GWGR361373FreeholdFlat1MV-T£55,42868983F6, 2 Beaufort Road, Moreton-In-MarshGloucestershireCotswoldGL56 0GWGR361373FreeholdFlat1MV-T£55,428689844, Beaufort Road, Moreton-In-MarshGloucestershireCotswoldGL56 0GWGR361373FreeholdFlat1EUV-SH£50,628689856, Beaufort Road, Moreton-In-MarshGloucestershireCotswoldGL56 0GWGR361373FreeholdHouse3MV-T£86,846689868, Beaufort Road, Moreton-In-MarshGloucestershireCotswoldGL56 0GWGR361373FreeholdHouse3MV-T£86,8466898710, Beaufort Road, Moreton-In-MarshGloucestershireCotswoldGL56 0GWGR361373FreeholdHouse4MV-T£96,6286898812, Beaufort Road, Moreton-In-MarshGloucestershireCotswoldGL56 0GWGR361373FreeholdHouse2EUV-SH£96,6286899316, Trubshaw Way, Moreton-In-MarshGloucestershireCotswoldGL56 0GXGR361373FreeholdHouse2EUV-SH£96,62868994F1, 18 Trubshaw Way, Moreton-In-MarshGloucestershireCotswoldGL56 0GXGR361373FreeholdHouse1MV-T£55,42868995F1, 18 Trubshaw Way, Moreton-In-MarshGloucestershireCotswoldGL56 0GX <td< td=""><td>68981</td><td>F4, 2 Beaufort Road, Moreton-In-Marsh</td><td>Gloucestershire</td><td>Cotswold</td><td>GL56 0GW</td><td>GR361373</td><td>Freehold</td><td>Flat</td><td>1</td><td>MV-T</td><td>£55,428</td><td>£88,987</td></td<> | 68981 | F4, 2 Beaufort Road, Moreton-In-Marsh | Gloucestershire | Cotswold | GL56 0GW | GR361373 | Freehold | Flat | 1 | MV-T | £55,428 | £88,987 |
| 68983F6, 2 Beaufort Road, Moreton-In-MarshGloucestershireCotswoldGL56 0GWGR361373FreeholdFlat1MV-T£55,428689844, Beaufort Road, Moreton-In-MarshGloucestershireCotswoldGL56 0GWGR361373FreeholdFlat1EUV-SH£58,500689856, Beaufort Road, Moreton-In-MarshGloucestershireCotswoldGL56 0GWGR361373FreeholdHouse4MV-T£58,601689868, Beaufort Road, Moreton-In-MarshGloucestershireCotswoldGL56 0GWGR361373FreeholdHouse4MV-T£96,6316898710, Beaufort Road, Moreton-In-MarshGloucestershireCotswoldGL56 0GWGR361373FreeholdHouse4MV-T£96,6286898812, Beaufort Road, Moreton-In-MarshGloucestershireCotswoldGL56 0GWGR361373FreeholdHouse2EUV-SH£90,6026899216, Trubshaw Way, Moreton-In-MarshGloucestershireCotswoldGL56 0GXGR361373FreeholdHouse2EUV-SH£97,42868993F1, 18 Trubshaw Way, Moreton-In-MarshGloucestershireCotswoldGL56 0GXGR361373FreeholdHouse1MV-T£55,42868994F2, 18 Trubshaw Way, Moreton-In-MarshGloucestershireCotswoldGL56 0GXGR361373FreeholdFlat1MV-T£55,42868995F3, 18 Trubshaw Way, Moreton-In-MarshGloucestershireCotswoldGL56 0GX <td< td=""><td>68982</td><td>F5. 2 Beaufort Road. Moreton-In-Marsh</td><td>Gloucestershire</td><td></td><td>GL56 0GW</td><td>GR361373</td><td>Freehold</td><td>Flat</td><td>1</td><td>MV-T</td><td></td><td>£88,987</td></td<> | 68982 | F5. 2 Beaufort Road. Moreton-In-Marsh | Gloucestershire | | GL56 0GW | GR361373 | Freehold | Flat | 1 | MV-T | | £88,987 |
| 689844, Beaufort Road, Moreton-In-MarshGloucestershireCotswoldGL56 0GWGR361373FreeholdFlat1EUV-SH£58,500689856, Beaufort Road, Moreton-In-MarshGloucestershireCotswoldGL56 0GWGR361373FreeholdHouse4MV-T£96,631689868, Beaufort Road, Moreton-In-MarshGloucestershireCotswoldGL56 0GWGR361373FreeholdHouse4MV-T£96,6316898710, Beaufort Road, Moreton-In-MarshGloucestershireCotswoldGL56 0GWGR361373FreeholdHouse4MV-T£96,6316898812, Beaufort Road, Moreton-In-MarshGloucestershireCotswoldGL56 0GWGR361373FreeholdHouse2EUV-SH£90,6006899216, Trubshaw Way, Moreton-In-MarshGloucestershireCotswoldGL56 0GXGR361373FreeholdHouse2MV-T£52,42868993F1, 18 Trubshaw Way, Moreton-In-MarshGloucestershireCotswoldGL56 0GXGR361373FreeholdFlat1MV-T£52,42868994F2, 18 Trubshaw Way, Moreton-In-MarshGloucestershireCotswoldGL56 0GXGR361373FreeholdFlat1MV-T£52,42868995F3, 18 Trubshaw Way, Moreton-In-MarshGloucestershireCotswoldGL56 0GXGR361373FreeholdFlat1MV-T£52,42868996F3, 18 Trubshaw Way, Moreton-In-MarshGloucestershireCotswoldGL56 0GXGR | 68983 | F6. 2 Beaufort Road. Moreton-In-Marsh | Gloucestershire | Cotswold | GL56 0GW | GR361373 | Freehold | Flat | 1 | MV-T | | £88,987 |
| 689856, Beaufort Road, Moreton-In-MarshGloucestershireCotswoldGL56 0GWGR361373FreeholdHouse4MV-T£96,631689868, Beaufort Road, Moreton-In-MarshGloucestershireCotswoldGL56 0GWGR361373FreeholdHouse3MV-T£86,8466898710, Beaufort Road, Moreton-In-MarshGloucestershireCotswoldGL56 0GWGR361373FreeholdHouse4MV-T£96,6316898812, Beaufort Road, Moreton-In-MarshGloucestershireCotswoldGL56 0GKGR361373FreeholdHouse2EUV-S£90,6026899316, Trubshaw Way, Moreton-In-MarshGloucestershireCotswoldGL56 0GXGR361373FreeholdHouse2MV-T£75,42868993F1, 18 Trubshaw Way, Moreton-In-MarshGloucestershireCotswoldGL56 0GXGR361373FreeholdFlat1MV-T£55,42868994F2, 18 Trubshaw Way, Moreton-In-MarshGloucestershireCotswoldGL56 0GXGR361373FreeholdFlat1MV-T£55,42868995F3, 18 Trubshaw Way, Moreton-In-MarshGloucestershireCotswoldGL56 0GXGR361373FreeholdFlat1MV-T£55,42868996F4, 18 Trubshaw Way, Moreton-In-MarshGloucestershireCotswoldGL56 0GXGR361373FreeholdFlat1MV-T£55,42868996F4, 18 Trubshaw Way, Moreton-In-MarshGloucestershireCotswoldGL56 0GXGR | | | | | | | | | 1 | | | |
| 689868, Beaufort Road, Moreton-In-MarshGloucestershireCotswoldGL56 0GWGR361373FreeholdHouse3MV-T£86,8466898710, Beaufort Road, Moreton-In-MarshGloucestershireCotswoldGL56 0GWGR361373FreeholdHouse4MV-T£96,6286898812, Beaufort Road, Moreton-In-MarshGloucestershireCotswoldGL56 0GWGR361373FreeholdHouse2EUV-S£90,6286899216, Trubshaw Way, Moreton-In-MarshGloucestershireCotswoldGL56 0GXGR361373FreeholdHouse2MV-T£78,42968993F1, 18 Trubshaw Way, Moreton-In-MarshGloucestershireCotswoldGL56 0GXGR361373FreeholdFlat1MV-T£55,42868994F2, 18 Trubshaw Way, Moreton-In-MarshGloucestershireCotswoldGL56 0GXGR361373FreeholdFlat1MV-T£55,42868995F3, 18 Trubshaw Way, Moreton-In-MarshGloucestershireCotswoldGL56 0GXGR361373FreeholdFlat1MV-T£55,42868996F4, 18 Trubshaw Way, Moreton-In-MarshGloucestershireCotswoldGL56 0GXGR361373FreeholdFlat1MV-T£55,42868996F4, 18 Trubshaw Way, Moreton-In-MarshGloucestershireCotswoldGL56 0GXGR361373FreeholdFlat1MV-T£73,43968996F4, 18 Trubshaw Way, Moreton-In-MarshGloucestershireCotswoldGL56 0GX | | | | | | | | | 4 | | | £175,803 |
| 6898710, Beaufort Road, Moreton-In-MarshGloucestershireCotswoldGL56 0GWGR361373FreeholdHouse4MV-T£96,6286898812, Beaufort Road, Moreton-In-MarshGloucestershireCotswoldGL56 0GWGR361373FreeholdHouse2EUV-SH£90,6006899216, Trubshaw Way, Moreton-In-MarshGloucestershireCotswoldGL56 0GXGR361373FreeholdHouse2MV-T£73,42968993F1, 18 Trubshaw Way, Moreton-In-MarshGloucestershireCotswoldGL56 0GXGR361373FreeholdFlat1MV-T£55,42868994F2, 18 Trubshaw Way, Moreton-In-MarshGloucestershireCotswoldGL56 0GXGR361373FreeholdFlat1MV-T£55,42868995F3, 18 Trubshaw Way, Moreton-In-MarshGloucestershireCotswoldGL56 0GXGR361373FreeholdFlat1MV-T£55,42868996F4, 18 Trubshaw Way, Moreton-In-MarshGloucestershireCotswoldGL56 0GXGR361373FreeholdFlat1MV-T£55,42868996F3, 18 Trubshaw Way, Moreton-In-MarshGloucestershireCotswoldGL56 0GXGR361373FreeholdFlat1MV-T£55,42868996F5, 18 Trubshaw Way, Moreton-In-MarshGloucestershireCotswoldGL56 0GXGR361373FreeholdFlat2MV-T£5,42868997F5, 18 Trubshaw Way, Moreton-In-MarshGloucestershireCotswoldGL56 0GX <t< td=""><td></td><td></td><td></td><td></td><td></td><td></td><td></td><td></td><td></td><td></td><td></td><td>£158.001</td></t<> | | | | | | | | | | | | £158.001 |
| 6898812, Beaufort Road, Moreton-In-MarshGloucestershireCotswoldGL56 0GWGR365368FreeholdHouse2EUV-SH£90,6006899216, Trubshaw Way, Moreton-In-MarshGloucestershireCotswoldGL56 0GXGR361373FreeholdHouse2MV-T£78,42968993F1, 18 Trubshaw Way, Moreton-In-MarshGloucestershireCotswoldGL56 0GXGR361373FreeholdFlat1MV-T£55,42868994F2, 18 Trubshaw Way, Moreton-In-MarshGloucestershireCotswoldGL56 0GXGR361373FreeholdFlat1MV-T£55,42868995F3, 18 Trubshaw Way, Moreton-In-MarshGloucestershireCotswoldGL56 0GXGR361373FreeholdFlat1MV-T£55,42868996F4, 18 Trubshaw Way, Moreton-In-MarshGloucestershireCotswoldGL56 0GXGR361373FreeholdFlat1MV-T£55,42868996F4, 18 Trubshaw Way, Moreton-In-MarshGloucestershireCotswoldGL56 0GXGR361373FreeholdFlat2MV-T£75,42868997F5, 18 Trubshaw Way, Moreton-In-MarshGloucestershireCotswoldGL56 0GXGR361373FreeholdFlat2MV-T£71,03968997F5, 18 Trubshaw Way, Moreton-In-MarshGloucestershireCotswoldGL56 0GXGR361373FreeholdFlat2MV-T£71,03968997F5, 18 Trubshaw Way, Moreton-In-MarshGloucestershireCotswoldGL56 0GX | | -, | | | | | | | - | | | £175,799 |
| 6899216, Trubshaw Way, Moreton-In-MarshGloucestershireCotswoldGL56 0GXGR361373FreeholdHouse2MV-Tf78,42968993F1, 18 Trubshaw Way, Moreton-In-MarshGloucestershireCotswoldGL56 0GXGR361373FreeholdFlat1MV-Tf55,42868994F2, 18 Trubshaw Way, Moreton-In-MarshGloucestershireCotswoldGL56 0GXGR361373FreeholdFlat1MV-Tf55,42868995F3, 18 Trubshaw Way, Moreton-In-MarshGloucestershireCotswoldGL56 0GXGR361373FreeholdFlat1MV-Tf55,42868996F4, 18 Trubshaw Way, Moreton-In-MarshGloucestershireCotswoldGL56 0GXGR361373FreeholdFlat1MV-Tf55,42868997F5, 18 Trubshaw Way, Moreton-In-MarshGloucestershireCotswoldGL56 0GXGR361373FreeholdFlat2MV-Tf71,03968997F5, 18 Trubshaw Way, Moreton-In-MarshGloucestershireCotswoldGL56 0GXGR361373FreeholdFlat2MV-Tf71,039 | | | | | | | | | - | | | 22.3,735 |
| 68993F1, 18 Trubshaw Way, Moreton-In-MarshGloucestershireCotswoldGL56 0GXGR361373FreeholdFlat1MV-T£55,42868994F2, 18 Trubshaw Way, Moreton-In-MarshGloucestershireCotswoldGL56 0GXGR361373FreeholdFlat1MV-T£55,42868995F3, 18 Trubshaw Way, Moreton-In-MarshGloucestershireCotswoldGL56 0GXGR361373FreeholdFlat1MV-T£55,42868996F4, 18 Trubshaw Way, Moreton-In-MarshGloucestershireCotswoldGL56 0GXGR361373FreeholdFlat2MV-T£73,42868997F5, 18 Trubshaw Way, Moreton-In-MarshGloucestershireCotswoldGL56 0GXGR361373FreeholdFlat2MV-T£71,03968997F5, 18 Trubshaw Way, Moreton-In-MarshGloucestershireCotswoldGL56 0GXGR361373FreeholdFlat2MV-T£71,039 | | | | | | | | | | | | £142,688 |
| 68994F2, 18 Trubshaw Way, Moreton-In-MarshGloucestershireCotswoldGL56 0GXGR361373FreeholdFlat1MV-Tf55, 42868995F3, 18 Trubshaw Way, Moreton-In-MarshGloucestershireCotswoldGL56 0GXGR361373FreeholdFlat1MV-Tf55, 42868996F4, 18 Trubshaw Way, Moreton-In-MarshGloucestershireCotswoldGL56 0GXGR361373FreeholdFlat2MV-Tf71, 38968997F5, 18 Trubshaw Way, Moreton-In-MarshGloucestershireCotswoldGL56 0GXGR361373FreeholdFlat2MV-Tf71, 039 | | | | | | | | | | | | £88,987 |
| 68995 F3, 18 Trubshaw Way, Moreton-In-Marsh Gloucestershire Cotswold GL56 0GX GR361373 Freehold Flat 1 MV-T £55,428 68996 F4, 18 Trubshaw Way, Moreton-In-Marsh Gloucestershire Cotswold GL56 0GX GR361373 Freehold Flat 2 MV-T £71,389 68997 F5, 18 Trubshaw Way, Moreton-In-Marsh Gloucestershire Cotswold GL56 0GX GR361373 Freehold Flat 2 MV-T £71,039 | | | | | | | | | - | | | £88,987 £88,987 |
| 68996 F4, 18 Trubshaw Way, Moreton-In-Marsh Gloucestershire Cotswold GL56 0GX GR361373 Freehold Flat 2 MV-T £71,389 68997 F5, 18 Trubshaw Way, Moreton-In-Marsh Gloucestershire Cotswold GL56 0GX GR361373 Freehold Flat 2 MV-T £71,039 | | | | | | | | | = | | | |
| 68997 F5, 18 Trubshaw Way, Moreton-In-Marsh Gloucestershire Cotswold GL56 0GX GR361373 Freehold Flat 2 MV-T £71,039 | | | | | | | | | | | | £88,987 |
| | | | | | | | | | | | | £123,213 |
| b8998 Fb, 18 irubsnaw way, moreton-in-marsn Gloucestershire Cotswold GL56 UGX GR361373 Freehold Flat 2 MV-T £71,391 | | | | | | | | | - | | | £123,213 |
| | 68338 | F6, 18 Trubshaw Way, Moreton-In-Marsh | Gloucestershire | Cotswold | GL56 UGX | GR361373 | Freehold | Flat | 2 | MV-I | £/1,391 | £123,213 |

| Valuer: | JLL |
|--------------------|---------------------------------------|
| Borrower: | Sovereign Housing Association Limited |
| Issuer: | Sovereign Housing Capital Plc |
| Date of Valuation: | 31 October 2019 |
| | |

| | | | | | | | | Bedroom | Basis of | | |
|----------------------|--|-----------------|-----------------|----------|----------------------|------------------------|------------|---------|--------------|--------------------|----------|
| New ActiveH Asset ID | Address | County | Local Authority | Postcode | Title Number | Freehold or Leasehold? | Asset Type | Numbers | Valuation | EUV-SH | MV-T |
| 69000 | 1, Proctor Road, Moreton-In-Marsh | Gloucestershire | Cotswold | GL56 0GY | GR361373 | Freehold | House | 2 | MV-T | £78,420 | £142,672 |
| 69001 | 2, Proctor Road, Moreton-In-Marsh | Gloucestershire | Cotswold | GL56 0GZ | GR361373 | Freehold | House | 4 | MV-T | £99,552 | £181,117 |
| 69002 | 3, Proctor Road, Moreton-In-Marsh | Gloucestershire | Cotswold | GL56 0GY | GR361373 | Freehold | House | 4 | MV-T | £99,631 | £181,262 |
| 69003 | 4, Proctor Road, Moreton-In-Marsh | Gloucestershire | Cotswold | GL56 0GZ | GR361373 | Freehold | House | 3 | MV-T | £89,026 | £161,967 |
| 69004 | 6, Proctor Road, Moreton-In-Marsh | Gloucestershire | Cotswold | GL56 0GZ | GR361373 | Freehold | House | 3 | MV-T | £89,026 | £161,967 |
| 69005 | 10, Proctor Road, Moreton-In-Marsh | Gloucestershire | Cotswold | GL56 0GZ | GR361373 | Freehold | House | 4 | MV-T | £99,552 | £181,117 |
| 69016 | 13, Lysander Way, Moreton-In-Marsh | Gloucestershire | Cotswold | GL56 0GD | GR365368 | Freehold | House | 3 | EUV-SH | £112,500 | |
| 69017 | 14, Lysander Way, Moreton-In-Marsh | Gloucestershire | Cotswold | GL56 0GF | GR366065 | Freehold | House | 3 | MV-T | £89,032 | £161,978 |
| 69018 | 15, Lysander Way, Moreton-In-Marsh | Gloucestershire | Cotswold | GL56 0GD | GR365368 | Freehold | House | 3 | EUV-SH | £37,500 | , |
| 69020 | 18, Lysander Way, Moreton-In-Marsh | Gloucestershire | Cotswold | GL56 0GF | GR366065 | Freehold | House | 2 | MV-T | £78,429 | £142,688 |
| 69021 | 19, Lysander Way, Moreton-In-Marsh | Gloucestershire | Cotswold | GL56 0GD | GR365368 | Freehold | House | 2 | EUV-SH | £98,100 | 2112,000 |
| 69022 | 20, Lysander Way, Moreton-In-Marsh | Gloucestershire | Cotswold | GL56 0GF | GR366065 | Freehold | House | 2 | MV-T | £78,043 | £141.986 |
| 69023 | 22, Lysander Way, Moreton-In-Marsh | Gloucestershire | Cotswold | GL56 0GF | GR366065 | Freehold | House | 2 | MV-T | £78,429 | £142,688 |
| 69024 | 31, Lysander Way, Moreton-In-Marsh | Gloucestershire | Cotswold | GL56 0GD | GR376457 | Freehold | House | 3 | MV-T | £89,020 | £161,957 |
| 69025 | 33, Lysander Way, Moreton-In-Marsh | Gloucestershire | Cotswold | GL56 0GD | GR376457 | Freehold | House | 4 | MV-T | £99,404 | £180,849 |
| 69026 | 35, Lysander Way, Moreton-In-Marsh | Gloucestershire | Cotswold | GL56 0GD | GR376457 | Freehold | House | 3 | MV-T | £99,404 £88,811 | £161,576 |
| 69027 | | Gloucestershire | Cotswold | GL56 0GD | GR376457 | Freehold | Flat | 2 | EUV-SH | £72,900 | 1101,570 |
| 69028 | 37, Lysander Way, Moreton-In-Marsh 39, Lysander Way, Moreton-In-Marsh | Gloucestershire | Cotswold | GL56 0GD | GR376457 GR376457 | Freehold | House | 2 | MV-T | £72,900 £88,811 | £161,576 |
| 69028 69029 | | | | | | | | 3 | | £88,811 £88,811 | |
| | 41, Lysander Way, Moreton-In-Marsh | Gloucestershire | Cotswold | GL56 0GD | GR376457 | Freehold | House | | MV-T | | £161,576 |
| 69030 | 42, Lysander Way, Moreton-In-Marsh | Gloucestershire | Cotswold | GL56 0GF | GR377120 | Freehold | House | 2 3 | MV-T MV-T | £78,429 | £142,688 |
| 69031 | 43, Lysander Way, Moreton-In-Marsh | Gloucestershire | Cotswold | GL56 0GD | GR376457 | Freehold | House | 3 | MV-T | £88,811 | £161,576 |
| 69032 | 44, Lysander Way, Moreton-In-Marsh | Gloucestershire | Cotswold | GL56 0GF | GR377120 | Freehold | House | - | | £78,429 | £142,688 |
| 69033 | 45, Lysander Way, Moreton-In-Marsh | Gloucestershire | Cotswold | GL56 0GD | GR376457 | Freehold | House | 3 | MV-T | £89,020 | £161,957 |
| 69034 | 46, Lysander Way, Moreton-In-Marsh | Gloucestershire | Cotswold | GL56 0GF | GR377120 | Freehold | House | 2 | MV-T | £78,429 | £142,688 |
| 69035 | 48, Lysander Way, Moreton-In-Marsh | Gloucestershire | Cotswold | GL56 0GF | GR377120 | Freehold | House | 3 | MV-T | £88,811 | £161,576 |
| 69037 | 50, Lysander Way, Moreton-In-Marsh | Gloucestershire | Cotswold | GL56 0GF | GR377120 | Freehold | House | 3 | MV-T | £89,020 | £161,957 |
| 69039 | 52, Lysander Way, Moreton-In-Marsh | Gloucestershire | Cotswold | GL56 0GF | GR377120 | Freehold | House | 3 | MV-T | £88,811 | £161,576 |
| 69044 | 61, Lysander Way, Moreton-In-Marsh | Gloucestershire | Cotswold | GL56 0GD | GR371006 | Freehold | House | 3 | EUV-SH | £112,500 | |
| 69045 | 63, Lysander Way, Moreton-In-Marsh | Gloucestershire | Cotswold | GL56 0GD | GR371006 | Freehold | House | 3 | EUV-SH | £112,500 | |
| 69048 | 1, Halifax Way, Moreton-In-Marsh | Gloucestershire | Cotswold | GL56 0GN | GR366065 | Freehold | House | 4 | MV-T | £99,631 | £181,262 |
| 69049 | F1, 2 Halifax Way, Moreton-In-Marsh | Gloucestershire | Cotswold | GL56 0GL | GR366065 | Freehold | Flat | 2 | MV-T | £71,144 | £123,213 |
| 69050 | F2, 2 Halifax Way, Moreton-In-Marsh | Gloucestershire | Cotswold | GL56 0GL | GR366065 | Freehold | Flat | 2 | MV-T | £71,384 | £123,213 |
| 69051 | F3, 2 Halifax Way, Moreton-In-Marsh | Gloucestershire | Cotswold | GL56 0GL | GR366065 | Freehold | Flat | 2 | MV-T | £71,384 | £123,213 |
| 69052 | F4, 2 Halifax Way, Moreton-In-Marsh | Gloucestershire | Cotswold | GL56 0GL | GR366065 | Freehold | Flat | 1 | MV-T | £55,428 | £88,987 |
| 69053 | F5, 2 Halifax Way, Moreton-In-Marsh | Gloucestershire | Cotswold | GL56 0GL | GR366065 | Freehold | Flat | 1 | MV-T | £55,428 | £88,987 |
| 69054 | F6, 2 Halifax Way, Moreton-In-Marsh | Gloucestershire | Cotswold | GL56 0GL | GR366065 | Freehold | Flat | 1 | MV-T | £55,428 | £88,987 |
| 69055 | F7, 2 Halifax Way, Moreton-In-Marsh | Gloucestershire | Cotswold | GL56 0GL | GR366065 | Freehold | Flat | 2 | MV-T | £71,543 | £123,213 |
| 69056 | F8, 2 Halifax Way, Moreton-In-Marsh | Gloucestershire | Cotswold | GL56 0GL | GR366065 | Freehold | Flat | 2 | MV-T | £70,938 | £123,213 |
| 69057 | F9, 2 Halifax Way, Moreton-In-Marsh | Gloucestershire | Cotswold | GL56 0GL | GR366065 | Freehold | Flat | 2 | MV-T | £70,625 | £123,213 |
| 69058 | 3, Halifax Way, Moreton-In-Marsh | Gloucestershire | Cotswold | GL56 0GN | GR366065 | Freehold | House | 4 | MV-T | £99,631 | £181,262 |
| 69059 | F4, Halifax Way, Moreton-In-Marsh | Gloucestershire | Cotswold | GL56 0GL | GR366065 | Freehold | Flat | 2 | MV-T | £71,384 | £123,213 |
| 69060 | 6, Halifax Way, Moreton-In-Marsh | Gloucestershire | Cotswold | GL56 0GL | GR376245 | Freehold | House | 2 | EUV-SH | £95,200 | |
| 69061 | 8, Halifax Way, Moreton-In-Marsh | Gloucestershire | Cotswold | GL56 0GL | GR376245 | Freehold | House | 2 | EUV-SH | £95,200 | |
| 69062 | 10, Halifax Way, Moreton-In-Marsh | Gloucestershire | Cotswold | GL56 0GL | GR376245 | Freehold | House | 2 | EUV-SH | £95,200 | |
| 69063 | 12, Halifax Way, Moreton-In-Marsh | Gloucestershire | Cotswold | GL56 0GL | GR376245 | Freehold | House | 3 | MV-T | £89,020 | £161,957 |
| 69064 | 14, Halifax Way, Moreton-In-Marsh | Gloucestershire | Cotswold | GL56 0GL | GR376245 | Freehold | House | 2 | MV-T | £72,390 | £131,701 |
| 69065 | 16, Halifax Way, Moreton-In-Marsh | Gloucestershire | Cotswold | GL56 0GL | GR376245 | Freehold | House | 3 | MV-T | £88,811 | £161,576 |
| 69066 | 18, Halifax Way, Moreton-In-Marsh | Gloucestershire | Cotswold | GL56 0GL | GR376245 | Freehold | House | 2 | MV-T | £78,230 | £142,326 |
| 69067 | 20, Halifax Way, Moreton-In-Marsh | Gloucestershire | Cotswold | GL56 0GL | GR376245 | Freehold | House | 2 | MV-T | £78,230 | £142,326 |
| 69068 | 41, Halifax Way, Moreton-In-Marsh | Gloucestershire | Cotswold | GL56 0GN | GR373918 | Freehold | House | 2 | MV-T | £78,230 | £142,326 |
| 69069 | 43, Halifax Way, Moreton-In-Marsh | Gloucestershire | Cotswold | GL56 0GN | GR373918 | Freehold | House | 4 | MV-T | £99,404 | £180,849 |
| 69070 | 45, Halifax Way, Moreton-In-Marsh | Gloucestershire | Cotswold | GL56 0GN | GR373918 | Freehold | House | 2 | MV-T | £78,230 | £142,326 |
| 69071 | 47, Halifax Way, Moreton-In-Marsh | Gloucestershire | Cotswold | GL56 0GN | GR373918 | Freehold | House | 2 | EUV-SH | £91,800 | |
| 69074 | 21, Holymead, Calcot | Berkshire | West Berkshire | RG31 7BP | BK451321 | Freehold | Flat | 2 | MV-T | £80,066 | £145,667 |
| 69075 | 22, Holymead, Calcot | Berkshire | West Berkshire | RG31 7BP | BK451321 | Freehold | House | 4 | MV-T | £107,524 | £230,144 |
| 69077 | 24, Holymead, Calcot | Berkshire | West Berkshire | RG31 7BP | BK451317 | Leasehold | Flat | 2 | EUV-SH | £61,000 | |
| 69078 | 25, Holymead, Calcot | Berkshire | West Berkshire | RG31 7BP | BK451318 | Leasehold | Flat | 2 | EUV-SH | £61,000 | |
| 69079 | 26, Holymead, Calcot | Berkshire | West Berkshire | RG31 7BP | BK451320 | Leasehold | Flat | 1 | EUV-SH | £61,700 | |
| | | | | | | | | | | | |

| Valuer: | JLL |
|--------------------|---------------------------------------|
| Borrower: | Sovereign Housing Association Limited |
| Issuer: | Sovereign Housing Capital Plc |
| Date of Valuation: | 31 October 2019 |
| | |

| | | | | | | | | Bedroom | Basis of | | |
|----------------------|--|-----------------|-----------------|----------|--------------|------------------------|------------|---------|-----------|----------|------|
| New ActiveH Asset ID | Address | County | Local Authority | Postcode | Title Number | Freehold or Leasehold? | Asset Type | Numbers | Valuation | EUV-SH | MV-T |
| 69086 | 32, Amberwood, Ferndown | Dorset | East Dorset | BH22 9JT | DT184329 | Freehold | House | 2 | EUV-SH | £76,600 | - |
| 69087 | 33, Amberwood, Ferndown | Dorset | East Dorset | BH22 9JT | DT184329 | Freehold | House | 2 | EUV-SH | £76,600 | |
| 69088 | 40, Amberwood, Ferndown | Dorset | East Dorset | BH22 9JT | DT182882 | Freehold | House | 2 | EUV-SH | £74,300 | |
| 69089 | 45, Amberwood, Ferndown | Dorset | East Dorset | BH22 9JT | DT183351 | Freehold | House | 3 | EUV-SH | £128,900 | |
| 69092 | F1, Melbourne Court, Seabourne Road | Dorset | Bournemouth | BH5 2HT | DT50783 | Freehold | Flat | 2 | EUV-SH | £50,200 | |
| 69093 | F2, Melbourne Court, Seabourne Road | Dorset | Bournemouth | BH5 2HT | DT50783 | Freehold | Flat | 1 | EUV-SH | £44,700 | |
| 69094 | F3, Melbourne Court, Seabourne Road | Dorset | Bournemouth | BH5 2HT | DT50783 | Freehold | Flat | 2 | EUV-SH | £45,800 | |
| 69096 | F5, Melbourne Court, Seabourne Road | Dorset | Bournemouth | BH5 2HT | DT50783 | Freehold | Flat | 1 | EUV-SH | £44,700 | |
| 69097 | F6, Melbourne Court, Seabourne Road | Dorset | Bournemouth | BH5 2HT | DT50783 | Freehold | Flat | 2 | EUV-SH | £50,200 | |
| 69100 | F10, Melbourne Court, Seabourne Road | Dorset | Bournemouth | BH5 2HT | DT50783 | Freehold | Flat | 1 | EUV-SH | £44,700 | |
| 69100 | F9, Melbourne Court, Seabourne Road | Dorset | Bournemouth | BH5 2HT | DT50783 | Freehold | Flat | 1 | EUV-SH | £44,700 | |
| 69102 | F11, Melbourne Court, Seabourne Road | Dorset | Bournemouth | BH5 2HT | DT50783 | Freehold | Flat | 1 | EUV-SH | £45,800 | |
| 69103 | F12, Melbourne Court, Seabourne Road | Dorset | Bournemouth | BH5 2HT | DT50783 | Freehold | Flat | 1 | EUV-SH | £44,700 | |
| 69106 | F15. Melbourne Court. Seabourne Road | Dorset | Bournemouth | BH5 2HT | DT50783 | Freehold | Flat | 2 | EUV-SH | £50,200 | |
| 69107 | F16, Melbourne Court, Seabourne Road | Dorset | Bournemouth | BH5 2HT | DT50783 | Freehold | Flat | 1 | EUV-SH | £42,700 | |
| 69108 | F17, Melbourne Court, Seabourne Road | Dorset | Bournemouth | BH5 2HT | DT50783 | Freehold | Flat | 2 | EUV-SH | £50,200 | |
| 69109 | F18, Melbourne Court, Seabourne Road | Dorset | Bournemouth | BH5 2HT | DT50783 | Freehold | Flat | 1 | EUV-SH | £45,800 | |
| 69110 | F19, Melbourne Court, Seabourne Road | Dorset | Bournemouth | BH5 2HT | DT50783 | Freehold | Flat | 1 | EUV-SH | £44,700 | |
| 69112 | F21, Melbourne Court, Seabourne Road | Dorset | Bournemouth | BH5 2HT | DT50783 | Freehold | Flat | 1 | EUV-SH | £43,500 | |
| 69114 | F1, Overcombe Court, 22 St Johns Road | Dorset | Bournemouth | BH5 1EW | DT77237 | Freehold | Flat | 1 | EUV-SH | £38,600 | |
| 69115 | F2, Overcombe Court, 22 St Johns Road | Dorset | Bournemouth | BH5 1EW | DT77237 | Freehold | Flat | 2 | EUV-SH | £45,900 | |
| 69121 | F8, Overcombe Court, 22 St Johns Road | Dorset | Bournemouth | BH5 1EW | DT77237 | Freehold | Flat | 2 | EUV-SH | £45,900 | |
| 69123 | F10, Overcombe Court, 22 St Johns Road | Dorset | Bournemouth | BH5 1EW | DT77237 | Freehold | Flat | 2 | EUV-SH | £45,900 | |
| 69127 | F14, Overcombe Court, 22 St Johns Road | Dorset | Bournemouth | BH5 1EW | DT77237 | Freehold | Flat | 2 | EUV-SH | £45,900 | |
| 69128 | F15. Overcombe Court, 22 St Johns Road | Dorset | Bournemouth | BH5 1EW | DT77237 | Freehold | Flat | 2 | EUV-SH | £45,900 | |
| 69129 | F16, Overcombe Court, 22 St Johns Road | Dorset | Bournemouth | BH5 1EW | DT77237 | Freehold | Flat | 2 | EUV-SH | £45,900 | |
| 69131 | F18, Overcombe Court, 22 St Johns Road | Dorset | Bournemouth | BH5 1EW | DT77237 | Freehold | Flat | 2 | EUV-SH | £45,900 | |
| 69134 | F21, Overcombe Court, 22 St Johns Road | Dorset | Bournemouth | BH5 1EW | DT77237 | Freehold | Flat | 2 | EUV-SH | £45,900 | |
| 69135 | F22, Overcombe Court, 22 St Johns Road | Dorset | Bournemouth | BH5 1EW | DT77237 | Freehold | Flat | 2 | EUV-SH | £45,900 | |
| 69137 | F24, Overcombe Court, 22 St Johns Road | Dorset | Bournemouth | BH5 1EW | DT77237 | Freehold | Flat | 2 | EUV-SH | £45,900 | |
| 69138 | F25, Overcombe Court, 22 St Johns Road | Dorset | Bournemouth | BH5 1EW | DT77237 | Freehold | Flat | 1 | EUV-SH | £38,600 | |
| 69139 | F26, Overcombe Court, 22 St Johns Road | Dorset | Bournemouth | BH5 1EW | DT77237 | Freehold | Flat | 2 | EUV-SH | £45,900 | |
| 69141 | F28, Overcombe Court, 22 St Johns Road | Dorset | Bournemouth | BH5 1EW | DT77237 | Freehold | Flat | 1 | EUV-SH | £38,600 | |
| 69143 | F30, Overcombe Court, 22 St Johns Road | Dorset | Bournemouth | BH5 1EW | DT77237 | Freehold | Flat | 1 | EUV-SH | £38,600 | |
| 69147 | 52, Graces Field, Stratford Road | Gloucestershire | Stroud | GL5 4EN | GR359397 | Freehold | Flat | 1 | EUV-SH | £55,208 | |
| 69148 | 53, Graces Field, Stratford Road | Gloucestershire | Stroud | GL5 4EN | GR359397 | Freehold | Flat | 1 | EUV-SH | £55,208 | |
| 69149 | 54, Graces Field, Stratford Road | Gloucestershire | Stroud | GL5 4EN | GR359397 | Freehold | Flat | 1 | EUV-SH | £55,208 | |
| 69150 | 55, Graces Field, Stratford Road | Gloucestershire | Stroud | GL5 4EN | GR359397 | Freehold | Flat | 1 | EUV-SH | £55,208 | |
| 69151 | 56, Graces Field, Stratford Road | Gloucestershire | Stroud | GL5 4EN | GR359397 | Freehold | Flat | 1 | EUV-SH | £55,208 | |
| 69152 | 57, Graces Field, Stratford Road | Gloucestershire | Stroud | GL5 4EN | GR359397 | Freehold | Flat | 1 | EUV-SH | £55,208 | |
| 69154 | 59, Graces Field, Stratford Road | Gloucestershire | Stroud | GL5 4EN | GR359397 | Freehold | House | 2 | EUV-SH | £55,700 | |
| 69155 | 60, Graces Field, Stratford Road | Gloucestershire | Stroud | GL5 4EN | GR359397 | Freehold | House | 2 | EUV-SH | £60,700 | |
| 69156 | 61, Graces Field, Stratford Road | Gloucestershire | Stroud | GL5 4EN | GR359397 | Freehold | House | 2 | EUV-SH | £60,700 | |
| 69157 | 62, Graces Field, Stratford Road | Gloucestershire | Stroud | GL5 4EN | GR359397 | Freehold | House | 4 | EUV-SH | £90,813 | |
| 69158 | 63, Graces Field, Stratford Road | Gloucestershire | Stroud | GL5 4EN | GR359397 | Freehold | House | 4 | EUV-SH | £90,813 | |
| 69159 | 64, Graces Field, Stratford Road | Gloucestershire | Stroud | GL5 4EN | GR359397 | Freehold | House | 3 | EUV-SH | £66,600 | |
| 69160 | 65, Graces Field, Stratford Road | Gloucestershire | Stroud | GL5 4EN | GR359397 | Freehold | House | 3 | EUV-SH | £67,300 | |
| 69175 | 4, Sharwood Place, Newbury | Berkshire | West Berkshire | RG14 6EJ | BK445369 | Freehold | House | 4 | EUV-SH | £111,323 | |
| 69176 | 5, Sharwood Place, Newbury | Berkshire | West Berkshire | RG14 6EJ | BK445369 | Freehold | House | 4 | EUV-SH | £111,323 | |
| 69177 | F1, Rutherford House, Fifth Road | Berkshire | West Berkshire | RG14 6DL | BK445369 | Freehold | Flat | 1 | EUV-SH | £75,998 | |
| 69178 | F2, Rutherford House, Fifth Road | Berkshire | West Berkshire | RG14 6DL | BK445369 | Freehold | Flat | 1 | EUV-SH | £75,986 | |
| 69179 | F3, Rutherford House, Fifth Road | Berkshire | West Berkshire | RG14 6DL | BK445369 | Freehold | Flat | 1 | EUV-SH | £75,894 | |
| 69180 | F4, Rutherford House, Fifth Road | Berkshire | West Berkshire | RG14 6DL | BK445369 | Freehold | Flat | 1 | EUV-SH | £75,894 | |
| 69283 | 4, Underhay Close, Dawlish | Devon | Teignbridge | EX7 OFA | DN626050 | Freehold | House | 2 | EUV-SH | £75,500 | |
| 69284 | 6, Underhay Close, Dawlish | Devon | Teignbridge | EX7 OFA | DN626050 | Freehold | House | 2 | EUV-SH | £76,700 | |
| 69285 | 8, Underhay Close, Dawlish | Devon | Teignbridge | EX7 OFA | DN626050 | Freehold | House | 3 | EUV-SH | £89,300 | |
| 69286 | 12, Underhay Close, Dawlish | Devon | Teignbridge | EX7 OFA | DN626050 | Freehold | House | 3 | EUV-SH | £89,300 | |
| 69287 | 14, Underhay Close, Dawlish | Devon | Teignbridge | EX7 OFA | DN626050 | Freehold | House | 3 | EUV-SH | £99,000 | |
| | , ,, | | | | | | | - | | | |

| Valuer: | JLL |
|--------------------|---------------------------------------|
| Borrower: | Sovereign Housing Association Limited |
| Issuer: | Sovereign Housing Capital Plc |
| Date of Valuation: | 31 October 2019 |

| | | | | | | | | Bedroom | Basis of | | |
|----------------------|--|-----------------|-----------------|--------------------|----------------------|------------------------|----------------|---------|------------------|----------------------|------|
| New ActiveH Asset ID | Address | County | Local Authority | Postcode | Title Number | Freehold or Leasehold? | Asset Type | Numbers | Valuation | EUV-SH | MV-T |
| 69288 | 35, Carhaix Way, Dawlish | Devon | Teignbridge | EX7 ORR | DN626050 | Freehold | Flat | 2 | EUV-SH | £65,900 | |
| 69289 | 37, Carhaix Way, Dawlish | Devon | Teignbridge | EX7 ORR | DN626050 | Freehold | Flat | 2 | EUV-SH | £65,900 | |
| 69290 | 39, Carhaix Way, Dawlish | Devon | Teignbridge | EX7 ORR | DN626050 | Freehold | Flat | 2 | EUV-SH | £56,300 | |
| 69291 | 41, Carhaix Way, Dawlish | Devon | Teignbridge | EX7 ORR | DN626050 | Freehold | Flat | 2 | EUV-SH | £65,900 | |
| 69292 | 43, Carhaix Way, Dawlish | Devon | Teignbridge | EX7 ORR | DN626050 | Freehold | Flat | 2 | EUV-SH | £63,500 | |
| 69293 | 45, Carhaix Way, Dawlish | Devon | Teignbridge | EX7 ORR | DN626050 | Freehold | Flat | 2 | EUV-SH | £76,900 | |
| 69294 | 47, Carhaix Way, Dawlish | Devon | Teignbridge | EX7 ORR | DN626050 | Freehold | Flat | 2 | EUV-SH | £65,900 | |
| 69295 | 49, Carhaix Way, Dawlish | Devon | Teignbridge | EX7 ORR | DN626050 | Freehold | Flat | 2 | EUV-SH | £54,900 | |
| 69296 | 51, Carhaix Way, Dawlish | Devon | Teignbridge | EX7 ORR | DN626050 | Freehold | Flat | 2 | EUV-SH | £65,900 | |
| 69297 | 80, Carhaix Way, Dawlish | Devon | Teignbridge | EX7 OER | DN649148 | Freehold | House | 2 | EUV-SH | £93,082 | |
| 69298 | 82, Carhaix Way, Dawlish | Devon | Teignbridge | EX7 OER | DN649148 | Freehold | House | 2 | EUV-SH | £90,865 | |
| 69299 | 84, Carhaix Way, Dawlish | Devon | Teignbridge | EX7 OER | DN649148 | Freehold | House | 2 | EUV-SH | £90,865 | |
| 69300 | 86, Carhaix Way, Dawlish | Devon | Teignbridge | EX7 OER | DN649148 | Freehold | House | 2 | EUV-SH | £87,499 | |
| 69301 | 88, Carhaix Way, Dawlish | Devon | Teignbridge | EX7 OER | DN649148 | Freehold | House | 2 | EUV-SH | £87,499 | |
| 69302 | 90, Carhaix Way, Dawlish | Devon | Teignbridge | EX7 OER | DN649148 | Freehold | House | 2 | EUV-SH | £90,865 | |
| 69303 | 92, Carhaix Way, Dawlish | Devon | Teignbridge | EX7 OER | DN651173 | Freehold | Flat | 2 | EUV-SH | £77,406 | |
| 69304 | 94, Carhaix Way, Dawlish | Devon | Teignbridge | EX7 OER | DN651173 | Freehold | Flat | 2 | EUV-SH | £78,373 | |
| 69305 | 96, Carhaix Way, Dawlish | Devon | Teignbridge | EX7 OER | DN651173 | Freehold | Flat | 2 | EUV-SH | £82,494 | |
| 69306 | 98, Carhaix Way, Dawlish 98, Carhaix Way, Dawlish | Devon | Teignbridge | EX7 OER | DN651173 | Freehold | Flat | 2 | EUV-SH | £82,494 | |
| 69307 | 100, Carhaix Way, Dawlish | Devon | Teignbridge | EX7 OER | DN651173 | Freehold | Flat | 2 | EUV-SH | £77,406 | |
| 69308 | 102, Carhaix Way, Dawlish | Devon | Teignbridge | EX7 OER | DN651173 | Freehold | Flat | 2 | EUV-SH | £80,773 | |
| 69309 | 102, Carhaix Way, Dawlish 104, Carhaix Way, Dawlish | Devon | Teignbridge | EX7 OER | DN651173 | Freehold | Flat | 2 | EUV-SH | £82,494 | |
| 69310 | 106, Carhaix Way, Dawlish | Devon | Teignbridge | EX7 OER | DN651173 | Freehold | Flat | 2 | EUV-SH | £82,494 | |
| 69311 | 108, Carhaix Way, Dawlish | Devon | Teignbridge | EX7 OER | DN651173 | Freehold | Flat | 2 | EUV-SH | £82,494 | |
| 69312 | | Devon | | EX7 OER | DN652075 | | | 2 | EUV-SH | | |
| 69313 | 110, Carhaix Way, Dawlish | Devon | Teignbridge | EX7 OER | DN652075 | Freehold Freehold | House House | 3 | EUV-SH EUV-SH | £104,331 | |
| 69314 | 112, Carhaix Way, Dawlish | | Teignbridge | EX7 OER | DN652075 | | | 3 | EUV-SH EUV-SH | £104,331 £104,331 | |
| 69314 69315 | 114, Carhaix Way, Dawlish | Devon | Teignbridge | EX7 OER | DN652075 DN652075 | Freehold | House | 3 | EUV-SH EUV-SH | £104,331 £90.865 | |
| 69316 | 116, Carhaix Way, Dawlish | Devon | Teignbridge | EX7 OER EX7 OER | | Freehold | House | 2 | EUV-SH EUV-SH | , | |
| 69317 | 118, Carhaix Way, Dawlish | Devon | Teignbridge | | DN652075 | Freehold | House | 3 | | £104,331 | |
| | 120, Carhaix Way, Dawlish | Devon | Teignbridge | EX7 OER | DN652075 | Freehold | House | 3 | EUV-SH | £104,331 | |
| 69318 | 122, Carhaix Way, Dawlish | Devon | Teignbridge | EX7 OER | DN652075 | Freehold | House | | EUV-SH | £104,331 | |
| 69319 | 124, Carhaix Way, Dawlish | Devon | Teignbridge | EX7 OER | DN652075 | Freehold | House | 3 | EUV-SH | £104,331 | |
| 69320 | 126, Carhaix Way, Dawlish | Devon | Teignbridge | EX7 OER | DN652075 | Freehold | House | 3 | EUV-SH | £104,331 | |
| 69349 | 8, Washpool Road, Bishops Cleeve | Gloucestershire | Tewkesbury | GL52 8EU | GR369701 | Freehold | House | 3 | EUV-SH | £155,440 | |
| 69350 | 10, Washpool Road, Bishops Cleeve | Gloucestershire | Tewkesbury | GL52 8EU | GR369700 | Freehold | House | 2 | EUV-SH | £122,716 | |
| 69351 | 12, Washpool Road, Bishops Cleeve | Gloucestershire | Tewkesbury | GL52 8EU | GR369699 | Freehold | House | 2 | EUV-SH | £122,716 | |
| 69352 | 14, Washpool Road, Bishops Cleeve | Gloucestershire | Tewkesbury | GL52 8EU | GR369698 | Freehold | House | 2 | EUV-SH | £120,261 | |
| 69353 | 18, Washpool Road, Bishops Cleeve | Gloucestershire | Tewkesbury | GL52 8EU | GR369697 | Freehold | Flat | 2 | EUV-SH | £118,625 | |
| 69354 | 20, Washpool Road, Bishops Cleeve | Gloucestershire | Tewkesbury | GL52 8EU | GR369693 | Freehold | Flat | 2 | EUV-SH | £118,625 | |
| 69355 | 24, Washpool Road, Bishops Cleeve | Gloucestershire | Tewkesbury | GL52 8EU | GR372050 | Freehold | House | 2 | EUV-SH | £126,806 | |
| 69356 | 25, Washpool Road, Bishops Cleeve | Gloucestershire | Tewkesbury | GL52 8EX | GR365605 | Freehold | Bungalow | 2 | EUV-SH | £85,718 | |
| 69357 | 26, Washpool Road, Bishops Cleeve | Gloucestershire | Tewkesbury | GL52 8EU | GR372049 | Freehold | House | 2 | EUV-SH | £122,716 | |
| 69358 | 27, Washpool Road, Bishops Cleeve | Gloucestershire | Tewkesbury | GL52 8EX | GR365605 | Freehold | Bungalow | 3 | EUV-SH | £93,841 | |
| 69359 | 29, Washpool Road, Bishops Cleeve | Gloucestershire | Tewkesbury | GL52 8EX | GR365605 | Freehold | Bungalow | 2 | EUV-SH | £85,482 | |
| 69360 | 31, Washpool Road, Bishops Cleeve | Gloucestershire | Tewkesbury | GL52 8EX | GR365683 | Freehold | Flat | 2 | EUV-SH | £45,000 | |
| 69361 | 33, Washpool Road, Bishops Cleeve | Gloucestershire | Tewkesbury | GL52 8EX | GR365683 | Freehold | Flat | 1 | EUV-SH | £55,208 | |
| 69362 | 35, Washpool Road, Bishops Cleeve | Gloucestershire | Tewkesbury | GL52 8EX | GR365683 | Freehold | Flat | 1 | EUV-SH | £55,208 | |
| 69363 | 37, Washpool Road, Bishops Cleeve | Gloucestershire | Tewkesbury | GL52 8EX | GR365683 | Freehold | House | 3 | EUV-SH | £91,872 | |
| 69364 | 39, Washpool Road, Bishops Cleeve | Gloucestershire | Tewkesbury | GL52 8EX | GR365683 | Freehold | House | 3 | EUV-SH | £91,872 | |
| 69365 | 41, Washpool Road, Bishops Cleeve | Gloucestershire | Tewkesbury | GL52 8EX | GR365605 | Freehold | House | 2 | EUV-SH | £26,900 | |
| 69366 | 43, Washpool Road, Bishops Cleeve | Gloucestershire | Tewkesbury | GL52 8EX | GR365605 | Freehold | House | 2 | EUV-SH | £52,800 | |
| 69368 | 47, Washpool Road, Bishops Cleeve | Gloucestershire | Tewkesbury | GL52 8EX | GR365605 | Freehold | House | 2 | EUV-SH | £52,800 | |
| 69369 | 49, Washpool Road, Bishops Cleeve | Gloucestershire | Tewkesbury | GL52 8EX | GR365605 | Freehold | Flat | 2 | EUV-SH | £46,400 | |
| 69370 | 53, Washpool Road, Bishops Cleeve | Gloucestershire | Tewkesbury | GL52 8EX | GR369702 | Freehold | House | 2 | EUV-SH | £120,261 | |
| 69371 | 57, Washpool Road, Bishops Cleeve | Gloucestershire | Tewkesbury | GL52 8EX | GR365605 | Freehold | House | 5 | EUV-SH | £106,614 | |
| 69372 | 59, Washpool Road, Bishops Cleeve | Gloucestershire | Tewkesbury | GL52 8EX | GR365605 | Freehold | House | 4 | EUV-SH | £107,393 | |
| 69373 | 61, Washpool Road, Bishops Cleeve | Gloucestershire | Tewkesbury | GL52 8EX | GR365605 | Freehold | Flat | 2 | EUV-SH | £43,200 | |
| 69374 | 63, Washpool Road, Bishops Cleeve | Gloucestershire | Tewkesbury | GL52 8EX | GR365605 | Freehold | Flat | 2 | EUV-SH | £43,200 | |
| | | | | | | | | | | | |

| JLL |
|---------------------------------------|
| Sovereign Housing Association Limited |
| Sovereign Housing Capital Plc |
| 31 October 2019 |
| |

| | | | | | | | | Bedroom | Basis of | | |
|----------------------|--|-----------|------------------------|----------------------|----------------------|------------------------|------------|---------|-----------|--------------------|--------------------|
| New ActiveH Asset ID | Address | County | Local Authority | Postcode | Title Number | Freehold or Leasehold? | Asset Type | Numbers | Valuation | EUV-SH | MV-T |
| 69375 | 1, Woods Pasture, Cranbrook | Devon | East Devon | EX5 7DQ | DN628696 | Freehold | House | 3 | EUV-SH | £91,500 | |
| 69376 | 7, Woods Pasture, Cranbrook | Devon | East Devon | EX5 7DQ | DN628696 | Freehold | House | 3 | MV-T | £62,712 | £114,093 |
| 69377 | 9, Woods Pasture, Cranbrook | Devon | East Devon | EX5 7DQ | DN628696 | Freehold | House | 2 | MV-T | £61,484 | £111,859 |
| 69378 | 11, Woods Pasture, Cranbrook | Devon | East Devon | EX5 7DQ | DN628696 | Freehold | House | 2 | MV-T | £61,484 | £111,859 |
| 69379 | 5, Brooks Warren, Cranbrook | Devon | East Devon | EX5 7AH | DN634615 | Freehold | House | 2 | EUV-SH | £64,700 | |
| 69380 | 7, Brooks Warren, Cranbrook | Devon | East Devon | EX5 7AH | DN634615 | Freehold | House | 3 | EUV-SH | £84,500 | |
| 69381 | 10, Brooks Warren, Cranbrook | Devon | East Devon | EX5 7AJ | DN628696 | Freehold | House | 3 | EUV-SH | £85,500 | |
| 69382 | 12, Brooks Warren, Cranbrook | Devon | East Devon | EX5 7AJ | DN628695 | Freehold | House | 2 | MV-T | £61,484 | £111,859 |
| 69383 | 14, Brooks Warren, Cranbrook | Devon | East Devon | EX5 7AJ | DN628695 | Freehold | House | 2 | MV-T | £61,484 | £111,859 |
| 69384 | 16, Brooks Warren, Cranbrook | Devon | East Devon | EX5 7AJ | DN625831 | Freehold | House | 3 | EUV-SH | £91,500 | , |
| 69385 | 18, Brooks Warren, Cranbrook | Devon | East Devon | EX5 7AJ | DN625831 | Freehold | House | 3 | EUV-SH | £88,700 | |
| 69386 | 20, Brooks Warren, Cranbrook | Devon | East Devon | EX5 7AJ | DN628696 | Freehold | House | 3 | EUV-SH | £97,600 | |
| 69387 | 22, Brooks Warren, Cranbrook | Devon | East Devon | EX5 7AJ | DN628695 | Freehold | House | 2 | EUV-SH | £81,200 | |
| 69388 | 24, Brooks Warren, Cranbrook | Devon | East Devon | EX5 7AJ | DN627399 | Freehold | House | 2 | EUV-SH | £80,000 | |
| 69389 | 26, Brooks Warren, Cranbrook | Devon | East Devon | EX5 7AJ | DN627399 | Freehold | House | 2 | EUV-SH | £80,000 | |
| 69390 | 28, Brooks Warren, Cranbrook | Devon | East Devon | EX5 7AJ | DN627399 | Freehold | House | 3 | EUV-SH | £75,300 | |
| 69391 | 30, Brooks Warren, Cranbrook | | | EX5 7AJ | DN627399 | Freehold | | 3 | EUV-SH | | |
| | | Devon | East Devon | | | | House | 3 | | £90,300 | |
| 69392 | 32, Brooks Warren, Cranbrook | Devon | East Devon | EX5 7AJ | DN627399 | Freehold | House | - | EUV-SH | £80,000 | |
| 69393 | 34, Brooks Warren, Cranbrook | Devon | East Devon | EX5 7AJ | DN627399 | Freehold | House | 2 | EUV-SH | £80,000 | |
| 69394 | 36, Brooks Warren, Cranbrook | Devon | East Devon | EX5 7AJ | DN627399 | Freehold | House | 3 | EUV-SH | £90,300 | |
| 69395 | 38, Brooks Warren, Cranbrook | Devon | East Devon | EX5 7AJ | DN627399 | Freehold | House | 3 | EUV-SH | £103,500 | |
| 69396 | 40, Brooks Warren, Cranbrook | Devon | East Devon | EX5 7AJ | DN627399 | Freehold | House | 3 | EUV-SH | £91,500 | |
| 69397 | 50, Brooks Warren, Cranbrook | Devon | East Devon | EX5 7AJ | DN636241 | Freehold | House | 3 | EUV-SH | £88,700 | |
| 69398 | 27, St Michaels Way, Cranbrook | Devon | East Devon | EX5 7DB | DN636241 | Freehold | House | 4 | MV-T | £81,687 | £148,616 |
| 69399 | 29, St Michaels Way, Cranbrook | Devon | East Devon | EX5 7DB | DN625831 | Freehold | House | 3 | MV-T | £68,920 | £125,389 |
| 69400 | 31, St Michaels Way, Cranbrook | Devon | East Devon | EX5 7DB | DN625831 | Freehold | House | 3 | MV-T | £68,696 | £124,981 |
| 69401 | 33, St Michaels Way, Cranbrook | Devon | East Devon | EX5 7DB | DN625831 | Freehold | House | 3 | MV-T | £68,920 | £125,389 |
| 69402 | 35, St Michaels Way, Cranbrook | Devon | East Devon | EX5 7DB | DN625831 | Freehold | House | 2 | MV-T | £61,485 | £111,861 |
| 69403 | 37, St Michaels Way, Cranbrook | Devon | East Devon | EX5 7DB | DN636241 | Freehold | House | 2 | EUV-SH | £73,200 | |
| 69417 | 14, Birchetts Close, Bracknell | Berkshire | Bracknell Forest | RG42 2DS | BK288768 | Freehold | House | 2 | MV-T | £74,278 | £135,136 |
| 69418 | 16, Bradfields, Bracknell | Berkshire | Bracknell Forest | RG12 9NN | BK191991 | Freehold | House | 3 | MV-T | £76,353 | £150,200 |
| 69419 | 113, Calfridus Way, Bracknell | Berkshire | Bracknell Forest | RG12 9HD | BK190543 | Freehold | House | 2 | MV-T | £71,876 | £140,509 |
| 69420 | 39, Claverdon, Bracknell | Berkshire | Bracknell Forest | RG12 7YN | BK180824 | Freehold | House | 3 | MV-T | £79,820 | £157,467 |
| 69422 | 33, Harrow Way, Wokingham | Berkshire | Wokingham | RG41 5GJ | BK374481 | Freehold | House | 2 | EUV-SH | £75,600 | |
| 69423 | 39, Harrow Way, Wokingham | Berkshire | Wokingham | RG41 5GJ | BK374481 | Freehold | House | 2 | EUV-SH | £75,600 | |
| 69424 | 41, Harrow Way, Wokingham | Berkshire | Wokingham | RG41 5GJ | BK374481 | Freehold | House | 2 | EUV-SH | £75,600 | |
| 69432 | 1, North Town Road, Maidenhead | Berkshire | Windsor And Maidenhead | SL6 7JE | BK353311 | Leasehold | Flat | 1 | EUV-SH | £76,019 | |
| 69436 | 31B, Ray Mill Road West, Maidenhead | Berkshire | Windsor And Maidenhead | SL6 8SA | BK353311 | Leasehold | Flat | 1 | MV-T | £74,211 | £135,015 |
| 69500 | 89, Charter Road, Chippenham | Wiltshire | Wiltshire | SN15 2RD | WT228958 | Freehold | Flat | 1 | MV-T | £49,032 | £78,719 |
| 69501 | 91, Charter Road, Chippenham | Wiltshire | Wiltshire | SN15 2RD | WT228958 | Freehold | Flat | 1 | MV-T | £48,924 | £78,719 |
| 69502 | 93, Charter Road, Chippenham | Wiltshire | Wiltshire | SN15 2RD | WT228958 | Freehold | Flat | 1 | MV-T | £49,032 | £78,719 |
| 69503 | 95, Charter Road, Chippenham | Wiltshire | Wiltshire | SN15 2RD | WT228958 | Freehold | Flat | 1 | MV-T | £49,032 | £78,719 |
| 69504 | 97, Charter Road, Chippenham | Wiltshire | Wiltshire | SN15 2RD | WT228958 | Freehold | Flat | 1 | MV-T | £49,032 | £78,719 |
| 69505 | 99, Charter Road, Chippenham | Wiltshire | Wiltshire | SN15 2RD | WT228958 | Freehold | Flat | 1 | MV-T | £49,032 | £78,719 |
| 69506 | 101, Charter Road, Chippenham | Wiltshire | Wiltshire | SN15 2RE | WT228958 | Freehold | Flat | - | MV-T | £49,032 | £78,719 |
| 69507 | 103, Charter Road, Chippenham | Wiltshire | Wiltshire | SN15 2RE | WT228958 | Freehold | Flat | 1 | MV-T | £49,032 | £78,719 |
| 69508 | 105, Charter Road, Chippenham | Wiltshire | Wiltshire | SN15 2RE | WT228958 | Freehold | Flat | 1 | MV-T | £48,924 | £78,719 |
| 69509 | 105, Charter Road, Chippenham | Wiltshire | Wiltshire | SN15 2RE | WT228958 | Freehold | Flat | 1 | MV-T | £49,032 | £78,719 |
| 69510 | 107, Charter Road, Chippenham 109, Charter Road, Chippenham | Wiltshire | Wiltshire | SN15 2RE SN15 2RF | WT228958 | Freehold | Flat | 2 | MV-T | £53.296 | £85,564 |
| 69510 | 109, Charter Road, Chippenham 111, Charter Road, Chippenham | Wiltshire | Wiltshire | SN15 2RF SN15 2RE | WT228958 WT228958 | Freehold | Flat | 2 | MV-T | £53,296 £53,296 | £85,564 £85,564 |
| | | | | | | | | 2 | MV-T | | |
| 69512 69513 | 113, Charter Road, Chippenham | Wiltshire | Wiltshire | SN15 2RE | WT228958 | Freehold | Flat | | | £53,296 | £85,564 |
| | 115, Charter Road, Chippenham | Wiltshire | Wiltshire | SN15 2RE | WT228958 | Freehold | Flat | 2 | MV-T | £53,296 | £85,564 |
| 69514 | 117, Charter Road, Chippenham | Wiltshire | Wiltshire | SN15 2RE | WT228958 | Freehold | Flat | 1 | MV-T | £49,032 | £78,719 |
| 69515 | 119, Charter Road, Chippenham | Wiltshire | Wiltshire | SN15 2RE | WT228958 | Freehold | Flat | 1 | MV-T | £49,032 | £78,719 |
| 69516 | 121, Charter Road, Chippenham | Wiltshire | Wiltshire | SN15 2RE | WT228958 | Freehold | Flat | 2 | MV-T | £53,296 | £85,564 |
| 69517 | 123, Charter Road, Chippenham | Wiltshire | Wiltshire | SN15 2RE | WT228958 | Freehold | Flat | 2 | MV-T | £53,296 | £85,564 |
| 69518 | 125, Charter Road, Chippenham | Wiltshire | Wiltshire | SN15 2RE | WT228958 | Freehold | Flat | 2 | MV-T | £53,296 | £85,564 |
| 69519 | 127, Charter Road, Chippenham | Wiltshire | Wiltshire | SN15 2RE | WT228958 | Freehold | Flat | 2 | MV-T | £53,296 | £85,564 |
| | | | | | | | | | | | |

| Valuer: | JLL |
|--------------------|---------------------------------------|
| Borrower: | Sovereign Housing Association Limited |
| Issuer: | Sovereign Housing Capital Plc |
| Date of Valuation: | 31 October 2019 |
| | |

| | | | | | | | | Bedroom | Basis of | | |
|----------------------|-------------------------------|-----------|-----------------|----------------------|----------------------|------------------------|--------------|---------|--------------|--------------------|----------|
| New ActiveH Asset ID | Address | County | Local Authority | Postcode | Title Number | Freehold or Leasehold? | Asset Type | Numbers | Valuation | EUV-SH | MV-T |
| 69520 | 129, Charter Road, Chippenham | Wiltshire | Wiltshire | SN15 2RE | WT228958 | Freehold | Flat | 1 | MV-T | £49,032 | £78,719 |
| 69521 | 131, Charter Road, Chippenham | Wiltshire | Wiltshire | SN15 2RE | WT228958 | Freehold | Flat | 1 | MV-T | £47,089 | £78,719 |
| 69522 | 133, Charter Road, Chippenham | Wiltshire | Wiltshire | SN15 2RF | WT228958 | Freehold | House | 3 | MV-T | £67,266 | £122,379 |
| 69523 | 135, Charter Road, Chippenham | Wiltshire | Wiltshire | SN15 2RF | WT228958 | Freehold | Flat | 2 | MV-T | £53,296 | £85,564 |
| 69524 | 137, Charter Road, Chippenham | Wiltshire | Wiltshire | SN15 2RF | WT228958 | Freehold | Flat | 2 | MV-T | £53,296 | £85,564 |
| 69525 | 139, Charter Road, Chippenham | Wiltshire | Wiltshire | SN15 2RF | WT228958 | Freehold | Flat | 2 | MV-T | £53,296 | £85,564 |
| 69526 | 141, Charter Road, Chippenham | Wiltshire | Wiltshire | SN15 2RF | WT228958 | Freehold | Flat | 2 | MV-T | £53,296 | £85,564 |
| 69527 | 143, Charter Road, Chippenham | Wiltshire | Wiltshire | SN15 2RF | WT228958 | Freehold | Flat | 2 | MV-T | £53,296 | £85,564 |
| 69528 | 145, Charter Road, Chippenham | Wiltshire | Wiltshire | SN15 2RF | WT228958 | Freehold | Flat | 2 | MV-T | £53,296 | £85,564 |
| 69529 | 147, Charter Road, Chippenham | Wiltshire | Wiltshire | SN15 2RF | WT228958 | Freehold | Flat | 2 | MV-T | £53,296 | £85,564 |
| 69530 | 149, Charter Road, Chippenham | Wiltshire | Wiltshire | SN15 2RF | WT228958 | Freehold | Flat | 2 | MV-T | £53,296 | £85,564 |
| 69531 | 151, Charter Road, Chippenham | Wiltshire | Wiltshire | SN15 2RF | WT228958 | Freehold | Flat | 1 | MV-T | £48,924 | £78.719 |
| 69532 | 151, Charter Road, Chippenham | | Wiltshire | SN15 2RF | WT228958 | Freehold | Flat | 1 | MV-T | £49,032 | £78,719 |
| | | Wiltshire | | | | | | | | | |
| 69533 | 155, Charter Road, Chippenham | Wiltshire | Wiltshire | SN15 2RF | WT228958 | Freehold | Flat | 1 | MV-T | £49,032 | £78,719 |
| 69534 69535 | 157, Charter Road, Chippenham | Wiltshire | Wiltshire | SN15 2RF SN15 2RF | WT228958 | Freehold Freehold | Flat Flat | 1 | MV-T MV-T | £49,032 £49,032 | £78,719 |
| | 159, Charter Road, Chippenham | Wiltshire | Wiltshire | | WT228958 | | | - | | | £78,719 |
| 69536 | 161, Charter Road, Chippenham | Wiltshire | Wiltshire | SN15 2RF | WT228959 | Freehold | Flat | 1 | MV-T | £49,032 | £78,719 |
| 69537 | 163, Charter Road, Chippenham | Wiltshire | Wiltshire | SN15 2RF | WT228958 | Freehold | Flat | 1 | MV-T | £49,032 | £78,719 |
| 69538 | 165, Charter Road, Chippenham | Wiltshire | Wiltshire | SN15 2RF | WT228958 | Freehold | Flat | 1 | MV-T | £49,032 | £78,719 |
| 69539 | 167, Charter Road, Chippenham | Wiltshire | Wiltshire | SN15 2RF | WT228958 | Freehold | Flat | 1 | MV-T | £49,032 | £78,719 |
| 69540 | 169, Charter Road, Chippenham | Wiltshire | Wiltshire | SN15 2RF | WT228958 | Freehold | Flat | 1 | MV-T | £49,032 | £78,719 |
| 69541 | 171, Charter Road, Chippenham | Wiltshire | Wiltshire | SN15 2RF | WT228958 | Freehold | Flat | 1 | MV-T | £49,032 | £78,719 |
| 69542 | 173, Charter Road, Chippenham | Wiltshire | Wiltshire | SN15 2RF | WT228958 | Freehold | Flat | 1 | MV-T | £49,032 | £78,719 |
| 69543 | 175, Charter Road, Chippenham | Wiltshire | Wiltshire | SN15 2RF | WT228958 | Freehold | Flat | 2 | MV-T | £53,296 | £85,564 |
| 69544 | 177, Charter Road, Chippenham | Wiltshire | Wiltshire | SN15 2RF | WT228958 | Freehold | Flat | 2 | MV-T | £53,296 | £85,564 |
| 69545 | 179, Charter Road, Chippenham | Wiltshire | Wiltshire | SN15 2RF | WT228958 | Freehold | Flat | 2 | MV-T | £53,296 | £85,564 |
| 69546 | 181, Charter Road, Chippenham | Wiltshire | Wiltshire | SN15 2RF | WT228958 | Freehold | Flat | 2 | MV-T | £53,296 | £85,564 |
| 69547 | 183, Charter Road, Chippenham | Wiltshire | Wiltshire | SN15 2RF | WT228958 | Freehold | Flat | 1 | MV-T | £49,032 | £78,719 |
| 69548 | 185, Charter Road, Chippenham | Wiltshire | Wiltshire | SN15 2RF | WT228958 | Freehold | Flat | 1 | MV-T | £49,032 | £78,719 |
| 69549 | 187, Charter Road, Chippenham | Wiltshire | Wiltshire | SN15 2RF | WT228958 | Freehold | Flat | 2 | MV-T | £53,296 | £85,564 |
| 69550 | 189, Charter Road, Chippenham | Wiltshire | Wiltshire | SN15 2RF | WT228958 | Freehold | Flat | 2 | MV-T | £53,296 | £85,564 |
| 69551 | 191, Charter Road, Chippenham | Wiltshire | Wiltshire | SN15 2RF | WT228958 | Freehold | Flat | 2 | MV-T | £53,296 | £85,564 |
| 69552 | 193, Charter Road, Chippenham | Wiltshire | Wiltshire | SN15 2RF | WT228958 | Freehold | Flat | 2 | MV-T | £53,296 | £85,564 |
| 69553 | 195, Charter Road, Chippenham | Wiltshire | Wiltshire | SN15 2RF | WT228958 | Freehold | Flat | 1 | MV-T | £49,032 | £78,719 |
| 69554 | 197, Charter Road, Chippenham | Wiltshire | Wiltshire | SN15 2RF | WT228958 | Freehold | Flat | 1 | MV-T | £49,032 | £78,719 |
| 69555 | 199, Charter Road, Chippenham | Wiltshire | Wiltshire | SN15 2RF | WT228958 | Freehold | Flat | 2 | MV-T | £53,296 | £85,564 |
| 69556 | 201, Charter Road, Chippenham | Wiltshire | Wiltshire | SN15 2RF | WT228958 | Freehold | Flat | 2 | MV-T | £53,296 | £85,564 |
| 69557 | 203, Charter Road, Chippenham | Wiltshire | Wiltshire | SN15 2RF | WT228958 | Freehold | Flat | 2 | MV-T | £53,296 | £85,564 |
| 69558 | 205, Charter Road, Chippenham | Wiltshire | Wiltshire | SN15 2RF | WT228958 | Freehold | Flat | 2 | MV-T | £53,296 | £85,564 |
| 69559 | 207, Charter Road, Chippenham | Wiltshire | Wiltshire | SN15 2RF | WT228958 | Freehold | Flat | 1 | MV-T | £49,032 | £78,719 |
| 69560 | 209, Charter Road, Chippenham | Wiltshire | Wiltshire | SN15 2RF | WT228958 | Freehold | Flat | 1 | MV-T | £49,032 | £78,719 |
| 69686 | 1, Kings Court, Kings Street | Wiltshire | Wiltshire | BA12 8JP | WT185101 | Freehold | Flat | 1 | MV-T | £33,813 | £47,404 |
| 69687 | 2, Kings Court, Kings Street | Wiltshire | Wiltshire | BA12 8JP | WT185101 | Freehold | Flat | 1 | MV-T | £33,813 | £47,404 |
| 69688 | 3, Kings Court, Kings Street | Wiltshire | Wiltshire | BA12 8JP | WT185101 | Freehold | Flat | 1 | MV-T | £33,813 | £47,404 |
| 69689 | 4, Kings Court, Kings Street | Wiltshire | Wiltshire | BA12 8JP | WT185101 | Freehold | Flat | 1 | MV-T | £33,813 | £47,404 |
| 69690 | 5, Kings Court, Kings Street | Wiltshire | Wiltshire | BA12 8JP | WT185101 | Freehold | Flat | 1 | MV-T | £33,813 | £47,404 |
| 69691 | 6, Kings Court, Kings Street | Wiltshire | Wiltshire | BA12 8JP | WT185101 WT185101 | Freehold | Flat | 1 | MV-T | £33,813 | £47,404 |
| | | | | | | | | 1 | | | |
| 69692 | 7, Kings Court, Kings Street | Wiltshire | Wiltshire | BA12 8JP | WT185101 | Freehold | Flat | - | MV-T | £33,813 | £47,404 |
| 69693 | 8, Kings Court, Kings Street | Wiltshire | Wiltshire | BA12 8JP | WT185101 | Freehold | Flat | 1 | MV-T | £33,813 | £47,404 |
| 69694 | 9, Kings Court, Kings Street | Wiltshire | Wiltshire | BA12 8JP | WT185101 | Freehold | Flat | 1 | MV-T | £33,813 | £47,404 |
| 69695 | 10, Kings Court, Kings Street | Wiltshire | Wiltshire | BA12 8JP | WT185101 | Freehold | Flat | 1 | MV-T | £33,813 | £47,404 |
| 69696 | 11, Kings Court, Kings Street | Wiltshire | Wiltshire | BA12 8JP | WT185101 | Freehold | Flat | 1 | MV-T | £33,813 | £47,404 |
| 69697 | 12, Kings Court, Kings Street | Wiltshire | Wiltshire | BA12 8JP | WT185101 | Freehold | Flat | 1 | MV-T | £33,813 | £47,404 |
| 69698 | 14, Kings Court, Kings Street | Wiltshire | Wiltshire | BA12 8JP | WT185101 | Freehold | Flat | 1 | MV-T | £33,813 | £47,404 |
| 69699 | 15, Kings Court, Kings Street | Wiltshire | Wiltshire | BA12 8JP | WT185101 | Freehold | Flat | 1 | MV-T | £33,813 | £47,404 |
| 69700 | 16, Kings Court, Kings Street | Wiltshire | Wiltshire | BA12 8JP | WT185101 | Freehold | Flat | 1 | MV-T | £33,813 | £47,404 |
| 69701 | 17, Kings Court, Kings Street | Wiltshire | Wiltshire | BA12 8JP | WT185101 | Freehold | Flat | 1 | MV-T | £33,813 | £47,404 |
| 69702 | 18, Kings Court, Kings Street | Wiltshire | Wiltshire | BA12 8JT | WT185101 | Freehold | Flat | 1 | MV-T | £33,813 | £47,404 |
| | | | | | | | | | | | |

| Valuer: | JLL |
|--------------------|---------------------------------------|
| Borrower: | Sovereign Housing Association Limited |
| Issuer: | Sovereign Housing Capital Plc |
| Date of Valuation: | 31 October 2019 |
| | |

| | | | | | | | | Bedroom | Basis of | | |
|----------------------|---------------------------------------|-----------|-----------------|----------|---------------------|------------------------|------------|---------|-----------|---------|----------|
| New ActiveH Asset ID | Address | County | Local Authority | Postcode | Title Number | Freehold or Leasehold? | Asset Type | Numbers | Valuation | EUV-SH | MV-T |
| 69703 | 19, Kings Court, Kings Street | Wiltshire | Wiltshire | BA12 8JP | WT185101 | Freehold | Flat | 1 | MV-T | £33,813 | £47,404 |
| 69704 | 20, Kings Court, Kings Street | Wiltshire | Wiltshire | BA12 8JP | WT185101 | Freehold | House | 3 | MV-T | £71,091 | £129,338 |
| 69707 | 2, Lombard Court, Westminster Road | Wiltshire | Swindon | SN5 8JA | WT32402 | Freehold | Flat | 1 | MV-T | £43,033 | £65,241 |
| 69708 | 4, Lombard Court, Westminster Road | Wiltshire | Swindon | SN5 8JA | WT32402 | Freehold | Flat | 1 | MV-T | £43,033 | £65,241 |
| 69709 | 6, Lombard Court, Westminster Road | Wiltshire | Swindon | SN5 8JA | WT32402 | Freehold | Flat | 1 | MV-T | £43,033 | £65,241 |
| 69710 | 8, Lombard Court, Westminster Road | Wiltshire | Swindon | SN5 8JA | WT32402 | Freehold | Flat | 1 | MV-T | £40,993 | £62,149 |
| 69711 | 10, Lombard Court, Westminster Road | Wiltshire | Swindon | SN5 8JA | WT32402 | Freehold | Flat | 1 | MV-T | £36,706 | £55,649 |
| 69712 | 12, Lombard Court, Westminster Road | Wiltshire | Swindon | SN5 8JA | WT32402 | Freehold | Flat | 1 | MV-T | £40,993 | £62,149 |
| 69713 | 14, Lombard Court, Westminster Road | Wiltshire | Swindon | SN5 8JA | WT32402 | Freehold | Flat | 1 | MV-T | £37,840 | £57,368 |
| 69714 | 16, Lombard Court, Westminster Road | Wiltshire | Swindon | SN5 8JA | WT32402 WT32402 | Freehold | Flat | 1 | MV-T | £39,757 | £60,274 |
| 69715 | 18, Lombard Court, Westminster Road | Wiltshire | Swindon | SN5 8JA | WT32402 WT32402 | Freehold | Flat | 1 | MV-T | £40,993 | £62,149 |
| 69716 | | Wiltshire | | SN5 8JA | WT32402 WT32402 | Freehold | Flat | 1 | MV-T | £45,316 | £68,701 |
| | 20, Lombard Court, Westminster Road | | Swindon | | | | | - | | | |
| 69717 | 22, Lombard Court, Westminster Road | Wiltshire | Swindon | SN5 8JA | WT32402 | Freehold | Flat | 1 | MV-T | £43,033 | £65,241 |
| 69718 | 24, Lombard Court, Westminster Road | Wiltshire | Swindon | SN5 8JA | WT32402 | Freehold | Flat | 1 | MV-T | £40,993 | £62,149 |
| 69719 | 26, Lombard Court, Westminster Road | Wiltshire | Swindon | SN5 8JA | WT32402 | Freehold | Flat | 1 | MV-T | £40,993 | £62,149 |
| 69720 | 28, Lombard Court, Westminster Road | Wiltshire | Swindon | SN5 8JA | WT32402 | Freehold | Flat | 1 | MV-T | £40,993 | £62,149 |
| 69721 | 30, Lombard Court, Westminster Road | Wiltshire | Swindon | SN5 8JA | WT32402 | Freehold | House | 3 | MV-T | £56,621 | £103,013 |
| 69722 | 32, Lombard Court, Westminster Road | Wiltshire | Swindon | SN5 8JA | WT32402 | Freehold | Flat | 1 | MV-T | £43,033 | £65,241 |
| 69723 | 34, Lombard Court, Westminster Road | Wiltshire | Swindon | SN5 8JA | WT32402 | Freehold | Flat | 1 | MV-T | £42,039 | £63,734 |
| 69724 | 36, Lombard Court, Westminster Road | Wiltshire | Swindon | SN5 8JA | WT32402 | Freehold | Flat | 1 | MV-T | £40,993 | £62,149 |
| 69725 | 38, Lombard Court, Westminster Road | Wiltshire | Swindon | SN5 8JA | WT32402 | Freehold | Flat | 1 | MV-T | £40,993 | £62,149 |
| 69726 | 40, Lombard Court, Westminster Road | Wiltshire | Swindon | SN5 8JA | WT32402 | Freehold | Flat | 1 | MV-T | £43,255 | £65,578 |
| 69727 | 42, Lombard Court, Westminster Road | Wiltshire | Swindon | SN5 8JA | WT32402 | Freehold | Flat | 1 | MV-T | £40,993 | £62,149 |
| 69728 | 44, Lombard Court, Westminster Road | Wiltshire | Swindon | SN5 8JA | WT32402 | Freehold | Flat | 1 | MV-T | £40,993 | £62,149 |
| 69729 | 46, Lombard Court, Westminster Road | Wiltshire | Swindon | SN5 8JA | WT32402 | Freehold | Flat | 1 | MV-T | £40,993 | £62,149 |
| 69730 | 48, Lombard Court, Westminster Road | Wiltshire | Swindon | SN5 8JA | WT32402 | Freehold | Flat | 1 | MV-T | £40,993 | £62,149 |
| 69731 | 50, Lombard Court, Westminster Road | Wiltshire | Swindon | SN5 8JA | WT32402 | Freehold | Flat | 1 | MV-T | £43,033 | £65,241 |
| 69732 | 52, Lombard Court, Westminster Road | Wiltshire | Swindon | SN5 8JA | WT32402 | Freehold | Flat | 1 | MV-T | £45,319 | £68,706 |
| 69733 | 54, Lombard Court, Westminster Road | Wiltshire | Swindon | SN5 8JA | WT32402 | Freehold | Flat | 1 | MV-T | £43,033 | £65,241 |
| 69734 | 56, Lombard Court, Westminster Road | Wiltshire | Swindon | SN5 8JA | WT32402 | Freehold | Flat | 1 | MV-T | £43,033 | £65,241 |
| 69735 | 58, Lombard Court, Westminster Road | Wiltshire | Swindon | SN5 8JA | WT32402 | Freehold | Flat | 1 | MV-T | £40,993 | £62,149 |
| 69736 | 60, Lombard Court, Westminster Road | Wiltshire | Swindon | SN5 8JA | WT32402 | Freehold | Flat | 1 | MV-T | £40,993 | £62,148 |
| 69737 | 62, Lombard Court, Westminster Road | Wiltshire | Swindon | SN5 8JA | WT32402 | Freehold | Flat | 1 | MV-T | £40,993 | £62,149 |
| 69738 | 64, Lombard Court, Westminster Road | Wiltshire | Swindon | SN5 8JA | WT32402 | Freehold | Flat | 1 | MV-T | £45,319 | £68,706 |
| 69739 | 66, Lombard Court, Westminster Road | Wiltshire | Swindon | SN5 8JA | WT32402 | Freehold | Flat | 1 | MV-T | £40,993 | £62,148 |
| 69740 | 68, Lombard Court, Westminster Road | Wiltshire | Swindon | SN5 8JA | WT32402 | Freehold | Flat | 1 | MV-T | £40,993 | £62,149 |
| 69741 | 70, Lombard Court, Westminster Road | Wiltshire | Swindon | SN5 8JA | WT32402 | Freehold | Flat | 1 | MV-T | £40,993 | £62,149 |
| 69742 | 72, Lombard Court, Westminster Road | Wiltshire | Swindon | SN5 8JA | WT32402 | Freehold | Flat | 1 | MV-T | £40,993 | £62,149 |
| 69743 | 74, Lombard Court, Westminster Road | Wiltshire | Swindon | SN5 8JA | WT32402 WT32402 | Freehold | Flat | 1 | MV-T | £40,993 | £62,149 |
| 69749 | 1, Marlborough Court, Woodlands Road | Wiltshire | Wiltshire | SN14 ODP | WT32402 WT185416 | Freehold | Flat | 1 | MV-T | £38,490 | £58,353 |
| | | | | | | | | - | | | |
| 69750 | 2, Marlborough Court, Woodlands Road | Wiltshire | Wiltshire | SN14 ODP | WT185416 | Freehold | Flat | 1 | MV-T | £36,334 | £55,084 |
| 69751 | 3, Marlborough Court, Woodlands Road | Wiltshire | Wiltshire | SN14 ODP | WT185416 | Freehold | Flat | 1 | MV-T | £38,490 | £58,353 |
| 69752 | 4, Marlborough Court, Woodlands Road | Wiltshire | Wiltshire | SN14 ODP | WT185416 | Freehold | Flat | 1 | MV-T | £38,424 | £58,253 |
| 69753 | 5, Marlborough Court, Woodlands Road | Wiltshire | Wiltshire | SN14 0DP | WT185416 | Freehold | Flat | 1 | MV-T | £42,477 | £64,398 |
| 69754 | 6, Marlborough Court, Woodlands Road | Wiltshire | Wiltshire | SN14 0DP | WT185416 | Freehold | Flat | 1 | MV-T | £40,334 | £61,150 |
| 69755 | 7, Marlborough Court, Woodlands Road | Wiltshire | Wiltshire | SN14 0DP | WT185416 | Freehold | Flat | 1 | MV-T | £38,490 | £58,353 |
| 69756 | 8, Marlborough Court, Woodlands Road | Wiltshire | Wiltshire | SN14 0DP | WT185416 | Freehold | Flat | 1 | MV-T | £38,490 | £58,353 |
| 69757 | 9, Marlborough Court, Woodlands Road | Wiltshire | Wiltshire | SN14 0DP | WT185416 | Freehold | Flat | 1 | MV-T | £40,334 | £61,150 |
| 69758 | 10, Marlborough Court, Woodlands Road | Wiltshire | Wiltshire | SN14 0DP | WT185416 | Freehold | Flat | 1 | MV-T | £42,480 | £64,402 |
| 69759 | 11, Marlborough Court, Woodlands Road | Wiltshire | Wiltshire | SN14 0DP | WT185416 | Freehold | Flat | 1 | MV-T | £38,490 | £58,353 |
| 69760 | 12, Marlborough Court, Woodlands Road | Wiltshire | Wiltshire | SN14 0DP | WT185416 | Freehold | Flat | 1 | MV-T | £40,334 | £61,150 |
| 69761 | 13, Marlborough Court, Woodlands Road | Wiltshire | Wiltshire | SN14 0DP | WT185416 | Freehold | Flat | 1 | MV-T | £42,907 | £65,049 |
| 69762 | 14, Marlborough Court, Woodlands Road | Wiltshire | Wiltshire | SN14 0DP | WT185416 | Freehold | Flat | 1 | MV-T | £38,490 | £58,353 |
| 69763 | 15, Marlborough Court, Woodlands Road | Wiltshire | Wiltshire | SN14 0DP | WT185416 | Freehold | Flat | 1 | MV-T | £38,490 | £58,353 |
| 69764 | 16, Marlborough Court, Woodlands Road | Wiltshire | Wiltshire | SN14 0DP | WT185416 | Freehold | Flat | 1 | MV-T | £38,490 | £58,353 |
| 69765 | 17, Marlborough Court, Woodlands Road | Wiltshire | Wiltshire | SN14 0DP | WT185416 | Freehold | Flat | 1 | MV-T | £38,490 | £58,353 |
| 69766 | 18, Marlborough Court, Woodlands Road | Wiltshire | Wiltshire | SN14 0DP | WT185416 | Freehold | Flat | 1 | MV-T | £38,490 | £58,353 |
| 69767 | 19, Marlborough Court, Woodlands Road | Wiltshire | Wiltshire | SN14 0DP | WT185416 | Freehold | Flat | 1 | MV-T | £46,900 | £75,297 |
| | ., | | | | | | | - | | , | |

| Valuer: | JLL |
|--------------------|---------------------------------------|
| Borrower: | Sovereign Housing Association Limited |
| Issuer: | Sovereign Housing Capital Plc |
| Date of Valuation: | 31 October 2019 |

| | | | | | | | | Bedroom | Basis of | | |
|----------------------|---------------------------------------|-----------|-----------------|----------|--------------|------------------------|--------------|---------|--------------|---------|--------------------|
| New ActiveH Asset ID | Address | County | Local Authority | Postcode | Title Number | Freehold or Leasehold? | Asset Type | Numbers | Valuation | EUV-SH | MV-T |
| 69768 | 20, Marlborough Court, Woodlands Road | Wiltshire | Wiltshire | SN14 0DP | WT185416 | Freehold | Flat | 1 | MV-T | £38,490 | £58,353 |
| 69769 | 21, Marlborough Court, Woodlands Road | Wiltshire | Wiltshire | SN14 0DP | WT185416 | Freehold | Flat | 1 | MV-T | £38,490 | £58,353 |
| 69770 | 22, Marlborough Court, Woodlands Road | Wiltshire | Wiltshire | SN14 0DP | WT185416 | Freehold | Flat | 1 | MV-T | £38,490 | £58,353 |
| 69771 | 23, Marlborough Court, Woodlands Road | Wiltshire | Wiltshire | SN14 0DP | WT185416 | Freehold | Flat | 1 | MV-T | £40,334 | £61,150 |
| 69772 | 24, Marlborough Court, Woodlands Road | Wiltshire | Wiltshire | SN14 0DP | WT185416 | Freehold | Flat | 1 | MV-T | £38,490 | £58,353 |
| 69773 | 25, Marlborough Court, Woodlands Road | Wiltshire | Wiltshire | SN14 ODP | WT185416 | Freehold | Flat | 1 | MV-T | £42,480 | £64,402 |
| 69774 | 26, Marlborough Court, Woodlands Road | Wiltshire | Wiltshire | SN14 ODP | WT185416 | Freehold | Flat | 1 | MV-T | £40,334 | £61,150 |
| 69775 | 27, Marlborough Court, Woodlands Road | Wiltshire | Wiltshire | SN14 ODP | WT185416 | Freehold | Flat | 1 | MV-T | £38,490 | £58,353 |
| 69776 | 28, Marlborough Court, Woodlands Road | Wiltshire | Wiltshire | SN14 ODP | WT185416 | Freehold | Flat | 1 | MV-T | £38,490 | £58,353 |
| 69873 | 1, Rosewood Court, Barrington Close | Wiltshire | Swindon | SN3 6HH | WT25610 | Freehold | Flat | 1 | MV-T | £44,769 | £71,874 |
| 69874 | 2, Rosewood Court, Barrington Close | Wiltshire | Swindon | SN3 6HH | WT25610 | Freehold | Flat | 1 | MV-T | £44,769 | £71,874 |
| 69875 | 3, Rosewood Court, Barrington Close | Wiltshire | Swindon | SN3 6HH | WT25610 | Freehold | Flat | 1 | MV-T | £44,769 | £71,874 £71,874 |
| | | | | | | | | - | | | |
| 69876 | 4, Rosewood Court, Barrington Close | Wiltshire | Swindon | SN3 6HH | WT25610 | Freehold | Flat | 1 | MV-T | £44,769 | £71,874 |
| 69877 | 5, Rosewood Court, Barrington Close | Wiltshire | Swindon | SN3 6HH | WT25610 | Freehold | Flat | 1 | MV-T | £44,769 | £71,874 |
| 69878 | 6, Rosewood Court, Barrington Close | Wiltshire | Swindon | SN3 6HH | WT25610 | Freehold | Flat | 1 | MV-T | £44,769 | £71,874 |
| 69879 | 7, Rosewood Court, Barrington Close | Wiltshire | Swindon | SN3 6HH | WT25610 | Freehold | Flat | 1 | MV-T | £44,769 | £71,874 |
| 69880 | 8, Rosewood Court, Barrington Close | Wiltshire | Swindon | SN3 6HH | WT25610 | Freehold | Flat | 1 | MV-T | £44,769 | £71,874 |
| 69881 | 9, Rosewood Court, Barrington Close | Wiltshire | Swindon | SN3 6HH | WT25610 | Freehold | Flat | 1 | MV-T | £44,769 | £71,874 |
| 69882 | 10, Rosewood Court, Barrington Close | Wiltshire | Swindon | SN3 6HH | WT25610 | Freehold | Flat | 1 | MV-T | £44,769 | £71,874 |
| 69883 | 11, Rosewood Court, Barrington Close | Wiltshire | Swindon | SN3 6HH | WT25610 | Freehold | Flat | 1 | MV-T | £44,769 | £71,874 |
| 69884 | 12, Rosewood Court, Barrington Close | Wiltshire | Swindon | SN3 6HH | WT25610 | Freehold | Flat | 1 | MV-T | £44,769 | £71,874 |
| 69885 | 13, Rosewood Court, Barrington Close | Wiltshire | Swindon | SN3 6HH | WT25610 | Freehold | Flat | 1 | MV-T | £44,769 | £71,874 |
| 69886 | 14, Rosewood Court, Barrington Close | Wiltshire | Swindon | SN3 6HH | WT25610 | Freehold | Flat | 1 | MV-T | £44,769 | £71,874 |
| 69887 | 15, Rosewood Court, Barrington Close | Wiltshire | Swindon | SN3 6HH | WT25610 | Freehold | Flat | 1 | MV-T | £44,769 | £71,874 |
| 69888 | 16, Rosewood Court, Barrington Close | Wiltshire | Swindon | SN3 6HH | WT25610 | Freehold | Flat | 1 | MV-T | £44,769 | £71,874 |
| 69889 | 17, Rosewood Court, Barrington Close | Wiltshire | Swindon | SN3 6HH | WT25610 | Freehold | Flat | 1 | MV-T | £44,769 | £71,874 |
| 69890 | 18, Rosewood Court, Barrington Close | Wiltshire | Swindon | SN3 6HH | WT25610 | Freehold | Flat | 1 | MV-T | £44,769 | £71,874 |
| 69891 | 19, Rosewood Court, Barrington Close | Wiltshire | Swindon | SN3 6HH | WT34275 | Freehold | Flat | 1 | MV-T | £44,769 | £71,874 |
| 69893 | 20, Rosewood Court, Barrington Close | Wiltshire | Swindon | SN3 6HH | WT34275 | Freehold | Flat | 1 | MV-T | £44,769 | £71,874 |
| 69894 | 21, Rosewood Court, Barrington Close | Wiltshire | Swindon | SN3 6HH | WT34275 | Freehold | Flat | 1 | MV-T | £44,769 | £71,874 |
| 69895 | 22, Rosewood Court, Barrington Close | Wiltshire | Swindon | SN3 6HH | WT34275 | Freehold | Flat | 1 | MV-T | £44,769 | £71,874 |
| 69896 | 23, Rosewood Court, Barrington Close | Wiltshire | Swindon | SN3 6HH | WT34275 | Freehold | Flat | 1 | MV-T | £44,769 | £71,874 |
| 69897 | 24, Rosewood Court, Barrington Close | Wiltshire | Swindon | SN3 6HH | WT34275 | Freehold | Flat | 1 | MV-T | £44,769 | £71,874 |
| 69898 | 25, Rosewood Court, Barrington Close | Wiltshire | Swindon | SN3 6HH | WT34275 | Freehold | Flat | 1 | MV-T | £44,769 | £71,874 |
| 69899 | 26, Rosewood Court, Barrington Close | Wiltshire | Swindon | SN3 6HH | WT34275 | Freehold | Flat | 1 | MV-T | £44,769 | £71,874 |
| 69900 | 27, Rosewood Court, Barrington Close | Wiltshire | Swindon | SN3 6HH | WT34275 | Freehold | Flat | 1 | MV-T | £44,769 | £71,874 |
| 69901 | 28, Rosewood Court, Barrington Close | Wiltshire | Swindon | SN3 6HH | WT34275 | Freehold | Flat | 1 | MV-T | £44,769 | £71,874 |
| 69911 | 1, Royal Close, Chippenham | Wiltshire | Wiltshire | SN15 2RG | WT228958 | Freehold | Flat | 1 | MV-T | £49,032 | £78,719 |
| 69912 | 2, Royal Close, Chippenham | Wiltshire | Wiltshire | SN15 2RG | WT228958 | Freehold | Flat | 1 | MV-T | £49,032 | £78,719 |
| 69913 | 3, Royal Close, Chippenham | Wiltshire | Wiltshire | SN15 2RH | WT228958 | Freehold | Flat | 1 | MV-T | £49,032 | £78,719 £78,719 |
| | | | | | | | | 1 | MV-T | | |
| 69914 | 4, Royal Close, Chippenham | Wiltshire | Wiltshire | SN15 2RH | WT228958 | Freehold | Flat | | | £49,032 | £78,719 |
| 69915 | 5, Royal Close, Chippenham | Wiltshire | Wiltshire | SN15 2RG | WT228958 | Freehold | Flat Flat | 1 | MV-T MV-T | £49,032 | £78,719 |
| 69916 | 6, Royal Close, Chippenham | Wiltshire | Wiltshire | SN15 2RH | WT228958 | Freehold | | 1 | | £49,032 | £78,719 |
| 69917 | 7, Royal Close, Chippenham | Wiltshire | Wiltshire | SN15 2RG | WT228958 | Freehold | Flat | 1 | MV-T | £49,032 | £78,719 |
| 69918 | 8, Royal Close, Chippenham | Wiltshire | Wiltshire | SN15 2RH | WT228958 | Freehold | Flat | 1 | MV-T | £49,032 | £78,719 |
| 69919 | 9, Royal Close, Chippenham | Wiltshire | Wiltshire | SN15 2RG | WT228958 | Freehold | Flat | 1 | MV-T | £49,032 | £78,719 |
| 69920 | 10, Royal Close, Chippenham | Wiltshire | Wiltshire | SN15 2RH | WT228958 | Freehold | Flat | 2 | MV-T | £53,296 | £85,564 |
| 69921 | 11, Royal Close, Chippenham | Wiltshire | Wiltshire | SN15 2RG | WT228958 | Freehold | Flat | 1 | MV-T | £49,032 | £78,719 |
| 69922 | 12, Royal Close, Chippenham | Wiltshire | Wiltshire | SN15 2RH | WT228958 | Freehold | Flat | 2 | MV-T | £53,296 | £85,564 |
| 69923 | 13, Royal Close, Chippenham | Wiltshire | Wiltshire | SN15 2RG | WT228958 | Freehold | Flat | 1 | MV-T | £49,032 | £78,719 |
| 69924 | 14, Royal Close, Chippenham | Wiltshire | Wiltshire | SN15 2RH | WT228958 | Freehold | Flat | 2 | MV-T | £53,296 | £85,564 |
| 69925 | 15, Royal Close, Chippenham | Wiltshire | Wiltshire | SN15 2RG | WT228958 | Freehold | Flat | 1 | MV-T | £49,032 | £78,719 |
| 69926 | 16, Royal Close, Chippenham | Wiltshire | Wiltshire | SN15 2RH | WT228958 | Freehold | Flat | 2 | MV-T | £53,296 | £85,564 |
| 69927 | 17, Royal Close, Chippenham | Wiltshire | Wiltshire | SN15 2RG | WT228958 | Freehold | Flat | 1 | MV-T | £48,452 | £78,719 |
| 69928 | 19, Royal Close, Chippenham | Wiltshire | Wiltshire | SN15 2RG | WT228958 | Freehold | Flat | 1 | MV-T | £49,032 | £78,719 |
| 69929 | 21, Royal Close, Chippenham | Wiltshire | Wiltshire | SN15 2RG | WT228958 | Freehold | Flat | 1 | MV-T | £49,032 | £78,719 |
| 69930 | 23, Royal Close, Chippenham | Wiltshire | Wiltshire | SN15 2RG | WT228958 | Freehold | Flat | 1 | MV-T | £48,924 | £78,719 |
| 69931 | 25, Royal Close, Chippenham | Wiltshire | Wiltshire | SN15 2RG | WT228958 | Freehold | Flat | 1 | MV-T | £48,924 | £78,719 |
| | | | | | | | | | | | , - |

| Valuer: | JLL |
|--------------------|---------------------------------------|
| Borrower: | Sovereign Housing Association Limited |
| Issuer: | Sovereign Housing Capital Plc |
| Date of Valuation: | 31 October 2019 |
| | |

| | | | | | | | | Bedroom | Basis of | | |
|----------------------|---|-----------|-----------------|--------------------|--------------------|------------------------|--------------|---------|--------------|--------------------|----------|
| New ActiveH Asset ID | Address | County | Local Authority | Postcode | Title Number | Freehold or Leasehold? | Asset Type | Numbers | Valuation | EUV-SH | MV-T |
| 69932 | 27, Royal Close, Chippenham | Wiltshire | Wiltshire | SN15 2RG | WT228958 | Freehold | Flat | 1 | MV-T | £49,032 | £78,719 |
| 69933 | 29, Royal Close, Chippenham | Wiltshire | Wiltshire | SN15 2RG | WT228958 | Freehold | Flat | 1 | MV-T | £46,954 | £78,719 |
| 69934 | 31, Royal Close, Chippenham | Wiltshire | Wiltshire | SN15 2RG | WT228958 | Freehold | Flat | 1 | MV-T | £49,032 | £78,719 |
| 69935 | 33, Royal Close, Chippenham | Wiltshire | Wiltshire | SN15 2RG | WT228958 | Freehold | Flat | 1 | MV-T | £47,089 | £78,719 |
| 69936 | 35, Royal Close, Chippenham | Wiltshire | Wiltshire | SN15 2RG | WT228958 | Freehold | Flat | 1 | MV-T | £48,918 | £78,719 |
| 69937 | 37, Royal Close, Chippenham | Wiltshire | Wiltshire | SN15 2RG | WT228958 | Freehold | Flat | 1 | MV-T | £49,032 | £78,719 |
| 69938 | 39, Royal Close, Chippenham | Wiltshire | Wiltshire | SN15 2RG | WT228958 | Freehold | Flat | 1 | MV-T | £49,032 | £78,719 |
| 70009 | 56, Victoria Court, Luddesdown Road | Wiltshire | Swindon | SN5 8HL | WT161871 | Freehold | Flat | 1 | MV-T | £43,033 | £65,241 |
| 70010 | 57, Victoria Court, Luddesdown Road | Wiltshire | Swindon | SN5 8HL | WT161871 | Freehold | Flat | 1 | MV-T | £40,993 | £62,148 |
| 70011 | 58, Victoria Court, Luddesdown Road | Wiltshire | Swindon | SN5 8HL | WT161871 | Freehold | Flat | 1 | MV-T | £40,993 | £62,149 |
| 70012 | 59, Victoria Court, Luddesdown Road | Wiltshire | Swindon | SN5 8HL | WT161871 | Freehold | Flat | 1 | MV-T | £40,993 | £62,149 |
| 70012 | 60, Victoria Court, Luddesdown Road | Wiltshire | Swindon | SN5 8HL | WT161871 | Freehold | Flat | 1 | MV-T | £40,993 | £62,149 |
| 70013 | | | | SN5 8HL | | | Flat | 1 | MV-T | - / | |
| | 61, Victoria Court, Luddesdown Road | Wiltshire | Swindon | | WT161871 | Freehold | | | | £45,319 | £68,706 |
| 70015 | 62, Victoria Court, Luddesdown Road | Wiltshire | Swindon | SN5 8HL | WT161871 | Freehold | Flat | 1 | MV-T | £45,319 | £68,706 |
| 70016 70017 | 63, Victoria Court, Luddesdown Road | Wiltshire | Swindon | SN5 8HL SN5 8HL | WT161871 | Freehold | Flat Flat | 1 | MV-T MV-T | £43,033 £43,158 | £65,241 |
| | 64, Victoria Court, Luddesdown Road | Wiltshire | Swindon | | WT161871 | Freehold | | = | | | £65,430 |
| 70018 | 65, Victoria Court, Luddesdown Road | Wiltshire | Swindon | SN5 8HL | WT161871 | Freehold | Flat | 1 | MV-T | £40,993 | £62,149 |
| 70019 | 66, Victoria Court, Luddesdown Road | Wiltshire | Swindon | SN5 8HL | WT161871 | Freehold | Flat | 1 | MV-T | £43,033 | £65,241 |
| 70020 | 67, Victoria Court, Luddesdown Road | Wiltshire | Swindon | SN5 8HL | WT161871 | Freehold | Flat | 1 | MV-T | £40,993 | £62,149 |
| 70021 | 68, Victoria Court, Luddesdown Road | Wiltshire | Swindon | SN5 8HL | WT161871 | Freehold | Flat | 1 | MV-T | £43,033 | £65,241 |
| 70023 | 70, Victoria Court, Luddesdown Road | Wiltshire | Swindon | SN5 8HL | WT161871 | Freehold | House | 3 | MV-T | £59,589 | £108,411 |
| 70024 | 71, Victoria Court, Luddesdown Road | Wiltshire | Swindon | SN5 8HL | WT161871 | Freehold | Flat | 1 | MV-T | £38,700 | £58,672 |
| 70025 | 72, Victoria Court, Luddesdown Road | Wiltshire | Swindon | SN5 8HL | WT161871 | Freehold | Flat | 1 | MV-T | £43,033 | £65,241 |
| 70026 | 73, Victoria Court, Luddesdown Road | Wiltshire | Swindon | SN5 8HL | WT161871 | Freehold | Flat | 1 | MV-T | £40,993 | £62,149 |
| 70027 | 74, Victoria Court, Luddesdown Road | Wiltshire | Swindon | SN5 8HL | WT161871 | Freehold | Flat | 1 | MV-T | £40,993 | £62,149 |
| 70028 | 75, Victoria Court, Luddesdown Road | Wiltshire | Swindon | SN5 8HL | WT161871 | Freehold | Flat | 1 | MV-T | £45,316 | £68,701 |
| 70029 | 76, Victoria Court, Luddesdown Road | Wiltshire | Swindon | SN5 8HL | WT161871 | Freehold | Flat | 1 | MV-T | £40,993 | £62,149 |
| 70030 | 77, Victoria Court, Luddesdown Road | Wiltshire | Swindon | SN5 8HL | WT161871 | Freehold | Flat | 1 | MV-T | £40,993 | £62,149 |
| 70031 | 78, Victoria Court, Luddesdown Road | Wiltshire | Swindon | SN5 8HL | WT161871 | Freehold | Flat | 1 | MV-T | £43,033 | £65,241 |
| 70032 | 79, Victoria Court, Luddesdown Road | Wiltshire | Swindon | SN5 8HL | WT161871 | Freehold | Flat | 1 | MV-T | £40,993 | £62,149 |
| 70033 | 80, Victoria Court, Luddesdown Road | Wiltshire | Swindon | SN5 8HL | WT161871 | Freehold | Flat | 1 | MV-T | £40,993 | £62,149 |
| 70034 | 81, Victoria Court, Luddesdown Road | Wiltshire | Swindon | SN5 8HL | WT161871 | Freehold | Flat | 1 | MV-T | £43,033 | £65,241 |
| 70035 | 82, Victoria Court, Luddesdown Road | Wiltshire | Swindon | SN5 8HL | WT161871 | Freehold | Flat | 1 | MV-T | £40,993 | £62,149 |
| 70036 | 83, Victoria Court, Luddesdown Road | Wiltshire | Swindon | SN5 8HL | WT161871 | Freehold | Flat | 1 | MV-T | £40,993 | £62,149 |
| 70037 | 84, Victoria Court, Luddesdown Road | Wiltshire | Swindon | SN5 8HL | WT161871 | Freehold | Flat | 1 | MV-T | £45,316 | £68,701 |
| 70038 | 85, Victoria Court, Luddesdown Road | Wiltshire | Swindon | SN5 8HL | WT161871 | Freehold | Flat | 1 | MV-T | £41,197 | £62,458 |
| 70039 | 86, Victoria Court, Luddesdown Road | Wiltshire | Swindon | SN5 8HL | WT161871 | Freehold | Flat | 1 | MV-T | £40,998 | £62,155 |
| 70045 | 1, Waverley Court, Corsham | Wiltshire | Wiltshire | SN13 9NN | WT18939 | Freehold | Flat | 1 | MV-T | £39,992 | £60,630 |
| 70046 | 2, Waverley Court, Corsham | Wiltshire | Wiltshire | SN13 9NN | WT18939 | Freehold | Flat | 1 | MV-T | £44,182 | £66,983 |
| 70047 | 3, Waverley Court, Corsham | Wiltshire | Wiltshire | SN13 9NN | WT18939 | Freehold | Flat | 1 | MV-T | £39,992 | £60,630 |
| 70048 | 4, Waverley Court, Corsham | Wiltshire | Wiltshire | SN13 9NN | WT18939 | Freehold | Flat | 1 | MV-T | £44,182 | £66,983 |
| 70049 | 5, Waverley Court, Corsham | Wiltshire | Wiltshire | SN13 9NN | WT18939 | Freehold | Flat | 1 | MV-T | £39,777 | £60,304 |
| 70050 | 6, Waverley Court, Corsham | Wiltshire | Wiltshire | SN13 9NN | WT18939 | Freehold | Flat | 1 | MV-T | £39,777 | £60,304 |
| 70051 | 7, Waverley Court, Corsham | Wiltshire | Wiltshire | SN13 9NN | WT18939 | Freehold | Flat | 1 | MV-T | £39,175 | £59,649 |
| 70052 | 8, Waverley Court, Corsham | Wiltshire | Wiltshire | SN13 9NN | WT18939 | Freehold | Flat | 1 | MV-T | £39,175 £44.175 | £66,972 |
| 70053 | | Wiltshire | Wiltshire | SN13 9NN | WT18939 | Freehold | Flat | 1 | MV-T | £39,992 | £60,630 |
| 70053 | 9, Waverley Court, Corsham 10, Waverley Court, Corsham | Wiltshire | Wiltshire | SN13 9NN | WT18939 WT18939 | Freehold | Flat | 1 | MV-T | £39,992 £41,953 | £63,603 |
| | | | | | | | | | | | |
| 70055 | 11, Waverley Court, Corsham | Wiltshire | Wiltshire | SN13 9NN | WT18939 | Freehold | Flat | 1 | MV-T | £39,992 | £60,630 |
| 70056 | 12, Waverley Court, Corsham | Wiltshire | Wiltshire | SN13 9NN | WT18939 | Freehold | Flat | 1 | MV-T | £39,986 | £60,621 |
| 70057 | 13, Waverley Court, Corsham | Wiltshire | Wiltshire | SN13 9NN | WT18939 | Freehold | Flat | 1 | MV-T | £39,992 | £60,630 |
| 70058 | 14, Waverley Court, Corsham | Wiltshire | Wiltshire | SN13 9NN | WT18939 | Freehold | Flat | 1 | MV-T | £39,992 | £60,630 |
| 70059 | 15, Waverley Court, Corsham | Wiltshire | Wiltshire | SN13 9NN | WT18939 | Freehold | Flat | 1 | MV-T | £36,916 | £59,649 |
| 70060 | 16, Waverley Court, Corsham | Wiltshire | Wiltshire | SN13 9NN | WT18939 | Freehold | Flat | 1 | MV-T | £39,992 | £60,630 |
| 70061 | 17, Waverley Court, Corsham | Wiltshire | Wiltshire | SN13 9NN | WT18939 | Freehold | Flat | 1 | MV-T | £35,758 | £59,649 |
| 70062 | 18, Waverley Court, Corsham | Wiltshire | Wiltshire | SN13 9NN | WT18939 | Freehold | Flat | 1 | MV-T | £41,953 | £63,603 |
| 70063 | 19, Waverley Court, Corsham | Wiltshire | Wiltshire | SN13 9NN | WT18939 | Freehold | Flat | 1 | MV-T | £44,175 | £66,972 |
| 70064 | 20, Waverley Court, Corsham | Wiltshire | Wiltshire | SN13 9NN | WT18939 | Freehold | Flat | 1 | MV-T | £39,992 | £60,630 |
| 70065 | 21, Waverley Court, Corsham | Wiltshire | Wiltshire | SN13 9NN | WT18939 | Freehold | Flat | 1 | MV-T | £39,992 | £60,630 |
| | | | | | | | | | | | |

| Valuer: | JLL |
|--------------------|---------------------------------------|
| Borrower: | Sovereign Housing Association Limited |
| Issuer: | Sovereign Housing Capital Plc |
| Date of Valuation: | 31 October 2019 |
| | |

| | | | | | | | | Bedroom | Basis of | | |
|----------------------|---------------------------------|-----------------|-----------------|----------------------|----------------------|------------------------|------------|---------|-----------|--------------------|--------------------|
| New ActiveH Asset ID | Address | County | Local Authority | Postcode | Title Number | Freehold or Leasehold? | Asset Type | Numbers | Valuation | EUV-SH | MV-T |
| 70066 | 22, Waverley Court, Corsham | Wiltshire | Wiltshire | SN13 9NN | WT18939 | Freehold | Flat | 1 | MV-T | £39,992 | £60,630 |
| 70067 | 23, Waverley Court, Corsham | Wiltshire | Wiltshire | SN13 9NN | WT18939 | Freehold | Flat | 1 | MV-T | £38,432 | £59,649 |
| 70068 | 24, Waverley Court, Corsham | Wiltshire | Wiltshire | SN13 9NN | WT18939 | Freehold | Flat | 1 | MV-T | £39,986 | £60,621 |
| 70069 | 25, Waverley Court, Corsham | Wiltshire | Wiltshire | SN13 9NN | WT18939 | Freehold | Flat | 1 | MV-T | £39,992 | £60,630 |
| 70070 | 26, Waverley Court, Corsham | Wiltshire | Wiltshire | SN13 9NN | WT18939 | Freehold | Flat | 1 | MV-T | £41,003 | £62,163 |
| 70071 | 27, Waverley Court, Corsham | Wiltshire | Wiltshire | SN13 9NN | WT18939 | Freehold | Flat | 1 | MV-T | £41,199 | £62,460 |
| 70072 | 28, Waverley Court, Corsham | Wiltshire | Wiltshire | SN13 9NN | WT18939 | Freehold | Flat | 1 | MV-T | £44,182 | £66,983 |
| 70072 | 29, Waverley Court, Corsham | Wiltshire | Wiltshire | SN13 9NN | WT18939 | Freehold | Flat | 1 | MV-T | £44,175 | £66,972 |
| 70074 | 30, Waverley Court, Corsham | Wiltshire | Wiltshire | SN13 9NN | WT18939 | Freehold | Flat | 1 | MV-T | £47,644 | £72,232 |
| 70074 | 31, Waverley Court, Corsham | Wiltshire | Wiltshire | SN13 9NN | WT18939 | Freehold | Flat | 1 | MV-T | £44,182 | £66,983 |
| 70075 | | | | SN13 9NN SN13 9NN | WT18939 WT18939 | | Flat | 1 | MV-T | £44,182 £39.992 | |
| | 32, Waverley Court, Corsham | Wiltshire | Wiltshire | | | Freehold | | - | | | £60,630 |
| 70077 | 33, Waverley Court, Corsham | Wiltshire | Wiltshire | SN13 9NN | WT18939 | Freehold | Flat | 1 | MV-T | £39,992 | £60,630 |
| 70078 | 34, Waverley Court, Corsham | Wiltshire | Wiltshire | SN13 9NN | WT18939 | Freehold | Flat | 1 | MV-T | £41,953 | £63,603 |
| 70193 | 1, Marion Court, 32-34 Bargates | Dorset | Christchurch | BH23 1QL | DT175332 | Freehold | Flat | 1 | MV-T | £55,976 | £101,839 |
| 70194 | 2, Marion Court, 32-34 Bargates | Dorset | Christchurch | BH23 1QL | DT175332 | Freehold | Flat | 1 | MV-T | £55,976 | £101,839 |
| 70195 | 3, Marion Court, 32-34 Bargates | Dorset | Christchurch | BH23 1QL | DT175332 | Freehold | Flat | 1 | MV-T | £55,976 | £101,839 |
| 70196 | 4, Marion Court, 32-34 Bargates | Dorset | Christchurch | BH23 1QL | DT175332 | Freehold | Flat | 1 | MV-T | £55,976 | £101,839 |
| 70197 | 5, Marion Court, 32-34 Bargates | Dorset | Christchurch | BH23 1QL | DT175332 | Freehold | Flat | 2 | MV-T | £61,791 | £112,417 |
| 70198 | 6, Marion Court, 32-34 Bargates | Dorset | Christchurch | BH23 1QL | DT175332 | Freehold | Flat | 1 | MV-T | £53,322 | £97,010 |
| 70199 | 7, Marion Court, 32-34 Bargates | Dorset | Christchurch | BH23 1QL | DT175332 | Freehold | Flat | 1 | MV-T | £54,133 | £98,485 |
| 70207 | F1, Pennant Way, Christchurch | Dorset | Christchurch | BH23 3PW | DT178676 | Freehold | Flat | 2 | MV-T | £61,784 | £112,405 |
| 70208 | F2, Pennant Way, Christchurch | Dorset | Christchurch | BH23 3PW | DT178676 | Freehold | Flat | 2 | MV-T | £61,778 | £112,395 |
| 70209 | F3, Pennant Way, Christchurch | Dorset | Christchurch | BH23 3PW | DT178676 | Freehold | Flat | 2 | MV-T | £61,791 | £112,417 |
| 70210 | F4, Pennant Way, Christchurch | Dorset | Christchurch | BH23 3PW | DT178676 | Freehold | Flat | 2 | MV-T | £61,778 | £112,395 |
| 70211 | F5, Pennant Way, Christchurch | Dorset | Christchurch | BH23 3PW | DT178676 | Freehold | Flat | 1 | EUV-SH | £90,000 | |
| 70212 | F6, Pennant Way, Christchurch | Dorset | Christchurch | BH23 3PW | DT178676 | Freehold | Flat | 1 | MV-T | £55,976 | £101,839 |
| 70213 | F21, Pennant Way, Christchurch | Dorset | Christchurch | BH23 3PW | DT346683 | Freehold | Flat | 2 | MV-T | £61,428 | £111,758 |
| 70214 | F22, Pennant Way, Christchurch | Dorset | Christchurch | BH23 3PW | DT346683 | Freehold | Flat | 2 | MV-T | £61,784 | £112,405 |
| 70215 | F23, Pennant Way, Christchurch | Dorset | Christchurch | BH23 3PW | DT346683 | Freehold | Flat | 2 | MV-T | £61,791 | £112,417 |
| 70216 | F24, Pennant Way, Christchurch | Dorset | Christchurch | BH23 3PW | DT346683 | Freehold | Flat | 2 | MV-T | £61,778 | £112,395 |
| 70217 | F25, Pennant Way, Christchurch | Dorset | Christchurch | BH23 3PW | DT346683 | Freehold | Flat | 1 | MV-T | £55,977 | £101,840 |
| 70218 | F26, Pennant Way, Christchurch | Dorset | Christchurch | BH23 3PW | DT346683 | Freehold | Flat | 1 | MV-T | £55,976 | £101,839 |
| 70218 | F27, Pennant Way, Christchurch | Dorset | Christchurch | BH23 3PW | DT346683 | Freehold | Flat | 2 | MV-T | £61,788 | £112,412 |
| | | | | | | | | 2 | | | |
| 70220 | F28, Pennant Way, Christchurch | Dorset | Christchurch | BH23 3PW | DT346683 | Freehold | Flat | | MV-T | £61,784 | £112,405 |
| 70221 | F29, Pennant Way, Christchurch | Dorset | Christchurch | BH23 3PW | DT346683 | Freehold | Flat | 2 | MV-T | £61,784 | £112,405 |
| 70222 | F30, Pennant Way, Christchurch | Dorset | Christchurch | BH23 3PW | DT346683 | Freehold | Flat | 2 | EUV-SH | £101,300 | |
| 70223 | F31, Pennant Way, Christchurch | Dorset | Christchurch | BH23 3PW | DT346683 | Freehold | Flat | 1 | MV-T | £55,976 | £101,839 |
| 70224 | F32, Pennant Way, Christchurch | Dorset | Christchurch | BH23 3PW | DT346683 | Freehold | Flat | 1 | MV-T | £55,976 | £101,839 |
| 70228 | F1, Selkirk Court, Cheltenham | Gloucestershire | Cheltenham | GL52 2QS | GR277437 | Freehold | Flat | 0 | MV-T | £34,109 | £54,761 |
| 70229 | F2, Selkirk Court, Cheltenham | Gloucestershire | Cheltenham | GL52 2QS | GR277437 | Freehold | Flat | 0 | MV-T | £34,109 | £54,761 |
| 70230 | F3, Selkirk Court, Cheltenham | Gloucestershire | Cheltenham | GL52 2QS | GR277437 | Freehold | Flat | 1 | MV-T | £52,171 | £94,916 |
| 70231 | F4, Selkirk Court, Cheltenham | Gloucestershire | Cheltenham | GL52 2QS | GR277437 | Freehold | Flat | 0 | MV-T | £34,109 | £54,761 |
| 70232 | F5, Selkirk Court, Cheltenham | Gloucestershire | Cheltenham | GL52 2QS | GR277437 | Freehold | Flat | 0 | MV-T | £34,109 | £54,761 |
| 70233 | F6, Selkirk Court, Cheltenham | Gloucestershire | Cheltenham | GL52 2QS | GR277437 | Freehold | Flat | 1 | MV-T | £52,168 | £94,910 |
| 70234 | F7, Selkirk Court, Cheltenham | Gloucestershire | Cheltenham | GL52 2QS | GR277437 | Freehold | Flat | 0 | MV-T | £34,109 | £54,761 |
| 70235 | F8, Selkirk Court, Cheltenham | Gloucestershire | Cheltenham | GL52 2QS | GR277437 | Freehold | Flat | 0 | MV-T | £34,109 | £54,761 |
| 70236 | F9, Selkirk Court, Cheltenham | Gloucestershire | Cheltenham | GL52 2QS | GR277437 | Freehold | Flat | 0 | MV-T | £34,109 | £54,761 |
| 70237 | F10, Selkirk Court, Cheltenham | Gloucestershire | Cheltenham | GL52 2QS | GR277437 | Freehold | Flat | 1 | MV-T | £52,171 | £94,916 |
| 70238 | F11, Selkirk Court, Cheltenham | Gloucestershire | Cheltenham | GL52 2QS | GR277437 | Freehold | Flat | 0 | MV-T | £34,109 | £54,761 |
| 70239 | F12, Selkirk Court, Cheltenham | Gloucestershire | Cheltenham | GL52 2QS | GR277437 | Freehold | Flat | 0 | MV-T | £34,109 | £54,761 |
| 70240 | F13, Selkirk Court, Cheltenham | Gloucestershire | Cheltenham | GL52 2QS | GR277437 | Freehold | Flat | 1 | MV-T | £52,171 | £94,916 |
| 70241 | F14, Selkirk Court, Cheltenham | Gloucestershire | Cheltenham | GL52 2QS | GR277437 | Freehold | Flat | 1 | MV-T | £52,162 | £94,899 |
| 70242 | F15, Selkirk Court, Cheltenham | Gloucestershire | Cheltenham | GL52 2QS | GR277437 | Freehold | Flat | 0 | MV-T | £34,109 | £54,761 |
| 70242 | F16, Selkirk Court, Cheltenham | Gloucestershire | Cheltenham | GL52 2Q5 | GR277437 | Freehold | Flat | 0 | MV-T | £34,109 | £54,761 |
| 70243 | F17, Selkirk Court, Cheltenham | Gloucestershire | Cheltenham | GL52 2QS | GR277437 | Freehold | Flat | 1 | MV-T | £52,164 | £94,904 |
| 70245 | F17, Selkirk Court, Cheltenham | Gloucestershire | Cheltenham | GL52 2QS GL52 2QS | GR277437 GR277437 | Freehold | Flat | 0 | MV-T | £32,164 £34,109 | £94,904 £54,761 |
| 70245 | | Gloucestershire | Cheltenham | GL52 2QS GL52 2QS | GR277437 GR277437 | Freehold | Flat | 0 | MV-T | £34,109 £34,109 | |
| | F19, Selkirk Court, Cheltenham | | | | | | | | | | £54,761 |
| 70247 | F20, Selkirk Court, Cheltenham | Gloucestershire | Cheltenham | GL52 2QS | GR277437 | Freehold | Flat | 1 | MV-T | £52,164 | £94,904 |
| | | | | | | | | | | | |

| Valuer: | JLL |
|--------------------|---------------------------------------|
| Borrower: | Sovereign Housing Association Limited |
| Issuer: | Sovereign Housing Capital Plc |
| Date of Valuation: | 31 October 2019 |

| New ActiveH Asset ID 70248 70249 70250 | Address F21, Selkirk Court, Cheltenham | County Gloucestershire | Local Authority | Postcode | Title Number | Freehold or Leasehold? | Asset Type | Numbers | Valuation | EUV-SH | MV-T |
|---|---|---------------------------|-----------------|--------------------|--------------|------------------------|------------|---------|-----------|----------|----------------------|
| 70249 | | | | | | | | | | | |
| | FOR CHILL CHARLEN IN THE | | Cheltenham | GL52 2QS | GR277437 | Freehold | Flat | 1 | MV-T | £52,171 | £94,916 |
| | F22, Selkirk Court, Cheltenham | Gloucestershire | Cheltenham | GL52 2QS | GR277437 | Freehold | Flat | 0 | MV-T | £34,109 | £54,761 |
| | F23, Selkirk Court, Cheltenham | Gloucestershire | Cheltenham | GL52 2QS | GR277437 | Freehold | Flat | 0 | MV-T | £34,109 | £54,761 |
| 70251 | F24, Selkirk Court, Cheltenham | Gloucestershire | Cheltenham | GL52 2QS | GR277437 | Freehold | Flat | 1 | MV-T | £52,171 | £94,916 |
| 70252 | F25, Selkirk Court, Cheltenham | Gloucestershire | Cheltenham | GL52 2QS | GR277437 | Freehold | Flat | 1 | MV-T | £47,481 | £86,383 |
| 70253 | F26, Selkirk Court, Cheltenham | Gloucestershire | Cheltenham | GL52 2QS | GR277437 | Freehold | Flat | 0 | MV-T | £34,109 | £54,761 |
| 70254 | F27, Selkirk Court, Cheltenham | Gloucestershire | Cheltenham | GL52 2QS | GR277437 | Freehold | Flat | 1 | MV-T | £52,164 | £94,904 |
| 70255 | F28, Selkirk Court, Cheltenham | Gloucestershire | Cheltenham | GL52 2QS | GR277437 | Freehold | Flat | 1 | MV-T | £49,687 | £90,396 |
| 70257 | 27, Gotherington Lane, Bishops Cleeve | Gloucestershire | Tewkesbury | GL52 8EN | GR365683 | Freehold | Flat | 2 | EUV-SH | £45,000 | 230,050 |
| 70258 | 29, Gotherington Lane, Bishops Cleeve | Gloucestershire | Tewkesbury | GL52 8EN | GR365683 | Freehold | Flat | 1 | EUV-SH | £55,208 | |
| 70259 | 31, Gotherington Lane, Bishops Cleeve | Gloucestershire | Tewkesbury | GL52 8EN | GR365683 | Freehold | Flat | 1 | EUV-SH | £55,208 | |
| 70260 | 33, Gotherington Lane, Bishops Cleeve | Gloucestershire | Tewkesbury | GL52 8EX | GR365683 | Freehold | Flat | 1 | EUV-SH | £55,208 | |
| 70260 | 35, Gotherington Lane, Bishops Cleeve | Gloucestershire | Tewkesbury | GL52 8EN | GR365683 | Freehold | Flat | 1 | EUV-SH | £55,208 | |
| | | | , | | | | | - | | | |
| 70262 | 37, Gotherington Lane, Bishops Cleeve | Gloucestershire | Tewkesbury | GL52 8EN | GR365683 | Freehold | Flat | 1 | EUV-SH | £55,208 | |
| 70263 | 39, Gotherington Lane, Bishops Cleeve | Gloucestershire | Tewkesbury | GL52 8EN | GR365683 | Freehold | Flat | 1 | EUV-SH | £55,208 | |
| 70264 | 41, Gotherington Lane, Bishops Cleeve | Gloucestershire | Tewkesbury | GL52 8EN | GR369694 | Freehold | House | 3 | EUV-SH | £139,078 | |
| 70265 | 43, Gotherington Lane, Bishops Cleeve | Gloucestershire | Tewkesbury | GL52 8EN | GR369696 | Freehold | House | 3 | EUV-SH | £139,078 | |
| 70300 | 1, Arnolds Way, London Road | Gloucestershire | Cotswold | GL7 1TA | GR50688 | Freehold | Flat | 1 | MV-T | £48,399 | £88,053 |
| 70301 | 2, Arnolds Way, London Road | Gloucestershire | Cotswold | GL7 1TA | GR50688 | Freehold | Flat | 0 | MV-T | £44,733 | £81,384 |
| 70302 | 3, Arnolds Way, London Road | Gloucestershire | Cotswold | GL7 1TA | GR50688 | Freehold | Flat | 1 | MV-T | £50,042 | £88,987 |
| 70303 | 4, Arnolds Way, London Road | Gloucestershire | Cotswold | GL7 1TA | GR50688 | Freehold | Flat | 1 | MV-T | £50,049 | £88,987 |
| 70304 | 5, Arnolds Way, London Road | Gloucestershire | Cotswold | GL7 1TA | GR50688 | Freehold | Flat | 1 | MV-T | £50,049 | £88,987 |
| 70305 | 6, Arnolds Way, London Road | Gloucestershire | Cotswold | GL7 1TA | GR50688 | Freehold | Flat | 1 | MV-T | £50,049 | £88,987 |
| 70306 | 7, Arnolds Way, London Road | Gloucestershire | Cotswold | GL7 1TA | GR50688 | Freehold | Flat | 1 | MV-T | £50,049 | £88,987 |
| 70307 | 8, Arnolds Way, London Road | Gloucestershire | Cotswold | GL7 1TA | GR50688 | Freehold | Flat | 1 | MV-T | £50,042 | £88,987 |
| 70310 | 11, Arnolds Way, London Road | Gloucestershire | Cotswold | GL7 1TA | GR50688 | Freehold | House | 3 | MV-T | £76,846 | £139,808 |
| 70311 | 12, Arnolds Way, London Road | Gloucestershire | Cotswold | GL7 1TA | GR50688 | Freehold | House | 3 | MV-T | £73,147 | £133,078 |
| 70312 | 14, Arnolds Way, London Road | Gloucestershire | Cotswold | GL7 1TA | GR50688 | Freehold | House | 3 | MV-T | £77,724 | £141,405 |
| 70313 | 15, Arnolds Way, London Road | Gloucestershire | Cotswold | GL7 1TA | GR50688 | Freehold | House | 3 | MV-T | £77,704 | £141,369 |
| 70320 | 22, Arnolds Way, London Road | Gloucestershire | Cotswold | GL7 1TA | GR50688 | Freehold | Bungalow | 2 | MV-T | £68,969 | £140,509 |
| 70321 | 23, Arnolds Way, London Road | Gloucestershire | Cotswold | GL7 1TA | GR50688 | Freehold | Bungalow | 2 | MV-T | £65,835 | £140,509 |
| 70322 | 24, Arnolds Way, London Road | Gloucestershire | Cotswold | GL7 1TA | GR50688 | Freehold | Bungalow | 2 | MV-T | £65,835 | £140,509 |
| 70324 | 26, Arnolds Way, London Road | Gloucestershire | Cotswold | GL7 1TA | GR50688 | Freehold | Flat | 1 | MV-T | £49,803 | £88,987 |
| 70326 | 28, Arnolds Way, London Road | Gloucestershire | Cotswold | GL7 1TA | GR50688 | Freehold | Flat | 1 | MV-T | £50,049 | £88,987 |
| 70329 | 31, Arnolds Way, London Road | Gloucestershire | Cotswold | GL7 1TA | GR50688 | Freehold | House | 3 | MV-T | £77,724 | £141,405 |
| 70330 | 32, Arnolds Way, London Road | Gloucestershire | Cotswold | GL7 1TA | GR50688 | Freehold | Flat | 1 | MV-T | £50,042 | £88,987 |
| 70331 | 33, Arnolds Way, London Road | Gloucestershire | Cotswold | GL7 1TA | GR50688 | Freehold | Flat | 1 | MV-T | £50,049 | £88,987 |
| 70332 | 34, Arnolds Way, London Road | Gloucestershire | Cotswold | GL7 1TA | GR50688 | Freehold | Flat | 1 | MV-T | £50,049 | £88,987 |
| 70333 | 35, Arnolds Way, London Road | Gloucestershire | Cotswold | GL7 1TA | GR50688 | Freehold | Flat | 1 | MV-T | £51,025 | £88,987 |
| 70334 | 36, Arnolds Way, London Road | Gloucestershire | Cotswold | GL7 1TA | GR50688 | Freehold | Bungalow | 2 | MV-T | £68,969 | £140,509 |
| 70335 | 37, Arnolds Way, London Road | Gloucestershire | Cotswold | GL7 1TA | GR50688 | Freehold | Bungalow | 2 | MV-T | £68,969 | £140,509 |
| 70337 | 39, Arnolds Way, London Road | Gloucestershire | Cotswold | GL7 1TA | GR50688 | Freehold | House | 3 | MV-T | £74,158 | £134,918 |
| 70338 | 40, Arnolds Way, London Road | Gloucestershire | Cotswold | GL7 1TA | GR178484 | Freehold | House | 3 | MV-T | £77,704 | £134,918 £141,369 |
| 70339 | | | | GL7 1TA GL7 1TA | | | | 2 | MV-T | £68,969 | |
| | 42, Arnolds Way, London Road | Gloucestershire | Cotswold | | GR50688 | Freehold | Bungalow | | | | £140,509 |
| 70341 | 44, Arnolds Way, London Road | Gloucestershire | Cotswold | GL7 1TA | GR50688 | Freehold | House | 3 | MV-T | £76,846 | £139,808 |
| 70342 | 45, Arnolds Way, London Road | Gloucestershire | Cotswold | GL7 1TA | GR50688 | Freehold | Bungalow | 2 | MV-T | £68,976 | £140,509 |
| 70343 | 46, Arnolds Way, London Road | Gloucestershire | Cotswold | GL7 1TA | GR50688 | Freehold | Bungalow | 2 | MV-T | £68,969 | £140,509 |
| 70346 | 49, Arnolds Way, London Road | Gloucestershire | Cotswold | GL7 1TA | GR50688 | Freehold | House | 3 | MV-T | £74,158 | £134,918 |
| 70348 | 51, Arnolds Way, London Road | Gloucestershire | Cotswold | GL7 1TA | GR50688 | Freehold | House | 3 | MV-T | £67,146 | £122,161 |
| 70349 | 52, Arnolds Way, London Road | Gloucestershire | Cotswold | GL7 1TA | GR50688 | Freehold | House | 3 | MV-T | £76,979 | £140,050 |
| 70350 | 53, Arnolds Way, London Road | Gloucestershire | Cotswold | GL7 1TA | GR50688 | Freehold | House | 3 | MV-T | £74,158 | £134,918 |
| 70353 | 56, Arnolds Way, London Road | Gloucestershire | Cotswold | GL7 1TA | GR50688 | Freehold | House | 3 | MV-T | £77,720 | £141,399 |
| 70355 | 58, Arnolds Way, London Road | Gloucestershire | Cotswold | GL7 1TA | GR50688 | Freehold | Bungalow | 2 | MV-T | £68,969 | £140,509 |
| 70356 | 59, Arnolds Way, London Road | Gloucestershire | Cotswold | GL7 1TA | GR50688 | Freehold | Flat | 1 | MV-T | £50,049 | £88,987 |
| 70357 | 60, Arnolds Way, London Road | Gloucestershire | Cotswold | GL7 1TA | GR50688 | Freehold | Flat | 0 | MV-T | £44,733 | £81,384 |
| 70358 | 61, Arnolds Way, London Road | Gloucestershire | Cotswold | GL7 1TA | GR50688 | Freehold | Flat | 1 | MV-T | £49,803 | £88,987 |
| 70359 | 62, Arnolds Way, London Road | Gloucestershire | Cotswold | GL7 1TA | GR50688 | Freehold | Flat | 0 | MV-T | £44,733 | £81,384 |
| 70364 | 67, Arnolds Way, London Road | Gloucestershire | Cotswold | GL7 1TA | GR50688 | Freehold | Bungalow | 2 | MV-T | £68,969 | £140,509 |
| | | | | | | | - | | | | |

| Valuer: | JLL |
|--------------------|---------------------------------------|
| Borrower: | Sovereign Housing Association Limited |
| Issuer: | Sovereign Housing Capital Plc |
| Date of Valuation: | 31 October 2019 |
| | |

| | | | | | | | | Bedroom | Basis of | | |
|----------------------|-------------------------------------|-----------------|-----------------|----------|----------------------|------------------------|----------------|---------|-----------|--------------------|----------------------|
| New ActiveH Asset ID | Address | County | Local Authority | Postcode | Title Number | Freehold or Leasehold? | Asset Type | Numbers | Valuation | EUV-SH | MV-T |
| 70365 | 68, Arnolds Way, London Road | Gloucestershire | Cotswold | GL7 1TA | GR50688 | Freehold | Flat | 1 | MV-T | £50,049 | £88,987 |
| 70366 | 69, Arnolds Way, London Road | Gloucestershire | Cotswold | GL7 1TA | GR50688 | Freehold | Flat | 1 | MV-T | £50,049 | £88,987 |
| 70367 | 70, Arnolds Way, London Road | Gloucestershire | Cotswold | GL7 1TA | GR50688 | Freehold | Flat | 1 | MV-T | £70,469 | £90,621 |
| 70368 | 71, Arnolds Way, London Road | Gloucestershire | Cotswold | GL7 1TA | GR50688 | Freehold | Flat | 1 | MV-T | £50,042 | £88,987 |
| 70369 | 72, Arnolds Way, London Road | Gloucestershire | Cotswold | GL7 1TA | GR50688 | Freehold | Flat | 1 | MV-T | £50,049 | £88,987 |
| 70372 | 75, Arnolds Way, London Road | Gloucestershire | Cotswold | GL7 1TA | GR50688 | Freehold | Flat | 0 | MV-T | £44,733 | £81,384 |
| 70383 | 5, Barnett Close, Cheltenham | Gloucestershire | Cheltenham | GL51 OWG | GR163507 | Freehold | House | 2 | MV-T | £63,547 | £115,613 |
| 70385 | 7, Barnett Close, Cheltenham | Gloucestershire | Cheltenham | GL51 0WG | GR163507 | Freehold | House | 2 | MV-T | £63,540 | £115,601 |
| 70386 | 9, Barnett Close, Cheltenham | Gloucestershire | Cheltenham | GL51 0WG | GR163507 | Freehold | House | 2 | MV-T | £63,547 | £115,613 |
| 70388 | 15, Barnett Close, Cheltenham | Gloucestershire | Cheltenham | GL51 0WG | GR163507 | Freehold | House | 2 | MV-T | £63,547 | £115,613 |
| 70389 | 17, Barnett Close, Cheltenham | Gloucestershire | Cheltenham | GL51 0WG | GR163507 | Freehold | House | 3 | MV-T | £71,297 | £129,713 |
| 70393 | 6, Bodnam Road, Cheltenham | Gloucestershire | Cheltenham | GL51 OWE | GR163507 | Freehold | House | 3 | MV-T | £71,297 | £129,713 |
| 70395 | 8, Bodnam Road, Cheltenham | Gloucestershire | Cheltenham | GL51 OWE | GR163507 | Freehold | House | 3 | MV-T | £71,297 | £129,713 |
| 70395 | 10, Bodnam Road, Cheltenham | Gloucestershire | Cheltenham | GL51 OWE | GR163507 | Freehold | House | 2 | MV-T | £63,547 | £129,713 £115,613 |
| 70399 | 12, Bodnam Road, Cheltenham | Gloucestershire | Cheltenham | GL51 OWE | GR163507 | Freehold | | 2 | MV-T | £63,261 | £115,015 |
| 70399 | 14, Bodnam Road, Cheltenham | Gloucestershire | Cheltenham | GL51 OWE | GR163507 GR163507 | Freehold | House House | 2 | MV-T | £63,261 £63,547 | £115,092 £115,613 |
| 70400 | | | | | | | | 2 | MV-T | £63,547 £63,547 | |
| | 16, Bodnam Road, Cheltenham | Gloucestershire | Cheltenham | GL51 OWE | GR163507 | Freehold | House | | | | £115,613 |
| 70403 | 18, Bodnam Road, Cheltenham | Gloucestershire | Cheltenham | GL51 OWE | GR163507 | Freehold | House | 3 | MV-T | £71,297 | £129,713 |
| 70404 | 20, Bodnam Road, Cheltenham | Gloucestershire | Cheltenham | GL51 OWE | GR163507 | Freehold | House | 2 | MV-T | £63,547 | £115,613 |
| 70405 | 22, Bodnam Road, Cheltenham | Gloucestershire | Cheltenham | GL51 OWE | GR163507 | Freehold | House | 2 | MV-T | £63,547 | £115,613 |
| 70406 | 24, Bodnam Road, Cheltenham | Gloucestershire | Cheltenham | GL51 OWE | GR163507 | Freehold | House | 3 | MV-T | £71,297 | £129,713 |
| 70407 | 26, Bodnam Road, Cheltenham | Gloucestershire | Cheltenham | GL51 OWE | GR163507 | Freehold | House | 2 | MV-T | £63,529 | £115,579 |
| 70408 | 28, Bodnam Road, Cheltenham | Gloucestershire | Cheltenham | GL51 OWE | GR163507 | Freehold | House | 2 | MV-T | £57,227 | £104,114 |
| 70409 | 30, Bodnam Road, Cheltenham | Gloucestershire | Cheltenham | GL51 OWE | GR163507 | Freehold | House | 2 | MV-T | £63,547 | £115,613 |
| 70410 | 32, Bodnam Road, Cheltenham | Gloucestershire | Cheltenham | GL51 OWE | GR163507 | Freehold | House | 2 | MV-T | £63,547 | £115,613 |
| 70426 | 1, Dorset House, Devonshire Street | Gloucestershire | Cheltenham | GL50 3NP | GR127352 | Freehold | Flat | 1 | MV-T | £53,089 | £85,564 |
| 70427 | 2, Dorset House, Devonshire Street | Gloucestershire | Cheltenham | GL50 3NP | GR127352 | Freehold | Flat | 1 | MV-T | £53,187 | £85,564 |
| 70428 | 3, Dorset House, Devonshire Street | Gloucestershire | Cheltenham | GL50 3NP | GR127352 | Freehold | Flat | 1 | MV-T | £53,175 | £85,564 |
| 70429 | 4, Dorset House, Devonshire Street | Gloucestershire | Cheltenham | GL50 3NP | GR127352 | Freehold | Flat | 1 | MV-T | £53,187 | £85,564 |
| 70430 | 5, Dorset House, Devonshire Street | Gloucestershire | Cheltenham | GL50 3NP | GR127352 | Freehold | Flat | 1 | MV-T | £53,175 | £85,564 |
| 70431 | 6, Dorset House, Devonshire Street | Gloucestershire | Cheltenham | GL50 3NP | GR127352 | Freehold | Flat | 1 | MV-T | £53,296 | £85,564 |
| 70432 | 7, Dorset House, Devonshire Street | Gloucestershire | Cheltenham | GL50 3NP | GR127352 | Freehold | Flat | 1 | MV-T | £52,770 | £85,564 |
| 70433 | 8, Dorset House, Devonshire Street | Gloucestershire | Cheltenham | GL50 3NP | GR127352 | Freehold | Flat | 1 | MV-T | £53,175 | £85,564 |
| 70434 | 9, Dorset House, Devonshire Street | Gloucestershire | Cheltenham | GL50 3NP | GR127352 | Freehold | Flat | 1 | MV-T | £50,399 | £85,564 |
| 70435 | 10, Dorset House, Devonshire Street | Gloucestershire | Cheltenham | GL50 3NP | GR127352 | Freehold | Flat | 1 | MV-T | £53,175 | £85,564 |
| 70438 | 3, Elizabeth Gardens, Tetbury | Gloucestershire | Cotswold | GL8 8JX | GR210903 | Freehold | House | 4 | EUV-SH | £73,900 | |
| 70439 | 4, Elizabeth Gardens, Tetbury | Gloucestershire | Cotswold | GL8 8JX | GR210903 | Freehold | House | 3 | EUV-SH | £59,600 | |
| 70440 | 5, Elizabeth Gardens, Tetbury | Gloucestershire | Cotswold | GL8 8JX | GR210903 | Freehold | House | 3 | EUV-SH | £62,400 | |
| 70441 | 6, Elizabeth Gardens, Tetbury | Gloucestershire | Cotswold | GL8 8JX | GR210903 | Freehold | House | 2 | EUV-SH | £54,600 | |
| 70442 | 7, Elizabeth Gardens, Tetbury | Gloucestershire | Cotswold | GL8 8JX | GR210903 | Freehold | House | 2 | EUV-SH | £54,600 | |
| 70443 | 8, Elizabeth Gardens, Tetbury | Gloucestershire | Cotswold | GL8 8JX | GR210297 | Freehold | House | 2 | EUV-SH | £71,532 | |
| 70444 | 9, Elizabeth Gardens, Tetbury | Gloucestershire | Cotswold | GL8 8JX | GR210297 | Freehold | House | 2 | EUV-SH | £72,852 | |
| 70445 | 10, Elizabeth Gardens, Tetbury | Gloucestershire | Cotswold | GL8 8JX | GR210297 | Freehold | House | 3 | EUV-SH | £82,779 | |
| 70446 | 11, Elizabeth Gardens, Tetbury | Gloucestershire | Cotswold | GL8 8JX | GR210297 | Freehold | House | 2 | EUV-SH | £73,454 | |
| 70440 | 12, Elizabeth Gardens, Tetbury | Gloucestershire | Cotswold | GL8 8JX | GR210297 | Freehold | House | 3 | EUV-SH | £82,779 | |
| 70448 | 13, Elizabeth Gardens, Tetbury | Gloucestershire | Cotswold | GL8 8JX | GR210297 | Freehold | House | 2 | EUV-SH | £73,454 | |
| 70448 | | Gloucestershire | Cotswold | GL8 8JX | GR210297 GR210903 | Freehold | House | 2 | EUV-SH | £52,700 | |
| 70449 | 14, Elizabeth Gardens, Tetbury | | | GL51 OWX | | | | 2 | | | 6120 712 |
| | 1, Field Court, Pilgrove Way | Gloucestershire | Cheltenham | | GR163507 | Freehold | House | | MV-T | £71,297 | £129,713 |
| 70451 | 2, Field Court, Pilgrove Way | Gloucestershire | Cheltenham | GL51 OWX | GR163507 | Freehold | House | 3 3 | MV-T | £72,023 | £131,033 |
| 70452 | 3, Field Court, Pilgrove Way | Gloucestershire | Cheltenham | GL51 OWX | GR163507 | Freehold | House | | MV-T | £71,297 | £129,713 |
| 70455 | 3, Foss Field, Winstone | Gloucestershire | Cotswold | GL7 7JY | GR171988 | Freehold | House | 3 | EUV-SH | £82,779 | |
| 70456 | 4, Foss Field, Winstone | Gloucestershire | Cotswold | GL7 7JY | GR171988 | Freehold | House | 2 | EUV-SH | £73,461 | |
| 70459 | 3A, Foss Field, Winstone | Gloucestershire | Cotswold | GL7 7JY | GR171988 | Freehold | House | 3 | EUV-SH | £82,779 | |
| 70460 | 4A, Foss Field, Winstone | Gloucestershire | Cotswold | GL7 7JY | GR171988 | Freehold | House | 2 | EUV-SH | £73,454 | |
| 70461 | 7, Greens Close, Great Rissington | Gloucestershire | Cotswold | GL54 2LJ | GR171990 | Freehold | House | 2 | MV-T | £67,612 | £123,008 |
| 70462 | 8, Greens Close, Great Rissington | Gloucestershire | Cotswold | GL54 2LJ | GR171990 | Freehold | House | 3 | MV-T | £77,724 | £141,405 |
| 70463 | 9, Greens Close, Great Rissington | Gloucestershire | Cotswold | GL54 2LJ | GR171990 | Freehold | House | 3 | MV-T | £77,724 | £141,405 |
| 70464 | 13, Greens Close, Great Rissington | Gloucestershire | Cotswold | GL54 2LJ | GR190068 | Freehold | House | 3 | EUV-SH | £73,400 | |
| | | | | | | | | | | | |

| JLL |
|---------------------------------------|
| Sovereign Housing Association Limited |
| Sovereign Housing Capital Plc |
| 31 October 2019 |
| |

| | | | | | | | | Bedroom | Basis of | | |
|----------------------|--|------------------|-----------------|----------|--------------|------------------------|------------|---------|-----------|---------|----------------------|
| New ActiveH Asset ID | Address | County | Local Authority | Postcode | Title Number | Freehold or Leasehold? | Asset Type | Numbers | Valuation | EUV-SH | MV-T |
| 70465 | 16, Greens Close, Great Rissington | Gloucestershire | Cotswold | GL54 2LJ | GR190068 | Freehold | House | 3 | EUV-SH | £71,500 | |
| 70466 | 17, Greens Close, Great Rissington | Gloucestershire | Cotswold | GL54 2LJ | GR190100 | Freehold | House | 3 | EUV-SH | £82,779 | |
| 70467 | 18, Greens Close, Great Rissington | Gloucestershire | Cotswold | GL54 2LJ | GR190100 | Freehold | House | 3 | EUV-SH | £82,775 | |
| 70468 | 19, Greens Close, Great Rissington | Gloucestershire | Cotswold | GL54 2LJ | GR190100 | Freehold | House | 2 | EUV-SH | £73,454 | |
| 70472 | 4, Hobbs Lane, Woodmancote | Gloucestershire | Cotswold | GL7 7DR | GR164524 | Freehold | House | 3 | EUV-SH | £82,779 | |
| 70473 | 5, Hobbs Lane, Woodmancote | Gloucestershire | Cotswold | GL7 7DR | GR164524 | Freehold | House | 3 | EUV-SH | £82,779 | |
| 70474 | 6, Hobbs Lane, Woodmancote | Gloucestershire | Cotswold | GL7 7DR | GR164524 | Freehold | House | 2 | EUV-SH | £69,969 | |
| 70475 | 7, Hobbs Lane, Woodmancote | Gloucestershire | Cotswold | GL7 7DR | GR164524 | Freehold | Flat | 1 | EUV-SH | £52,517 | |
| 70476 | 8, Hobbs Lane, Woodmancote | Gloucestershire | Cotswold | GL7 7DR | GR164524 | Freehold | Flat | 1 | EUV-SH | £53,310 | |
| 70544 | 16, Pilgrove Way, Springfields | Gloucestershire | Cheltenham | GL51 0WA | GR163507 | Freehold | House | 2 | MV-T | £63,547 | £115.613 |
| 70545 | 18, Pilgrove Way, Springfields | Gloucestershire | Cheltenham | GL51 OWA | GR163507 | Freehold | House | 2 | MV-T | £63,547 | £115.613 |
| 70546 | 20, Pilgrove Way, Springfields | Gloucestershire | Cheltenham | GL51 OWA | GR163507 | Freehold | House | 3 | MV-T | £71,297 | £129,713 |
| 70547 | 22, Pilgrove Way, Springfields | Gloucestershire | Cheltenham | GL51 OWA | GR163507 | Freehold | House | 2 | MV-T | £63,535 | £115,590 |
| 70548 | 24, Pilgrove Way, Springfields | Gloucestershire | Cheltenham | GL51 OWA | GR163507 | Freehold | House | 3 | MV-T | £71,297 | £129,713 |
| 70549 | 24, Pilgrove Way, Springfields 26, Pilgrove Way, Springfields | Gloucestershire | Cheltenham | GL51 OWA | GR163507 | Freehold | House | 3 | MV-T | £71,297 | £129,713 |
| 70550 | 28, Pilgrove Way, Springfields | Gloucestershire | Cheltenham | GL51 OWA | GR163507 | Freehold | House | 2 | MV-T | £63,540 | £115,601 |
| 70551 | 30, Pilgrove Way, Springfields | Gloucestershire | Cheltenham | GL51 OWA | GR163507 | Freehold | House | 2 | MV-T | £62,176 | £113,119 |
| 70552 | | Gloucestershire | Cheltenham | GL51 OWA | GR163507 | Freehold | | 2 | MV-T | £63,547 | £115,119 £115,613 |
| | 32, Pilgrove Way, Springfields | | | | | | House | | | | 1115,013 |
| 70553 | 7, Romney Road, Tetbury | Gloucestershire | Cotswold | GL8 8JU | GR210297 | Freehold | Bungalow | 2 | EUV-SH | £60,191 | |
| 70554 | 11, Romney Road, Tetbury | Gloucestershire | Cotswold | GL8 8JU | GR210903 | Freehold | House | 2 | EUV-SH | £73,454 | |
| 70555 | 13, Romney Road, Tetbury | Gloucestershire | Cotswold | GL8 8JU | GR204168 | Freehold | House | 3 | EUV-SH | £82,779 | |
| 70556 | 15, Romney Road, Tetbury | Gloucestershire | Cotswold | GL8 8JU | GR204168 | Freehold | House | 3 | EUV-SH | £82,779 | |
| 70557 | 19, Romney Road, Tetbury | Gloucestershire | Cotswold | GL8 8JU | GR189329 | Freehold | House | 4 | EUV-SH | £82,084 | |
| 70558 | 21, Romney Road, Tetbury | Gloucestershire | Cotswold | GL8 8JU | GR64737 | Freehold | House | 2 | EUV-SH | £73,461 | |
| 70559 | 23, Romney Road, Tetbury | Gloucestershire | Cotswold | GL8 8JU | GR189329 | Freehold | House | 4 | EUV-SH | £86,654 | |
| 70560 | 25, Romney Road, Tetbury | Gloucestershire | Cotswold | GL8 8JU | GR189329 | Freehold | House | 3 | EUV-SH | £82,779 | |
| 70561 | 26, Romney Road, Tetbury | Gloucestershire | Cotswold | GL8 8JU | GR189329 | Freehold | House | 2 | EUV-SH | £73,454 | |
| 70562 | 27, Romney Road, Tetbury | Gloucestershire | Cotswold | GL8 8JU | GR189329 | Freehold | House | 2 | EUV-SH | £73,454 | |
| 70563 | 28, Romney Road, Tetbury | Gloucestershire | Cotswold | GL8 8JU | GR189329 | Freehold | House | 2 | EUV-SH | £73,454 | |
| 70564 | 29, Romney Road, Tetbury | Gloucestershire | Cotswold | GL8 8JU | GR189329 | Freehold | House | 2 | EUV-SH | £72,009 | |
| 70565 | 31, Romney Road, Tetbury | Gloucestershire | Cotswold | GL8 8JU | GR189329 | Freehold | Bungalow | 2 | EUV-SH | £69,204 | |
| 70566 | 33, Romney Road, Tetbury | Gloucestershire | Cotswold | GL8 8JU | GR189329 | Freehold | Bungalow | 2 | EUV-SH | £69,773 | |
| 70567 | 35, Romney Road, Tetbury | Gloucestershire | Cotswold | GL8 8JU | GR189329 | Freehold | House | 3 | EUV-SH | £82,775 | |
| 70568 | 37, Romney Road, Tetbury | Gloucestershire | Cotswold | GL8 8JU | GR189329 | Freehold | House | 3 | EUV-SH | £82,779 | |
| 70569 | 39, Romney Road, Tetbury | Gloucestershire | Cotswold | GL8 8JU | GR189329 | Freehold | House | 3 | EUV-SH | £82,779 | |
| 70570 | 41, Romney Road, Tetbury | Gloucestershire | Cotswold | GL8 8JU | GR189329 | Freehold | House | 4 | EUV-SH | £88,326 | |
| 70571 | 43, Romney Road, Tetbury | Gloucestershire | Cotswold | GL8 8JU | GR189329 | Freehold | House | 3 | EUV-SH | £82,779 | |
| 70572 | 45, Romney Road, Tetbury | Gloucestershire | Cotswold | GL8 8JU | GR189329 | Freehold | Bungalow | 2 | EUV-SH | £72,894 | |
| 70573 | 47, Romney Road, Tetbury | Gloucestershire | Cotswold | GL8 8JU | GR189329 | Freehold | Bungalow | 2 | EUV-SH | £73,454 | |
| 70574 | 1, Webb Road, Tetbury | Gloucestershire | Cotswold | GL8 8EL | GR189329 | Freehold | House | 3 | EUV-SH | £82,779 | |
| 70575 | 2, Webb Road, Tetbury | Gloucestershire | Cotswold | GL8 8EL | GR189329 | Freehold | House | 3 | EUV-SH | £82,775 | |
| 70576 | 3, Webb Road, Tetbury | Gloucestershire | Cotswold | GL8 8EL | GR189329 | Freehold | House | 2 | EUV-SH | £73,454 | |
| 70577 | 4, Webb Road, Tetbury | Gloucestershire | Cotswold | GL8 8EL | GR189329 | Freehold | House | 2 | EUV-SH | £73,454 | |
| 70578 | 5, Webb Road, Tetbury | Gloucestershire | Cotswold | GL8 8EL | GR189329 | Freehold | House | 3 | EUV-SH | £82,779 | |
| 70579 | 6, Webb Road, Tetbury | Gloucestershire | Cotswold | GL8 8EL | GR189329 | Freehold | House | 3 | EUV-SH | £82,376 | |
| 70580 | 7, Webb Road, Tetbury | Gloucestershire | Cotswold | GL8 8EL | GR189329 | Freehold | House | 3 | EUV-SH | £82,779 | |
| 70581 | 8, Webb Road, Tetbury | Gloucestershire | Cotswold | GL8 8EL | GR189329 | Freehold | House | 5 | EUV-SH | £92,755 | |
| 70582 | 9, Webb Road, Tetbury | Gloucestershire | Cotswold | GL8 8EL | GR189329 | Freehold | House | 3 | EUV-SH | £82,779 | |
| 70583 | 10, Webb Road, Tetbury | Gloucestershire | Cotswold | GL8 8EL | GR189329 | Freehold | House | 3 | EUV-SH | £82,779 | |
| 70584 | 11, Webb Road, Tetbury | Gloucestershire | Cotswold | GL8 8EL | GR189329 | Freehold | House | 3 | EUV-SH | £82,779 | |
| 70585 | 12, Webb Road, Tetbury | Gloucestershire | Cotswold | GL8 8EL | GR189329 | Freehold | House | 3 | EUV-SH | £82,779 | |
| 70586 | 13, Webb Road, Tetbury | Gloucestershire | Cotswold | GL8 8EL | GR189329 | Freehold | House | 3 | EUV-SH | £82,376 | |
| 70587 | 14, Webb Road, Tetbury | Gloucestershire | Cotswold | GL8 8EL | GR189329 | Freehold | House | 2 | EUV-SH | £73,454 | |
| 70588 | 15, Webb Road, Tetbury | Gloucestershire | Cotswold | GL8 8EL | GR189329 | Freehold | House | 2 | EUV-SH | £73,454 | |
| 70589 | 16, Webb Road, Tetbury | Gloucestershire | Cotswold | GL8 8EL | GR189329 | Freehold | House | 2 | EUV-SH | £73,108 | |
| 70590 | 19, Webb Road, Tetbury | Gloucestershire | Cotswold | GL8 8EL | GR189329 | Freehold | House | 3 | EUV-SH | £82,779 | |
| 70591 | 20, Webb Road, Tetbury | Gloucestershire | Cotswold | GL8 8EL | GR189329 | Freehold | House | 3 | EUV-SH | £82,779 | |
| 70592 | 21, Webb Road, Tetbury | Gloucestershire | Cotswold | GL8 8EL | GR189329 | Freehold | House | 3 | EUV-SH | £82,779 | |
| , | 21, 11000 Holdy, Ictobary | Gioacesterstille | Cotsword | GLO DEL | 01103323 | ricentitu | nouse | 5 | 201-311 | 102,775 | |
| | | | | | | | | | | | |

| JLL |
|---------------------------------------|
| Sovereign Housing Association Limited |
| Sovereign Housing Capital Plc |
| 31 October 2019 |
| |

| | | | | | | | | Bedroom | Basis of | | |
|----------------------|--|------------------------------------|------------------|----------------------|----------------------|------------------------|------------|---------|------------------|--------------------|----------------------|
| New ActiveH Asset ID | Address | County | Local Authority | Postcode | Title Number | Freehold or Leasehold? | Asset Type | Numbers | Valuation | EUV-SH | MV-T |
| 70593 | 22, Webb Road, Tetbury | Gloucestershire | Cotswold | GL8 8EL | GR189329 | Freehold | House | 3 | EUV-SH | £82,779 | |
| 70594 | 23, Webb Road, Tetbury | Gloucestershire | Cotswold | GL8 8EL | GR189329 | Freehold | House | 3 | EUV-SH | £82,779 | |
| 70595 | 24, Webb Road, Tetbury | Gloucestershire | Cotswold | GL8 8EL | GR189329 | Freehold | House | 2 | EUV-SH | £73,454 | |
| 70596 | 25, Webb Road, Tetbury | Gloucestershire | Cotswold | GL8 8EL | GR189329 | Freehold | House | 2 | EUV-SH | £73,454 | |
| 70597 | 26, Webb Road, Tetbury | Gloucestershire | Cotswold | GL8 8EL | GR189329 | Freehold | House | 2 | EUV-SH | £73,454 | |
| 70598 | 27, Webb Road, Tetbury | Gloucestershire | Cotswold | GL8 8EL | GR189329 | Freehold | House | 3 | EUV-SH | £82,779 | |
| 70599 | 28, Webb Road, Tetbury | Gloucestershire | Cotswold | GL8 8EL | GR189329 | Freehold | House | 3 | EUV-SH | £82,779 | |
| 70600 | 29, Webb Road, Tetbury | Gloucestershire | Cotswold | GL8 8EL | GR189329 | Freehold | House | 3 | EUV-SH | £82,779 | |
| 70601 | 30, Webb Road, Tetbury | Gloucestershire | Cotswold | GL8 8EL | GR189329 | Freehold | House | 2 | EUV-SH | £73,454 | |
| 70602 | 1, Windsor Road, Tetbury | Gloucestershire | Cotswold | GL8 8JY | GR204168 | Freehold | House | 2 | EUV-SH | £72,569 | |
| 70603 | 3, Windsor Road, Tetbury | Gloucestershire | Cotswold | GL8 8JY | GR204168 | Freehold | House | 2 | EUV-SH | £73,454 | |
| 70604 | 7, Windsor Road, Tetbury | Gloucestershire | Cotswold | GL8 8JY | GR204168 | Freehold | Bungalow | 2 | EUV-SH | £73,454 | |
| 70605 | 9, Windsor Road, Tetbury | Gloucestershire | Cotswold | GL8 8JY | GR204168 | Freehold | House | 2 | EUV-SH | £73,461 | |
| 70606 | 11, Windsor Road, Tetbury | Gloucestershire | Cotswold | GL8 8JY | GR210297 | Freehold | House | 3 | EUV-SH | £89,673 | |
| 70607 | 13, Windsor Road, Tetbury | Gloucestershire | Cotswold | GL8 8JY | GR210297 | Freehold | House | 3 | EUV-SH | £82,779 | |
| 70608 | 15, Windsor Road, Tetbury | Gloucestershire | Cotswold | GL8 8JY | GR210297 | Freehold | House | 3 | EUV-SH | £82,779 | |
| 70609 | 17, Windsor Road, Tetbury | Gloucestershire | Cotswold | GL8 8JY | GR210297 | Freehold | House | 4 | EUV-SH | £84,224 | |
| 70661 | 1, Whitley Way, Moreton-In-Marsh | Gloucestershire | Cotswold | GL56 0GR | GR371006 | Freehold | Flat | 1 | EUV-SH | £58,500 | |
| 70662 | 3, Whitley Way, Moreton-In-Marsh | Gloucestershire | Cotswold | GL56 0GR | GR371006 | Freehold | House | 2 | EUV-SH | £118,900 | |
| 70663 | 5, Whitley Way, Moreton-In-Marsh | Gloucestershire | Cotswold | GL56 0GH | GR371006 | Freehold | House | 2 | MV-T | £75,958 | £138,192 |
| 70665 | 7, Whitley Way, Moreton-In-Marsh | Gloucestershire | Cotswold | GL56 0GR | GR371006 | Freehold | House | 3 | MV-T | £89,020 | £161,957 |
| 70666 | 9, Whitley Way, Moreton-In-Marsh | Gloucestershire | Cotswold | GL56 OGR | GR373916 | Freehold | House | 3 | EUV-SH | £112,500 | 1101,557 |
| 70667 | 11, Whitley Way, Moreton-In-Marsh | Gloucestershire | Cotswold | GL56 0GR | GR373916 | Freehold | House | 2 | EUV-SH | £97,600 | |
| 70668 | 13, Whitley Way, Moreton-In-Marsh | Gloucestershire | Cotswold | GL56 0GR | GR373916 | Freehold | House | 2 | EUV-SH | £81,300 | |
| 70669 | 15, Whitley Way, Moreton-In-Marsh | Gloucestershire | Cotswold | GL56 0GR | GR373916 | Freehold | House | 4 | MV-T | £99,631 | £181,262 |
| 70670 | 17, Whitley Way, Moreton-In-Marsh | Gloucestershire | Cotswold | GL56 OGR | GR373916 | Freehold | Flat | 4 | EUV-SH | £39,000 | 1101,202 |
| 70671 | 19, Whitley Way, Moreton-In-Marsh | Gloucestershire | Cotswold | GL56 OGR | GR373916 | Freehold | House | 2 | MV-T | £78,230 | £142,326 |
| 70672 | | Gloucestershire | Cotswold | GL56 OGR | GR373916 | Freehold | House | 2 | MV-T | £78,230 | £142,326 |
| 70672 | 21, Whitley Way, Moreton-In-Marsh 23, Whitley Way, Moreton-In-Marsh | Gloucestershire | Cotswold | GL56 OGR | GR373916 GR373916 | Freehold | House | 2 | MV-T | £88,811 | £142,326 £161,576 |
| 70674 | | Gloucestershire | Cotswold | GL56 0GN | GR373918 | Freehold | House | 4 | MV-T | £79,229 | £169,580 |
| 70678 | 39, Halifax Way, Moreton-In-Marsh 6, Cowslip Drive, Bishops Cleeve | Gloucestershire | Tewkesbury | GL52 8ET | GR369704 | Freehold | House | 3 | MV-T | 1/9,229 | £167,473 |
| 70679 | 8, Cowslip Drive, Bishops Cleeve | Gloucestershire | Tewkesbury | GL52 8ET | GR369705 | Freehold | House | 3 | MV-T | | £167,473 |
| | | | , | | | | | 3 | MV-T | | £167,473 £167,473 |
| 70680 | 10, Cowslip Drive, Bishops Cleeve | Gloucestershire | Tewkesbury | GL52 8ET | GR369706 | Freehold | House | 3 | MV-T | | |
| 70681 | 14, Cowslip Drive, Bishops Cleeve | Gloucestershire | Tewkesbury | GL52 8ET | GR369703 | Freehold | House | | | 602.650 | £167,473 |
| 70805 70806 | 15, Renard Rise, Stonehouse | Gloucestershire | Stroud | GL10 2BS GL10 2BS | GR365231 | Freehold | House | 3 3 | EUV-SH EUV-SH | £82,658 £81,432 | |
| 70806 | 16, Renard Rise, Stonehouse | Gloucestershire | Stroud | | GR365231 | Freehold | House | 3 | EUV-SH EUV-SH | | |
| 70807 | 22, Renard Rise, Stonehouse | Gloucestershire | Stroud Stroud | GL10 2BS GL10 2BS | GR365231 GR365231 | Freehold Freehold | House | 4 | EUV-SH EUV-SH | £90,250 £90,250 | |
| 70808 | 23, Renard Rise, Stonehouse | Gloucestershire Gloucestershire | | | | | House | 4 | EUV-SH EUV-SH | | |
| | 31, Renard Rise, Stonehouse | | Stroud | GL10 2BS | GR365231 | Freehold | House | | | £69,210 | |
| 70810 | 32, Renard Rise, Stonehouse | Gloucestershire | Stroud | GL10 2BS | GR365231 | Freehold | House | 2 | EUV-SH | £68,824 | |
| 70811 | 33, Renard Rise, Stonehouse | Gloucestershire | Stroud | GL10 2BS | GR365231 | Freehold | House | 4 | EUV-SH | £89,832 | |
| 70812 | 34, Renard Rise, Stonehouse | Gloucestershire | Stroud | GL10 2BS | GR365231 | Freehold | House | | EUV-SH | £90,813 | |
| 70813 | 47, Renard Rise, Stonehouse | Gloucestershire | Stroud | GL10 2BS | GR365231 | Freehold | House | 2 | EUV-SH | £52,800 | |
| 70814 | 48, Renard Rise, Stonehouse | Gloucestershire | Stroud | GL10 2BS | GR365231 | Freehold | House | 2 | EUV-SH | £52,800 | |
| 70815 | 49, Renard Rise, Stonehouse | Gloucestershire | Stroud | GL10 2BS | GR365231 | Freehold | House | 2 | EUV-SH | £52,800 | |
| 70816 | 50, Renard Rise, Stonehouse | Gloucestershire | Stroud | GL10 2BS | GR365231 | Freehold | House | 2 | EUV-SH | £52,800 | |
| 70817 | 58, Renard Rise, Stonehouse | Gloucestershire | Stroud | GL10 2BT | GR370869 | Freehold | House | 3 | EUV-SH | £82,552 | |
| 70818 | 59, Renard Rise, Stonehouse | Gloucestershire | Stroud | GL10 2BT | GR370869 | Freehold | House | 3 | EUV-SH | £82,658 | |
| 70819 | 60, Renard Rise, Stonehouse | Gloucestershire | Stroud | GL10 2BT | GR370869 | Freehold | House | 4 | EUV-SH | £90,820 | |
| 70820 | 61, Renard Rise, Stonehouse | Gloucestershire | Stroud | GL10 2BT | GR370869 | Freehold | House | 4 | EUV-SH | £89,708 | |
| 70821 | 62, Renard Rise, Stonehouse | Gloucestershire | Stroud | GL10 2BT | GR370869 | Freehold | House | 4 | EUV-SH | £89,708 | |
| 70822 | 63, Renard Rise, Stonehouse | Gloucestershire | Stroud | GL10 2BT | GR370869 | Freehold | House | 4 | EUV-SH | £90,695 | |
| 70823 | 64, Renard Rise, Stonehouse | Gloucestershire | Stroud | GL10 2BT | GR372928 | Freehold | House | 3 | EUV-SH | £82,552 | |
| 70824 | 65, Renard Rise, Stonehouse | Gloucestershire | Stroud | GL10 2BT | GR372928 | Freehold | House | 3 | EUV-SH | £82,552 | |
| 70825 | 77, Renard Rise, Stonehouse | Gloucestershire | Stroud | GL10 2BT | GR365229 | Freehold | House | 2 | EUV-SH | £52,800 | |
| 70826 | 78, Renard Rise, Stonehouse | Gloucestershire | Stroud | GL10 2BT | GR365229 | Freehold | House | 2 | EUV-SH | £48,400 | |
| 70827 | 79, Renard Rise, Stonehouse | Gloucestershire | Stroud | GL10 2BT | GR365229 | Freehold | House | 3 | EUV-SH | £47,000 | |
| 70828 | 80, Renard Rise, Stonehouse | Gloucestershire | Stroud | GL10 2BT | GR365229 | Freehold | House | 3 | EUV-SH | £47,000 | |
| | | | | | | | | | | | |

| Valuer: | JLL |
|--------------------|---------------------------------------|
| Borrower: | Sovereign Housing Association Limited |
| Issuer: | Sovereign Housing Capital Plc |
| Date of Valuation: | 31 October 2019 |

| | | | | | | | | Bedroom | Basis of | | |
|----------------------|--|--------------------|--------------------------------------|----------------------|----------------------|------------------------|----------------|---------|------------------|----------------------|------|
| New ActiveH Asset ID | Address | County | Local Authority | Postcode | Title Number | Freehold or Leasehold? | Asset Type | Numbers | Valuation | EUV-SH | MV-T |
| 70829 | 81, Renard Rise, Stonehouse | Gloucestershire | Stroud | GL10 2BT | GR365229 | Freehold | House | 1 | EUV-SH | £52,500 | |
| 70833 | 86, Renard Rise, Stonehouse | Gloucestershire | Stroud | GL10 2BT | GR372928 | Freehold | House | 3 | EUV-SH | £82,657 | |
| 70834 | 87, Renard Rise, Stonehouse | Gloucestershire | Stroud | GL10 2BT | GR372928 | Freehold | House | 3 | EUV-SH | £82,665 | |
| 70883 | 2, Reade Close, Hanham | Bristol | South Gloucester | BS15 3FJ | GR372719 | Freehold | Flat | 2 | EUV-SH | £73,539 | |
| 70884 | 4, Reade Close, Hanham | Bristol | South Gloucester | BS15 3FJ | GR372719 | Freehold | House | 2 | EUV-SH | £77,266 | |
| 70885 | 5, Reade Close, Hanham | Bristol | South Gloucester | BS15 3FJ | GR370292 | Freehold | House | 3 | EUV-SH | £86,392 | |
| 70886 | 6, Reade Close, Hanham | Bristol | South Gloucester | BS15 3FJ | GR372719 | Freehold | House | 2 | EUV-SH | £77,266 | |
| 70887 | 7, Reade Close, Hanham | Bristol | South Gloucester | BS15 3FJ | GR370292 | Freehold | House | 3 | EUV-SH | £86,392 | |
| 70888 | 8, Reade Close, Hanham | Bristol | South Gloucester | BS15 3FJ | GR372719 | Freehold | House | 2 | EUV-SH | £77,266 | |
| 70889 | 9, Reade Close, Hanham | Bristol | South Gloucester | BS15 3FJ | GR370292 | Freehold | House | 2 | EUV-SH | £75,358 | |
| 70890 | 11, Reade Close, Hanham | Bristol | South Gloucester | BS15 3FJ | GR370292 | Freehold | House | 2 | EUV-SH | £75,358 | |
| 70892 | 2, Roman Way, Hanham | Bristol | South Gloucester | BS15 3FH | GR392378 | Freehold | House | 4 | EUV-SH | £101,562 | |
| 70893 | 4, Roman Way, Hanham | Bristol | South Gloucester | BS15 3FH | GR392378 | Freehold | House | 4 | EUV-SH | £101,559 | |
| 70894 | 6, Roman Way, Hanham | Bristol | South Gloucester | BS15 3FH | GR392378 | Freehold | House | 4 | EUV-SH | £101,559 | |
| 70895 70896 | 8, Roman Way, Hanham 18, Roman Way, Hanham | Bristol Bristol | South Gloucester South Gloucester | BS15 3FH BS15 3FH | GR392378 GR406416 | Freehold Freehold | House Flat | 4 | EUV-SH EUV-SH | £101,559 £130,897 | |
| 70896 | 29, Roman Way, Hanham | Bristol | South Gloucester | BS15 3FG | GR405199 | Freehold | House | 4 | EUV-SH EUV-SH | £130,897 £94,704 | |
| 70898 | 31, Roman Way, Hanham | Bristol | South Gloucester | BS15 3FG | GR405199 | Freehold | House | 4 | EUV-SH | £94,704 | |
| 70899 | 33, Roman Way, Hanham | Bristol | South Gloucester | BS15 3FG | GR405199 | Freehold | House | 4 | EUV-SH | £94,704 | |
| 70900 | 40, Roman Way, Hanham | Bristol | South Gloucester | BS15 5FG | GR406365 | Freehold | Flat | 2 | EUV-SH | £136,623 | |
| 70901 | 40, Roman Way, Hanham 42, Roman Way, Hanham | Bristol | South Gloucester | BS15 4FL BS15 4FL | GR406365 | Freehold | Flat | 2 | EUV-SH | £72,565 | |
| 70902 | 44, Roman Way, Hanham | Bristol | South Gloucester | BS15 4FL | GR406365 | Freehold | Flat | 1 | EUV-SH | £64,174 | |
| 70903 | 46, Roman Way, Hanham | Bristol | South Gloucester | BS15 4FL | GR406365 | Freehold | Flat | 1 | EUV-SH | £64,174 | |
| 70904 | 48, Roman Way, Hanham | Bristol | South Gloucester | BS15 4FL | GR406365 | Freehold | Flat | 2 | EUV-SH | £72,565 | |
| 70905 | 50, Roman Way, Hanham | Bristol | South Gloucester | BS15 4FL | GR406365 | Freehold | Flat | 1 | EUV-SH | £64,174 | |
| 70906 | 51, Roman Way, Hanham | Bristol | South Gloucester | BS15 3FG | GR370292 | Freehold | House | 2 | EUV-SH | £75,358 | |
| 70907 | 52, Roman Way, Hanham | Bristol | South Gloucester | BS15 4FL | GR406365 | Freehold | Flat | 1 | EUV-SH | £64,179 | |
| 70908 | 53, Roman Way, Hanham | Bristol | South Gloucester | BS15 3FG | GR370292 | Freehold | Flat | 2 | EUV-SH | £72,065 | |
| 70909 | 55, Roman Way, Hanham | Bristol | South Gloucester | BS15 3FG | GR370292 | Freehold | House | 3 | EUV-SH | £86,392 | |
| 70910 | 60, Roman Way, Hanham | Bristol | South Gloucester | BS15 4FL | GR390887 | Freehold | House | 4 | EUV-SH | £101,428 | |
| 70911 | 62, Roman Way, Hanham | Bristol | South Gloucester | BS15 4FL | GR390887 | Freehold | House | 4 | EUV-SH | £101,428 | |
| 70912 | 63, Roman Way, Hanham | Bristol | South Gloucester | BS15 3FG | GR390888 | Freehold | House | 3 | EUV-SH | £88,262 | |
| 70913 | 64, Roman Way, Hanham | Bristol | South Gloucester | BS15 4FL | GR390887 | Freehold | House | 4 | EUV-SH | £101,428 | |
| 70914 | 65, Roman Way, Hanham | Bristol | South Gloucester | BS15 3FG | GR390888 | Freehold | House | 3 | EUV-SH | £88,262 | |
| 70915 | 66, Roman Way, Hanham | Bristol | South Gloucester | BS15 3FH | GR390887 | Freehold | Flat | 2 | EUV-SH | £73,873 | |
| 70917 | 69, Roman Way, Hanham | Bristol | South Gloucester | BS15 3FG | GR390888 | Freehold | House | 3 | EUV-SH | £88,262 | |
| 70918 | 83, Roman Way, Hanham | Bristol | South Gloucester | BS15 3FG | GR377615 | Freehold | House | 2 | EUV-SH | £77,157 | |
| 70919 | 85, Roman Way, Hanham | Bristol | South Gloucester | BS15 3FG | GR377615 | Freehold | Flat | 2 | EUV-SH | £73,873 | |
| 70920 | 87, Roman Way, Hanham | Bristol | South Gloucester | BS15 3FG | GR377615 | Freehold | House | 3 | EUV-SH | £88,354 | |
| 70921 | 89, Roman Way, Hanham | Bristol | South Gloucester | BS15 3FG | GR377615 | Freehold | House | - | EUV-SH | £88,354 | |
| 70922 | 91, Roman Way, Hanham | Bristol | South Gloucester | BS15 3FG | GR377615 | Freehold | House | 2 | EUV-SH | £77,157 | |
| 70923 70924 | 93, Roman Way, Hanham 95, Roman Way, Hanham | Bristol Bristol | South Gloucester South Gloucester | BS15 3FG BS15 3FG | GR377615 GR378873 | Freehold Freehold | House House | 2 | EUV-SH EUV-SH | £77,157 £88,475 | |
| 70925 | 107, Roman Way, Hanham | Bristol | South Gloucester | BS15 3FG | GR378873 | Freehold | Flat | 2 | EUV-SH | £73,971 | |
| 70926 | 109, Roman Way, Hanham | Bristol | South Gloucester | BS15 3FG | GR378873 | Freehold | House | 2 | EUV-SH | £77,266 | |
| 70927 | 121, Roman Way, Hanham | Bristol | South Gloucester | BS15 3FG | GR390887 | Freehold | House | 4 | EUV-SH | £96,864 | |
| 71034 | 2, Maida'S Way, Aldermaston | Berkshire | West Berkshire | RG7 4HZ | BK453583 | Freehold | House | 2 | EUV-SH | £99,800 | |
| 71035 | 10, Maida'S Way, Aldermaston | Berkshire | West Berkshire | RG7 4HZ | BK453583 | Freehold | House | 4 | EUV-SH | £139,983 | |
| 71036 | 11, Maida'S Way, Aldermaston | Berkshire | West Berkshire | RG7 4HZ | BK453583 | Freehold | House | 3 | EUV-SH | £120,736 | |
| 71037 | 12, Maida'S Way, Aldermaston | Berkshire | West Berkshire | RG7 4HZ | BK453583 | Freehold | House | 2 | EUV-SH | £108,355 | |
| 71038 | 21, Maida'S Way, Aldermaston | Berkshire | West Berkshire | RG7 4HZ | BK453583 | Freehold | House | 2 | EUV-SH | £69,500 | |
| 71039 | 22, Maida'S Way, Aldermaston | Berkshire | West Berkshire | RG7 4HZ | BK453583 | Freehold | House | 2 | EUV-SH | £102,000 | |
| 71040 | 23, Maida'S Way, Aldermaston | Berkshire | West Berkshire | RG7 4HZ | BK453583 | Freehold | House | 2 | EUV-SH | £129,967 | |
| 71041 | 24, Maida'S Way, Aldermaston | Berkshire | West Berkshire | RG7 4HZ | BK453583 | Freehold | House | 3 | EUV-SH | £131,762 | |
| 71042 | 25, Maida'S Way, Aldermaston | Berkshire | West Berkshire | RG7 4HZ | BK453583 | Freehold | House | 3 | EUV-SH | £141,376 | |
| 71043 | 2, Kynaston View, Hanham | Bristol | South Gloucester | BS15 3FL | GR406416 | Freehold | Flat | 2 | EUV-SH | £72,807 | |
| 71044 | 4, Kynaston View, Hanham | Bristol | South Gloucester | BS15 3FL | GR406416 | Freehold | Flat | 1 | EUV-SH | £72,807 | |
| 71045 | 6, Kynaston View, Hanham | Bristol | South Gloucester | BS15 3FL | GR406416 | Freehold | Flat | 1 | EUV-SH | £64,409 | |
| | | | | | | | | | | | |

| Valuer: | JLL |
|--------------------|---------------------------------------|
| Borrower: | Sovereign Housing Association Limited |
| Issuer: | Sovereign Housing Capital Plc |
| Date of Valuation: | 31 October 2019 |

| | | | | | | | | Bedroom | Basis of | | |
|----------------------|--|-----------------|--------------------------|--------------------|----------------------|------------------------|--------------|---------|--------------|--------------------|----------------------|
| New ActiveH Asset ID | Address | County | Local Authority | Postcode | Title Number | Freehold or Leasehold? | Asset Type | Numbers | Valuation | EUV-SH | MV-T |
| 71046 | 8, Kynaston View, Hanham | Bristol | South Gloucester | BS15 3FL | GR406416 | Freehold | Flat | 2 | EUV-SH | £72,807 | |
| 71047 | 10, Kynaston View, Hanham | Bristol | South Gloucester | BS15 3FL | GR406416 | Freehold | Flat | 1 | EUV-SH | £64,179 | |
| 71048 | 12, Kynaston View, Hanham | Bristol | South Gloucester | BS15 3FL | GR406416 | Freehold | Flat | 1 | EUV-SH | £64,409 | |
| 71052 | 24, Malpass Drive, Hanham | Bristol | South Gloucester | BS15 3FN | GR392379 | Freehold | House | 2 | EUV-SH | £64,800 | |
| 71054 | 8, Malpass Drive, Hanham | Bristol | South Gloucester | BS15 3FN | GR383629 | Freehold | Flat | 2 | EUV-SH | £50,400 | |
| 71055 | 10, Malpass Drive, Hanham | Bristol | South Gloucester | BS15 3FN | GR383629 | Freehold | Flat | 1 | EUV-SH | £43,200 | |
| 71056 | 12, Malpass Drive, Hanham | Bristol | South Gloucester | BS15 3FN | GR383629 | Freehold | Flat | 1 | EUV-SH | £36,000 | |
| 71057 | 17, Malpass Drive, Hanham | Bristol | South Gloucester | BS15 3FN | GR388464 | Freehold | House | 4 | EUV-SH | £101,565 | |
| 71058 | 19, Malpass Drive, Hanham | Bristol | South Gloucester | BS15 3FN | GR388464 | Freehold | House | 4 | EUV-SH | £101,565 | |
| 71059 | 21, Malpass Drive, Hanham | Bristol | South Gloucester | BS15 3FN | GR388464 | Freehold | Flat | 2 | EUV-SH | £50,400 | |
| 71060 | 22, Malpass Drive, Hanham | Bristol | South Gloucester | BS15 3FN | GR392379 | Freehold | House | 2 | EUV-SH | £64,800 | |
| 71061 | 29, Malpass Drive, Hanham | Bristol | South Gloucester | BS15 3FN | GR392379 | Freehold | Flat | 2 | EUV-SH | £50,400 | |
| 71155 | 1, Lancaster Corner, Moreton-In-Marsh | Gloucestershire | Cotswold | GL56 0GP | GR366065 | Freehold | House | 2 | EUV-SH | £91,800 | |
| 71156 | 3, Lancaster Corner, Moreton-In-Marsh | Gloucestershire | Cotswold | GL56 0GP | GR366065 | Freehold | House | 2 | EUV-SH | £75,700 | |
| 71157 | 5, Lancaster Corner, Moreton-In-Marsh | Gloucestershire | Cotswold | GL56 0GP | GR366065 | Freehold | House | 2 | EUV-SH | £95,200 | |
| 71158 | 7, Lancaster Corner, Moreton-In-Marsh | Gloucestershire | Cotswold | GL56 0GP | GR366065 | Freehold | House | 2 | EUV-SH | £91,800 | |
| 71159 | 9, Lancaster Corner, Moreton-In-Marsh | Gloucestershire | Cotswold | GL56 0GP | GR366065 | Freehold | Flat | 1 | MV-T | £55,428 | £88,987 |
| 71160 | 11, Lancaster Corner, Moreton-In-Marsh | Gloucestershire | Cotswold | GL56 0GP | GR366065 | Freehold | Flat | 1 | MV-T | £55,428 | £88,987 |
| 71224 | 2, Hampden Way, Moreton-In-Marsh | Gloucestershire | Cotswold | GL56 0GT | GR376457 | Freehold | House | 3 | MV-T | £88,811 | £161,576 |
| 71247 | 12, Mead Cross, Cranbrook | Devon | East Devon | EX5 7BG | DN637402 | Freehold | House | 2 | EUV-SH | £78,100 | |
| 71248 | 14, Mead Cross, Cranbrook | Devon | East Devon | EX5 7BG | DN637402 | Freehold | Flat | 2 | MV-T | £57,799 | £105,155 |
| 71249 | 16, Mead Cross, Cranbrook | Devon | East Devon | EX5 7BG | DN637402 | Freehold | House | 3 | MV-T | £68,920 | £125,389 |
| 71250 | 55, Mead Cross, Cranbrook | Devon | East Devon | EX5 7BF | DN632410 | Freehold | House | 2 | EUV-SH | £38,500 | |
| 71251 | 57, Mead Cross, Cranbrook | Devon | East Devon | EX5 7BF | DN632407 | Freehold | House | 3 | MV-T | £68,761 | £125,098 |
| 71252 | 59, Mead Cross, Cranbrook | Devon | East Devon | EX5 7BF | DN632410 | Freehold | House | 3 | MV-T | £68,761 | £125,098 |
| 71253 | 61, Mead Cross, Cranbrook | Devon | East Devon | EX5 7BF | DN632407 | Freehold | House | 3 | MV-T | £68,761 | £125,098 |
| 71255 | 153, Victoria Road, Wargrave | Berkshire | Wokingham | RG10 8AH | BK457636 | Freehold | House | 3 | EUV-SH | £96,000 | |
| 71256 | 155, Victoria Road, Wargrave | Berkshire | Wokingham | RG10 8AH | BK457636 | Freehold | House | 3 | MV-T | £135,820 | £290,709 |
| 71257 | 153A, Victoria Road, Wargrave | Berkshire | Wokingham | RG10 8AH | BK457636 | Freehold | House | 3 | MV-T | £135,820 | £290,709 |
| 71296 | 17, Post Coach Way, Cranbrook | Devon | East Devon | EX5 7BR | DN634614 | Freehold | Flat | 1 | MV-T | £50,368 | £91,636 |
| 71297 | 19, Post Coach Way, Cranbrook | Devon | East Devon | EX5 7BR | DN634614 | Freehold | Flat | 2 | MV-T | £57,792 | £105,143 |
| 71298 | 21, Post Coach Way, Cranbrook | Devon | East Devon | EX5 7BR | DN634614 | Freehold | Flat | 1 | MV-T | £50,246 | £91,413 |
| 71299 | 23, Post Coach Way, Cranbrook | Devon | East Devon | EX5 7BR | DN634614 | Freehold | Flat | 1 | MV-T | £50,246 | £91,413 |
| 71300 | 25, Post Coach Way, Cranbrook | Devon | East Devon | EX5 7BR | DN634614 | Freehold | Flat | 2 | MV-T | £57,658 | £104,898 |
| 71301 | 27, Post Coach Way, Cranbrook | Devon | East Devon | EX5 7BR | DN634614 | Freehold | Flat | 1 | MV-T | £50,368 | £91,636 |
| 71302 | 29, Post Coach Way, Cranbrook | Devon | East Devon | EX5 7BR | DN634614 | Freehold | Flat | 1 | MV-T | £50,246 | £91,413 |
| 71303 | 31, Post Coach Way, Cranbrook | Devon | East Devon | EX5 7BR | DN634614 | Freehold | Flat | 2 | MV-T | £57,615 | £104,820 |
| 71304 | 33, Post Coach Way, Cranbrook | Devon | East Devon | EX5 7BR | DN634614 | Freehold | Flat | 1 | MV-T | £50,368 | £91,636 |
| 71306 | 166, Younghayes Road, Cranbrook | Devon | East Devon | EX5 7DU | DN634615 | Freehold | House | 4 | MV-T | £81,687 | £148,616 |
| 71307 | 168, Younghayes Road, Cranbrook | Devon | East Devon | EX5 7DU | DN634613 | Freehold | House | 3 | MV-T | £68,761 | £125,098 |
| 71308 | 170, Younghayes Road, Cranbrook | Devon | East Devon | EX5 7DU | DN634613 | Freehold | House | 3 | MV-T | £68,761 | £125,098 |
| 71309 | 172, Younghayes Road, Cranbrook | Devon | East Devon | EX5 7DU | DN634613 | Freehold | House | 3 | MV-T | £70,756 | £128,729 |
| 71310 | 174, Younghayes Road, Cranbrook | Devon | East Devon | EX5 7DU | DN634613 | Freehold | House | 3 | MV-T | £70,597 | £128,439 |
| 71311 | 176, Younghayes Road, Cranbrook | Devon | East Devon | EX5 7DU | DN634604 | Freehold | House | 2 | MV-T | £61,330 | £111,579 |
| 71312 | 178, Younghayes Road, Cranbrook | Devon | East Devon | EX5 7DU | DN634604 | Freehold | House | 2 | MV-T | £61,330 | £111,579 |
| 71313 | 180, Younghayes Road, Cranbrook | Devon | East Devon | EX5 7DU | DN634604 | Freehold | House | 2 | MV-T | £61,330 | £111,579 |
| 71314 | 182, Younghayes Road, Cranbrook | Devon | East Devon | EX5 7DU | DN634604 | Freehold | House | 3 | MV-T | £68,761 | £125,098 |
| 71315 | 184, Younghayes Road, Cranbrook | Devon | East Devon | EX5 7DU | DN634613 | Freehold | House | 3 | MV-T | £68,761 | £125,098 |
| 71316 | 186, Younghayes Road, Cranbrook | Devon | East Devon | EX5 7DU | DN634613 | Freehold | House | 2 | MV-T | £61,330 | £111,579 |
| 71317 | 188, Younghayes Road, Cranbrook | Devon | East Devon | EX5 7DU | DN634613 | Freehold | House | 2 | MV-T | £61,318 | £111,557 |
| 71318 | 190, Younghayes Road, Cranbrook | Devon | East Devon | EX5 7DU | DN634604 | Freehold | House | 2 | MV-T | £61,330 | £111,579 |
| 71319 | 192, Younghayes Road, Cranbrook | Devon | East Devon | EX5 7DU | DN634604 | Freehold | House | 3 | MV-T | £68,761 | £125,098 |
| 71320 | 201, Younghayes Road, Cranbrook | Devon | East Devon | EX5 7DS | DN636240 | Freehold | Flat | 2 | MV-T | £57,799 | £105,155 |
| 71321 | 203, Younghayes Road, Cranbrook | Devon | East Devon | EX5 7DS | DN636240 | Freehold | Flat | 2 | MV-T | £57,799 | £105,155 |
| 71322 | 205, Younghayes Road, Cranbrook | Devon | East Devon | EX5 7DS | DN636240 | Freehold | Flat | 2 | MV-T | £57,792 | £105,143 |
| 71323 | 207, Younghayes Road, Cranbrook | Devon | East Devon | EX5 7DS | DN636240 | Freehold | Flat | 2 | MV-T | £57,792 | £105,143 |
| | | | _ | | | | | | | | |
| 71324 71325 | 209, Younghayes Road, Cranbrook 211, Younghayes Road, Cranbrook | Devon Devon | East Devon East Devon | EX5 7DS EX5 7DS | DN636240 DN636240 | Freehold Freehold | Flat Flat | 2 | MV-T MV-T | £57,799 £57,799 | £105,155 £105,155 |

| Valuer: | JLL |
|--------------------|---------------------------------------|
| Borrower: | Sovereign Housing Association Limited |
| Issuer: | Sovereign Housing Capital Plc |
| Date of Valuation: | 31 October 2019 |

| | | | | | | | | Bedroom | Basis of | | |
|----------------------|---------------------------------------|-----------------|------------------|----------------------|----------------------|------------------------|------------|---------|------------------|----------|-------------|
| New ActiveH Asset ID | Address | County | Local Authority | Postcode | Title Number | Freehold or Leasehold? | Asset Type | Numbers | Valuation | EUV-SH | MV-T |
| 71326 | 213, Younghayes Road, Cranbrook | Devon | East Devon | EX5 7DS | DN636240 | Freehold | Flat | 1 | MV-T | £50,362 | £91,625 |
| 71327 | 221, Younghayes Road, Cranbrook | Devon | East Devon | EX5 7DS | DN636240 | Freehold | Flat | 2 | MV-T | £57,658 | £104,898 |
| 71328 | 223, Younghayes Road, Cranbrook | Devon | East Devon | EX5 7DS | DN636240 | Freehold | Flat | 2 | MV-T | £57,658 | £104,898 |
| 71329 | 225, Younghayes Road, Cranbrook | Devon | East Devon | EX5 7DS | DN636240 | Freehold | House | 3 | MV-T | £66,685 | £121,322 |
| 71330 | 227, Younghayes Road, Cranbrook | Devon | East Devon | EX5 7DS | DN636240 | Freehold | House | 3 | MV-T | £68,761 | £125,098 |
| 71331 | 229, Younghayes Road, Cranbrook | Devon | East Devon | EX5 7DS | DN636240 | Freehold | House | 3 | MV-T | £68,909 | £125,368 |
| 71332 | 231, Younghayes Road, Cranbrook | Devon | East Devon | EX5 7DS | DN636240 | Freehold | House | 3 | MV-T | £68,920 | £125,389 |
| 71333 | 233, Younghayes Road, Cranbrook | Devon | East Devon | EX5 7DS | DN636240 | Freehold | House | 3 | EUV-SH | £79,400 | |
| 71334 | 235, Younghayes Road, Cranbrook | Devon | East Devon | EX5 7DS | DN636240 | Freehold | House | 3 | EUV-SH | £83,800 | |
| 71335 | 237, Younghayes Road, Cranbrook | Devon | East Devon | EX5 7DS | DN636240 | Freehold | House | 3 | EUV-SH | £84,900 | |
| 71336 | 239, Younghayes Road, Cranbrook | Devon | East Devon | EX5 7DS | DN638876 | Freehold | House | 2 | EUV-SH | £62,000 | |
| 71337 | 241, Younghayes Road, Cranbrook | Devon | East Devon | EX5 7DS | DN636240 | Freehold | House | 3 | EUV-SH | £87,700 | |
| 71338 | 243, Younghayes Road, Cranbrook | Devon | East Devon | EX5 7DS | DN636240 | Freehold | House | 3 | EUV-SH | £87,700 | |
| 71360 | 48, Homeleaze Road, Southmead | Bristol | Bristol | BS10 6BZ | AV149192 | Freehold | House | 2 | EUV-SH | £40,000 | |
| 71361 | 49, Homeleaze Road, Southmead | Bristol | Bristol | BS10 6BZ | AV149192 | Freehold | House | 2 | EUV-SH | £60,000 | |
| 71362 | 61, Homeleaze Road, Southmead | Bristol | Bristol | BS10 6BZ | AV149192 | Freehold | House | 2 | EUV-SH | £40,000 | |
| 71363 | 64, Homeleaze Road, Southmead | Bristol | Bristol | BS10 6BZ | AV149192 | Freehold | House | 2 | EUV-SH | £40,000 | |
| 71364 | 65, Homeleaze Road, Southmead | Bristol | Bristol | BS10 6BZ | AV149192 | Freehold | House | 2 | EUV-SH | £40,000 | |
| 71365 | 67, Homeleaze Road, Southmead | Bristol | Bristol | BS10 6BZ | AV149192 | Freehold | House | 2 | EUV-SH | £60,000 | |
| 71367 | 9, Church Court, Church Road | Bristol | North Somerset | BS40 5SG | AV222449 | Freehold | House | 3 | EUV-SH | £75,600 | |
| 71368 | 10, Church Court, Church Road | Bristol | North Somerset | BS40 55G | AV222449 AV222449 | Freehold | House | 3 | EUV-SH | £73,300 | |
| 71308 | 15, Church Court, Church Road | Bristol | North Somerset | BS40 55G BS40 55G | AV222449 AV222449 | Freehold | House | 3 | EUV-SH EUV-SH | £73,500 | |
| 71371 | | | North Somerset | BS40 55G | AV222449 AV222449 | Freehold | | 3 | EUV-SH | | |
| | 16, Church Court, Church Road | Bristol | | | | | House | | | £75,600 | |
| 71386 | 9, Gordons Place, Heavitree | Devon | Exeter | EX1 2RF | DN381410 | Freehold | House | 2 | EUV-SH | £55,700 | |
| 71387 | 10, Gordons Place, Heavitree | Devon | Exeter | EX1 2RF | DN381410 | Freehold | House | 2 | EUV-SH | £55,700 | |
| 71403 | 40, Silver Birch Close, Little Stoke | Bristol | South Gloucester | BS34 6RN | GR249421 | Freehold | House | 3 | EUV-SH | £146,300 | |
| 71404 | 41, Silver Birch Close, Little Stoke | Bristol | South Gloucester | BS34 6RN | GR249421 | Freehold | House | 3 | EUV-SH | £134,500 | |
| 71405 | 44, Silver Birch Close, Little Stoke | Bristol | South Gloucester | BS34 6RN | GR249421 | Freehold | House | 3 | EUV-SH | £146,300 | |
| 71406 | 44A, Silver Birch Close, Little Stoke | Bristol | South Gloucester | BS34 6RN | GR249421 | Freehold | House | 3 | EUV-SH | £97,500 | |
| 71408 | 20, Haden Road, Trowbridge | Wiltshire | Wiltshire | BA14 7AX | WT116152 | Freehold | House | 2 | EUV-SH | £59,500 | |
| 71432 | 14, John Hall Close, Bristol | Bristol | Bristol | BS14 9JY | BL133832 | Freehold | House | 4 | EUV-SH | £98,354 | |
| 71433 | 15, John Hall Close, Bristol | Bristol | Bristol | BS14 9JY | BL133832 | Freehold | House | 4 | EUV-SH | £98,354 | |
| 71434 | 16, John Hall Close, Bristol | Bristol | Bristol | BS14 9JY | BL132638 | Freehold | House | 3 | EUV-SH | £86,313 | |
| 71435 | 17, John Hall Close, Bristol | Bristol | Bristol | BS14 9JY | BL132638 | Freehold | House | 3 | EUV-SH | £86,313 | |
| 71436 | 18, John Hall Close, Bristol | Bristol | Bristol | BS14 9JY | BL132637 | Freehold | House | 3 | EUV-SH | £86,313 | |
| 71437 | 19, John Hall Close, Bristol | Bristol | Bristol | BS14 9JY | BL132637 | Freehold | House | 3 | EUV-SH | £86,313 | |
| 71438 | 20, John Hall Close, Bristol | Bristol | Bristol | BS14 9JY | BL132637 | Freehold | House | 2 | EUV-SH | £76,143 | |
| 71439 | 21, John Hall Close, Bristol | Bristol | Bristol | BS14 9JY | BL132637 | Freehold | House | 2 | EUV-SH | £76,143 | |
| 71440 | 22, John Hall Close, Bristol | Bristol | Bristol | BS14 9JY | BL132637 | Freehold | House | 2 | EUV-SH | £36,000 | |
| 71441 | 23, John Hall Close, Bristol | Bristol | Bristol | BS14 9JY | BL132637 | Freehold | House | 2 | EUV-SH | £54,000 | |
| 71442 | 24, John Hall Close, Bristol | Bristol | Bristol | BS14 9JY | BL132637 | Freehold | House | 2 | EUV-SH | £54,000 | |
| 71443 | 25, John Hall Close, Bristol | Bristol | Bristol | BS14 9JY | BL132637 | Freehold | House | 2 | EUV-SH | £45,000 | |
| 71444 | 2, Sunderland Road, Moreton-In-Marsh | Gloucestershire | Cotswold | GL56 0JW | GR377936 | Freehold | House | 2 | EUV-SH | £91,800 | |
| 71445 | 3, Sunderland Road, Moreton-In-Marsh | Gloucestershire | Cotswold | GL56 0LG | GR378736 | Freehold | House | 3 | MV-T | £88,805 | £161,565 |
| 71446 | 4, Sunderland Road, Moreton-In-Marsh | Gloucestershire | Cotswold | GL56 0JW | GR377936 | Freehold | House | 2 | EUV-SH | £91,800 | |
| 71447 | 5, Sunderland Road, Moreton-In-Marsh | Gloucestershire | Cotswold | GL56 OLG | GR378736 | Freehold | House | 2 | MV-T | £78,316 | £142,483 |
| 71448 | 7, Sunderland Road, Moreton-In-Marsh | Gloucestershire | Cotswold | GL56 OLG | GR378736 | Freehold | House | 2 | MV-T | £78,316 | £142,483 |
| 71449 | 9, Sunderland Road, Moreton-In-Marsh | Gloucestershire | Cotswold | GL56 0LG | GR378736 | Freehold | Flat | 1 | EUV-SH | £58,500 | |
| 71450 | 11, Sunderland Road, Moreton-In-Marsh | Gloucestershire | Cotswold | GL56 0LG | GR378735 | Freehold | House | 2 | MV-T | £78,420 | £142,672 |
| 71451 | 13, Sunderland Road, Moreton-In-Marsh | Gloucestershire | Cotswold | GL56 0LG | GR378735 | Freehold | House | 4 | MV-T | £99,625 | £181,251 |
| 71452 | 15, Sunderland Road, Moreton-In-Marsh | Gloucestershire | Cotswold | GL56 0LG | GR378735 | Freehold | House | 2 | MV-T | £78,429 | £142,688 |
| 71453 | 17, Sunderland Road, Moreton-In-Marsh | Gloucestershire | Cotswold | GL56 0LG | GR378735 | Freehold | House | 2 | MV-T | £78,420 | £142,672 |
| 71454 | 19, Sunderland Road, Moreton-In-Marsh | Gloucestershire | Cotswold | GL56 0LG | GR379528 | Freehold | House | 3 | EUV-SH | £131,300 | ,- <u>-</u> |
| 71455 | 21, Sunderland Road, Moreton-In-Marsh | Gloucestershire | Cotswold | GL56 0LG | GR379528 | Freehold | House | 2 | MV-T | £78,316 | £142.483 |
| 71456 | 23. Sunderland Road, Moreton-In-Marsh | Gloucestershire | Cotswold | GL56 OLG | GR379528 | Freehold | House | 2 | MV-T | £78,429 | £142,688 |
| 71457 | 25, Sunderland Road, Moreton-In-Marsh | Gloucestershire | Cotswold | GL56 OLG | GR379528 | Freehold | House | 3 | EUV-SH | £93,800 | 11.2,000 |
| 71458 | 27, Sunderland Road, Moreton-In-Marsh | Gloucestershire | Cotswold | GL56 OLG | GR379529 | Freehold | House | 3 | MV-T | £89,020 | £161,957 |
| 71459 | 29, Sunderland Road, Moreton-In-Marsh | Gloucestershire | Cotswold | GL56 OLG | GR379529 | Freehold | House | 2 | MV-T | £78,316 | £142,483 |
| | Lo, sanachana noua, morecon in marsh | Giodeestersille | COLSWOID | 0130 010 | 61(37,352) | ricenoid | nouse | 2 | | 1,0,310 | 1142,403 |

| JLL |
|---------------------------------------|
| Sovereign Housing Association Limited |
| Sovereign Housing Capital Plc |
| 31 October 2019 |
| |

| | | | | | | | | Bedroom | Basis of | | |
|----------------------|---------------------------------------|-----------------|-----------------|----------|--------------|------------------------|------------|---------|-----------|----------|----------|
| New ActiveH Asset ID | Address | County | Local Authority | Postcode | Title Number | Freehold or Leasehold? | Asset Type | Numbers | Valuation | EUV-SH | MV-T |
| 71460 | 31, Sunderland Road, Moreton-In-Marsh | Gloucestershire | Cotswold | GL56 OLG | GR379529 | Freehold | House | 2 | MV-T | £78,429 | £142,688 |
| 71461 | 33, Sunderland Road, Moreton-In-Marsh | Gloucestershire | Cotswold | GL56 0LG | GR379529 | Freehold | House | 3 | MV-T | £88,805 | £161,565 |
| 71542 | 7, Tappers Lane, Yealmpton | Devon | South Hams | PL8 2PL | DN630505 | Freehold | House | 3 | EUV-SH | £104,701 | |
| 71543 | 8, Tappers Lane, Yealmpton | Devon | South Hams | PL8 2PL | DN630505 | Freehold | House | 3 | EUV-SH | £89,400 | |
| 71544 | 9, Tappers Lane, Yealmpton | Devon | South Hams | PL8 2PL | DN630505 | Freehold | House | 3 | EUV-SH | £104,701 | |
| 71545 | 10, Tappers Lane, Yealmpton | Devon | South Hams | PL8 2PL | DN630505 | Freehold | House | 3 | EUV-SH | £88,200 | |
| 71546 | 11, Tappers Lane, Yealmpton | Devon | South Hams | PL8 2PL | DN630505 | Freehold | House | 3 | EUV-SH | £100,964 | |
| 71547 | 12, Tappers Lane, Yealmpton | Devon | South Hams | PL8 2PL | DN630505 | Freehold | House | 3 | EUV-SH | £88,200 | |
| 71548 | 14, Tappers Lane, Yealmpton | Devon | South Hams | PL8 2PL | DN630505 | Freehold | House | 3 | EUV-SH | £89,400 | |
| 71549 | 15, Tappers Lane, Yealmpton | Devon | South Hams | PL8 2PL | DN630505 | Freehold | House | 2 | EUV-SH | £85,244 | |
| 71550 | 16, Tappers Lane, Yealmpton | Devon | South Hams | PL8 2PL | DN630505 | Freehold | House | 3 | EUV-SH | £90,600 | |
| 71551 | 17, Tappers Lane, Yealmpton | Devon | South Hams | PL8 2PL | DN630505 | Freehold | House | 3 | EUV-SH | £103,792 | |
| 71552 | 18, Tappers Lane, Yealmpton | Devon | South Hams | PL8 2PL | DN630505 | Freehold | House | 3 | EUV-SH | £90,600 | |
| 71553 | 19, Tappers Lane, Yealmpton | Devon | South Hams | PL8 2PL | DN630505 | Freehold | House | 3 | EUV-SH | £108,019 | |
| 71554 | 21, Tappers Lane, Yealmpton | Devon | South Hams | PL8 2PL | DN630505 | Freehold | House | 4 | EUV-SH | £131,934 | |
| 71555 | 23, Tappers Lane, Yealmpton | Devon | South Hams | PL8 2PL | DN630505 | Freehold | House | 3 | EUV-SH | £104,701 | |
| 71556 | 25, Tappers Lane, Yealmpton | Devon | South Hams | PL8 2PL | DN630505 | Freehold | House | 2 | EUV-SH | £85,244 | |
| 71557 | 26, Tappers Lane, Yealmpton | Devon | South Hams | PL8 2PL | DN647317 | Freehold | House | 2 | EUV-SH | £85,244 | |
| 71558 | 27, Tappers Lane, Yealmpton | Devon | South Hams | PL8 2PL | DN630505 | Freehold | House | 3 | EUV-SH | £100,964 | |
| 71559 | 28, Tappers Lane, Yealmpton | Devon | South Hams | PL8 2PL | DN647317 | Freehold | House | 2 | EUV-SH | £85,244 | |
| 71560 | 29, Tappers Lane, Yealmpton | Devon | South Hams | PL8 2PL | DN630505 | Freehold | House | 4 | EUV-SH | £131,934 | |
| 71561 | 30, Tappers Lane, Yealmpton | Devon | South Hams | PL8 2PL | DN647317 | Freehold | Flat | 2 | EUV-SH | £68,745 | |
| 71562 | 31, Tappers Lane, Yealmpton | Devon | South Hams | PL8 2PL | DN630505 | Freehold | House | 2 | EUV-SH | £85,244 | |
| 71563 | 32, Tappers Lane, Yealmpton | Devon | South Hams | PL8 2PL | DN647317 | Freehold | House | 2 | EUV-SH | £85,244 | |
| 71564 | 33, Tappers Lane, Yealmpton | Devon | South Hams | PL8 2PL | DN630505 | Freehold | House | 2 | EUV-SH | £69,800 | |
| 71565 | 34, Tappers Lane, Yealmpton | Devon | South Hams | PL8 2PL | DN647317 | Freehold | House | 2 | EUV-SH | £85,244 | |
| 71566 | 35, Tappers Lane, Yealmpton | Devon | South Hams | PL8 2PL | DN630505 | Freehold | House | 3 | EUV-SH | £100,964 | |
| 71567 | 37, Tappers Lane, Yealmpton | Devon | South Hams | PL8 2PL | DN630505 | Freehold | House | 3 | EUV-SH | £103,792 | |
| 71568 | 39, Tappers Lane, Yealmpton | Devon | South Hams | PL8 2PL | DN630505 | Freehold | House | 2 | EUV-SH | £85,244 | |
| 71569 | 41, Tappers Lane, Yealmpton | Devon | South Hams | PL8 2PL | DN630505 | Freehold | House | 2 | EUV-SH | £85,244 | |
| 71570 | 43, Tappers Lane, Yealmpton | Devon | South Hams | PL8 2PL | DN630505 | Freehold | House | 2 | EUV-SH | £85,244 | |
| 71571 | 45, Tappers Lane, Yealmpton | Devon | South Hams | PL8 2PL | DN630505 | Freehold | House | 2 | EUV-SH | £85,244 | |
| 71572 | 47, Tappers Lane, Yealmpton | Devon | South Hams | PL8 2PL | DN630505 | Freehold | House | 2 | EUV-SH | £69,800 | |
| 71573 | 48, Tappers Lane, Yealmpton | Devon | South Hams | PL8 2PL | DN647317 | Freehold | House | 2 | EUV-SH | £82,322 | |
| 71575 | 50, Tappers Lane, Yealmpton | Devon | South Hams | PL8 2PL | DN647317 | Freehold | House | 2 | EUV-SH | £85,244 | |
| 71576 | 51, Tappers Lane, Yealmpton | Devon | South Hams | PL8 2PL | DN630505 | Freehold | House | 2 | EUV-SH | £85,244 | |
| 71577 | 53, Tappers Lane, Yealmpton | Devon | South Hams | PL8 2PL | DN630505 | Freehold | House | 2 | EUV-SH | £85,244 | |
| 71578 | 55, Tappers Lane, Yealmpton | Devon | South Hams | PL8 2PL | DN630505 | Freehold | House | 3 | EUV-SH | £94,835 | |
| 71579 | 57, Tappers Lane, Yealmpton | Devon | South Hams | PL8 2PL | DN647317 | Freehold | House | 3 | EUV-SH | £87,000 | |
| 71580 | 58, Tappers Lane, Yealmpton | Devon | South Hams | PL8 2PL | DN647317 | Freehold | House | 3 | EUV-SH | £103,124 | |
| 71581 | 59, Tappers Lane, Yealmpton | Devon | South Hams | PL8 2PL | DN647317 | Freehold | House | 3 | EUV-SH | £85,800 | |
| 71582 | 60, Tappers Lane, Yealmpton | Devon | South Hams | PL8 2PL | DN647317 | Freehold | House | 3 | EUV-SH | £100,964 | |
| 71583 | 61, Tappers Lane, Yealmpton | Devon | South Hams | PL8 2PL | DN647317 | Freehold | House | 3 | EUV-SH | £78,800 | |
| 71584 | 62, Tappers Lane, Yealmpton | Devon | South Hams | PL8 2PL | DN647317 | Freehold | House | 3 | EUV-SH | £100,964 | |
| 71585 | 64, Tappers Lane, Yealmpton | Devon | South Hams | PL8 2PL | DN647317 | Freehold | House | 3 | EUV-SH | £100,964 | |
| 71586 | 66, Tappers Lane, Yealmpton | Devon | South Hams | PL8 2PL | DN647317 | Freehold | House | 3 | EUV-SH | £100,964 | |
| 71587 | 68, Tappers Lane, Yealmpton | Devon | South Hams | PL8 2PL | DN647317 | Freehold | House | 2 | EUV-SH | £68,400 | |
| 71588 | 70, Tappers Lane, Yealmpton | Devon | South Hams | PL8 2PL | DN647317 | Freehold | House | 2 | EUV-SH | £69,800 | |
| 71666 | 10, Blake Road, Hermitage | Berkshire | West Berkshire | RG18 9WN | BK452382 | Freehold | House | 3 | EUV-SH | £104,200 | |
| 71667 | 11, Blake Road, Hermitage | Berkshire | West Berkshire | RG18 9WN | BK452382 | Freehold | House | 2 | EUV-SH | £73,900 | |
| 71668 | 12, Blake Road, Hermitage | Berkshire | West Berkshire | RG18 9WN | BK452382 | Freehold | House | 2 | EUV-SH | £88,687 | |
| 71669 | 14, Blake Road, Hermitage | Berkshire | West Berkshire | RG18 9WN | BK452382 | Freehold | House | 3 | EUV-SH | £98,544 | |
| 71670 | 23, Blake Road, Hermitage | Berkshire | West Berkshire | RG18 9WN | BK452382 | Freehold | House | 3 | EUV-SH | £98,642 | |
| 71671 | 24, Blake Road, Hermitage | Berkshire | West Berkshire | RG18 9WN | BK452382 | Freehold | House | 2 | EUV-SH | £88,785 | |
| 71672 | 25, Blake Road, Hermitage | Berkshire | West Berkshire | RG18 9WN | BK452382 | Freehold | House | 2 | EUV-SH | £88,785 | |
| 71673 | 26, Blake Road, Hermitage | Berkshire | West Berkshire | RG18 9WN | BK452382 | Freehold | House | 3 | EUV-SH | £98,642 | |
| 71702 | 1, Tawny Close, Bishops Cleeve | Gloucestershire | Tewkesbury | GL52 8GX | GR374558 | Freehold | House | 2 | EUV-SH | £79,485 | |
| 71703 | 3, Tawny Close, Bishops Cleeve | Gloucestershire | Tewkesbury | GL52 8GX | GR374558 | Freehold | House | 2 | EUV-SH | £79,485 | |
| | | | | | | | | | | | |

| Valuer: | JLL |
|--------------------|---------------------------------------|
| Borrower: | Sovereign Housing Association Limited |
| Issuer: | Sovereign Housing Capital Plc |
| Date of Valuation: | 31 October 2019 |
| | |

| | | | | | | | | Bedroom | Basis of | | |
|----------------------|--|------------------------------------|-----------------|-----------|----------------------|------------------------|------------|---------|------------------|--------------------|------|
| New ActiveH Asset ID | Address | County | Local Authority | Postcode | Title Number | Freehold or Leasehold? | Asset Type | Numbers | Valuation | EUV-SH | MV-T |
| 71704 | 5, Tawny Close, Bishops Cleeve | Gloucestershire | Tewkesbury | GL52 8GX | GR374558 | Freehold | House | 2 | EUV-SH | £79,485 | |
| 71705 | 7, Tawny Close, Bishops Cleeve | Gloucestershire | Tewkesbury | GL52 8GX | GR374558 | Freehold | House | 2 | EUV-SH | £79,485 | |
| 71706 | 9, Tawny Close, Bishops Cleeve | Gloucestershire | Tewkesbury | GL52 8GX | GR374558 | Freehold | House | 2 | EUV-SH | £51,200 | |
| 71707 | 11, Tawny Close, Bishops Cleeve | Gloucestershire | Tewkesbury | GL52 8GX | GR374558 | Freehold | House | 2 | EUV-SH | £51,200 | |
| 71708 | 13, Tawny Close, Bishops Cleeve | Gloucestershire | Tewkesbury | GL52 8GX | GR374558 | Freehold | House | 2 | EUV-SH | £51,200 | |
| 71709 | 15, Tawny Close, Bishops Cleeve | Gloucestershire | Tewkesbury | GL52 8GX | GR374558 | Freehold | House | 3 | EUV-SH | £95,787 | |
| 71710 | 34, Tawny Close, Bishops Cleeve | Gloucestershire | Tewkesbury | GL52 8GX | GR374558 | Freehold | Flat | 2 | EUV-SH | £43,200 | |
| 71711 | 36, Tawny Close, Bishops Cleeve | Gloucestershire | Tewkesbury | GL52 8GX | GR374558 | Freehold | Flat | 2 | EUV-SH | £43,200 | |
| 71712 | 38, Tawny Close, Bishops Cleeve | Gloucestershire | Tewkesbury | GL52 8GX | GR374558 | Freehold | Flat | 2 | EUV-SH | £43,400 | |
| 71716 | 1, Greenfinch Road, Bishops Cleeve | Gloucestershire | Tewkesbury | GL52 8HB | GR374558 | Freehold | House | 3 | EUV-SH | £68,300 | |
| 71717 | 3, Greenfinch Road, Bishops Cleeve | Gloucestershire | Tewkesbury | GL52 8HB | GR374558 | Freehold | Flat | 2 | EUV-SH | £43,200 | |
| 71718 | 5, Greenfinch Road, Bishops Cleeve | Gloucestershire | Tewkesbury | GL52 8HB | GR374558 | Freehold | Flat | 2 | EUV-SH | £36.000 | |
| 71719 | 7, Greenfinch Road, Bishops Cleeve | Gloucestershire | Tewkesbury | GL52 8HB | GR374558 | Freehold | Flat | 2 | EUV-SH | £43,200 | |
| 71720 | 9, Greenfinch Road, Bishops Cleeve | Gloucestershire | Tewkesbury | GL52 8HB | GR374558 | Freehold | Flat | 2 | EUV-SH | £43,200 | |
| 71721 | 11, Greenfinch Road, Bishops Cleeve | Gloucestershire | Tewkesbury | GL52 8HB | GR374558 | Freehold | House | 3 | EUV-SH | £68,300 | |
| 71723 | 1, Wagtail Grove, Bishops Cleeve | Gloucestershire | Tewkesbury | GL52 811B | GR374558 | Freehold | Flat | 2 | EUV-SH | £43,200 | |
| 71724 | 2, Wagtail Grove, Bishops Cleeve | Gloucestershire | Tewkesbury | GL52 8GZ | GR374558 | Freehold | Flat | 2 | EUV-SH | £43,200 | |
| 71725 | 3, Wagtail Grove, Bishops Cleeve | Gloucestershire | Tewkesbury | GL52 8GZ | GR374558 | Freehold | Flat | 1 | EUV-SH | £32,900 | |
| 71726 | 4, Wagtail Grove, Bishops Cleeve | Gloucestershire | | GL52 8GZ | GR374558 | Freehold | Flat | 1 | EUV-SH | £32,900 | |
| 71727 | | | Tewkesbury | GL52 8GZ | GR374558 | Freehold | Flat | 2 | EUV-SH | £36,000 | |
| 71728 | 5, Wagtail Grove, Bishops Cleeve | Gloucestershire Gloucestershire | Tewkesbury | GL52 8GZ | GR374558 GR374558 | Freehold | Flat | 2 | EUV-SH EUV-SH | £43,200 | |
| 71782 | 6, Wagtail Grove, Bishops Cleeve 10, Bowood Drive, Brockworth | Gloucestershire | Tewkesbury | GL32 8GZ | GR374558 GR386569 | Freehold | House | 2 | EUV-SH EUV-SH | £43,200 £73,180 | |
| | | | Tewkesbury | | | | | 2 | | | |
| 71783 | 12, Bowood Drive, Brockworth | Gloucestershire | Tewkesbury | GL3 4UN | GR386569 | Freehold | House | 2 | EUV-SH | £72,788 | |
| 71784 | 14, Bowood Drive, Brockworth | Gloucestershire | Tewkesbury | GL3 4UN | GR386569 | Freehold | House | | EUV-SH | £72,912 | |
| 71785 | 11A, Bowood Drive, Brockworth | Gloucestershire | Tewkesbury | GL3 4UN | GR386569 | Freehold | Flat | 2 | EUV-SH | £61,578 | |
| 71786 | 11B, Bowood Drive, Brockworth | Gloucestershire | Tewkesbury | GL3 4UN | GR386569 | Freehold | Flat | 2 | EUV-SH | £61,578 | |
| 71787 | 11C, Bowood Drive, Brockworth | Gloucestershire | Tewkesbury | GL3 4UN | GR386569 | Freehold | Flat | 2 | EUV-SH | £61,578 | |
| 71788 | 11D, Bowood Drive, Brockworth | Gloucestershire | Tewkesbury | GL3 4UN | GR386569 | Freehold | Flat | 2 | EUV-SH | £61,578 | |
| 71817 | 2, Cleveland Drive, Brockworth | Gloucestershire | Tewkesbury | GL3 4SH | GR386569 | Freehold | House | 4 | EUV-SH | £87,986 | |
| 71818 | 4, Cleveland Drive, Brockworth | Gloucestershire | Tewkesbury | GL3 4SH | GR386569 | Freehold | House | 4 | EUV-SH | £87,987 | |
| 71819 | 6, Cleveland Drive, Brockworth | Gloucestershire | Tewkesbury | GL3 4SH | GR386569 | Freehold | House | 4 | EUV-SH | £87,987 | |
| 71841 | 41, Bridge Keepers Way, Hardwicke | Gloucestershire | Stroud | GL2 4BD | GR397246 | Freehold | House | 2 | EUV-SH | £48,900 | |
| 71842 | 43, Bridge Keepers Way, Hardwicke | Gloucestershire | Stroud | GL2 4BD | GR397246 | Freehold | House | 2 | EUV-SH | £47,400 | |
| 71843 | 45, Bridge Keepers Way, Hardwicke | Gloucestershire | Stroud | GL2 4BD | GR397246 | Freehold | House | 2 | EUV-SH | £85,312 | |
| 71844 | 47, Bridge Keepers Way, Hardwicke | Gloucestershire | Stroud | GL2 4BD | GR397246 | Freehold | House | 2 | EUV-SH | £85,312 | |
| 71845 | 49, Bridge Keepers Way, Hardwicke | Gloucestershire | Stroud | GL2 4BD | GR397246 | Freehold | House | 2 | EUV-SH | £85,312 | |
| 71846 | 51, Bridge Keepers Way, Hardwicke | Gloucestershire | Stroud | GL2 4BD | GR397246 | Freehold | House | 2 | EUV-SH | £85,312 | |
| 71847 | 53, Bridge Keepers Way, Hardwicke | Gloucestershire | Stroud | GL2 4BD | GR397246 | Freehold | House | 2 | EUV-SH | £85,312 | |
| 71848 | 55, Bridge Keepers Way, Hardwicke | Gloucestershire | Stroud | GL2 4BD | GR397246 | Freehold | House | 4 | EUV-SH | £122,485 | |
| 71849 | 57, Bridge Keepers Way, Hardwick | Gloucestershire | Stroud | GL2 4BD | GR379902 | Freehold | Flat | 1 | EUV-SH | £65,669 | |
| 71850 | 59, Bridge Keepers Way, Hardwick | Gloucestershire | Stroud | GL2 4BD | GR379902 | Freehold | Flat | 2 | EUV-SH | £80,773 | |
| 71851 | 61, Bridge Keepers Way, Hardwick | Gloucestershire | Stroud | GL2 4BD | GR379902 | Freehold | Flat | 2 | EUV-SH | £80,773 | |
| 71852 | 63, Bridge Keepers Way, Hardwick | Gloucestershire | Stroud | GL2 4BD | GR379902 | Freehold | Flat | 1 | EUV-SH | £66,967 | |
| 71853 | 65, Bridge Keepers Way, Hardwick | Gloucestershire | Stroud | GL2 4BD | GR379902 | Freehold | Flat | 2 | EUV-SH | £80,773 | |
| 71854 | 67, Bridge Keepers Way, Hardwick | Gloucestershire | Stroud | GL2 4BD | GR379902 | Freehold | Flat | 2 | EUV-SH | £80,773 | |
| 71855 | 69, Bridge Keepers Way, Hardwick | Gloucestershire | Stroud | GL2 4BD | GR379902 | Freehold | Flat | 1 | EUV-SH | £66,464 | |
| 71856 | 71, Bridge Keepers Way, Hardwick | Gloucestershire | Stroud | GL2 4BD | GR379902 | Freehold | Flat | 2 | EUV-SH | £80,773 | |
| 71857 | 73, Bridge Keepers Way, Hardwick | Gloucestershire | Stroud | GL2 4BD | GR379902 | Freehold | Flat | 2 | EUV-SH | £80,773 | |
| 71858 | 75, Bridge Keepers Way, Hardwick | Gloucestershire | Stroud | GL2 4BD | GR379902 | Freehold | House | 2 | EUV-SH | £47,600 | |
| 71859 | 77, Bridge Keepers Way, Hardwick | Gloucestershire | Stroud | GL2 4BD | GR379902 | Freehold | House | 2 | EUV-SH | £47,200 | |
| 71860 | 79, Bridge Keepers Way, Hardwick | Gloucestershire | Stroud | GL2 4BD | GR379902 | Freehold | House | 2 | EUV-SH | £87,499 | |
| 71861 | 81, Bridge Keepers Way, Hardwick | Gloucestershire | Stroud | GL2 4BD | GR379902 | Freehold | House | 4 | EUV-SH | £122,485 | |
| 71862 | 105, Bridge Keepers Way, Hardwick | Gloucestershire | Stroud | GL2 4BD | GR379899 | Freehold | House | 2 | EUV-SH | £47,300 | |
| 71863 | 107, Bridge Keepers Way, Hardwick | Gloucestershire | Stroud | GL2 4BD | GR379899 | Freehold | House | 2 | EUV-SH | £47,000 | |
| 71864 | 109, Bridge Keepers Way, Hardwick | Gloucestershire | Stroud | GL2 4BD | GR379899 | Freehold | House | 2 | EUV-SH | £47,000 | |
| 71865 | 111, Bridge Keepers Way, Hardwick | Gloucestershire | Stroud | GL2 4BD | GR379899 | Freehold | House | 2 | EUV-SH | £47,600 | |
| 71866 | 113, Bridge Keepers Way, Hardwick | Gloucestershire | Stroud | GL2 4BD | GR379899 | Freehold | House | 2 | EUV-SH | £47,600 | |
| 71867 | 115, Bridge Keepers Way, Hardwick | Gloucestershire | Stroud | GL2 4BD | GR379899 | Freehold | House | 2 | EUV-SH | £46,800 | |
| | | | | | | | | | | | |

| JLL |
|---------------------------------------|
| Sovereign Housing Association Limited |
| Sovereign Housing Capital Plc |
| 31 October 2019 |
| |

| Date Activity Addity Conty Local Microlity Periodic access Market | | | | | | | | | Bedroom | Basis of | | |
|--|----------------------|-----------------------------------|-----------------|--------------------|----------|--------------|------------------------|------------|---------|-----------|---------|----------|
| Table131, for present weight wei | New ActiveH Asset ID | Address | County | Local Authority | Postcode | Title Number | Freehold or Leasehold? | Asset Type | Numbers | Valuation | EUV-SH | MV-T |
| 73712. Massee lass. CrossondsDerasBase loss.D07111D081313FredsetHasse2M.7141.44473724. Macobe Lass. CrossondsD0631Base loss.D7111D081713FraduelHasse2B10713Fraduel73754. Macobe Lass. CrossondsD0631Base loss.D7111D081713FraduelHasse2B10713FraduelB10713FraduelB10713FraduelB10713 <t< td=""><td>71868</td><td>117, Bridge Keepers Way, Hardwick</td><td>Gloucestershire</td><td>Stroud</td><td>GL2 4BD</td><td>GR379899</td><td>Freehold</td><td>House</td><td>2</td><td>EUV-SH</td><td>£46,800</td><td></td></t<> | 71868 | 117, Bridge Keepers Way, Hardwick | Gloucestershire | Stroud | GL2 4BD | GR379899 | Freehold | House | 2 | EUV-SH | £46,800 | |
| 71874. Mader Lac SchwachBavonFarl DeviD6718D803136FreedalFarl2M.C.M.S.71876. Mader Lac SchwachBavonEdi DeviD718D80232FreedalHar2U.S.D733171879. Madar Lac SchwachBavonEdi DeviD718D80232FreedalHar2U.S.D733171869. Mandar Cox, WalnghanExclusiveHart1Edi DeviD7181B48143B48143FreedalFree12U.S.D713171869. Mandar Cox, WalnghanExclusiveWalnghanHart1B48143Hart11U.S.D71311D71311D71311D71311D71311D71311 </td <td>71869</td> <td>119, Bridge Keepers Way, Hardwick</td> <td></td> <td>Stroud</td> <td>GL2 4BD</td> <td>GR379899</td> <td>Freehold</td> <td>House</td> <td>2</td> <td>EUV-SH</td> <td>£49,700</td> <td></td> | 71869 | 119, Bridge Keepers Way, Hardwick | | Stroud | GL2 4BD | GR379899 | Freehold | House | 2 | EUV-SH | £49,700 | |
| 73733. Match watch wat | 71871 | 2, Meadow Lane, Cranbrook | Devon | East Devon | EX5 7BH | DN637519 | Freehold | House | 2 | MV-T | £61,484 | £111,859 |
| 71376. Made late, CarshookDeersfast lowarD.7.74D.80739PrabeleHode2D.9746.7.847156A. Mado Late, CarologC.7.84D.8074D.80741PrabeleF.8.1977.8.1987156A. MarghanBechneWakeyanR.1148BechnePrechedF.8.1977.8.1977157A. MarghanBechneWakeyanR.1148BechneR.1148BechneR.1148 | 71873 | 4, Meadow Lane, Cranbrook | Devon | East Devon | EX5 7BH | DN635364 | Freehold | Flat | 2 | MV-T | £58,008 | £105,535 |
| 715762, Match Lao, GardwachDer an in ArrayBord and arrayBord array <th< td=""><td>71874</td><td>5, Meadow Lane, Cranbrook</td><td>Devon</td><td>East Devon</td><td>EX5 7BH</td><td>DN637519</td><td>Freehold</td><td>House</td><td>2</td><td>EUV-SH</td><td>£78,100</td><td></td></th<> | 71874 | 5, Meadow Lane, Cranbrook | Devon | East Devon | EX5 7BH | DN637519 | Freehold | House | 2 | EUV-SH | £78,100 | |
| 7154A instruction Color, WalkinghamBartakhravWalkinghamBeta BartakhravMedia Bartakhr | 71875 | 6, Meadow Lane, Cranbrook | Devon | East Devon | EX5 7BH | DN637519 | Freehold | House | 2 | EUV-SH | £77,000 | |
| 719560, hampber Coox, WainghamBetakirsWainghamRods, HaloMedshightFreedoldFirst2First, 0First, 0 <th< td=""><td>71876</td><td>7, Meadow Lane, Cranbrook</td><td>Devon</td><td>East Devon</td><td>EX5 7BH</td><td>DN635367</td><td>Freehold</td><td>Flat</td><td>2</td><td>MV-T</td><td>£55,045</td><td>£100,144</td></th<> | 71876 | 7, Meadow Lane, Cranbrook | Devon | East Devon | EX5 7BH | DN635367 | Freehold | Flat | 2 | MV-T | £55,045 | £100,144 |
| 71980 10, isenphare Case, WainAngenan Beckhare WainAngena Refs 1410 Refs 1410 Predicts First 1 2 10, 10, 10, 10, 10, 10, 10, 10, 10, 10, | 71964 | 8, Hampshire Close, Wokingham | Berkshire | Wokingham | RG41 3BQ | BK459415 | Freehold | Flat | 2 | EUV-SH | £71,500 | |
| 71950 11. Handysic Cox, Wolnigham Bet Alike Bet Alike Wolnigham Bet Alike Wolnigham Bet Alike Bet Alike Bet Alike Bet Alike Wolnigham Bet Alike Bet Alike Wolnigham Bet Alike Bet Alike Wolnigham | 71965 | 9, Hampshire Close, Wokingham | Berkshire | Wokingham | RG41 3BQ | BK459415 | Freehold | Flat | 2 | EUV-SH | £71,500 | |
| TMM TMMI. Manipure Care, WorkspharmBecklaveWeikspharK64 100KK594 150FreebolFile2UU-3072.377.372.1. Hungsbrie Care, WorkspharnBecklaveWeikspharK64 100KK594 151FreebolHot.3UD-31UD-317.3732.3. Hungsbrie Care, WorkspharnBecklaveWeikspharK64 100KK621 151FreebolHot.3UD-31UD-337.3743. Hungsbrie Care, WorkspharnBecklaveWeikspharK64 100KK644 151FreebolHot.1UD-33 | 71966 | | | - | | | Freehold | Flat | 2 | EUV-SH | | |
| 7138212. Humpsine Cone, WorkshehmBeschäveWeiknighamRofd 300KMR-152FreeholdNose2EU-30ED-3007137223. Humpsine Coxe, WorkshehmBeschäveWeiknighamRofd 300KKR-152FreeholdNose3EU-30ED-3007137223. Humpsine Coxe, WorkshehmBeschäveWeiknighamRofd 300KKR-152FreeholdNose4ED-304ED-3047137333. Humpsine Coxe, WorkshehmBeschäveWeiknighamRofd 300KKR-152FreeholdNose4ED-304ED-3047137533. Humpsine Coxe, WorkshehmWitkliveWitkliveStill 001W1731791FreeholdNose2EU-304ED-304726413. Boword Wex, ClaireWitkliveWitkliveStill 001W1731791FreeholdNose2EU-304ED-304726413. Staton Rod, CanceWitkliveWitkliveStill 001W1731071FreeholdNose3EU-304ED-304726513. Staton Rod, CanceWitkliveWitkliveStill 001W1731071FreeholdNose3EU-304ED-304726513. Staton Rod, CanceWitkliveWitkliveStill 001W1731071FreeholdNose3EU-304ED-304726513. Staton Rod, CanceWitkliveWitkliveStill 001W1731071FreeholdNose3EU-304ED-304726513. Staton Rod, CanceWitkliveWitkliveSti | 71967 | | | - | | | | Flat | 2 | EUV-SH | | |
| 7177 27. Manufabre Class, Waishgam Belshire Waisngam Role 232 Freehold House 3 LUX-31 7172 28. Houghies Class, Waishgam Bedshire Waisngam Role 4180 Bedshir23 Freehold House 2 LUX-41 7197 29. Houghies Class, Waishgam Bedshire Waisngam Role 4180 Bedshire House 2 LUX-41 7197 3. Houghies Class, Waishgam Bedshire Waisngam Role 4180 Bedshire House 2 LUX-41 Bedshire 7197 3. Houghies Class, Waishgam Bedshire Withine Shi 1810 W131311 Freehold House 2 LUX-41 EdusEdusEdusEdus 7054 1. Bowood Wex, Class Withine Withine Shi 1800 W131301 Freehold House 2 LUX-41 Edus <t< td=""><td>71968</td><td></td><td>Berkshire</td><td>-</td><td>RG41 3BQ</td><td>BK459415</td><td>Freehold</td><td>Flat</td><td>2</td><td>EUV-SH</td><td></td><td></td></t<> | 71968 | | Berkshire | - | RG41 3BQ | BK459415 | Freehold | Flat | 2 | EUV-SH | | |
| 71972 28. Jumpher Class, Waingham Betable Waingham R641 300 BK642522 Freehold Hoaze 2 LUX-91 LUX-91 71973 29. Jumpher Class, Waingham Earthalve Waingham R641 300 BK642132 Freehold Hoaze 2 LUX-91 LUX-91 71974 19. Impachar Class, Waingham Earthalve Waingham R641 300 BK642132 Freehold Hoaze 2 LUX-91 LUX-91 LUX-91 LUX-91 LUX-91 LUX-91 Earthalve 71974 19. Storood Vex, Claire Withine Withine Stil 1000 VT137931 Freehold Hoaze 2 LUX-91 Earthalve 71054 19. Storood Vex, Claire Withine Withine Stil 1000 VT137931 Freehold Hoaze 2 LUX-91 Earthalve 71054 19. Storood Vex, Claire Withine Withine Stil 1001 VT131921 Freehold Hoaze 3 LUX-91 Earthalve 71054 19. Storood Vex, Claire Withine Withi | | | | - | | | | | 3 | | | |
| 123225. Junciplier. Cone, VolkinghamBetabireWorkingham864.380Kinesking Cone, Volkingham100.000100.000100.000124435. Junciplier. Cone, VolkinghamBetabireWorkingham864.380Biodel-MS.FreendelHouse4Un0.4010.04.00124535. Boood Vine, CalineWillikeWillikeStill 100W131273FreendelHouse2U.04.0010.04.00124625. Boood Vine, CalineWillike <td></td> <td></td> <td></td> <td>•</td> <td></td> <td></td> <td></td> <td></td> <td></td> <td></td> <td></td> <td></td> | | | | • | | | | | | | | |
| 7137 33. keynphiler Cook, Weinsphan Berkhele Wolkinghan R611 300 Biolfed/35 Freebold Houze 4 LUDAS 72375 43. Keynphiler Cook, Weinsphan Withinie Withinie Sill offed Withinie With | | | | - | | | | | | | | |
| 7175 3. Keypold Vice, Cale Witching Witching Field 30 Witching Field 30 Witching Y 10.04 72043 1. Beored Vice, Cale Witching Witching Shill 040 Will 17391 Freebold Hease 2 LUV-94 (EA) 72045 1. Beored Vice, Cale Witching Witching Shill 040 Will 17391 Freebold Hease 2 LUV-94 (EA) 72045 1. Beored Vice, Cale Witching Witching Shill 040 Will 13111 Freebold Hease 2 LUV-94 LEV-94 72046 1. Sacond Nack Cales Witching Will 1040 Wi | | | | | | | | | | | | |
| D D D Withing Withing Withing SUL1 0HD WT37391 Freehold House 2 EUV-34 EB0.011 72044 11, Borood View, Caine Withing Withing SUL1 0HD WT317391 Freehold House 2 EUV-34 EB0.011 72045 13, Borood View, Caine Withing Withing SUL1 0HD WT317391 Freehold House 2 EUV-34 EDV-34 | | | | - | | | | | 4 | | | |
| 2134 11, kowood Vew, Cahe Witheire | | | | • | | | | | 2 | | | |
| 7205 15. Boxood Yuw, Caine Withire Wit | | | | | | | | | - | | | |
| 7206773.5 koncod Vew, CalnerWitshireWitshireSN11 0H0W17433111FreeholdHouze2EU/S41(25).8720481.5 Sation Rod, CalneWitshireWitshireSN11 0H8W1131017FreeholdHouze2EU/S41F72.3720491.2 Sation Rod, CalneWitshireWitshireSN11 0H8W1131017FreeholdHouze3EU/S41F55.3720511.5 Sation Rod, CalneWitshireWitshireSN11 0H8W1131021FreeholdHouze3EU/S41F55.3720511.5 Sation Rod, CalneWitshireWitshireSN11 0H8W1131021FreeholdHouze3EU/S41F55.3720521.5 Sation Rod, CalneWitshireWitshireSN11 0H8W113023FreeholdHouze4EU/S41E55.3720541.5 Sation Rod, CalneWitshireWitshireSN11 0H8W113952FreeholdF41.42EU/S41E56.36720552.5 Sation Rod, CalneWitshireWitshireSN11 0H8W113952FreeholdF41.42EU/S41E56.36720542.5 Sation Rod, CalneWitshireWitshireSN11 0H8W113924FreeholdF41.42EU/S41E56.36720542.5 Sation Rod, CalneWitshireWitshireSN11 0H8W113924FreeholdF41.42EU/S41E56.36720542.5 Sation Rod, CalneWitshireWitshireSN11 0H8W113924Freeho | | | | | | | | | | | | |
| 720472.0474.047 | | | | | | | | | | | | |
| 72081.5. station Road, CaineWitkhineWitkhineN11.0HBWT131017FreehadHouse2U-V-SH7.1018720511.5. station Road, CaineWitkhineN11.0HBWT131017FreehadHouse3U-V-SH65.052720511.5. station Road, CaineWitkhineWitkhineN11.0HBWT131017FreehadHouse3U-V-SH65.052720521.5. station Road, CaineWitkhineWitkhineN11.0HBWT131017FreehadHouse3U-V-SH65.052720531.5. station Road, CaineWitkhineWitkhineN11.0HBWT131552FreehadFreehadFree1U-V-SH65.063720541.5. station Road, CaineWitkhineWItkhineN11.0HBWT131552FreehadFreehadHit< | | | | | | | | | | | | |
| 7204972.5 atlan Raad, CahreWite hireWite hireN1.0 HeWT31907FreeholdHouse3EU-Vol656.2027205115. Station Road, CahreWite hireWite hireN1.0 HeWT319017FreeholdHouse3EU-Vol656.2057205215. Station Road, CahreWite hireWite hireN1.0 HeWT319017FreeholdHouse2EU-VolE52.2057205315. Station Road, CahreWite hireWite hireN1.0 HeWT319052FreeholdFit2EU-VolE56.6667205415. Station Road, CahreWite hireWite hireN1.0 HeWT319522FreeholdFit2EU-VolE56.6667205520. Station Road, CahreWite hireWite hireN1.0 HeWT319522FreeholdFit2EU-VolE56.6667205721. Station Road, CahreWite hireWite hireN1.0 HeWT319522FreeholdFit2EU-VolE56.6667205822. Station Road, CahreWite hireWite hireN1.0 HeWT319522FreeholdHouse3EU-VolE56.6667205423. Station Road, CahreWite hireWite hireN1.0 HeWT31952FreeholdHouse3EU-VolE56.6667205423. Station Road, CahreWite hireWIte hireN1.0 HeWT31927FreeholdHouse4EU-VolE56.6667205435. Station Road, CahreWite hireWIte hire | | | | | | | | | | | | |
| 720501, Station Road, CaineWitchire <td></td> | | | | | | | | | | | | |
| 20515. Station Road, CaineWithineW | | | | | | | | | | | | |
| 12.5215. Station Road, CalnelWithingWithingN11 0H8V131907FreeholdHouse3EUV-84E32.6972.05315. Station Road, CalnelWithingWithingN11 0H8V131952FreeholdFlat1EUV-84E56.6872.05519. Station Road, CalneWithingWithingN11 0H8V131952FreeholdFlat2EUV-84E56.8872.05523. Station Road, CalneWithingWithingN11 0H8V131952FreeholdFlat2EUV-84E56.8872.05523. Station Road, CalneWithingWithingN11 0H8V131952FreeholdFlat2EUV-84E56.8872.05623. Station Road, CalneWithingWithingN11 0H8V131952FreeholdHouse3EUV-84E56.8872.05623. Station Road, CalneWithingWithingN11 0H8V131275FreeholdHouse3EUV-84E51.6672.05633. Station Road, CalneWithingWithingN11 0H8W131272FreeholdHouse2EUV-84E51.6672.05643. Station Road, CalneWithingWithingN11 0H8W131272FreeholdHouse2EUV-84E53.0672.05643. Station Road, CalneWithingWithingN11 0H8W131272FreeholdHouse2EUV-84E43.0072.05643. Station Road, CalneWithingWithingN11 0H8W131272Freehold <td></td> | | | | | | | | | | | | |
| 12531.7 Sation Road, CalneWithineWithineN11 OHEWT31932FreeholdHouse2EUX-94F72.5367205419, Sation Road, CalneWithineWithineN11 OHEWT31952FreeholdF1at2EUX-94E65.8367205623, Station Road, CalneWithineWithineN11 OHEWT31952FreeholdF1at2EUX-94E65.8367205723, Station Road, CalneWithineWithineN11 OHEWT31952FreeholdF1at2EUX-94E65.8367205823, Station Road, CalneWithineWithineN11 OHEWT31952FreeholdHouse3EUX-94E65.8367205023, Station Road, CalneWithineWithineN11 OHEWT31952FreeholdHouse4EUX-94E65.8367205133, Station Road, CalneWithineWithineN11 OHEWT413726FreeholdHouse4EUX-94E65.8367205233, Station Road, CalneWithineWithineN11 OHEWT413727FreeholdHouse4EUX-94E65.8367205443, Station Road, CalneWithineWithineN11 OHEWT413727FreeholdHouse4EUX-94E65.8367205443, Station Road, CalneWithineWithineN11 OHEWT413727FreeholdHouse4EUX-94E65.8367205453, Station Road, CalneWithineWithineS11 OHEWT413727Freehold <td></td> | | | | | | | | | | | | |
| 7205418, Station Road, ClanleWilshireN11 UthireN11 UthireN11 UthireN11 UthireFreeholdFlat1EUV-SIEffection7205510, Station Road, ClanleWilshireWilshireN11 UthireN11 Uthire <t< td=""><td></td><td></td><td></td><td></td><td></td><td></td><td></td><td></td><td></td><td></td><td></td><td></td></t<> | | | | | | | | | | | | |
| 1205619. Station Road. CalmeWiltshireN11 UthireN11 Uthir | | | | | | | | | | | | |
| 2205620. Station Road, CalnetWittshireWittshireSN11 0H8W732952FreeholdFight2EUV-SHE56,8367205722. Station Road, CalnetWittshireWittshireSN11 0H8W7319582FreeholdHoat2EUV-SHE56,8367205822. Station Road, CalnetWittshireWittshireSN11 0H8W7319582FreeholdHoats3EUV-SHE53,5007205023. Station Road, CalnetWittshireWittshireSN11 0H8W743275FreeholdHoats3EUV-SHE58,6607205132. Station Road, CalnetWittshireWittshireSN11 0H8W743275FreeholdHoats3EUV-SHE58,6607205442. Station Road, CalnetWittshireWittshireSN11 0H8W743275FreeholdHoats2EUV-SHE58,6607205442. Station Road, CalnetWittshireWittshireSN11 0H8W743272FreeholdHoats2EUV-SHE59,2007205645. Station Road, CalnetWittshireWittshireSN11 0H8W743272FreeholdHoats2EUV-SHE42,0007205653. Station Road, CalnetWittshireWittshireSN11 0H8W743272FreeholdFind2EUV-SHE42,0007205653. Station Road, CalnetWittshireWittshireSN11 0H8W743272FreeholdFind2EUV-SHE42,0007205653. Station Road, CalnetWittshire | | | | | | | | | | | | |
| 12.1 Station Road, CalneWittshireWittshireWittshireWT13 1982PreeholdFlat2EUV-SHEG6.810720582.3 Station Road, CalneWittshireWittshireSM11 0H8WT13 1982FreeholdHouse3EUV-SHE05.805720602.4 Station Road, CalneWittshireWittshireSM11 0H8WT13 1982FreeholdHouse3EUV-SHE03.500720613.1 Station Road, CalneWittshireWittshireSM11 0H8WT13 726FreeholdHouse3EUV-SHE03.000720623.2 Station Road, CalneWittshireWittshireSM11 0H8WT13 726FreeholdHouse3EUV-SHE03.000720633.3 Station Road, CalneWittshireWittshireSM11 0H8WT13 727FreeholdHouse2EUV-SHE45.100720644.9 Station Road, CalneWittshireWittshireSM11 0H8WT13 727FreeholdHouse2EUV-SHE42.000720655.0 Station Road, CalneWittshireWittshireSM11 0H8WT13 727FreeholdHouse2EUV-SHE42.000720675.0 Station Road, CalneWittshireWittshireSM11 0H8WT13 727FreeholdHat2EUV-SHE42.000720695.1 Station Road, CalneWittshireWittshireSM11 0H8WT13 727FreeholdHat2EUV-SHE42.000720707.3 Station Road, CalneWittshireWittshire< | | | | | | | | | | | | |
| 22.5 station Road, CalmeWitshireWitshireNH1 0H8WT319582FreeholdFlat2EUV-SHE636.607205923.5 station Road, CalmeWitshireWitshireSH1 0H8WT319582FreeholdHouse3EUV-SHE93.5607206124.5 station Road, CalmeWitshireWitshireSH1 0H8WT413726FreeholdHouse4EUV-SHE80.0007206223.5 station Road, CalmeWitshireWitshireSH1 0H8WT413726FreeholdHouse4EUV-SHE81.6007206447.5 station Road, CalmeWitshireWitshireSH1 0H8WT413727FreeholdHouse2EUV-SHE43.0007206448.5 station Road, CalmeWitshireWitshireSH1 0H8WT413727FreeholdHouse2EUV-SHE43.0007206649.5 station Road, CalmeWitshireWitshireSH1 0H8WT413727FreeholdHouse2EUV-SHE43.0007206750.5 station Road, CalmeWitshireWitshireSH1 0H8WT413727FreeholdFlat2EUV-SHE43.0007206852.5 station Road, CalmeWitshireWitshireSH1 0H8WT413727FreeholdFlat2EUV-SHE43.000720747.3 station Road, CalmeWitshireWitshireSH1 0H8WT413727FreeholdFlat2EUV-SHE43.000720747.3 station Road, CalmeWitshireWitshireSH1 0H8WT4 | | | | | | | | | - | | | |
| 7205023, Station Road, CalnetWitshireWitshireSN11 0H8WT31952FreeholdHouse3EUV-SH(59, Sco7206024, Station Road, CalneWitshireWitshireSN11 0H8WT43726FreeholdHouse3EUV-SH(59, Sco7206232, Station Road, CalneWitshireWitshireSN11 0H8WT43726FreeholdHouse3EUV-SH(58, 000)7206332, Station Road, CalneWitshireWitshireSN11 0H8WT43726FreeholdHouse2EUV-SH(54, 000)7206447, Station Road, CalneWitshireWitshireSN11 0H8WT43727FreeholdHouse2EUV-SH(54, 000)7206548, Station Road, CalneWitshireWitshireSN11 0H8WT43727FreeholdHouse2EUV-SH(54, 000)7206669, Station Road, CalneWitshireWitshireSN11 0H8WT43727FreeholdHaus2EUV-SH(54, 000)7206775, Station Road, CalneWitshireWitshireSN11 0H8WT43727FreeholdHaus2EUV-SH(52, 000)7207073, Station Road, CalneWitshireWitshireSN11 0H8WT43727FreeholdHaus2EUV-SH(52, 000)7207073, Station Road, CalneWitshireWitshireSN11 0H8WT43727FreeholdHaus2EUV-SH(52, 000)7207073, Station Road, CalneWitshireWitshire <td></td> <td></td> <td></td> <td></td> <td></td> <td></td> <td></td> <td></td> <td>-</td> <td></td> <td></td> <td></td> | | | | | | | | | - | | | |
| 226024, Station Road, CalneWittshireWittshireWittshireWittshireWittshireWittshireWittshireWittshireWittshireWittshireWittshireWittshireWittshireWittshireWittshireWittshireStation Road, Calne3EUV-SHE33, 6007206232, Station Road, CalneWittshireWiltshireStation Road, CalneHouse3EUV-SHE53,0607206333, Station Road, CalneWittshireWiltshireStation Road, CalneHouse4EUV-SHE63,0017206445, Station Road, CalneWittshireWiltshireStation Road, CalneHouse2EUV-SHE43,0007206645, Station Road, CalneWiltshireWiltshireStation Road, CalneHouse2EUV-SHE43,0007206750, Station Road, CalneWiltshireWiltshireStation Road, CalneHittshire2EUV-SHE43,0007206852, Station Road, CalneWiltshireWiltshireStation Road, CalneHittshireStation Road, CalneEVV-SHE53,0007207173, Station Road, CalneWiltshireWiltshireStation Road, CalneStation Road, CalneStation Road, CalneEVV-SHE55,2007207275, Station Road, CalneWiltshireWiltshireStation Road, PaultonStation Road, PaultonStation Road, PaultonStation Road, PaultonStation Road, PaultonEVV-SHE55,200721247, Hallarow Koad, PaultonBristolBath & | | | | | | | | | - | | | |
| 1266.131, Station Road, CalneWilshireWilshireSN11 0HBWT413726FreeholdHouse4EUV-SH658,0017206232, Station Road, CalneWilshireWilshireSN11 0HBWT413726FreeholdHouse4EUV-SHE88,0017206447, Station Road, CalneWilshireWilshireSN11 0HBWT413727FreeholdHouse2EUV-SHE49,0017206548, Station Road, CalneWilshireWilshireSN11 0HBWT413727FreeholdHouse2EUV-SHE49,0017206749, Station Road, CalneWilshireWilshireSN11 0HBWT413727FreeholdHouse2EUV-SHE42,0007206750, Station Road, CalneWilshireWilshireSN11 0HBWT413727FreeholdHaus2EUV-SHE42,0007206851, Station Road, CalneWilshireWilshireSN11 0HBWT413727FreeholdHaus2EUV-SHE42,0007207072, Station Road, CalneWilshireWilshireSN11 0HBWT413727FreeholdHaus2EUV-SHE52,0007207174, Station Road, CalneWilshireWilshireSN11 0HBWT313200FreeholdHaus2EUV-SHE52,0007207275, Station Road, CalneWilshireWilshireSN11 0HBWT318200FreeholdHaus2EUV-SHE52,0007207274, Station Road, PaultonBristolBah & Ne Somerset <td></td> | | | | | | | | | | | | |
| 726232, Station Road, CalneWiltshireWiltshireSN11 0H8WT413726FreeholdHouse3EUV-SHE83,6697206433, Station Road, CalneWiltshireWiltshireSN11 0H8WT413727FreeholdHouse4EUV-SHE83,0017206447, Station Road, CalneWiltshireWiltshireSN11 0H8WT413727FreeholdHouse2EUV-SHE49,0007206548, Station Road, CalneWiltshireWiltshireSN11 0H8WT413727FreeholdHouse2EUV-SHE42,0007206750, Station Road, CalneWiltshireWiltshireSN11 0H8WT413727FreeholdFlat2EUV-SHE42,0007206851, Station Road, CalneWiltshireWiltshireSN11 0H8WT413727FreeholdFlat2EUV-SHE42,0007206952, Station Road, CalneWiltshireWiltshireSN11 0H8WT413727FreeholdFlat2EUV-SHE52,0007207073, Station Road, CalneWiltshireWiltshireSN11 0H8WT318200FreeholdHouse3EUV-SHE52,0007207174, Station Road, CalneWiltshireWiltshireSN11 0H8WT318200FreeholdHouse2MV-TE55,2007207275, Station Road, CalneWiltshireWiltshireSN11 0H8WT318200FreeholdHouse2MV-TE55,2027207474, Station Road, CalneWiltshireWilt | | | | | | | | | | | | |
| 7206333, Station Road, CalneWiltshireWiltshireN11 0HBWT413726FreeholdHouse4EUV-SH£89,0017206447, Station Road, CalneWiltshireWiltshireN11 0HBWT413727FreeholdHouse2EUV-SH£449,2007206549, Station Road, CalneWiltshireWiltshireSN11 0HBWT413727FreeholdHouse2EUV-SH£49,2007206649, Station Road, CalneWiltshireWiltshireSN11 0HBWT413727FreeholdHause2EUV-SH£42,0007206750, Station Road, CalneWiltshireWiltshireSN11 0HBWT413727FreeholdHause2EUV-SH£42,0007206852, Station Road, CalneWiltshireWiltshireSN11 0HBWT413727FreeholdHause2EUV-SH£42,0007207073, Station Road, CalneWiltshireWiltshireSN11 0HBWT413727FreeholdHause3EUV-SH£52,0007207174, Station Road, CalneWiltshireWiltshireSN11 0HBWT413727FreeholdHouse3EUV-SH£52,0007207275, Station Road, CalneWiltshireWiltshireSN11 0HBWT318200FreeholdHouse2MV-T£73,686721403, Hallarow Road, PaultonBristolBath & Ne SomerstB539 7UST314442FreeholdHause1MV-T£55,428721447, Hallarow Road, PaultonBristol <td></td> | | | | | | | | | | | | |
| 7206447, Station Road, CalneWiltshireWiltshireSN11 0HBWT413727FreeholdHouse2EUV-SHé45,1007206548, Station Road, CalneWiltshireWiltshireSN11 0HBWT413727FreeholdHouse2EUV-SHé49,2007206649, Station Road, CalneWiltshireWiltshireSN11 0HBWT413727FreeholdHat2EUV-SHé49,2007206750, Station Road, CalneWiltshireWiltshireSN11 0HBWT413727FreeholdFlat2EUV-SHé42,0007206851, Station Road, CalneWiltshireWiltshireSN11 0HBWT413727FreeholdFlat2EUV-SHé2,0007207073, Station Road, CalneWiltshireWiltshireSN11 0HBWT413727FreeholdHouse3EUV-SHé25,2007207175, Station Road, CalneWiltshireWiltshireSN11 0HBWT413200FreeholdHouse3EUV-SHé55,2007207275, Station Road, CalneWiltshireWiltshireSN11 0HBWT318200FreeholdHouse2MV-Té55,200721415, Hallartow Road, PaultonBristolBath & Ne SomersetB539 7LST31442FreeholdHouse2MV-Té55,428721427, Hallartow Road, PaultonBristolBath & Ne SomersetB539 7LST31442FreeholdFlat1MV-Té55,428721449, Hallartow Road, PaultonBristol | | | | | | | | | | | | |
| 7206548, Station Road, CalneWiltshireWiltshireN11 0HBWT413727FreeholdHouse2EUV-SH£49,2007206649, Station Road, CalneWiltshireWiltshireN11 0HBWT413727FreeholdHouse2EUV-SH£49,2007206750, Station Road, CalneWiltshireWiltshireN11 0HBWT413727FreeholdFlat2EUV-SH£42,0007206851, Station Road, CalneWiltshireWiltshireSN11 0HBWT413727FreeholdFlat2EUV-SH£42,0007206952, Station Road, CalneWiltshireWiltshireSN11 0HBWT413727FreeholdFlat2EUV-SH£52,0007207073, Station Road, CalneWiltshireWiltshireSN11 0HBWT318200FreeholdHouse3EUV-SH£55,2007207174, Station Road, CalneWiltshireWiltshireSN11 0HBWT318200FreeholdHouse3EUV-SH£55,2007207275, Station Road, PaultonBristolBath & Ne SomersetB539 7UST314442FreeholdHouse3EUV-SH£73,6867214154, Hallarow Road, PaultonBristolBath & Ne SomersetB539 7UST314442FreeholdHouse2MV-T£73,686721449, Hallarow Road, PaultonBristolBath & Ne SomersetB539 7UST314442FreeholdFlat1MV-T£55,208721449, Hallarow Road, Paulton <t< td=""><td></td><td></td><td></td><td></td><td></td><td></td><td></td><td></td><td></td><td></td><td></td><td></td></t<> | | | | | | | | | | | | |
| 7206649, Station Road, CalneWiltshireWiltshireN11 0HBWT413727FreeholdHouse2EUV-SHE49,2007206750, Station Road, CalneWiltshireWiltshireSN11 0HBWT413727FreeholdFlat2EUV-SHE42,0007206851, Station Road, CalneWiltshireWiltshireSN11 0HBWT413727FreeholdFlat2EUV-SHE28,0007206952, Station Road, CalneWiltshireWiltshireSN11 0HBWT13727FreeholdHouse3EUV-SHE28,0007207073, Station Road, CalneWiltshireWiltshireSN11 0HBWT318200FreeholdHouse3EUV-SHE55,2007207174, Station Road, CalneWiltshireWiltshireSN11 0HBWT318200FreeholdHouse2MV-TE55,2007207275, Station Road, CalneWiltshireSN11 0HBWT318200FreeholdHouse2MV-TE73,686721403, Halatrow Road, PaultonBristolBath & Ne SomersetB539 7LIST314442FreeholdHouse2MV-TE73,686721438, Hallatrow Road, PaultonBristolBath & Ne SomersetB539 7LIST314442FreeholdFlat1MV-TE55,428721449, Hallatrow Road, PaultonBristolBath & Ne SomersetB539 7LIST314442FreeholdFlat1MV-TE55,428721449, Hallatrow Road, PaultonBristol | | | | | | | | | | | | |
| 7206750, Station Road, CalneWiltshireWiltshireSN11 0HBWT413727FreeholdFlat2EUV-SHE42,0007206851, Station Road, CalneWiltshireWiltshireSN11 0HBWT413727FreeholdFlat2EUV-SHE42,0007206952, Station Road, CalneWiltshireWiltshireSN11 0HBWT413727FreeholdFlat2EUV-SHE42,0007207073, Station Road, CalneWiltshireWiltshireSN11 0HBWT318200FreeholdHouse3EUV-SHE55,2007207174, Station Road, CalneWiltshireWiltshireSN11 0HBWT318200FreeholdHouse3EUV-SHE55,2007207275, Station Road, CalneWiltshireWiltshireSN11 0HBWT318200FreeholdHouse3EUV-SHE55,2007210775, Station Road, PaultonBristolBath & Ne SomersetB539 7LIST314422FreeholdHouse2MV-TE73,686721445, Hallatrow Road, PaultonBristolBath & Ne SomersetB539 7LIST314422FreeholdFlat1MV-TE55,428721436, Hallatrow Road, PaultonBristolBath & Ne SomersetB539 7LIST314422FreeholdFlat1MV-TE55,428721449, Hallatrow Road, PaultonBristolBath & Ne SomersetB539 7LIST314422FreeholdFlat1MV-TE55,4287214510, Hallatrow Road, P | | | | | | | | | | | | |
| 7206851, Station Road, CalneWiltshireWiltshireSN11 0HBWT413727FreeholdFlat2EUV-SHÉ42,0007205952, Station Road, CalneWiltshireWiltshireSN11 0HBWT413727FreeholdFlat2EUV-SHÉ28,0007207073, Station Road, CalneWiltshireWiltshireSN11 0HBWT313200FreeholdHouse3EUV-SHÉ55,2007207174, Station Road, CalneWiltshireWiltshireSN11 0HBWT318200FreeholdHouse3EUV-SHÉ55,2007207275, Station Road, CalneWiltshireWiltshireSN11 0HBWT318200FreeholdHouse3EUV-SHÉ55,200720743, Hallatrow Road, PaultonBiristolBath & Ne SomersetB539 7UST314442FreeholdHouse2MV-TÉ73,686721427, Hallatrow Road, PaultonBiristolBath & Ne SomersetB539 7UST314442FreeholdFlat1MV-TÉ55,428721438, Hallatrow Road, PaultonBiristolBath & Ne SomersetB539 7UST314442FreeholdFlat1MV-TÉ55,428721449, Hallatrow Road, PaultonBiristolBath & Ne SomersetB539 7UST314442FreeholdFlat1MV-TÉ55,428721449, Hallatrow Road, PaultonBiristolBath & Ne SomersetB539 7UST314442FreeholdFlat1MV-TÉ55,4287214410, Hallatro | | | | | | | | | - | | | |
| 7206952, Station Road, CalneWiltshireWiltshireSN11 0HBWT413727FreeholdFlat2EUV-SHf28,0007207073, Station Road, CalneWiltshireWiltshireSN11 0HBWT318200FreeholdHouse3EUV-SHf55,2007207174, Station Road, CalneWiltshireWiltshireSN11 0HBWT318200FreeholdHouse3EUV-SHf55,2007207275, Station Road, CalneWiltshireWiltshireSN11 0HBWT318200FreeholdHouse3EUV-SHf55,2007207275, Station Road, PaultonBristolBath & Ne SomersetBS39 7LIST314422FreeholdHouse2MV-Tf73,686721415, Hallatrow Road, PaultonBristolBath & Ne SomersetBS39 7LIST314442FreeholdFlat1MV-Tf55,428721427, Hallatrow Road, PaultonBristolBath & Ne SomersetBS39 7LIST314442FreeholdFlat1MV-Tf55,428721449, Hallatrow Road, PaultonBristolBath & Ne SomersetBS39 7LIST314442FreeholdFlat1MV-Tf55,4287214510, Hallatrow Road, PaultonBristolBath & Ne SomersetBS39 7LIST314442FreeholdFlat1MV-Tf55,4287214611, Hallatrow Road, PaultonBristolBath & Ne SomersetBS39 7LIST314442FreeholdFlat1MV-Tf55,4287214510, | | | | | | | | | - | | | |
| 7207073, Station Road, CalneWiltshireWiltshireSN11 0HBWT318200FreeholdHouse3EUV-SH£55,2007207174, Station Road, CalneWiltshireWiltshireSN11 0HBWT318200FreeholdHouse3EUV-SH£55,2007207275, Station Road, CalneWiltshireWiltshireSN11 0HBWT318200FreeholdHouse3EUV-SH£55,2007207275, Station Road, PaultonBristolBath & Ne SomersetBS39 7LST31442FreeholdHouse2MV-T£73,686721415, Hallatrow Road, PaultonBristolBath & Ne SomersetBS39 7LST314442FreeholdHouse2MV-T£73,686721427, Hallatrow Road, PaultonBristolBath & Ne SomersetBS39 7LST314442FreeholdFlat1MV-T£55,428721438, Hallatrow Road, PaultonBristolBath & Ne SomersetBS39 7LST314442FreeholdFlat1MV-T£55,428721449, Hallatrow Road, PaultonBristolBath & Ne SomersetBS39 7LST314424FreeholdFlat1MV-T£55,4287214510, Hallatrow Road, PaultonBristolBath & Ne SomersetBS39 7LST314424FreeholdFlat1MV-T£55,4287214611, Hallatrow Road, PaultonBristolBath & Ne SomersetBS39 7LST314442FreeholdFlat1MV-T£55,428 <trr<tr>72146<t< td=""><td></td><td></td><td></td><td></td><td></td><td></td><td></td><td></td><td>-</td><td></td><td></td><td></td></t<></trr<tr> | | | | | | | | | - | | | |
| 7207174, Station Road, CalneWiltshireWiltshireSN11 0HBWT318200FreeholdHouse3EUV-SH655,2007207275, Station Road, CalneWiltshireWiltshireSN11 0HBWT318200FreeholdHouse3EUV-SH655,200721403, Hallatrow Road, PaultonBristolBath & Ne SomersetBS39 7LJST314442FreeholdHouse2MV-T673,686721427, Hallatrow Road, PaultonBristolBath & Ne SomersetBS39 7LJST314442FreeholdHouse2MV-T673,686721427, Hallatrow Road, PaultonBristolBath & Ne SomersetBS39 7LJST314442FreeholdFlat1MV-T655,428721438, Hallatrow Road, PaultonBristolBath & Ne SomersetBS39 7LJST314442FreeholdFlat1MV-T655,428721449, Hallatrow Road, PaultonBristolBath & Ne SomersetBS39 7LJST314442FreeholdFlat1MV-T655,4287214510, Hallatrow Road, PaultonBristolBath & Ne SomersetBS39 7LJST314442FreeholdFlat1MV-T655,4287214611, Hallatrow Road, PaultonBristolBath & Ne SomersetBS39 7LJST314442FreeholdFlat1MV-T655,4287214611, Hallatrow Road, PaultonBristolBath & Ne SomersetBS39 7LJST314442FreeholdFlat1MV-T655,428 <td< td=""><td></td><td></td><td></td><td></td><td></td><td></td><td></td><td></td><td></td><td></td><td></td><td></td></td<> | | | | | | | | | | | | |
| 7207275, Station Road, CalneWiltshireWiltshireSN11 0HBWT318200FreeholdHouse3EUV-SH£55,200721403, Hallatrow Road, PaultonBristolBath & Ne SomersetBS39 7LJST314442FreeholdHouse2MV-T£73,686721415, Hallatrow Road, PaultonBristolBath & Ne SomersetBS39 7LJST314442FreeholdHouse2MV-T£73,686721427, Hallatrow Road, PaultonBristolBath & Ne SomersetBS39 7LJST314442FreeholdFlat1MV-T£55,428721438, Hallatrow Road, PaultonBristolBath & Ne SomersetBS39 7LJST314442FreeholdFlat1MV-T£55,428721449, Hallatrow Road, PaultonBristolBath & Ne SomersetBS39 7LJST314442FreeholdFlat1MV-T£55,4287214510, Hallatrow Road, PaultonBristolBath & Ne SomersetBS39 7LJST314442FreeholdFlat1MV-T£55,4287214611, Hallatrow Road, PaultonBristolBath & Ne SomersetBS39 7LJST314442FreeholdFlat1MV-T£55,4287214510, Hallatrow Road, PaultonBristolBath & Ne SomersetBS39 7LJST314442FreeholdFlat1MV-T£55,4287214611, Hallatrow Road, PaultonBristolBath & Ne SomersetBS39 7LJST314442FreeholdFlat1MV-T£55,428 <td></td> | | | | | | | | | | | | |
| 721403, Hallatrow Road, PaultonBristolBath & Ne SomersetBS39 7LJST314442FreeholdHouse2MV-TF73,686721415, Hallatrow Road, PaultonBristolBath & Ne SomersetBS39 7LJST314442FreeholdHouse2MV-TF73,686721427, Hallatrow Road, PaultonBristolBath & Ne SomersetBS39 7LJST314442FreeholdFlat1MV-TF55,428721438, Hallatrow Road, PaultonBristolBath & Ne SomersetBS39 7LJST314442FreeholdFlat1MV-TF55,428721449, Hallatrow Road, PaultonBristolBath & Ne SomersetBS39 7LJST314442FreeholdFlat1MV-TF55,4287214510, Hallatrow Road, PaultonBristolBath & Ne SomersetBS39 7LJST314442FreeholdFlat1MV-TF55,4287214611, Hallatrow Road, PaultonBristolBath & Ne SomersetBS39 7LJST314442FreeholdFlat1MV-TF55,4287214611, Hallatrow Road, PaultonBristolBath & Ne SomersetBS39 7LJST314442FreeholdFlat1MV-TF55,4287214712, Hallatrow Road, PaultonBristolBath & Ne SomersetBS39 7LJST314442FreeholdFlat1MV-TF55,4287214712, Hallatrow Road, PaultonBristolBath & Ne SomersetBS39 7LJST31442FreeholdFlat1MV-TF55,428 </td <td></td> | | | | | | | | | | | | |
| 72141S, Hallatrow Road, PaultonBristolBath & Ne SomersetBS39 7LJST314442FreeholdHouse2MV-TF73,686721427, Hallatrow Road, PaultonBristolBath & Ne SomersetBS39 7LJST314442FreeholdFlat1MV-TE55,428721438, Hallatrow Road, PaultonBristolBath & Ne SomersetBS39 7LJST314442FreeholdFlat1MV-TE55,428721449, Hallatrow Road, PaultonBristolBath & Ne SomersetBS39 7LJST314442FreeholdFlat1MV-TE55,4287214510, Hallatrow Road, PaultonBristolBath & Ne SomersetBS39 7LJST314442FreeholdFlat1MV-TE55,4287214611, Hallatrow Road, PaultonBristolBath & Ne SomersetBS39 7LJST314442FreeholdFlat1MV-TE55,4287214611, Hallatrow Road, PaultonBristolBath & Ne SomersetBS39 7LJST314442FreeholdFlat1MV-TE55,4287214611, Hallatrow Road, PaultonBristolBath & Ne SomersetBS39 7LJST314442FreeholdFlat1MV-TE55,4287214712, Hallatrow Road, PaultonBristolBath & Ne SomersetBS39 7LBST314442FreeholdFlat1MV-TE55,428721491, Old Print Works Road, PaultonBristolBath & Ne SomersetBS39 7LBST31442FreeholdFlat1MV-TE55, | | | | | | | | | | | | |
| 721427, Hallatrow Road, PaultonBristolBath & Ne SomersetBS39 7LJST314442FreeholdFlat1MV-T£55,428721438, Hallatrow Road, PaultonBristolBath & Ne SomersetBS39 7LJST314442FreeholdFlat1MV-T£55,428721449, Hallatrow Road, PaultonBristolBath & Ne SomersetBS39 7LJST314442FreeholdFlat1MV-T£55,4287214510, Hallatrow Road, PaultonBristolBath & Ne SomersetBS39 7LJST314442FreeholdFlat1MV-T£55,4287214610, Hallatrow Road, PaultonBristolBath & Ne SomersetBS39 7LJST314442FreeholdFlat1MV-T£55,4287214611, Hallatrow Road, PaultonBristolBath & Ne SomersetBS39 7LJST314442FreeholdFlat1MV-T£55,4287214712, Hallatrow Road, PaultonBristolBath & Ne SomersetBS39 7LKST314442FreeholdFlat1MV-T£55,428721491, Old Print Works Road, PaultonBristolBath & Ne SomersetBS39 7LKST31442FreeholdFlat1MV-T£55,428721491, Old Print Works Road, PaultonBristolBath & Ne SomersetBS39 7LKST31442FreeholdFlat1MV-T£55,428721491, Old Print Works Road, PaultonBristolBath & Ne SomersetBS39 7LKST32549FreeholdFlat2EUV-SH <td></td> <td>£134,058</td> | | | | | | | | | | | | £134,058 |
| 721438, Hallatrow Road, PaultonBristolBath & Ne SomersetBS39 7LJST314442FreeholdFlat1MV-T£55,428721449, Hallatrow Road, PaultonBristolBath & Ne SomersetBS39 7LJST314442FreeholdFlat1MV-T£55,4287214510, Hallatrow Road, PaultonBristolBath & Ne SomersetBS39 7LJST314442FreeholdFlat1MV-T£55,4287214611, Hallatrow Road, PaultonBristolBath & Ne SomersetBS39 7LJST314442FreeholdFlat1MV-T£55,4287214712, Hallatrow Road, PaultonBristolBath & Ne SomersetBS39 7LJST314442FreeholdFlat1MV-T£55,4287214712, Hallatrow Road, PaultonBristolBath & Ne SomersetBS39 7LRST314442FreeholdFlat1MV-T£55,428721491, Old Print Works Road, PaultonBristolBath & Ne SomersetBS39 7ARST325749FreeholdHouse3EUV-SH£40,700721502, Old Print Works Road, PaultonBristolBath & Ne SomersetBS39 7ARST325749FreeholdFlat2EUV-SH£40,700 | | | | | | | | | | | | £134,058 |
| 721449, Hallatrow Road, PaultonBristolBath & Ne SomersetBS39 7LJST314442FreeholdFlat1MV-T£55,4287214510, Hallatrow Road, PaultonBristolBath & Ne SomersetBS39 7LJST314442FreeholdFlat1MV-T£55,4287214611, Hallatrow Road, PaultonBristolBath & Ne SomersetBS39 7LJST314442FreeholdFlat1MV-T£55,4287214712, Hallatrow Road, PaultonBristolBath & Ne SomersetBS39 7LJST314442FreeholdFlat1MV-T£55,4287214712, Hallatrow Road, PaultonBristolBath & Ne SomersetBS39 7LJST314442FreeholdFlat1MV-T£55,428721491, Old Print Works Road, PaultonBristolBath & Ne SomersetBS39 7ARST325749FreeholdHouse3EUV-SH£40,700721502, Old Print Works Road, PaultonBristolBath & Ne SomersetBS39 7ARST325749FreeholdFlat2EUV-SH£40,700 | | | | | | | | | - | | | £88,987 |
| 72145 10, Hallatrow Road, Paulton Bristol Bath & Ne Somerset BS39 7LJ ST314442 Freehold Flat 1 MV-T £55,428 72146 11, Hallatrow Road, Paulton Bristol Bath & Ne Somerset BS39 7LJ ST314442 Freehold Flat 1 MV-T £55,428 72146 12, Hallatrow Road, Paulton Bristol Bath & Ne Somerset BS39 7LJ ST314442 Freehold Flat 1 MV-T £55,428 72147 12, Hallatrow Road, Paulton Bristol Bath & Ne Somerset BS39 7LJ ST314442 Freehold Flat 1 MV-T £55,428 72147 12, Hallatrow Road, Paulton Bristol Bath & Ne Somerset BS39 7AR ST325749 Freehold Flat 1 MV-T £50,428 72150 2, Old Print Works Road, Paulton Bristol Bath & Ne Somerset BS39 7AR ST325749 Freehold Flat 2 EUV-SH £40,700 | | | | | | | | | | | | £88,987 |
| 7214611, Hallatrow Road, PaultonBristolBath & Ne SomersetBS39 7LlST31442FreeholdFlat1MV-T£55,4287214712, Hallatrow Road, PaultonBristolBath & Ne SomersetBS39 7LlST31442FreeholdFlat1MV-T£55,428721491, Old Print Works Road, PaultonBristolBath & Ne SomersetBS39 7ARST325749FreeholdHouse3EUV-SH£59,200721502, Old Print Works Road, PaultonBristolBath & Ne SomersetBS39 7ARST325749FreeholdFlat2EUV-SH£40,700 | | | | | | | | | - | | | £88,987 |
| 72147 12, Hallatrow Road, Paulton Bristol Bath & Ne Somerset BS39 7LJ ST314442 Freehold Flat 1 MV-T £55,428 72149 1, Old Print Works Road, Paulton Bristol Bath & Ne Somerset BS39 7AR ST325749 Freehold House 3 EUV-SH £59,200 72150 2, Old Print Works Road, Paulton Bristol Bath & Ne Somerset BS39 7AR ST325749 Freehold House 3 EUV-SH £59,200 72150 2, Old Print Works Road, Paulton Bristol Bath & Ne Somerset BS39 7AR ST325749 Freehold Flat 2 EUV-SH £40,700 | | | | | | | | | - | | | £88,987 |
| 72149 1, Old Print Works Road, Paulton Bristol Bath & Ne Somerset BS39 7AR ST325749 Freehold House 3 EUV-SH £59,200 72150 2, Old Print Works Road, Paulton Bristol Bath & Ne Somerset BS39 7AR ST325749 Freehold Flat 2 EUV-SH £40,700 | | | | | | | | | | | | £88,987 |
| 72150 2, Old Print Works Road, Paulton Bristol Bath & Ne Somerset BS39 7AR ST325749 Freehold Flat 2 EUV-SH £40,700 | | | | | | | | | | | | £88,987 |
| | | | | | | | | | | | | |
| 72151 3. Old Print Works Road, Paulton Bristol Bath & Ne Somerset RS39 7AR ST325749 Freehold House 3 FUV-SH £57 600 | | | | | | | | | | | | |
| | 72151 | 3, Old Print Works Road, Paulton | Bristol | Bath & Ne Somerset | BS39 7AR | ST325749 | Freehold | House | 3 | EUV-SH | £57,600 | |

| Valuer: | JLL |
|--------------------|---------------------------------------|
| Borrower: | Sovereign Housing Association Limited |
| Issuer: | Sovereign Housing Capital Plc |
| Date of Valuation: | 31 October 2019 |

| Dec. Output Number Parabolic controll Number of Parabolic control (Non-Parabolic Control) Numer of Parabolic Contro) Numer of P | | | | | | | | | Bedroom | Basis of | | |
|---|----------------------|-----------------------------------|-----------------|--------------------|----------|--------------|------------------------|------------|---------|-----------|----------|----------|
| TA1357. Operform Week Reds ParkesFindsBinds In KeinerBinds In Keiner | New ActiveH Asset ID | Address | County | Local Authority | Postcode | Title Number | Freehold or Leasehold? | Asset Type | Numbers | Valuation | EUV-SH | MV-T |
| 21549.00 hr webs, bind, Pachen8.00 hr8.00 hr8.00 hr8.00 hr8.00 hr9.00 hr< | 72152 | 5, Old Print Works Road, Paulton | Bristol | Bath & Ne Somerset | BS39 7AR | ST325749 | Freehold | House | 3 | EUV-SH | £38,400 | |
| TAISI. D. OPT WORK had, SubinBatal <td>72153</td> <td>7, Old Print Works Road, Paulton</td> <td>Bristol</td> <td>Bath & Ne Somerset</td> <td>BS39 7AR</td> <td>ST325749</td> <td>Freehold</td> <td>House</td> <td>3</td> <td>EUV-SH</td> <td>£83,693</td> <td></td> | 72153 | 7, Old Print Works Road, Paulton | Bristol | Bath & Ne Somerset | BS39 7AR | ST325749 | Freehold | House | 3 | EUV-SH | £83,693 | |
| 12.01.0 | 72154 | 9, Old Print Works Road, Paulton | Bristol | Bath & Ne Somerset | BS39 7AR | ST325749 | Freehold | House | 3 | EUV-SH | £80,582 | |
| T1251. disk witter besch. FunderIndiaBath & BeschneitM32 MT322/49FredelHoad1.04.0034.003T1251.0.0.0.0.0.0.0.0.0.0.0.0.0.0.0.0.0.0.0 | 72155 | 11, Old Print Works Road, Paulton | Bristol | Bath & Ne Somerset | BS39 7AR | ST325749 | Freehold | House | 3 | EUV-SH | £80,582 | |
| 71.1313. of and whore boad, Parlan800 af leferment800 af leferment878.27%PrendedNone10080.58None100.58None <td>72156</td> <td>12, Old Print Works Road, Paulton</td> <td>Bristol</td> <td>Bath & Ne Somerset</td> <td>BS39 7AR</td> <td>ST325749</td> <td>Freehold</td> <td>House</td> <td>2</td> <td>EUV-SH</td> <td>£48,000</td> <td></td> | 72156 | 12, Old Print Works Road, Paulton | Bristol | Bath & Ne Somerset | BS39 7AR | ST325749 | Freehold | House | 2 | EUV-SH | £48,000 | |
| 71391.1.1.1.1.111 <t< td=""><td>72157</td><td>14, Old Print Works Road, Paulton</td><td>Bristol</td><td>Bath & Ne Somerset</td><td>BS39 7AR</td><td>ST325749</td><td>Freehold</td><td>House</td><td>2</td><td>EUV-SH</td><td>£40,000</td><td></td></t<> | 72157 | 14, Old Print Works Road, Paulton | Bristol | Bath & Ne Somerset | BS39 7AR | ST325749 | Freehold | House | 2 | EUV-SH | £40,000 | |
| 711617, dir Work, Scale, PalaneBath, & Scannert837 W712578FreedodFreedodFreedodFreedod100, UN-900C10, 10, 10, 10, 10, 10, 10, 10, 10, 10, | 72158 | 15, Old Print Works Road, Paulton | Bristol | Bath & Ne Somerset | BS39 7AR | ST325749 | Freehold | House | 3 | EUV-SH | £80,582 | |
| 7116 14, of the Work Kook, Packor Battal Battal Battal Battal Battal Signal 71228 Packor Packor Packor Packor | 72159 | 16, Old Print Works Road, Paulton | Bristol | Bath & Ne Somerset | BS39 7AR | ST325749 | Freehold | House | 2 | EUV-SH | £75,034 | |
| 71219. dirfer work hand, PatrantHindHindKat A Max Source1735 M1735 M1735 MPractalHund12Hund17.4 K71483. J. Oldrin Work hand, PatrantBittal <t< td=""><td>72160</td><td>17, Old Print Works Road, Paulton</td><td>Bristol</td><td>Bath & Ne Somerset</td><td>BS39 7AR</td><td>ST325749</td><td>Freehold</td><td>Flat</td><td>2</td><td>EUV-SH</td><td>£61,578</td><td></td></t<> | 72160 | 17, Old Print Works Road, Paulton | Bristol | Bath & Ne Somerset | BS39 7AR | ST325749 | Freehold | Flat | 2 | EUV-SH | £61,578 | |
| 7114 71.0 fort Works Road, Pattorn Bittol | 72161 | 18, Old Print Works Road, Paulton | Bristol | Bath & Ne Somerset | BS39 7AR | ST325749 | Freehold | House | 2 | EUV-SH | £75,038 | |
| 21.0000 23.00000 North Works Rade, Palation Bis Go Mark & Messeries S53 278 Preebid House 2.0 UN-94 CPL 50 21.0000 27.00000 Different Works Rade, Palation Bis Go Mark & Messeries S53 278 Preebid House 3 UN-94 CPL 50 21.0000 27.00000 Different Works Rade, Palation Bis Go Mark & Messeries S53 278 S73 2780 Preebid Hat 1 MAr CS2 42 E8.0807 21.0000 S0.00000 Mark & Messeries S53 278 S73 2580 Preebid Hat 1 MAr CS2 42 E8.0807 21.0000 Mark & Messeries S53 278 S73 2580 Preebid Hat 1 MAr CS2 42 E8.087 21.17 S6, OD Phit Works Rade, Palation Bis Go Bis Go <td>72162</td> <td>19, Old Print Works Road, Paulton</td> <td>Bristol</td> <td>Bath & Ne Somerset</td> <td>BS39 7AR</td> <td>ST325749</td> <td>Freehold</td> <td>House</td> <td>2</td> <td>EUV-SH</td> <td>£71,456</td> <td></td> | 72162 | 19, Old Print Works Road, Paulton | Bristol | Bath & Ne Somerset | BS39 7AR | ST325749 | Freehold | House | 2 | EUV-SH | £71,456 | |
| 7126 2.0 of hrt work hod, Puttor Biskof | | | Bristol | Bath & Ne Somerset | | | | House | | | | |
| 17.16 17.16 Initial In | 72164 | 23, Old Print Works Road, Paulton | Bristol | Bath & Ne Somerset | BS39 7AR | | Freehold | House | 2 | EUV-SH | £71,456 | |
| 711620, 0d hrist Works back, PulstingHindleHindleHath & & & Sam 70.FreeholdHouse1LUX 8LUX 8L | | | Bristol | Bath & Ne Somerset | BS39 7AR | | | House | 3 | | | |
| 2126 50.000 Prechol Part 1 MVT C55.000 Part < | | | | | | | | | | | | |
| 1210 31.3 dof hrm. Works koad, subunion Batted Batte & Kessmert 8133.306 Freehold Filt 1 MVT 65.32 ERESS F 7127 51.0 dof hrm. Works koad, subunion Batted Batte & Kessmert 8139 306 Freehold Filt 1 MVT 65.32 ERESS F 7127 53.0 dof hrm. Works koad, subunion Batted Batte & Kessmert 8139 306 Freehold Filt 1 MVT 65.32 ERESS F 7127 27.3 Apart Lane, Paulon Batted Batted 8537 30 5731508 Freehold Filt 2 EUVS ELESS F 7127 27.4 Apart Lane, Paulon Batted Batted S337 30 5731508 Freehold Filt 2 EUVS ELESS F 7128 38.3 Apart Lane, Paulon Batted Batted & Kessmeret S337 30 5731508 Freehold Filt 2 EUVS ELESS F 7128 38.3 Apart Lane, Paulon Batted & Kessmeret S337 4 5731508 Freehold Filt 3 EUVS EUVS EUVS EUVS EUVS EUVS | | | | | | | | | | | | |
| 1210 5, Jol primi Works Rood, Pauloni Bistol Bath & Kessmeert 6337 AK 5733565 Freehold File 1 MVT F55.42 E88.87 7117 63, Jol primi Works Rood, Pauloni Bistol Bath & Kessmeert S537 AK S7313566 Freehold File 1 MVT F55.42 E88.87 7117 63, Jol primi Works Rood, Pauloni Bistol Bath & Kessmeert S537 AK S7313566 Freehold File 1 MVT F55.42 E88.87 7117 63, Jol primi Works Rood, Pauloni Bistol Bath & Kessmeert S537 AK S731508 Freehold File 1 MVT K55.42 E88.87 7117 13, Apper Line, Pauloni Bistol Bath & Kessmeert S537 AK S731508 Freehold File 1 ULVS <tdulvs<td>ULVSULVS<tdulvs<td>ULVSULVSULVSULVS<tdulvs<< td=""><td></td><td></td><td></td><td></td><td></td><td></td><td></td><td></td><td>-</td><td></td><td></td><td> /</td></tdulvs<<></tdulvs<td></tdulvs<td> | | | | | | | | | - | | | / |
| 1217 56, 04 Prim. Works Rods Plantom Bind Pic Source 857 AM 5735056 Preebad Pirel 1 MuT 655, 48 888, 887 7127 65, 04 Prim. Works Rods, Plantom Bind Pic Source 857 AM 5735056 Preebad Pirel 1 MuT 655, 48 888, 887 7117 27, Aport Lone, Plantom Bind Ro Bind Pic Source 5735056 Preebad Pirel 1 U.W.4 653, 48 888, 87 7117 27, Aport Lone, Plantom Bind Ro Bind Ro 5735056 Preebad Pirel 1 U.W.4 633, 48 7118 31, Aport Lone, Plantom Bind Ro Bind Ro State Ro State Ro Preebad Pirel 1 U.W.4 633, 48 7128 31, Aport Lone, Plantom Bind Ro Bind Ro State Ro State Ro Freebad Pirel Pirel U.W.4 U.W.4 State Ro 7128 Aport Lone, Plantom Bind Ro Bind Ro State Ro Stat | | | | | | | | | - | | | |
| 12171 03.00 drim: works Road, Paulion Bindol Bath & Nersonners 853 7AA 5715056 Freehold File 1 M-T 652,62 828,897 71171 07. Apper Lanc, Paulion Bint & Nersonners 833 7AA 5715058 Freehold File 1 U.V.S 628,897 71171 07. Apper Lanc, Paulion Bintal Bintal Bintal 833 7AA 5715058 Freehold File 1 U.V.S 621,000 | | | | | | | | | | | | |
| 121712.00 Print Works Road, PaulianEnsiteBaits A Re-SommerRES 70 A7113058FreeholdFieldFieldVIESS. 28ERS. 2872.17913. Paper Lane, PaulonBritsolBatts A Re-SommerRSS 70 A75115058FreeholdField1U/V-1ESS. 2072.18013. Paper Lane, PaulonBritsolBatts A Re-SommerRSS 70 A75115058FreeholdField1U/V-1ESS. 2072.18013. Paper Lane, PaulonBritsolBatts A Re-SommerRSS 70 A75115058FreeholdField1U/V-1ESS. 2072.18013. Paper Lane, PaulonBritsolBatts A Re-SommerRSS 70 A75115058FreeholdField1U/V-1ESS. 2072.28413. Appring Drive, Biology ClevenGlocacterchriveTowelburyGlo22 HIGRSS 70FreeholdHouse2U/V-1U/V-1U/V-172.28671. Lappring Drive, Biology ClevenGlocacterchriveTowelburyGlo22 HIGRSS 70FreeholdHouse2U/V-1 <t< td=""><td></td><td></td><td></td><td></td><td></td><td></td><td></td><td></td><td></td><td></td><td></td><td></td></t<> | | | | | | | | | | | | |
| 127.1 7.3 pper Lane, Paulon Bath & Normare NS37 A 711505 Freehold Filt 2 UV34 64.00 1273 32, Paper Lane, Paulon Britsol Bath & Normare NS37 A 711505 Freehold Filt 2 UV34 64.00 12130 33, Paper Lane, Paulon Britsol Bath & Normare NS37 A 713505 Freehold Filt 2 UV34 64.00 71181 33, Paper Lane, Paulon Britsol Bath & Normare NS37 A 713505 Freehold Filt 2 UV34 64.300 71282 31, Apontp Drive, Biologo Clever Gloocestershire Torware NS37 A 713505 Freehold House 2 UV34 64.300 72286 41, Apontp Drive, Biologo Clever Gloocestershire Torware House 05.2248 GR33276 Freehold House 2 UV34 64.300 72287 S1, Laponing Drive, Biologo Clever Gloocestershire Torware House 05.2488 GR33276 Freehold House 3 UV34 64.300 72281 S1, Laponing Drive, Bi | | | | | | | | | - | | | |
| 1221923, paper Lane, PautonBritonBarta & Nesomered653775131058FreeholdFal.1EUV34EF12.007218033, paper Lane, PautonBritonBarta & Nesomered653775131058FreeholdFal.1EUV34EF12.007218035, paper Lane, PautonBritonBarta & Nesomered653775131058FreeholdFal.1EUV34EF12.007218135, paper Lane, PautonBritonBarta & Nesomered653775131058FreeholdFal.1EUV34EF12.00722833, Laywing Drive, Biologi GleeneGlocacetershireTowkehouryGL2 BellGR88176FreeholdHouse2EUV34EF73.83722646, Laywing Drive, Biologi GleeneGlocacetershireTowkehouryGL2 BellGR88176FreeholdHouse2EUV34EF73.83722678, Laywing Drive, Biologi GleeneGlocacetershireTowkehouryGL2 BellGR88176FreeholdHouse2EUV34EF73.83722679, Laywing Drive, Biologi GleeneGlocacetershireTowkehouryGL2 BellGR88176FreeholdHouse4EUV34EF73.847227411, Laywing Drive, Biologi GleeneGlocacetershireTowkehouryGL2 BellGR88176FreeholdHouse4EUV34EF73.847227411, Laywing Drive, Biologi GleeneGlocacetershireTowkehouryGL2 BellGR88176FreeholdHouse4EUV34EF73.84 | | | | | | | | | | | | £88,987 |
| 121931, Aper Lane, PaultonBinstolBank os Someret85397AAS7315058FreeholdFit2UV-38C37130577218133, Aper Lane, PaultonBinstolBahk & Someret63597AAS7315058FreeholdFit2UV-38C3120077218237, Aport Lane, PaultonBinstolBahk & Someret63597AAS7315058FreeholdFit1UV-38C3120077225331, Aport Lane, PaultonBinstolBahk & Someret63597AAS7315058FreeholdHouse5UV-38C3120077226415, Lavoing Drive, Bishops CleverGlocacetterhineTeweksburyG12 2818G8382176FreeholdHouse2UV-38C57.38722657, Lavoing Drive, Bishops CleverGlocacetterhineTeweksburyG12 2818G8382176FreeholdHouse2UV-38C57.38722679, Lavoing Drive, Bishops CleverGlocacetterhineTeweksburyG12 2818G8382176FreeholdHouse2UV-38C57.387227011, Layoing Drive, Bishops CleverGlocacetterhineTeweksburyG12 2818G8382176FreeholdHouse4UV-38C57.387227111, Layoing Drive, Bishops CleverGlocacetterhineTeweksburyG12 2818G8382176FreeholdHouse4UV-38C57.387227411, Layoing Drive, Bishops CleverGlocacetterhineTeweksburyG12 2818G8382176FreeholdHouse4UV-38 <td< td=""><td></td><td></td><td></td><td></td><td></td><td></td><td></td><td></td><td></td><td></td><td></td><td></td></td<> | | | | | | | | | | | | |
| 1218 38. spare Lane, Paulton Bristol Balk Na Someret 85. Spare Freehold Filt 1 EUV-34 62. 200 72181 38. Spare Lane, Paulton Bristol Balk Na Someret 55370A 73150S Freehold Filt 1 EUV-34 62.300 72283 31. Layoring Drive, Bishops Cleve Glocacettrahine Texkesbury GLS 281 G8832176 Freehold Hoose 2 EUV-34 67.300 72265 G. Layoring Drive, Bishops Cleve Glocacettrahine Texkesbury GLS 281 G8832176 Freehold Hoose 2 EUV-34 67.300 72267 R. Layoring Drive, Bishops Cleve Glocacettrahine Texkesbury GLS 281 G8832176 Freehold Hoose 2 EUV-34 67.300 72267 R. Layoring Drive, Bishops Cleve Glocacettrahine Texkesbury GLS 2814 G8832176 Freehold Hoose 2 EUV-34 EUV-34 <td></td> | | | | | | | | | | | | |
| 213135, Paper Lane, PaulonBritolBritolBritolBitolSigs 7AASigs 7AASigs 7AAFreeholdFreeholdFileCUU <th< td=""><td></td><td></td><td></td><td></td><td></td><td></td><td></td><td></td><td></td><td></td><td></td><td></td></th<> | | | | | | | | | | | | |
| 7226237, Paper, Lane, PautonBitslotBitslotBitslow6153FreeholdFatx1EUV-M6132.077226331, Japving Drive, Bishops CleaveGloucetershireTowkesburyGLS 2HEGRS 2176FreeholdHouse4EUV-M472.397226551, Japving Drive, Bishops CleaveGloucetershireTowkesburyGLS 2HEGRS 2176FreeholdHouse2EUV-M472.547226781, Japving Drive, Bishops CleaveGloucetershireTowkesburyGLS 2HEGRS 2176FreeholdHouse2EUV-M472.547226891, Japving Drive, Bishops CleaveGloucetershireTowkesburyGLS 2HEGRS 2176FreeholdHouse2EUV-M475.007227091, Lapwing Drive, Bishops CleaveGloucetershireTowkesburyGLS 2HEGRS 2176FreeholdHouse3EUV-M475.977227191, Lapwing Drive, Bishops CleaveGloucetershireTowkesburyGLS 2HEGRS 2176FreeholdHouse3EUV-M475.977227291, Lapwing Drive, Bishops CleaveGloucetershireTowkesburyGLS 2HEGRS 2176FreeholdHouse3EUV-M475.977227491, Lapwing Drive, Bishops CleaveGloucetershireTowkesburyGLS 2HEGRS 2176FreeholdHouse4EUV-M475.977227491, Lapwing Drive, Bishops CleaveGloucetershireTowkesburyGLS 2HEGRS 2176FreeholdHouse4 | | | | | | | | | | | | |
| 122645. Lapwing Drive, Bishops CleveGioucettershireTewkebury6LS 2HE6R832176FreeholdHouse5EUV:54EUX:54103,739722656. Lapwing Drive, Bishops CleveGioucettershireTewkebury6LS 2HE6R832176FreeholdHouse2EUV:54675,300722667. Lapwing Drive, Bishops CleveGioucettershireTewkebury6LS 2HE6R832176FreeholdHouse2EUV:54675,300722678. Lapwing Drive, Bishops CleveGioucettershireTewkebury6LS 2HE6R832176FreeholdHouse4EUV:54675,300722689. Lapwing Drive, Bishops CleveGioucettershireTewkebury6LS 2HE6R832176FreeholdHouse4EUV:54678,3007227011. Lapwing Drive, Bishops CleveGioucettershireTewkebury6LS 2HE6R832176FreeholdHouse4EUV:54673,5007227112. Lapwing Drive, Bishops CleveGioucettershireTewkebury6LS 2HE6R832176FreeholdHouse4EUV:54673,5007227213. Lapwing Drive, Bishops CleveGioucettershireTewkebury6LS 2HE6R832176FreeholdHouse4EUV:54673,5007227313. Lapwing Drive, Bishops CleveGioucettershireTewkebury6LS 2HE6R832176FreeholdHouse4EUV:54673,5007227413. Lapwing Drive, Bishops CleveGioucettershireTewkebury6LS 2HE6R832176 | | | | | | | | | - | | | |
| 122645. Lapwing Drive, Bishops ClevenGloucettershireTeweksbary6.52 BHC6. R832176FreeholdHouse46.016.028.173722667. Lapwing Drive, Bishops ClevenGloucettershireTeweksbary6.52 BHC6. R832176FreeholdHouse2EUX 915.733722678. Lapwing Drive, Bishops ClevenGloucettershireTeweksbary6.52 BHC6. R832176FreeholdHouse2EUX 916.733722689. Lapwing Drive, Bishops ClevenGloucettershireTeweksbary6.52 BHC6. R832176FreeholdHouse3EUX 916.7337227011. Lapwing Drive, Bishops ClevenGloucettershireTeweksbary6.52 BHC6. R832176FreeholdHouse3EUX 916.7337227112. Lapwing Drive, Bishops ClevenGloucettershireTeweksbary6.52 BHC6. R832176FreeholdHouse3EUX 917.9317227213. Lapwing Drive, Bishops ClevenGloucettershireTeweksbary6.52 BHC6. R832176FreeholdHouse3EUX 917.9317227313. Lapwing Drive, Bishops ClevenGloucettershireTeweksbary6.52 BHC6. R832176FreeholdHouse4EUX 917.9317227413. Lapwing Drive, Bishops ClevenGloucettershireTeweksbary6.52 BHC6. R832176FreeholdHouse4EUX 917.9317227513. Lapwing Drive, Bishops ClevenGloucettershireTeweksbary< | | | | | | | | | | | | |
| 12265 6, Lagwing Drive, Biology Clevee Gloucestershire Teweksbury Glo 28 HE GR382176 Freehold House 2 EUV-54 F51,000 72266 A, Lagwing Drive, Biology Clevee Gloucestershire Teweksbury Glo 28 HE GR382176 Freehold House 2 EUV-54 F51,000 72268 D, Lagwing Drive, Biology Clevee Gloucestershire Teweksbury Glo 28 HE GR382176 Freehold House 4 EUV-54 E51,000 72270 D, Lagwing Drive, Biology Clevee Gloucestershire Teweksbury Glo 28 HE GR382176 Freehold House 4 EUV-54 E52,394 72271 D, Lagwing Drive, Biology Clevee Gloucestershire Teweksbury Glo 28 HE GR382176 Freehold House 4 EUV-54 E52,394 72271 J, Lagwing Drive, Biology Clevee Gloucestershire Teweksbury Glo 28 HE GR382176 Freehold House 2 EUV-54 E52,394 72271 J, Lagwing Drive, Biology Clevee Gloucestershire Teweksbury Glo 28 HE GR382176 Freehold House | | | | | | | | | | | | |
| 12266 7, Laywing Drive, Bishops Clever Glouestershire Tewkesbury GLS 28HE GR32176 Freehold House 2 EUV-SH E51,000 72267 SLapwing Drive, Bishops Clever Glouestershire Tewkesbury GLS 28HE GR32176 Freehold House 2 EUV-SH E51,000 72268 SLapwing Drive, Bishops Clever Glouestershire Tewkesbury GLS 28HE GR32176 Freehold House 4 EUV-SH E52,89H 72270 11, Lapwing Drive, Bishops Clever Glouestershire Tewkesbury GLS 28HE GR32176 Freehold House 4 EUV-SH E52,89H 72271 12, Lapwing Drive, Bishops Clever Glouestershire Tewkesbury GLS 28HE GR32176 Freehold House 4 EUV-SH E71,991 72274 13, Lapwing Drive, Bishops Clever Glouestershire Tewkesbury GLS 28HE GR32176 Freehold House 4 EUV-SH E71,991 72274 15, Lapwing Drive, Bishops Clever Glouestershire Tewkesbury GLS 28HE GR32176 Freehold House 4 | | | | | | | | | - | | | |
| 12278. Lapwing Drive, Bishops CleveGlouestershineTewkesburyGLS 28HEGR382176FreeholdHouse2EUV-SH675,3587226810. Lapwing Drive, Bishops CleveGlouestershineTewkesburyGLS 28HEGR382176FreeholdHouse4EUV-SH697,3997227011. Lapwing Drive, Bishops CleveGlouestershineTewkesburyGLS 28HEGR382176FreeholdHouse4EUV-SH655,007227112. Lapwing Drive, Bishops CleveGlouestershineTewkesburyGLS 28HEGR382176FreeholdHouse4EUV-SH655,007227213. Lapwing Drive, Bishops CleveGlouestershineTewkesburyGLS 28HEGR382176FreeholdHouse4EUV-SH657,5387227314. Lapwing Drive, Bishops CleveGlouestershineTewkesburyGLS 28HEGR382176FreeholdHouse4EUV-SH657,5387227515. Lapwing Drive, Bishops CleveGlouestershineTewkesburyGLS 28HEGR382176FreeholdHouse4EUV-SH677,5387227516. Lapwing Drive, Bishops CleveGlouestershineTewkesburyGLS 28HEGR382176FreeholdHouse4EUV-SH677,5387227413. Lapwing Drive, Bishops CleveGlouestershineTewkesburyGLS 28HEGR382176FreeholdHouse4EUV-SH677,5387227514. Lapwing Drive, Bishops CleveGlouestershineTewkesburyGLS 28HEGR382176 <td></td> | | | | | | | | | | | | |
| 1228 9.1apwing Drive, Bishops Cleave Gloucestershire Tewkesbury GL52 BHE GR82176 Freehold House 2 EUV-SH FS7.399 72269 10.1apwing Drive, Bishops Cleave Gloucestershire Tewkesbury GL52 BHE GR82176 Freehold House 3 EUV-SH FS7.399 72271 11.1 Lapwing Drive, Bishops Cleave Gloucestershire Tewkesbury GL52 BHE GR82176 Freehold House 3 EUV-SH FS7.399 72272 13.1 Lapwing Drive, Bishops Cleave Gloucestershire Tewkesbury GL52 BHE GR82176 Freehold House 3 EUV-SH E97.399 72274 13.1 Lapwing Drive, Bishops Cleave Gloucestershire Tewkesbury GL52 BHE GR82176 Freehold House 2 EUV-SH E97.393 72275 16.1 Lapwing Drive, Bishops Cleave Gloucestershire Tewkesbury GL52 BHE GR82176 Freehold House 2 EUV-SH E77.379 72276 16.1 Lapwing Drive, Bishops Cleave Gloucestershire Tewkesbury GL52 BHE GR82176 Freehold House | | | | | | | | | | | | |
| 12.26910. Lapwing Drive, Bishops CleaveGloucestershireTewkesburyGLS 28 HEGR882176FreeholdHouse4EUV-SHF72797227112. Lapwing Drive, Bishops CleaveGloucestershireTewkesburyGLS 28 HEGR882176FreeholdHouse3EUV-SH6573.997227213. Lapwing Drive, Bishops CleaveGloucestershireTewkesburyGLS 28 HEGR882176FreeholdHouse3EUV-SH679.1997227314. Lapwing Drive, Bishops CleaveGloucestershireTewkesburyGLS 28 HEGR82176FreeholdHouse3EUV-SH679.1997227415. Lapwing Drive, Bishops CleaveGloucestershireTewkesburyGLS 28 HEGR82176FreeholdHouse3EUV-SH679.1937227516. Lapwing Drive, Bishops CleaveGloucestershireTewkesburyGLS 28 HEGR82176FreeholdHouse4EUV-SH677.3087227720. Lapwing Drive, Bishops CleaveGloucestershireTewkesburyGLS 28 HEGR82176FreeholdHouse4EUV-SH677.4087227720. Lapwing Drive, Bishops CleaveGloucestershireTewkesburyGLS 28 HEGR82176FreeholdHouse4EUV-SH677.4087227720. Lapwing Drive, Bishops CleaveGloucestershireTewkesburyGLS 28 HEGR82176FreeholdHouse4EUV-SH677.4087227823. Rainforest Walk, BrachenellBerchalineBracheell ForestRG12 | | | | | | | | | | | | |
| 11. Lapwing Drive, Bishops CleeveGloucestershireTewkesburyGLS 2MEGR382176FreeholdHouse3EUV-SME68,5007227112, Lapwing Drive, Bishops CleeveGloucestershireTewkesburyGLS 2MEGR382176FreeholdHouse3EUV-SME59,1397227313, Lapwing Drive, Bishops CleeveGloucestershireTewkesburyGLS 2MEGR382176FreeholdHouse3EUV-SME50,1397227413, Lapwing Drive, Bishops CleeveGloucestershireTewkesburyGLS 2MEGR382176FreeholdHouse2EUV-SME77,3087227516, Lapwing Drive, Bishops CleeveGloucestershireTewkesburyGLS 2MEGR382176FreeholdHouse5EUV-SME73,3087227618, Lapwing Drive, Bishops CleeveGloucestershireTewkesburyGLS 2MEGR382176FreeholdHouse5EUV-SME73,3087227720, Lapwing Drive, Bishops CleeveGloucestershireTewkesburyGLS 2MEGR382176FreeholdHouse5EUV-SME13,7087230123, Rainforest Walk, BracknellBerkshireBracknell ForestRG12 768BK457130FreeholdFlat2MV-TE12,308E179,4077230425, Rainforest Walk, BracknellBerkshireBracknell ForestRG12 768BK457130FreeholdFlat2MV-TE12,361E163,9847230527, Rainforest Walk, BracknellBerkshireBracknell ForestRG12 76 | | | | | | | | | | | | |
| 7227112, Lapwing Drive, Bishops CleeveGloucestershireTewkesburyGLS 28 HEGR382176FreeholdHouse4U.V.SHEUV-SHE97,3997227314, Lapwing Drive, Bishops CleeveGloucestershireTewkesburyGLS 28 HEGR382176FreeholdHouse3U.V.SHE71,5917227415, Lapwing Drive, Bishops CleeveGloucestershireTewkesburyGLS 28 HEGR382176FreeholdHouse4U.V.SHE72,5817227516, Lapwing Drive, Bishops CleeveGloucestershireTewkesburyGLS 28 HEGR382176FreeholdHouse4EUV-SHE77,4037227618, Lapwing Drive, Bishops CleeveGloucestershireTewkesburyGLS 28 HEGR382176FreeholdHouse4EUV-SHE77,4037227720, Lapwing Drive, Bishops CleeveGloucestershireTewkesburyGLS 28 HEGR382176FreeholdHouse4EUV-SHE77,4037220123, Rainforst Walk, BrachnellBerkshireBerkshireBrachell ForestRG12 7G8BK457130FreeholdFlat2MV-TE12,130E13,5947230426, Rainforst Walk, BrachnellBerkshireBrachell ForestRG12 7G8BK457130FreeholdFlat2MV-TE12,130E16,5947230527, Rainforst Walk, BrachnellBerkshireBrachell ForestRG12 7G8BK457130FreeholdFlat2MV-TE12,130E16,5947230627, Rainforst Walk, Brachne | | | | | | | | | | | | |
| 7227213 Lapwing Drive, Bishops CleeveGloucestershireTewkesburyGLS 2HEGR382176FreeholdHouse3EUV-SHE90.1397227314 Lapwing Drive, Bishops CleeveGloucestershireTewkesburyGLS 2HEGR382176FreeholdHous2EUV-SHE71.5917227415, Lapwing Drive, Bishops CleeveGloucestershireTewkesburyGLS 2HEGR382176FreeholdHouse2EUV-SHE75.5857227516, Lapwing Drive, Bishops CleeveGloucestershireTewkesburyGLS 2HEGR382176FreeholdHouse2EUV-SHE77.5987227618, Lapwing Drive, Bishops CleeveGloucestershireTewkesburyGLS 2HEGR382176FreeholdHouse5EUV-SHE73.9987220720, Lapwing Drive, Bishops CleeveGloucestershireTewkesburyGLS 2HEGR382176FreeholdHouse5EUV-SHE73.9987220423, Rainforest Walk, BracknellBerkshireBracknell ForestRG12 7G8BK457130FreeholdFlat2MV-TE12.806E179.4977230425, Rainforest Walk, BracknellBerkshireBracknell ForestRG12 7G8BK457130FreeholdFlat2MV-TE13.306E163.9847230527, Rainforest Walk, BracknellBerkshireBracknell ForestRG12 7G8BK457130FreeholdFlat2MV-TE13.306E163.9847230729, Rainforest Walk, BracknellBerkshireBracknell | | | | | | | | | | | | |
| 7227314, Lapwing Drive, Bishops CleeveGloucestershireTewkesburyGLS2 8HEGR382176FreeholdFlat2EUV-SHF72,5917227415, Lapwing Drive, Bishops CleeveGloucestershireTewkesburyGLS2 8HEGR382176FreeholdHouse3EUV-SH£77,5917227515, Lapwing Drive, Bishops CleeveGloucestershireTewkesburyGLS2 8HEGR382176FreeholdHouse4EUV-SH£77,3787227618, Lapwing Drive, Bishops CleeveGloucestershireTewkesburyGLS2 8HEGR382176FreeholdHouse4EUV-SH£103,1007220123, Rainforest Walk, BracknellBerkshireBracknell ForestRG12 7G8BK457130FreeholdFlat3MV-T£128,006£113,0987230325, Rainforest Walk, BracknellBerkshireBracknell ForestRG12 7G8BK457130FreeholdFlat3MV-T£128,006£133,9847230426, Rainforest Walk, BracknellBerkshireBracknell ForestRG12 7G8BK457130FreeholdFlat1MV-T£101,133£136,6517230527, Rainforest Walk, BracknellBerkshireBracknell ForestRG12 7G8BK457130FreeholdFlat2MV-T£123,816£103,9847230627, Rainforest Walk, BracknellBerkshireBracknell ForestRG12 7G8BK457130FreeholdFlat1MV-T£13,816£103,9847230627, Rainforest Walk, Bracknell< | | | | | | | | | | | | |
| 7227415, Lapwing Drive, Bishops CleeveGloucestershineTewkesburyGL52 BHEGR382176FreeholdHouse3EUV-SHé90, 1397227516, Lapwing Drive, Bishops CleeveGloucestershineTewkesburyGL52 BHEGR382176FreeholdHouse2EUV-SHF77, 3587227620, Lapwing Drive, Bishops CleeveGloucestershineTewkesburyGL52 BHEGR382176FreeholdHouse5EUV-SHF77, 3587227720, Lapwing Drive, Bishops CleeveGloucestershineTewkesburyGL52 BHEGR382176FreeholdHouse5EUV-SHF173, 9987230223, Rainforest Walk, BracknellBerkshineBracknell ForestRG12 7G8RK457130FreeholdFlat2MV-TE128, 1053E179, 4477230325, Rainforest Walk, BracknellBerkshineBracknell ForestRG12 7G8RK457130FreeholdFlat2MV-TE123, 261E139, 8437230426, Rainforest Walk, BracknellBerkshineBracknell ForestRG12 7G8RK457130FreeholdFlat2MV-TE121, 361E139, 8447230527, Rainforest Walk, BracknellBerkshineBracknell ForestRG12 7G8RK457130FreeholdFlat2MV-TE121, 361E139, 8447230628, Rainforest Walk, BracknellBerkshineBracknell ForestRG12 7G8RK457130FreeholdFlat2MV-TE121, 361E139, 8447230729, Rainforest | | | | | | | | | | | | |
| 16, Lapwing Drive, Bishops Cleeve Gloucestershire Tewkesbury GLS 28HE GR382176 Freehold House 2 EUV-SH £77,358 72276 18, Lapwing Drive, Bishops Cleeve Gloucestershire Tewkesbury GLS 28HE GR382176 Freehold House 4 EUV-SH £97,403 72277 20, Lapwing Drive, Bishops Cleeve Gloucestershire Tewkesbury GLS 28HE GR382176 Freehold House 4 EUV-SH £103,710 72301 23, Rainforest Walk, Bracknell Berkshire Bracknell Forest RG12 7G8 BK457130 Freehold Flat 2 MV-T £128,106 £179,093 72303 25, Rainforest Walk, Bracknell Berkshire Bracknell Forest RG12 7G8 BK457130 Freehold Flat 1 MV-T £128,106 £128,06 £129,069 72304 26, Rainforest Walk, Bracknell Berkshire Bracknell Forest RG12 7G8 BK457130 Freehold Flat 1 MV-T £121,361 £163,084 72305 27, Rainforest Walk, Bracknell Berkshire Bracknell Forest RG12 7G8 B | | | | | | | | | | | | |
| 7227618, Lapwing Drive, Bishops CleeveGloucestershireTewkesburyGL52 8HEGR382176FreeholdHouse4EUV-SHF97,4037227720, Lapwing Drive, Bishops CleeveGloucestershireTewkesburyGL52 8HEGR382176FreeholdHouse5EUV-SH£103,7107230123, Rainforest Walk, BracknellBerkshireBerkshireRG12 7G8BK457130FreeholdFlat3MV-T£141,582£191,3067230325, Rainforest Walk, BracknellBerkshireBracknell ForestRG12 7G8BK457130FreeholdFlat2MV-T£132,805£179,4477230426, Rainforest Walk, BracknellBerkshireBracknell ForestRG12 7G8BK457130FreeholdFlat2MV-T£132,805£179,4477230527, Rainforest Walk, BracknellBerkshireBracknell ForestRG12 7G8BK457130FreeholdFlat2MV-T£121,361£163,9847230628, Rainforest Walk, BracknellBerkshireBracknell ForestRG12 7G8BK457130FreeholdFlat2MV-T£121,361£163,9847230729, Rainforest Walk, BracknellBerkshireBracknell ForestRG12 7G8BK457130FreeholdFlat2MV-T£121,361£163,9847230729, Rainforest Walk, BracknellBerkshireBracknell ForestRG12 7G8BK457130FreeholdHouse4MV-T£121,361£163,9847230830, Rainfor | | | | | | | | | | | | |
| 7227720, Lapwing Drive, Bishops CleeveGloucestershireTewkesburyGL52 8HEGR382176FreeholdHouse5EUV-SH£103,7107230123, Rainforest Walk, BracknellBerkshireBracknell ForestRG12 7GBBK457130FreeholdFlat2MV-T£124,106£179,0987230224, Rainforest Walk, BracknellBerkshireBracknell ForestRG12 7GBBK457130FreeholdFlat2MV-T£132,050£179,0987230325, Rainforest Walk, BracknellBerkshireBracknell ForestRG12 7GBBK457130FreeholdFlat1MV-T£132,050£179,4777230426, Rainforest Walk, BracknellBerkshireBracknell ForestRG12 7GBBK457130FreeholdFlat1MV-T£101,133£136,6517230527, Rainforest Walk, BracknellBerkshireBracknell ForestRG12 7GBBK457130FreeholdFlat2MV-T£121,361£163,9847230628, Rainforest Walk, BracknellBerkshireBracknell ForestRG12 7GBBK457130FreeholdFlat2MV-T£121,361£163,9847230729, Rainforest Walk, BracknellBerkshireBracknell ForestRG12 7GBBK457130FreeholdFlat2MV-T£121,361£163,9847230830, Rainforest Walk, BracknellBerkshireBracknell ForestRG12 7GBBK457130FreeholdFlat2MV-T£122,361£131,984 <tr<tr>7237</tr<tr> | | | | | | | | | | | | |
| 7230224, Rainforest Walk, BracknellBerkshireBracknell ForestRG12 7GBBK457130FreeholdFlat3MV-Tf141,582f191,3067230325, Rainforest Walk, BracknellBerkshireBracknell ForestRG12 7GBBK457130FreeholdFlat2MV-Tf132,805f179,4477230426, Rainforest Walk, BracknellBerkshireBracknell ForestRG12 7GBBK457130FreeholdFlat1MV-Tf131,60517230527, Rainforest Walk, BracknellBerkshireBracknell ForestRG12 7GBBK457130FreeholdFlat2MV-Tf121,361f163,9847230628, Rainforest Walk, BracknellBerkshireBracknell ForestRG12 7GBBK457130FreeholdFlat1MV-Tf97,387f131,5907230729, Rainforest Walk, BracknellBerkshireBracknell ForestRG12 7GBBK457130FreeholdFlat1MV-Tf97,387f131,5907230830, Rainforest Walk, BracknellBerkshireBracknell ForestRG12 7GBBK457130FreeholdFlat2MV-Tf82,881f141,4127230729, Rainforest Walk, BracknellBerkshireBracknell ForestRG12 7GBBK457130FreeholdFlat2MV-Tf82,881f141,413f141,412f141,412f141,412f141,412f141,412f141,413f141,413f141,413f141,413f141,413f141,413f141,413f141,413f141,413f141,413 | 72277 | | | | | GR382176 | | House | 5 | EUV-SH | | |
| 7230325, Rainforest Walk, BracknellBerkshireBracknell ForestRG12 7GBBK457130FreeholdFlat2MV-Tf132,805f179,4747230426, Rainforest Walk, BracknellBerkshireBracknell ForestRG12 7GBBK457130FreeholdFlat1MV-Tf101,133f136,6517230527, Rainforest Walk, BracknellBerkshireBracknell ForestRG12 7GBBK457130FreeholdFlat2MV-Tf121,361f163,9847230628, Rainforest Walk, BracknellBerkshireBracknell ForestRG12 7GBBK457130FreeholdFlat2MV-Tf213,61f163,9847230729, Rainforest Walk, BracknellBerkshireBracknell ForestRG12 7GBBK457130FreeholdFlat1MV-Tf97,387f131,5907230830, Rainforest Walk, BracknellBerkshireBracknell ForestRG12 7GBBK457130FreeholdFlat2MV-Tf28,816f147,4167237410, Purton Close, HardwickeGloucestershireCtoswoldG17 5WBGR4850102FreeholdHouse3EUV-SHf28,816f141,4167249910, Purton Close, HardwickeGloucestershireStroudG12 485GR385009FreeholdHouse3EUV-SHf48,500F141,517,400F144,517,400F144,517,400F144,517,400F144,517,400F144,517,400F144,517,400F144,517,400F144,517,400F144,517,400F144,517,400F144,517,400F144,517 | 72301 | 23, Rainforest Walk, Bracknell | Berkshire | Bracknell Forest | RG12 7GB | BK457130 | Freehold | Flat | 2 | MV-T | £128,106 | £173,098 |
| 7230426, Rainforest Walk, BracknellBerkshireBracknell ForestRG12 7GBBK457130FreeholdFlat1MV-Tf101,133f136,6517230527, Rainforest Walk, BracknellBerkshireBracknell ForestRG12 7GBBK457130FreeholdFlat2MV-Tf121,361f163,9847230628, Rainforest Walk, BracknellBerkshireBracknell ForestRG12 7GBBK457130FreeholdFlat2MV-Tf121,361f163,9847230729, Rainforest Walk, BracknellBerkshireBracknell ForestRG12 7GBBK457130FreeholdFlat1MV-Tf121,361f163,9847230830, Rainforest Walk, BracknellBerkshireBracknell ForestRG12 7GBBK457130FreeholdFlat2MV-Tf121,361f163,9847230830, Rainforest Walk, BracknellBerkshireBracknell ForestRG12 7GBBK457130FreeholdFlat2MV-Tf121,361f163,9847230830, Rainforest Walk, BracknellBerkshireBracknell ForestRG12 7GBBK457130FreeholdFlat2MV-Tf121,361f141,4657230830, Rainforest Walk, BracknellBerkshireBracknell ForestRG12 7GBBK457130FreeholdHouse3EUV-SHf852,15f181,5937230910, Purton Close, HardwickeGloucestershireStroudGL2 4BSGR385009FreeholdHouse3EUV-SHf554,007249912, | 72302 | 24, Rainforest Walk, Bracknell | Berkshire | Bracknell Forest | RG12 7GB | BK457130 | Freehold | Flat | 3 | MV-T | £141,582 | £191,306 |
| 7230527, Rainforest Walk, BracknellBerkshireBracknell ForestRG12 7GBBK457130FreeholdFlat2MV-Tf121,361f163,9847230628, Rainforest Walk, BracknellBerkshireBracknell ForestRG12 7GBBK457130FreeholdFlat2MV-Tf121,361f163,9847230729, Rainforest Walk, BracknellBerkshireBracknell ForestRG12 7GBBK457130FreeholdFlat1MV-Tf121,361f163,9847230830, Rainforest Walk, BracknellBerkshireBracknell ForestRG12 7GBBK457130FreeholdFlat1MV-Tf128,81f174,1467230722, Nightingale Way, South CerneyGloucestershireCotswoldGL7 5WBGR409102FreeholdHouse4MV-Tf88,263f174,1467249710, Purton Close, HardwickeGloucestershireStroudGL2 4BSGR385009FreeholdHouse3EUV-SHf48,5007249811, Purton Close, HardwickeGloucestershireStroudGL2 4BSGR385009FreeholdHouse3EUV-SHf48,5007249913, Purton Close, HardwickeGloucestershireStroudGL2 4BSGR385009FreeholdHouse3EUV-SHf58,4007250013, Purton Close, HardwickeGloucestershireStroudGL2 4BSGR385009FreeholdHouse3EUV-SHf58,400725122, Cullis Close, HardwickeGloucestershireStroudG | 72303 | 25, Rainforest Walk, Bracknell | Berkshire | Bracknell Forest | RG12 7GB | BK457130 | Freehold | Flat | 2 | MV-T | £132,805 | £179,447 |
| 7230628, Rainforest Walk, BracknellBerkshireBracknell ForestRG12 7GBBK457130FreeholdFlat2MV-Tf121,361f163,9847230729, Rainforest Walk, BracknellBerkshireBracknell ForestRG12 7GBBK457130FreeholdFlat1MV-Tf97,387f131,5907230830, Rainforest Walk, BracknellBerkshireBracknell ForestRG12 7GBBK457130FreeholdFlat2MV-Tf97,387f131,5907237322, Nightingale Way, South CerneyGloucestershireCotswoldGL7 7B8GR495102FreeholdHouse4MV-Tf82,881f174,1407249710, Purton Close, HardwickeGloucestershireStroudGL2 485GR385009FreeholdHouse3EUV-SHf48,5007249811, Purton Close, HardwickeGloucestershireStroudGL2 485GR385009FreeholdHouse3EUV-SHf48,5007249912, Purton Close, HardwickeGloucestershireStroudGL2 485GR385009FreeholdHouse3EUV-SHf48,5007250013, Purton Close, HardwickeGloucestershireStroudGL2 485GR385009FreeholdHouse3EUV-SHf57,400725022, Cullis Close, HardwickeGloucestershireStroudGL2 485GR385009FreeholdHouse3EUV-SHf57,4007250213, Purton Close, HardwickeGloucestershireStroudGL2 485GR38509 </td <td>72304</td> <td>26, Rainforest Walk, Bracknell</td> <td>Berkshire</td> <td>Bracknell Forest</td> <td>RG12 7GB</td> <td>BK457130</td> <td>Freehold</td> <td>Flat</td> <td>1</td> <td>MV-T</td> <td>£101,133</td> <td>£136,651</td> | 72304 | 26, Rainforest Walk, Bracknell | Berkshire | Bracknell Forest | RG12 7GB | BK457130 | Freehold | Flat | 1 | MV-T | £101,133 | £136,651 |
| 7230729, Rainforest Walk, BracknellBerkshireBracknell ForestRG12 7G8BK457130FreeholdFlat1MV-T£97,387£131,5907230830, Rainforest Walk, BracknellBerkshireBracknell ForestRG12 7G8BK457130FreeholdFlat2MV-T£97,387£131,5907237332, Nightingale Way, South CerneyGloucestershireCotswoldGL7 5W8GR490102FreeholdHouse3EUV-SH£85,215£141,6907249710, Purton Close, HardwickeGloucestershireStroudGL2 4BSGR385009FreeholdHouse3EUV-SH£48,500F74497249912, Purton Close, HardwickeGloucestershireStroudGL2 4BSGR385009FreeholdHouse3EUV-SH£48,500F74497250013, Purton Close, HardwickeGloucestershireStroudGL2 4BSGR385009FreeholdHouse3EUV-SH£48,500F74407250013, Purton Close, HardwickeGloucestershireStroudGL2 4BSGR385009FreeholdHouse3EUV-SH£59,400F74407250013, Purton Close, HardwickeGloucestershireStroudGL2 4BSGR38509FreeholdHouse3EUV-SH£59,400F7440725022, Cullis Close, HardwickeGloucestershireStroudGL2 4BSGR38509FreeholdHouse3EUV-SH£59,400F7440725122, Cullis Close, HardwickeGlou | 72305 | 27, Rainforest Walk, Bracknell | Berkshire | Bracknell Forest | RG12 7GB | BK457130 | Freehold | Flat | 2 | MV-T | £121,361 | £163,984 |
| 7230830, Rainforest Walk, BracknellBerkshireBerkshireBracknell ForestRG12 7GBBK457130FreeholdFlat2MV-Tf128,881f174,1667237322, Nightingale Way, South CerneyGloucestershireCotswoldGL7 5WBGR409102FreeholdHouse4MV-Tf85,215f181,6937249710, Purton Close, HardwickeGloucestershireStroudGL2 4BSGR385009FreeholdHouse3EUV-SHf58,8007249811, Purton Close, HardwickeGloucestershireStroudGL2 4BSGR385009FreeholdHouse3EUV-SHf48,5007249912, Purton Close, HardwickeGloucestershireStroudGL2 4BSGR385009FreeholdHouse3EUV-SHf48,5007250013, Purton Close, HardwickeGloucestershireStroudGL2 4BSGR385009FreeholdHouse3EUV-SHf57,4007250013, Purton Close, HardwickeGloucestershireStroudGL2 4BSGR385009FreeholdHouse3EUV-SHf57,400725022, Cullis Close, HardwickeGloucestershireStroudGL2 4BSGR38509FreeholdHouse3EUV-SHf57,400725122, Cullis Close, HardwickeGloucestershireStroudGL2 4BSGR395189FreeholdHouse1EUV-SHf65,456 | 72306 | 28, Rainforest Walk, Bracknell | Berkshire | Bracknell Forest | RG12 7GB | BK457130 | Freehold | Flat | 2 | MV-T | £121,361 | £163,984 |
| 7237322, Nightingale Way, South CerneyGloucestershireCotswoldGL7 5WBGR409102FreeholdHouse4MV-T£85,215£181,6937249710, Purton Close, HardwickeGloucestershireStroudGL2 48SGR385009FreeholdHouse3EUV-SH£58,8007249811, Purton Close, HardwickeGloucestershireStroudGL2 48SGR385009FreeholdHouse3EUV-SH£48,5007249912, Purton Close, HardwickeGloucestershireStroudGL2 48SGR385009FreeholdHouse3EUV-SH£57,4007250013, Purton Close, HardwickeGloucestershireStroudGL2 48SGR385009FreeholdHouse3EUV-SH£57,4007250013, Purton Close, HardwickeGloucestershireStroudGL2 48CGR385009FreeholdHouse3EUV-SH£57,400725122, Cullis Close, HardwickeGloucestershireStroudGL2 48CGR35189FreeholdHouse3EUV-SH£57,400 | 72307 | 29, Rainforest Walk, Bracknell | Berkshire | Bracknell Forest | RG12 7GB | BK457130 | Freehold | Flat | 1 | MV-T | £97,387 | £131,590 |
| 7249710, Purton Close, HardwickeGloucestershireStroudGL2 4BSGR385009FreeholdHouse3EUV-SH£58,8007249811, Purton Close, HardwickeGloucestershireStroudGL2 4BSGR385009FreeholdHouse3EUV-SH£48,5007249912, Purton Close, HardwickeGloucestershireStroudGL2 4BSGR385009FreeholdHouse3EUV-SH£48,5007250013, Purton Close, HardwickeGloucestershireStroudGL2 4BSGR385009FreeholdHouse3EUV-SH£57,4007250013, Purton Close, HardwickeGloucestershireStroudGL2 4BSGR385189FreeholdHouse3EUV-SH£59,700725122, Cullis Close, HardwickeGloucestershireStroudGL2 4BQGR395189FreeholdFlat1EUV-SH£65,456 | | 30, Rainforest Walk, Bracknell | Berkshire | Bracknell Forest | | | | Flat | 2 | | | £174,146 |
| 7249811, Purton Close, HardwickeGloucestershireStroudGL2 4BSGR385009FreeholdHouse3EUV-SH£48,5007249912, Purton Close, HardwickeGloucestershireStroudGL2 4BSGR385009FreeholdHouse3EUV-SH£57,4007250013, Purton Close, HardwickeGloucestershireStroudGL2 4BSGR385009FreeholdHouse3EUV-SH£59,700725122, Cullis Close, HardwickeGloucestershireStroudGL2 4BQGR395189FreeholdFlat1EUV-SH£65,456 | | 22, Nightingale Way, South Cerney | Gloucestershire | Cotswold | | | | House | 4 | | | £181,693 |
| 7249912, Purton Close, HardwickeGloucestershireStroudGL2 4BSGR385009FreeholdHouse3EUV-SH£57,4007250013, Purton Close, HardwickeGloucestershireStroudGL2 4BSGR385009FreeholdHouse3EUV-SH£59,700725122, Cullis Close, HardwickeGloucestershireStroudGL2 4BQGR395189FreeholdFlat1EUV-SH£65,456 | | 10, Purton Close, Hardwicke | Gloucestershire | Stroud | | | | House | 3 | | | |
| 72500 13, Purton Close, Hardwicke Gloucestershire Stroud GL2 4BS GR385009 Freehold House 3 EUV-SH £59,700 72512 2, Cullis Close, Hardwicke Gloucestershire Stroud GL2 4BQ GR395189 Freehold Flat 1 EUV-SH £65,456 | 72498 | 11, Purton Close, Hardwicke | Gloucestershire | Stroud | GL2 4BS | GR385009 | Freehold | House | 3 | EUV-SH | £48,500 | |
| 72512 2, Cullis Close, Hardwicke Gloucestershire Stroud GL2 4BQ GR395189 Freehold Flat 1 EUV-SH £65,456 | | | | | | | | | | | | |
| | | | | | | | | | | | | |
| 72513 3, Cullis Close, Hardwicke Gloucestershire Stroud GL2 4BQ GR395189 Freehold Flat 2 EUV-SH £78,757 | | | | | | | | | | | | |
| | 72513 | 3, Cullis Close, Hardwicke | Gloucestershire | Stroud | GL2 4BQ | GR395189 | Freehold | Flat | 2 | EUV-SH | £78,757 | |

| Valuer: | JLL |
|--------------------|---------------------------------------|
| Borrower: | Sovereign Housing Association Limited |
| Issuer: | Sovereign Housing Capital Plc |
| Date of Valuation: | 31 October 2019 |

| | | | | | | | | Bedroom | Basis of | | |
|----------------------|---------------------------------|-----------------|-----------------|----------|--------------|------------------------|------------|---------|-----------|----------|----------|
| New ActiveH Asset ID | Address | County | Local Authority | Postcode | Title Number | Freehold or Leasehold? | Asset Type | Numbers | Valuation | EUV-SH | MV-T |
| 72514 | 4, Cullis Close, Hardwicke | Gloucestershire | Stroud | GL2 4BQ | GR395189 | Freehold | Flat | 2 | EUV-SH | £78,757 | |
| 72515 | 5, Cullis Close, Hardwicke | Gloucestershire | Stroud | GL2 4BQ | GR395189 | Freehold | Flat | 1 | EUV-SH | £64,818 | |
| 72516 | 6, Cullis Close, Hardwicke | Gloucestershire | Stroud | GL2 4BQ | GR395189 | Freehold | Flat | 1 | EUV-SH | £65,593 | |
| 72517 | 7, Cullis Close, Hardwicke | Gloucestershire | Stroud | GL2 4BQ | GR395189 | Freehold | Flat | 2 | EUV-SH | £78,757 | |
| 72518 | 8, Cullis Close, Hardwicke | Gloucestershire | Stroud | GL2 4BQ | GR395189 | Freehold | Flat | 1 | EUV-SH | £64,818 | |
| 72519 | 9, Cullis Close, Hardwicke | Gloucestershire | Stroud | GL2 4BQ | GR395189 | Freehold | Flat | 1 | EUV-SH | £66,350 | |
| 72520 | 10, Cullis Close, Hardwicke | Gloucestershire | Stroud | GL2 4BQ | GR395189 | Freehold | Flat | 2 | EUV-SH | £78,757 | |
| 72521 | 11, Cullis Close, Hardwicke | Gloucestershire | Stroud | GL2 4BQ | GR395189 | Freehold | House | 2 | EUV-SH | £50,100 | |
| 72522 | 12, Cullis Close, Hardwicke | Gloucestershire | Stroud | GL2 4BQ | GR395189 | Freehold | House | 2 | EUV-SH | £48,100 | |
| 72523 | 13, Cullis Close, Hardwicke | Gloucestershire | Stroud | GL2 4BQ | GR395189 | Freehold | House | 2 | EUV-SH | £48,100 | |
| 72524 | 14, Cullis Close, Hardwicke | Gloucestershire | Stroud | GL2 4BQ | GR395189 | Freehold | House | 2 | EUV-SH | £49,500 | |
| 72525 | 15, Cullis Close, Hardwicke | Gloucestershire | Stroud | GL2 4BQ | GR395189 | Freehold | House | 3 | EUV-SH | £98,448 | |
| 72526 | 16, Cullis Close, Hardwicke | Gloucestershire | Stroud | GL2 4BQ | GR395189 | Freehold | House | 3 | EUV-SH | £98,448 | |
| 72527 | 17, Cullis Close, Hardwicke | Gloucestershire | Stroud | GL2 4BQ | GR395189 | Freehold | House | 2 | EUV-SH | £49,500 | |
| 72528 | 18, Cullis Close, Hardwicke | Gloucestershire | Stroud | GL2 4BQ | GR395189 | Freehold | House | 2 | EUV-SH | £48,800 | |
| 72529 | 19, Cullis Close, Hardwicke | Gloucestershire | Stroud | GL2 4BQ | GR395189 | Freehold | House | 2 | EUV-SH | £48,100 | |
| 72530 | 20, Cullis Close, Hardwicke | Gloucestershire | Stroud | GL2 4BQ | GR395189 | Freehold | House | 2 | EUV-SH | £45,400 | |
| 72559 | 1, Cuthouse Meadow, Colyton | Devon | East Devon | EX24 6AE | DN641148 | Freehold | House | 2 | EUV-SH | £85,312 | |
| 72560 | 2, Cuthouse Meadow, Colyton | Devon | East Devon | EX24 6AE | DN641148 | Freehold | House | 2 | EUV-SH | £84,726 | |
| 72561 | 3, Cuthouse Meadow, Colyton | Devon | East Devon | EX24 6AE | DN641148 | Freehold | Maisonette | 1 | EUV-SH | £68,304 | |
| 72562 | 4, Cuthouse Meadow, Colyton | Devon | East Devon | EX24 6AE | DN641148 | Freehold | Flat | 1 | EUV-SH | £65,860 | |
| 72563 | 5, Cuthouse Meadow, Colyton | Devon | East Devon | EX24 6AE | DN641148 | Freehold | House | 2 | EUV-SH | £85,313 | |
| 72564 | 6, Cuthouse Meadow, Colyton | Devon | East Devon | EX24 6AE | DN641148 | Freehold | House | 2 | EUV-SH | £85,312 | |
| 72565 | 7, Cuthouse Meadow, Colyton | Devon | East Devon | EX24 6AE | DN641148 | Freehold | House | 2 | EUV-SH | £85,312 | |
| 72566 | 8, Cuthouse Meadow, Colyton | Devon | East Devon | EX24 6AE | DN641148 | Freehold | House | 3 | EUV-SH | £98,448 | |
| 72567 | 9, Cuthouse Meadow, Colyton | Devon | East Devon | EX24 6AE | DN641148 | Freehold | House | 3 | EUV-SH | £98,448 | |
| 72568 | 10, Cuthouse Meadow, Colyton | Devon | East Devon | EX24 6AE | DN641148 | Freehold | House | 3 | EUV-SH | £98,445 | |
| 72569 | 11, Cuthouse Meadow, Colyton | Devon | East Devon | EX24 6AE | DN641148 | Freehold | House | 3 | EUV-SH | £98,448 | |
| 72570 | 12, Cuthouse Meadow, Colyton | Devon | East Devon | EX24 6AE | DN641148 | Freehold | House | 3 | EUV-SH | £105,009 | |
| 72599 | 83, Guan Road, Brockworth | Gloucestershire | Tewkesbury | GL3 4RJ | GR386569 | Freehold | House | 3 | EUV-SH | £81,669 | |
| 72600 | 85, Guan Road, Brockworth | Gloucestershire | Tewkesbury | GL3 4RJ | GR386569 | Freehold | House | 3 | EUV-SH | £80,738 | |
| 72601 | 87, Guan Road, Brockworth | Gloucestershire | Tewkesbury | GL3 4RJ | GR386569 | Freehold | House | 3 | EUV-SH | £81,669 | |
| 72602 | 89, Guan Road, Brockworth | Gloucestershire | Tewkesbury | GL3 4RJ | GR386569 | Freehold | House | 3 | EUV-SH | £80,734 | |
| 72603 | 91, Guan Road, Brockworth | Gloucestershire | Tewkesbury | GL3 4RJ | GR386569 | Freehold | House | 3 | EUV-SH | £81,669 | |
| 72604 | 93, Guan Road, Brockworth | Gloucestershire | Tewkesbury | GL3 4RJ | GR386569 | Freehold | House | 3 | EUV-SH | £80,734 | |
| 72605 | 6, Rodmarton Close, Brockworth | Gloucestershire | Tewkesbury | GL3 4UP | GR386569 | Freehold | Bungalow | 2 | EUV-SH | £66,404 | |
| 72606 | 7, Rodmarton Close, Brockworth | Gloucestershire | Tewkesbury | GL3 4UP | GR386569 | Freehold | Bungalow | 2 | EUV-SH | £71,774 | |
| 72607 | 8, Rodmarton Close, Brockworth | Gloucestershire | Tewkesbury | GL3 4UP | GR386569 | Freehold | Bungalow | 2 | EUV-SH | £71,774 | |
| 72608 | 9, Rodmarton Close, Brockworth | Gloucestershire | Tewkesbury | GL3 4UP | GR386569 | Freehold | Bungalow | 2 | EUV-SH | £71,774 | |
| 72609 | 10, Rodmarton Close, Brockworth | Gloucestershire | Tewkesbury | GL3 4UP | GR386569 | Freehold | Bungalow | 2 | EUV-SH | £71,774 | |
| 72610 | 11, Rodmarton Close, Brockworth | Gloucestershire | Tewkesbury | GL3 4UP | GR386569 | Freehold | Bungalow | 3 | EUV-SH | £77,778 | |
| 72611 | 12, Rodmarton Close, Brockworth | Gloucestershire | Tewkesbury | GL3 4UP | GR386569 | Freehold | Bungalow | 3 | EUV-SH | £77,784 | |
| 72612 | 3, Hidcote Road, Brockworth | Gloucestershire | Tewkesbury | GL3 4UW | GR386569 | Freehold | House | 3 | EUV-SH | £77,784 | |
| 72613 | 5, Hidcote Road, Brockworth | Gloucestershire | Tewkesbury | GL3 4UW | GR386569 | Freehold | House | 3 | EUV-SH | £77,412 | |
| 72614 | 7, Hidcote Road, Brockworth | Gloucestershire | Tewkesbury | GL3 4UW | GR386569 | Freehold | House | 3 | EUV-SH | £77,784 | |
| 72615 | 9, Hidcote Road, Brockworth | Gloucestershire | Tewkesbury | GL3 4UW | GR386569 | Freehold | House | 3 | EUV-SH | £77,784 | |
| 72616 | 11, Hidcote Road, Brockworth | Gloucestershire | Tewkesbury | GL3 4UW | GR386569 | Freehold | House | 3 | EUV-SH | £77,784 | |
| 72617 | 13, Hidcote Road, Brockworth | Gloucestershire | Tewkesbury | GL3 4UW | GR386569 | Freehold | House | 3 | EUV-SH | £77,784 | |
| 72618 | 15, Hidcote Road, Brockworth | Gloucestershire | Tewkesbury | GL3 4UW | GR386569 | Freehold | House | 3 | EUV-SH | £77,784 | |
| 72619 | 17, Hidcote Road, Brockworth | Gloucestershire | Tewkesbury | GL3 4UW | GR386569 | Freehold | House | 2 | EUV-SH | £69,452 | |
| 72620 | 19, Hidcote Road, Brockworth | Gloucestershire | Tewkesbury | GL3 4UW | GR386569 | Freehold | House | 2 | EUV-SH | £69,452 | |
| 72634 | 20, Haden Square, Reading | Berkshire | Reading | RG1 6FA | BK465215 | Freehold | House | 2 | MV-T | £134,374 | £181,567 |
| 72635 | 22, Haden Square, Reading | Berkshire | Reading | RG1 6FA | BK465215 | Freehold | House | 2 | MV-T | £134,374 | £181,567 |
| 72636 | 24, Haden Square, Reading | Berkshire | Reading | RG1 6FA | BK465215 | Freehold | House | 2 | MV-T | £134,374 | £181,567 |
| 72637 | 26, Haden Square, Reading | Berkshire | Reading | RG1 6FA | BK465215 | Freehold | House | 2 | MV-T | £134,374 | £181,567 |
| 72638 | 28, Haden Square, Reading | Berkshire | Reading | RG1 6FA | BK465215 | Freehold | House | 2 | MV-T | £134,374 | £181,567 |
| 72639 | F1, 29 Haden Square, Reading | Berkshire | Reading | RG1 6FE | BK465215 | Freehold | Flat | 2 | EUV-SH | £79,800 | |
| 72640 | F2, 29 Haden Square, Reading | Berkshire | Reading | RG1 6FE | BK465215 | Freehold | Flat | 2 | EUV-SH | £93,600 | |
| | | | · · | | | | | | | - | |

| JLL |
|---------------------------------------|
| Sovereign Housing Association Limited |
| Sovereign Housing Capital Plc |
| 31 October 2019 |
| |

| | | | | | | | | Bedroom | Basis of | | |
|----------------------|------------------------------------|-----------|-----------------|----------------------|----------------------|------------------------|--------------|---------|------------------|--------------------|-----------|
| New ActiveH Asset ID | Address | County | Local Authority | Postcode | Title Number | Freehold or Leasehold? | Asset Type | Numbers | Valuation | EUV-SH | MV-T |
| 72641 | F3, 29 Haden Square, Reading | Berkshire | Reading | RG1 6FE | BK465215 | Freehold | Flat | 2 | EUV-SH | £71,000 | |
| 72642 | F4, 29 Haden Square, Reading | Berkshire | Reading | RG1 6FE | BK465215 | Freehold | Flat | 2 | EUV-SH | £93,600 | |
| 72644 | 31, Haden Square, Reading | Berkshire | Reading | RG1 6FE | BK466494 | Freehold | Flat | 2 | MV-T | £132,807 | £170,786 |
| 72645 | 33, Haden Square, Reading | Berkshire | Reading | RG1 6FE | BK466494 | Freehold | House | 3 | MV-T | £96,205 | £193,806 |
| 72646 | 35, Haden Square, Reading | Berkshire | Reading | RG1 6FE | BK466494 | Freehold | House | 3 | MV-T | £96,205 | £193,806 |
| 72649 | 10, Reservoir Crescent, Reading | Berkshire | Reading | RG1 6FG | BK465216 | Freehold | House | 4 | MV-T | £124,502 | £266,483 |
| 72650 | 11, Reservoir Crescent, Reading | Berkshire | Reading | RG1 6FG | BK465216 | Freehold | House | 4 | MV-T | £124,502 | £266,483 |
| 72651 | 1, Galahad Way, Greenham | Berkshire | West Berkshire | RG19 8FL | BK461294 | Freehold | House | 3 | MV-T | £96,205 | £175,028 |
| 72652 | 2, Galahad Way, Greenham | Berkshire | West Berkshire | RG19 8FL | BK461294 | Freehold | House | 2 | EUV-SH | £101,900 | 217 5,020 |
| 72653 | 3, Galahad Way, Greenham | Berkshire | West Berkshire | RG19 8FL | BK461294 | Freehold | House | 2 | EUV-SH | £98,600 | |
| 72654 | 4, Galahad Way, Greenham | Berkshire | West Berkshire | RG19 8FL | BK461294 | Freehold | House | 2 | MV-T | £83,880 | £152,605 |
| 72655 | 5, Galahad Way, Greenham | Berkshire | West Berkshire | RG19 8FL | BK461294 | Freehold | House | 2 | MV-T | £84,758 | £154,202 |
| 72667 | 1, Bregawn House, Newbury | Berkshire | West Berkshire | RG14 7GL | BK462413 | Leasehold | Flat | 2 | EUV-SH | £95,700 | 1134,202 |
| 72668 | | | | RG14 7GL | BK462413 BK462413 | | | 2 | | | |
| | 2, Bregawn House, Newbury | Berkshire | West Berkshire | | | Leasehold | Flat Flat | 2 | EUV-SH | £95,700 | |
| 72669 | 3, Bregawn House, Newbury | Berkshire | West Berkshire | RG14 7GL | BK462413 | Leasehold | | 2 | EUV-SH | £77,000 | |
| 72670 | 4, Bregawn House, Newbury | Berkshire | West Berkshire | RG14 7GL | BK462413 | Leasehold | Flat | | EUV-SH | £93,600 | |
| 72671 | 5, Bregawn House, Newbury | Berkshire | West Berkshire | RG14 7GL | BK462413 | Leasehold | Flat | 2 | EUV-SH | £93,600 | |
| 72672 | 6, Bregawn House, Newbury | Berkshire | West Berkshire | RG14 7GL | BK462413 | Leasehold | Flat | 2 | EUV-SH | £93,600 | |
| 72673 | 7, Bregawn House, Newbury | Berkshire | West Berkshire | RG14 7GL | BK462413 | Leasehold | Flat | 2 | EUV-SH | £93,600 | |
| 72674 | 8, Bregawn House, Newbury | Berkshire | West Berkshire | RG14 7GL | BK462413 | Leasehold | Flat | 2 | EUV-SH | £95,700 | |
| 72675 | 9, Bregawn House, Newbury | Berkshire | West Berkshire | RG14 7GL | BK462413 | Leasehold | Flat | 2 | EUV-SH | £95,700 | |
| 72676 | 10, Bregawn House, Newbury | Berkshire | West Berkshire | RG14 7GL | BK462413 | Leasehold | Flat | 1 | EUV-SH | £77,000 | |
| 72677 | 11, Bregawn House, Newbury | Berkshire | West Berkshire | RG14 7GL | BK462413 | Leasehold | Flat | 2 | EUV-SH | £93,600 | |
| 72678 | 12, Bregawn House, Newbury | Berkshire | West Berkshire | RG14 7GL | BK462413 | Leasehold | Flat | 2 | EUV-SH | £93,600 | |
| 72679 | 14, Bregawn House, Newbury | Berkshire | West Berkshire | RG14 7GL | BK462413 | Leasehold | Flat | 2 | EUV-SH | £78,000 | |
| 72680 | 15, Bregawn House, Newbury | Berkshire | West Berkshire | RG14 7GL | BK462413 | Leasehold | Flat | 2 | EUV-SH | £93,600 | |
| 72681 | 16, Bregawn House, Newbury | Berkshire | West Berkshire | RG14 7GL | BK462413 | Leasehold | Flat | 2 | EUV-SH | £95,700 | |
| 72682 | 17, Bregawn House, Newbury | Berkshire | West Berkshire | RG14 7GL | BK462413 | Leasehold | Flat | 2 | EUV-SH | £79,800 | |
| 72683 | 18, Bregawn House, Newbury | Berkshire | West Berkshire | RG14 7GL | BK462413 | Leasehold | Flat | 2 | EUV-SH | £77,000 | |
| 72684 | 19, Bregawn House, Newbury | Berkshire | West Berkshire | RG14 7GL | BK462413 | Leasehold | Flat | 2 | EUV-SH | £95,700 | |
| 72685 | 20, Bregawn House, Newbury | Berkshire | West Berkshire | RG14 7GL | BK462413 | Leasehold | Flat | 2 | EUV-SH | £94,500 | |
| 72686 | 21, Bregawn House, Racecourse Road | Berkshire | West Berkshire | RG14 7GL | BK462413 | Leasehold | Flat | 1 | EUV-SH | £78,144 | |
| 72687 | 22, Bregawn House, Racecourse Road | Berkshire | West Berkshire | RG14 7GL | BK462413 | Leasehold | Flat | 2 | EUV-SH | £84,292 | |
| 72688 | 23, Bregawn House, Racecourse Road | Berkshire | West Berkshire | RG14 7GL | BK462413 | Leasehold | Flat | 2 | EUV-SH | £88,504 | |
| 72689 | 24, Bregawn House, Racecourse Road | Berkshire | West Berkshire | RG14 7GL | BK462413 | Leasehold | Flat | 1 | EUV-SH | £75,986 | |
| 72690 | 25, Bregawn House, Racecourse Road | Berkshire | West Berkshire | RG14 7GL | BK462413 | Leasehold | Flat | 2 | EUV-SH | £83,775 | |
| 72691 | 26, Bregawn House, Racecourse Road | Berkshire | West Berkshire | RG14 7GL | BK462413 | Leasehold | Flat | 2 | EUV-SH | £88,504 | |
| 72692 | 27, Bregawn House, Racecourse Road | Berkshire | West Berkshire | RG14 7GL | BK462413 | Leasehold | Flat | 2 | EUV-SH | £87,961 | |
| 72693 | 28, Bregawn House, Racecourse Road | Berkshire | West Berkshire | RG14 7GL | BK462413 | Leasehold | Flat | 2 | EUV-SH | £87,961 | |
| 72694 | 29, Bregawn House, Racecourse Road | Berkshire | West Berkshire | RG14 7GL | BK462413 | Leasehold | Flat | 1 | EUV-SH | £75,966 | |
| 72695 | 30, Bregawn House, Racecourse Road | Berkshire | West Berkshire | RG14 7GL | BK462413 | Leasehold | Flat | 1 | EUV-SH | £78,138 | |
| 72696 | 31, Bregawn House, Racecourse Road | Berkshire | West Berkshire | RG14 7GL | BK462413 | Leasehold | Flat | 2 | EUV-SH | £90,662 | |
| 72697 | 32, Bregawn House, Racecourse Road | Berkshire | West Berkshire | RG14 7GL | BK462413 | Leasehold | Flat | 2 | EUV-SH | £88,504 | |
| 72698 | 33, Bregawn House, Racecourse Road | Berkshire | West Berkshire | RG14 7GL | BK462413 | Leasehold | Flat | 1 | EUV-SH | £75,986 | |
| 72699 | 34, Bregawn House, Racecourse Road | Berkshire | West Berkshire | RG14 7GL | BK462413 BK462413 | Leasehold | Flat | 2 | EUV-SH | £75,980 £87,965 | |
| 72700 | 35, Bregawn House, Racecourse Road | Berkshire | West Berkshire | RG14 7GL | BK462413 BK462413 | Leasehold | Flat | 2 | EUV-SH | £88,504 | |
| 72701 | 36, Bregawn House, Racecourse Road | Berkshire | West Berkshire | RG14 7GL | BK462413 BK462413 | Leasehold | Flat | 2 | EUV-SH EUV-SH | £88,504 £87,961 | |
| 72701 | | | | RG14 7GL RG14 7GL | BK462413 BK462413 | | Flat | 2 | | | |
| | 37, Bregawn House, Racecourse Road | Berkshire | West Berkshire | | | Leasehold | | | EUV-SH | £87,961 | |
| 72703 72704 | 38, Bregawn House, Racecourse Road | Berkshire | West Berkshire | RG14 7GL | BK462413 | Leasehold | Flat | 1 | EUV-SH | £75,986 | |
| | 39, Bregawn House, Racecourse Road | Berkshire | West Berkshire | RG14 7GL | BK462413 | Leasehold | Flat | 1 | EUV-SH | £78,144 | |
| 72705 | 40, Bregawn House, Racecourse Road | Berkshire | West Berkshire | RG14 7GL | BK462413 | Leasehold | Flat | 2 | EUV-SH | £90,658 | |
| 72706 | 41, Bregawn House, Racecourse Road | Berkshire | West Berkshire | RG14 7GL | BK462413 | Leasehold | Flat | 2 | EUV-SH | £84,292 | |
| 72707 | 42, Bregawn House, Racecourse Road | Berkshire | West Berkshire | RG14 7GL | BK462413 | Leasehold | Flat | 1 | EUV-SH | £75,986 | |
| 72708 | 43, Bregawn House, Racecourse Road | Berkshire | West Berkshire | RG14 7GL | BK462413 | Leasehold | Flat | 2 | EUV-SH | £83,775 | |
| 72709 | 44, Bregawn House, Racecourse Road | Berkshire | West Berkshire | RG14 7GL | BK462413 | Leasehold | Flat | 2 | EUV-SH | £88,504 | |
| 72710 | 45, Bregawn House, Racecourse Road | Berkshire | West Berkshire | RG14 7GL | BK462413 | Leasehold | Flat | 2 | EUV-SH | £87,961 | |
| 72711 | 46, Bregawn House, Racecourse Road | Berkshire | West Berkshire | RG14 7GL | BK462413 | Leasehold | Flat | 2 | EUV-SH | £87,961 | |
| 72712 | 47, Bregawn House, Racecourse Road | Berkshire | West Berkshire | RG14 7GL | BK462413 | Leasehold | Flat | 1 | EUV-SH | £75,729 | |
| | | | | | | | | | | | |

| Valuer: | JLL |
|--------------------|---------------------------------------|
| Borrower: | Sovereign Housing Association Limited |
| Issuer: | Sovereign Housing Capital Plc |
| Date of Valuation: | 31 October 2019 |

| | | | | | | | | Bedroom | Basis of | | |
|----------------------|---|-----------|------------------------------|----------------------|---------------------|------------------------|---------------------|---------|--------------|--------------------|----------------------|
| New ActiveH Asset ID | Address | County | Local Authority | Postcode | Title Number | Freehold or Leasehold? | Asset Type | Numbers | Valuation | EUV-SH | MV-T |
| 72713 | 48, Bregawn House, Racecourse Road | Berkshire | West Berkshire | RG14 7GL | BK462413 | Leasehold | Flat | 2 | EUV-SH | £85,312 | |
| 72714 | 49, Bregawn House, Racecourse Road | Berkshire | West Berkshire | RG14 7GL | BK462413 | Leasehold | Flat | 2 | EUV-SH | £82,690 | |
| 72715 | 50, Bregawn House, Racecourse Road | Berkshire | West Berkshire | RG14 7GL | BK462413 | Leasehold | Flat | 1 | EUV-SH | £75,986 | |
| 72716 | 51, Bregawn House, Racecourse Road | Berkshire | West Berkshire | RG14 7GL | BK462413 | Leasehold | Flat | 2 | EUV-SH | £86,339 | |
| 72717 | 52, Bregawn House, Racecourse Road | Berkshire | West Berkshire | RG14 7GL | BK462413 | Leasehold | Flat | 2 | EUV-SH | £84,292 | |
| 72718 | 53, Bregawn House, Racecourse Road | Berkshire | West Berkshire | RG14 7GL | BK462413 | Leasehold | Flat | 1 | EUV-SH | £75,991 | |
| 72719 | 54, Bregawn House, Racecourse Road | Berkshire | West Berkshire | RG14 7GL | BK462413 | Leasehold | Flat | 2 | EUV-SH | £87.965 | |
| 72720 | 55, Bregawn House, Racecourse Road | Berkshire | West Berkshire | RG14 7GL | BK462413 | Leasehold | Flat | 2 | EUV-SH | £84,292 | |
| 72721 | 56, Bregawn House, Racecourse Road | Berkshire | West Berkshire | RG14 7GL | BK462413 | Leasehold | Flat | 2 | EUV-SH | £87,961 | |
| 72722 | 57, Bregawn House, Racecourse Road | Berkshire | West Berkshire | RG14 7GL | BK462413 | Leasehold | Flat | 2 | EUV-SH | £87,961 | |
| 72723 | 58, Bregawn House, Racecourse Road | Berkshire | West Berkshire | RG14 7GL | BK462413 | Leasehold | Flat | 1 | EUV-SH | £75,986 | |
| 72786 | 175, Albert Road, Parkstone | Dorset | Poole | BH12 2EZ | DT228025 | Freehold | House | 3 | EUV-SH | £92,200 | |
| 72787 | 45, Albion Road, Fairmile | Dorset | Christchurch | BH23 2JH | DT29457 | Freehold | Bungalow | 3 | EUV-SH | £162,400 | |
| 72789 | 43A, Allens Road, Upton | Dorset | Poole | BH16 5BU | DT108715 | Freehold | House | 2 | EUV-SH | £71,900 | |
| 72790 | 5, Ambassador Close, Mudeford | Dorset | Christchurch | BH23 4DH | DT46780 | Freehold | House | 2 | EUV-SH | £67,300 | |
| 72884 | 14, Armada Way, Dorchester | Dorset | West Dorset | DT1 2TL | DT170346 | Freehold | House | 3 | EUV-SH | £66,000 | |
| 72887 | 1, Arthur Lane, Christchurch | Dorset | Christchurch | BH23 1PU | DT233678 | Freehold | Flat | 2 | MV-T | £63,613 | £115,734 |
| 72888 | 3, Arthur Lane, | Dorset | Christchurch | BH23 1PU | DT233678 | Freehold | Flat | 2 | MV-T | £63,613 | £115,734 |
| 72889 | 5, Arthur Lane, | Dorset | Christchurch | BH23 1PU | DT233678 | Freehold | Flat | 2 | MV-T | £63,613 | £115,734 |
| 72920 | 192, Barrack Road, Christchurch | Dorset | Christchurch | BH23 2BQ | DT50924 | Freehold | House | 3 | EUV-SH | £95,200 | 1115,754 |
| 72940 | 30, Beaconsfield Road, Parkstone | Dorset | Poole | BH12 2NN | DT30924 DT118457 | Freehold | House | 3 | EUV-SH | £75,200 | |
| 72940 | 58, Belben Road, Alderney | Dorset | Poole | BH12 2NN BH12 4PJ | DT175293 | Freehold | House | 3 | MV-T | £73,127 | £133,042 |
| 72941 | | | | BH12 4PJ BH19 2SA | DT229916 | Freehold | | 2 | EUV-SH | £90,000 | 1155,042 |
| 72942 | 20, Bell Street, Swanage | Dorset | Purbeck | BH23 1PT | DT233678 | Freehold | House Maisonette | 2 | MV-T | £92,823 | £125,423 |
| 72943 | 2, Belvedere Road, Christchurch 4, Belvedere Road, | Dorset | Christchurch Christchurch | BH23 1PT BH23 1PT | DT233678 | Freehold | House | 2 | MV-T | £92,823 £69,155 | £125,423 £130,819 |
| 72944 | 6, Belvedere Road, Christchurch | Dorset | Christchurch | BH23 1PT BH23 1PT | DT233678 | Freehold | | 2 | MV-T | £105,035 | £130,819 £141,924 |
| | | Dorset | | | | | House | 2 | | | |
| 72946 | 8, Belvedere Road, | Dorset | Christchurch | BH23 1PT | DT233678 | Freehold | House | - | MV-T | £69,155 | £130,819 |
| 72947 | 10, Belvedere Road, Christchurch | Dorset | Christchurch | BH23 1PT | DT233678 | Freehold | House | 2 | MV-T | £69,155 | £130,819 |
| 72981 | 44, Birch Drive, Townsend | Dorset | Bournemouth | BH8 OLS | DT172916 | Freehold | House | 2 | MV-T MV-T | £68,783 | £125,138 |
| 72982 | 60, Birch Drive, Townsend | Dorset | Bournemouth | BH8 OLS | DT126064 | Freehold | House | - | | £76,806 | £139,735 |
| 72987 | 23, Blackberry Lane, Mudeford | Dorset | Christchurch | BH23 3QZ | DT102256 | Freehold | House | 3 | EUV-SH | £44,000 | |
| 72990 | 33, Blackfield Road, Throop | Dorset | Bournemouth | BH8 OEY | DT77729 | Freehold | House | 3 | MV-T | £76,806 | £139,735 |
| 72991 | 10, Blacknor Road, Weston | Dorset | Weymouth & Portland | DT5 2HU | DT223893 | Freehold | House | 3 | EUV-SH | £82,600 | |
| 72992 | 148, Blandford Road, Hamworthy | Dorset | Poole | BH15 4BG | DT102136 | Freehold | House | 3 | MV-T | £65,094 | £125,974 |
| 73005 | 3, Branwell Close, Fairmile | Dorset | Christchurch | BH23 2NP | DT50440 | Freehold | House | 3 | EUV-SH | £104,200 | |
| 73007 | 8, Briar Close, Christchurch | Dorset | Christchurch | BH23 3RB | DT52630 | Freehold | House | 3 | MV-T | £80,485 | £146,428 |
| 73012 | 18, Brisbane Road, Fairmile | Dorset | Christchurch | BH23 2HP | DT91071 | Freehold | House | 2 | EUV-SH | £50,000 | |
| 73037 | 52, Bronte Avenue, Fairmile | Dorset | Christchurch | BH23 2LY | DT149867 | Freehold | House | 3 | EUV-SH | £32,500 | |
| 73115 | 13, Cameron Road, Purewell | Dorset | Christchurch | BH23 1HH | DT76032 | Freehold | House | 2 | EUV-SH | £75,000 | |
| 73159 | 12, Campion Grove, Christchurch | Dorset | Christchurch | BH23 3RF | DT112396 | Freehold | House | 4 | EUV-SH | £72,000 | |
| 73179 | 115, Castle Lane West, Winton | Dorset | Bournemouth | BH9 3LG | DT46489 | Freehold | Bungalow | 2 | EUV-SH | £89,300 | |
| 73180 | 9, Castleton Avenue, Kinson | Dorset | Bournemouth | BH10 7HW | DT143674 | Freehold | House | 3 | EUV-SH | £80,000 | |
| 73183 | 9, Celandine Close, Hoburne Park | Dorset | Christchurch | BH23 4LT | DT107469 | Freehold | House | 2 | EUV-SH | £62,900 | |
| 73214 | 1, Charter Road, Bearwood | Dorset | Poole | BH11 9SS | DT41866 | Freehold | House | 3 | EUV-SH | £138,900 | |
| 73215 | 13, Chesildene Avenue, Throop | Dorset | Bournemouth | BH8 0DS | DT142161 | Freehold | House | 3 | EUV-SH | £65,500 | |
| 73217 | 55, Chesildene Avenue, Throop | Dorset | Bournemouth | BH8 0DS | DT98804 | Freehold | House | 2 | EUV-SH | £126,400 | |
| 73225 | 14, Chestnut Way, Burton | Dorset | Christchurch | BH23 7LL | DT57287 | Freehold | House | 2 | EUV-SH | £85,800 | |
| 73226 | 57, Chestnut Way, Burton | Dorset | Christchurch | BH23 7LR | DT52368 | Freehold | House | 3 | EUV-SH | £63,500 | |
| 73255 | 20, Comet Way, Mudeford | Dorset | Christchurch | BH23 4JW | DT89805 | Freehold | House | 2 | MV-T | £103,358 | £139,658 |
| 73258 | 30, Coombe Road, Shillingstone | Dorset | North Dorset | DT11 OTB | DT198870 | Freehold | Bungalow | 2 | EUV-SH | £90,800 | |
| 73259 | 2, Cornwall Road, Swanage | Dorset | Purbeck | BH19 1EU | DT230018 | Freehold | House | 2 | EUV-SH | £162,700 | |
| 73279 | 10, Cottage Gardens, Parkstone | Dorset | Poole | BH12 3DL | DT187430 | Freehold | House | 2 | EUV-SH | £68,900 | |
| 73284 | 39, Cowleys Road, Burton | Dorset | Christchurch | BH23 7NB | DT30937 | Freehold | House | 3 | EUV-SH | £54,300 | |
| 73285 | 9, Crabtree Close, Burton | Dorset | Christchurch | BH23 7HG | DT61077 | Freehold | House | 3 | EUV-SH | £81,000 | |
| 73287 | 8, Cranleigh Close, Tuckton | Dorset | Bournemouth | BH6 5LD | DT90985 | Freehold | House | 3 | EUV-SH | £71,900 | |
| 73303 | 19, Cromer Road, Branksome | Dorset | Poole | BH12 1NA | DT56425 | Freehold | House | 3 | EUV-SH | £66,600 | |
| 73367 | 6, Derwent Close, Tricketts Cross | Dorset | East Dorset | BH22 8UY | DT28885 | Freehold | House | 3 | MV-T | £74,970 | £136,394 |
| 73370 | 32, Derwent Close, Tricketts Cross | Dorset | East Dorset | BH22 8UY | DT30038 | Freehold | House | 3 | MV-T | £74,607 | £135,734 |
| | | | | | | | | | | | |

| Valuer: | JLL |
|--------------------|---------------------------------------|
| Borrower: | Sovereign Housing Association Limited |
| Issuer: | Sovereign Housing Capital Plc |
| Date of Valuation: | 31 October 2019 |
| | |

| | | | | | | | | | | Basis of | | |
|----------------------|--------------------------------------|--------|---------------------|----------------------|--------------------|------------------------|------------|---------|------------------|----------------------|----------|--|
| New ActiveH Asset ID | Address | County | Local Authority | Postcode | Title Number | Freehold or Leasehold? | Asset Type | Numbers | Valuation | EUV-SH | MV-T | |
| 73457 | 21, Douglas Avenue, Christchurch | Dorset | Christchurch | BH23 1JT | DT147019 | Freehold | Bungalow | 3 | EUV-SH | £90,000 | | |
| 73458 | 18, Douglas Close, Upton | Dorset | Purbeck | BH16 5HE | DT220303 | Freehold | House | 3 | EUV-SH | £66,000 | | |
| 73459 | 59, Downside Close, Blandford Forum | Dorset | North Dorset | DT11 7SD | DT27443 | Freehold | House | 3 | EUV-SH | £72,700 | | |
| 73592 | 51, Dugdell Close, Ferndown | Dorset | East Dorset | BH22 8BQ | DT159141 | Freehold | House | 3 | MV-T | £74,970 | £136,394 | |
| 73594 | 60, East Howe Lane, Kinson | Dorset | Bournemouth | BH10 5JF | DT111410 | Freehold | House | 3 | EUV-SH | £84,300 | - | |
| 73595 | 9, East Weare Road, Portland | Dorset | Weymouth & Portland | DT5 1ES | DT112917 | Freehold | House | 3 | EUV-SH | £65,600 | | |
| 73698 | 82, Egmont Road, Turlin Moor | Dorset | Poole | BH16 5AP | DT101413 | Freehold | House | 3 | EUV-SH | £38,600 | | |
| 73718 | 28, Esmonde Way, Canford Heath | Dorset | Poole | BH17 8QT | DT105619 | Freehold | House | 3 | MV-T | £73,307 | £133,369 | |
| 73792 | 4, Fern Close, Burton | Dorset | Christchurch | BH23 7HF | DT47964 | Freehold | House | 3 | EUV-SH | £78,000 | , | |
| 73796 | 23, Fitzworth Avenue, Turlin Moor | Dorset | Poole | BH16 5AY | DT143830 | Freehold | House | 3 | MV-T | £73,486 | £133,695 | |
| 73797 | 5, Folly Square, Bridport | Dorset | West Dorset | DT6 3PW | DT185616 | Freehold | House | 2 | EUV-SH | £82,500 | 2100,000 | |
| 73817 | 74, Ford Lane, | Dorset | East Dorset | BH22 8AD | DT111900 | Freehold | House | 3 | MV-T | £72,754 | £132.364 | |
| 73818 | 7, Foreland Road, Turlin Moor | Dorset | Poole | BH16 5AT | DT69531 | Freehold | House | 3 | MV-T | £73,489 | £133,701 | |
| 73819 | 20, Fortescue Road, Parkstone | Dorset | Poole | BH12 2LJ | DT108585 | Freehold | Bungalow | 3 | EUV-SH | £84,900 | 1155,701 | |
| 73821 | 10, Fritham Gardens, Throop | Dorset | Bournemouth | BH8 OEL | DT69331 | Freehold | House | 2 | MV-T | £68,783 | £125,138 | |
| 73826 | 35, Garsdale Close, Bearcross | Dorset | Bournemouth | BH11 9DL | DT113946 | Freehold | House | 2 | EUV-SH | £81,000 | 1125,158 | |
| 73843 | 39, Gorse Lane, Upton | Dorset | Purbeck | BH16 5RS | DT99719 | Freehold | House | 3 | EUV-SH | £118,600 | | |
| 73845 | 4, Gough Crescent, Canford Heath | | Poole | BH10 5K5 BH17 7JQ | DT183760 | Freehold | | 2 | EUV-SH | £69,500 | | |
| 73850 | | Dorset | | | | Freehold | House | 2 | EUV-SH | | | |
| | 2, Gurjun Close, Upton | Dorset | Purbeck | BH16 5QH | DT36985 | | House | | | £61,600 | | |
| 73859 | 20, Haworth Close, Fairmile | Dorset | Christchurch | BH23 2PT | DT92937 | Freehold | House | 3 | EUV-SH | £90,000 | | |
| 73899 | 15, Hillman Road, Parkstone | Dorset | Poole | BH14 9ED | DT142043 | Freehold | House | 3 | EUV-SH | £72,400 | | |
| 73900 | 4, Hillside Road, Wool | Dorset | Purbeck | BH20 6DY | DT78537 | Freehold | House | 2 | EUV-SH | £80,600 | | |
| 73901 | 6, Hillside Road, Wool | Dorset | Purbeck | BH20 6DY | DT76763 | Freehold | House | 2 | EUV-SH | £80,600 | | |
| 73902 | 36, Hillside Road, Wool | Dorset | Purbeck | BH20 6DY | DT222891 | Freehold | House | 3 | EUV-SH | £67,800 | | |
| 73938 | 50, Hunt Road, Somerford | Dorset | Christchurch | BH23 3BW | DT133205 | Freehold | House | 3 | EUV-SH | £61,900 | | |
| 74039 | 10, Kingston Close, Blandford Forum | Dorset | North Dorset | DT11 7UA | DT66473 | Freehold | House | 2 | EUV-SH | £75,000 | | |
| 74065 | 1, Lawrence Walk, Gillingham | Dorset | North Dorset | SP8 4PD | DT145363 | Freehold | House | 3 | EUV-SH | £69,400 | | |
| 74068 | 12A, Legion Close, Hamworthy | Dorset | Poole | BH15 4EA | DT288866 | Freehold | Bungalow | 3 | MV-T | £71,284 | £129,689 | |
| 74069 | 3, Leyside, Mudeford | Dorset | Christchurch | BH23 3RE | DT124976 | Freehold | House | 3 | EUV-SH | £110,300 | | |
| 74122 | 6, Lindens Close, Lodmoor | Dorset | Weymouth & Portland | DT4 7LN | DT106199 | Freehold | House | 3 | EUV-SH | £60,000 | | |
| 74146 | 2, Lodge Road, Jumpers | Dorset | Christchurch | BH23 2ET | DT98130 | Freehold | House | 3 | EUV-SH | £76,100 | | |
| 74148 | 14, Lydford Park Road, Peverell | Devon | Plymouth | PL3 4LQ | DN32379 | Freehold | House | 2 | EUV-SH | £90,000 | | |
| 74364 | 52, Monkton Crescent, Parkstone | Dorset | Poole | BH12 4BX | DT103206 | Freehold | House | 3 | MV-T | £73,127 | £133,042 | |
| 74425 | 20, Norcliffe Close, Kinson | Dorset | Bournemouth | BH11 8TD | DT152697 | Freehold | House | 2 | EUV-SH | £86,900 | | |
| 74427 | 48, North Fields, Sturminster Newton | Dorset | North Dorset | DT10 1FD | DT336205 | Freehold | Flat | 1 | EUV-SH | £45,000 | | |
| 74428 | 50, North Fields, Sturminster Newton | Dorset | North Dorset | DT10 1FD | DT336205 | Freehold | Flat | 1 | EUV-SH | £45,000 | | |
| 74429 | 52, North Fields, Sturminster Newton | Dorset | North Dorset | DT10 1FD | DT336205 | Freehold | House | 2 | EUV-SH | £71,300 | | |
| 74430 | 54, North Fields, Sturminster Newton | Dorset | North Dorset | DT10 1FD | DT336205 | Freehold | House | 2 | EUV-SH | £71,300 | | |
| 74431 | 56, North Fields, Sturminster Newton | Dorset | North Dorset | DT10 1FD | DT336205 | Freehold | House | 2 | EUV-SH | £85,500 | | |
| 74432 | 58, North Fields, Sturminster Newton | Dorset | North Dorset | DT10 1FD | DT336205 | Freehold | House | 2 | EUV-SH | £85,500 | | |
| 74434 | 62, North Fields, Sturminster Newton | Dorset | North Dorset | DT10 1FD | DT336205 | Freehold | House | 3 | EUV-SH | £86,300 | | |
| 74435 | 64, North Fields, Sturminster Newton | Dorset | North Dorset | DT10 1FD | DT336205 | Freehold | House | 3 | EUV-SH | £103,500 | | |
| 74436 | 68, North Fields, Sturminster Newton | Dorset | North Dorset | DT10 1FD | DT336205 | Freehold | House | 3 | Nil Value | | | |
| 74443 | 10, Old Boundary Road, Shaftesbury | Dorset | North Dorset | SP7 8ND | DT201335 | Freehold | House | 3 | EUV-SH | £69,400 | | |
| 74471 | 9, Parsons Pool, Shaftesbury | Dorset | North Dorset | SP7 8AL | DT234793 | Freehold | House | 2 | EUV-SH | £78,800 | | |
| 74528 | 47, Pimpern Close, Canford Heath | Dorset | Poole | BH17 9EB | DT71969 | Freehold | House | 2 | MV-T | £66,581 | £121,132 | |
| 74530 | 3, Pittmore Road, Burton | Dorset | Christchurch | BH23 7EY | DT35432 | Freehold | House | 3 | EUV-SH | £54,300 | | |
| 74540 | 53, Poole Road, Upton | Dorset | Purbeck | BH16 5HY | DT253870 | Freehold | House | 2 | EUV-SH | £66,000 | | |
| 74541 | 28, Portfield Close, Fairmile | Dorset | Christchurch | BH23 2AH | DT229123 | Freehold | House | 2 | EUV-SH | £33,400 | | |
| 74542 | 50, Portfield Close, Fairmile | Dorset | Christchurch | BH23 2AH | DT153143 | Freehold | House | 3 | EUV-SH | £90,000 | | |
| 74543 | 52, Portfield Close, Fairmile | Dorset | Christchurch | BH23 2AH | DT198903 | Freehold | House | 3 | MV-T | £80,485 | £146,428 | |
| 74575 | 7, Priory View Road, Burton | Dorset | Christchurch | BH23 7EU | DT45166 | Freehold | House | 3 | EUV-SH | £83,000 | -, | |
| 74701 | 14, Redcliffe Close, Burton | Dorset | Christchurch | BH23 7NA | DT33650 | Freehold | House | 3 | EUV-SH | £52,000 | | |
| 74702 | 18, Redcliffe Close, Burton | Dorset | Christchurch | BH23 7NA | DT33084 | Freehold | House | 3 | MV-T | £73,865 | £134,385 | |
| 74702 | 22, Redcliffe Close, Burton | Dorset | Christchurch | BH23 7NA BH23 7NA | DT35336 | Freehold | House | 3 | MV-T | £73,865 | £134,385 | |
| 74703 | 27, Redcliffe Close, Burton | Dorset | Christchurch | BH23 7NA BH23 7NA | DT32355 | Freehold | House | 3 | EUV-SH | £78,000 | L134,303 | |
| 74705 | 31, Redcliffe Close, Burton | Dorset | Christchurch | BH23 7NA BH23 7NA | DT32355 | Freehold | House | 4 | EUV-SH | £102,500 | | |
| 74705 | 18, Ridgefield Gardens, Highcliffe | Dorset | Christchurch | BH23 7NA BH23 4QG | DT33948 DT49459 | Freehold | House | 4 | EUV-SH EUV-SH | £102,500 £112,300 | | |
| /4/19 | to, Nugeneiu Gardens, Highcinie | Dorset | Christenuren | BHZ3 4QG | D149459 | Freehold | nouse | 3 | EUV-SH | £112,300 | | |

| Valuer: | JLL |
|--------------------|---------------------------------------|
| Borrower: | Sovereign Housing Association Limited |
| Issuer: | Sovereign Housing Capital Plc |
| Date of Valuation: | 31 October 2019 |
| | |

| New ActiveH Asset ID 74730 | Address | County | Local Authority | Berner and a | | | | | | | |
|-------------------------------|-------------------------------------|-------------|---------------------|----------------------|--------------------|------------------------|------------|---------|-----------|----------|----------------------|
| 74720 | | | Local Authority | Postcode | Title Number | Freehold or Leasehold? | Asset Type | Numbers | Valuation | EUV-SH | MV-T |
| /4/50 | 1, Rockley Mews, Hamworthy | Dorset | Poole | BH15 4DU | DT288866 | Freehold | Bungalow | 2 | MV-T | £70,898 | £128,987 |
| 74731 | 2, Rockley Mews, Hamworthy | Dorset | Poole | BH15 4DU | DT288866 | Freehold | Bungalow | 2 | MV-T | £70,898 | £128,987 |
| 74732 | 3, Rockley Mews, Hamworthy | Dorset | Poole | BH15 4DU | DT288866 | Freehold | Bungalow | 1 | MV-T | £60,480 | £110,033 |
| 74733 | 4, Rockley Mews, Hamworthy | Dorset | Poole | BH15 4DU | DT288866 | Freehold | Bungalow | 1 | MV-T | £58,849 | £107,066 |
| 74734 | 6, Rockley Mews, Hamworthy | Dorset | Poole | BH15 4DU | DT288866 | Freehold | Bungalow | 1 | MV-T | £60,569 | £110,194 |
| 74735 | 8, Rockley Mews, Hamworthy | Dorset | Poole | BH15 4DU | DT288866 | Freehold | Bungalow | 1 | MV-T | £60,562 | £110,183 |
| 74737 | 16, Rosebery Close, | Dorset | East Dorset | BH31 6DU | DT123469 | Freehold | House | 2 | MV-T | £61,046 | £111,438 |
| 74738 | 25, Rosebery Close, Verwood | Dorset | East Dorset | BH31 6DU | DT123884 | Freehold | House | 2 | EUV-SH | £75,100 | , |
| 74739 | 30, Rosebery Close, Verwood | Dorset | East Dorset | BH31 6DU | DT123255 | Freehold | House | 2 | EUV-SH | £86,300 | |
| 74740 | 1, Ross Gardens, Bearwood | Dorset | Poole | BH11 9UG | DT153669 | Freehold | Bungalow | 2 | EUV-SH | £103,300 | |
| 74741 | 8, Rossmore Road, Parkstone | Dorset | Poole | BH12 3NH | DT140828 | Freehold | House | 3 | EUV-SH | £84,400 | |
| 74742 | 150, Rossmore Road, Parkstone | Dorset | Poole | BH12 2HL | DT103907 | Freehold | House | 3 | MV-T | £72,388 | £131,698 |
| 74817 | 12, Saffron Drive, Christchurch | Dorset | Christchurch | BH23 4LS | DT116691 | Freehold | House | 3 | EUV-SH | £94,400 | 1151,050 |
| 74823 | 10, Samples Way, Canford Heath | Dorset | Poole | BH17 8QS | DT106012 | Freehold | House | 3 | MV-T | £73.307 | £133.369 |
| 74825 | 12, Sandy Plot, Burton | Dorset | Christchurch | BH17 8Q3 BH23 7NH | DT86853 | Freehold | House | 2 | MV-T | £70,632 | £128,503 |
| 74820 | 61, Sandy Plot, Burton | Dorset | Christchurch | BH23 7NH | DT180833 | Freehold | House | 2 | MV-T | £73,501 | £128,505 £133,723 |
| 74857 | | Dorset | Poole | BH17 7JS | DT58831 | Freehold | House | 3 | EUV-SH | £117,200 | 1155,725 |
| 74857 | 42, Sandyhurst Close, Creekmoor | | | | | | | 3 | | | |
| | 42, Saxonbury Road, Southbourne | Dorset | Bournemouth | BH6 5ND | DT238336 | Freehold | House | | EUV-SH | £93,200 | |
| 74887 | 10, Scott Road, Wallisdown | Dorset | Poole | BH12 5AT | DT134539 | Freehold | House | 3 | MV-T | £74,225 | £135,039 |
| 74908 | 204, Seafield Road, Southbourne | Dorset | Bournemouth | BH6 5LL | DT109083 | Freehold | House | 3 | EUV-SH | £99,000 | |
| 74918 | 59, Seatown Close, Canford Heath | Dorset | Poole | BH15 4NE | DT125197 | Freehold | House | 3 | EUV-SH | £69,100 | |
| 74921 | 28, Severn Road, Tricketts Cross | Dorset | East Dorset | BH22 8XD | DT34815 | Freehold | House | 3 | MV-T | £71,395 | £129,891 |
| 74922 | 31, Severn Road, Tricketts Cross | Dorset | East Dorset | BH22 8XB | DT35493 | Freehold | House | 3 | MV-T | £74,970 | £136,394 |
| 74924 | 45, Severn Road, Tricketts Cross | Dorset | East Dorset | BH22 8XB | DT35856 | Freehold | House | 3 | MV-T | £74,970 | £136,394 |
| 74926 | 69, Severn Road, Tricketts Cross | Dorset | East Dorset | BH22 8XB | DT37964 | Freehold | House | 3 | EUV-SH | £62,400 | |
| 74927 | 11, Shapwick Road, Hamworthy | Dorset | Poole | BH15 4AP | DT120726 | Freehold | House | 3 | MV-T | £71,650 | £130,355 |
| 74928 | 11, Shawford Gardens, Throop | Dorset | Bournemouth | BH8 OPE | DT114278 | Freehold | House | 2 | EUV-SH | £67,900 | |
| 74929 | 111, Shelbourne Road, Charminster | Dorset | Bournemouth | BH8 8QZ | DT229705 | Freehold | House | 3 | MV-T | £76,806 | £139,735 |
| 74930 | 54A, Shillito Road, Parkstone | Dorset | Poole | BH12 2BW | DT131735 | Freehold | House | 3 | EUV-SH | £82,500 | |
| 74931 | 26, Slepe Crescent, Parkstone | Dorset | Poole | BH12 4DN | DT84643 | Freehold | House | 2 | EUV-SH | £76,200 | |
| 74932 | 81, Slepe Crescent, Parkstone | Dorset | Poole | BH12 4DJ | DT97326 | Freehold | House | 2 | MV-T | £65,490 | £119,147 |
| 74933 | 159, Slepe Crescent, Parkstone | Dorset | Poole | BH12 4DL | DT96095 | Freehold | House | 3 | MV-T | £73,127 | £133,042 |
| 74935 | 7, Slinn Road, Somerford | Dorset | Christchurch | BH23 3AN | DT260851 | Freehold | House | 3 | MV-T | £80,485 | £146,428 |
| 74936 | 9, Slinn Road, Somerford | Dorset | Christchurch | BH23 3AN | DT107108 | Freehold | House | 3 | MV-T | £80,485 | £146,428 |
| 75084 | 12, Speedwell Drive, Highcliffe | Dorset | Christchurch | BH23 4LX | DT131087 | Freehold | House | 3 | EUV-SH | £90,000 | -, - |
| 75105 | 3, Squirrel Walk, Verwood | Dorset | East Dorset | BH31 GJU | DT78505 | Freehold | House | 4 | EUV-SH | £85,000 | |
| 75106 | 10, St Andrews Road, Bridport | Dorset | West Dorset | DT6 3BG | DT228880 | Freehold | House | 3 | EUV-SH | £83,400 | |
| 75145 | 31, Stour Road, | Dorset | Christchurch | BH23 1PJ | DT216005 | Freehold | House | 5 | MV-T | £92,839 | £184,116 |
| 75146 | 33, Stour Road, | Dorset | Christchurch | BH23 1PJ | DT216005 | Freehold | House | 4 | MV-T | £95,700 | £174,109 |
| 75171 | 18, Stuart Close, Upton | Dorset | Purbeck | BH16 5PU | DT20172 | Freehold | House | 3 | EUV-SH | £73,800 | 11/4,105 |
| 75218 | 31, Tarrant Close, Canford Heath | Dorset | Poole | BH17 9DN | DT113031 | Freehold | House | 3 | EUV-SH | £75,800 | |
| 75434 | 271, Verity Crescent, Canford Heath | Dorset | Poole | BH17 JUB | DT113031 | Freehold | House | 3 | EUV-SH | £85,400 | |
| 75467 | 41, Victoria Road, Springbourne | Dorset | Bournemouth | BH1770B BH14RT | DT28010 DT46983 | Freehold | House | 2 | EUV-SH | £65,600 | |
| 75468 | 53, Victoria Road, Parkstone | | Poole | BH12 3AF | DT240115 | Freehold | | 2 | EUV-SH | £80,100 | |
| | | Dorset | | | | | House | 2 | | | C120 010 |
| 75470 | 168, Viscount Walk, Bearwood | Dorset | Poole | BH11 9TJ | DT178230 | Freehold | House | - | MV-T | £71,297 | £130,819 |
| 75471 | 33, Walditch Gardens, Canford Heath | Dorset | Poole | BH17 9ER | DT80998 | Freehold | House | 2 | MV-T | £66,581 | £121,132 |
| 75472 | 11, Warbler Close, Upton | Dorset | Purbeck | BH16 5RL | DT198651 | Freehold | House | 3 | EUV-SH | £86,800 | |
| 75488 | 18, West View Road, Christchurch | Dorset | Christchurch | BH23 3HJ | DT57578 | Freehold | House | 3 | EUV-SH | £55,300 | |
| 75499 | 2, Westlake Close, Broadwey | Dorset | Weymouth & Portland | DT3 5PE | DT47486 | Freehold | House | 3 | EUV-SH | £75,000 | |
| 75500 | 15, Wheaton Road, Pokesdown | Dorset | Bournemouth | BH7 6LH | DT43361 | Freehold | House | 3 | EUV-SH | £107,000 | |
| 75527 | 24, Woolcombe Road, Westcliff | Dorset | Weymouth & Portland | DT5 2HZ | DT222612 | Freehold | House | 3 | EUV-SH | £87,600 | |
| 75605 | 7, Allder Close, Abingdon | Oxfordshire | Vale Of White Horse | OX14 1YG | ON107082 | Freehold | House | 3 | MV-T | £75,136 | £136,697 |
| 75625 | 44, Ampney Orchard, Bampton | Oxfordshire | West Oxfordshire | OX18 2AE | ON102419 | Freehold | House | 3 | MV-T | £77,935 | £141,790 |
| 75638 | 14, Andersey Way, Abingdon | Oxfordshire | Vale Of White Horse | OX14 5NN | ON112624 | Freehold | House | 3 | MV-T | £78,828 | £143,414 |
| 75659 | 53, Andersey Way, Abingdon | Oxfordshire | Vale Of White Horse | OX14 5NN | ON83672 | Freehold | House | 3 | MV-T | £78,828 | £143,414 |
| 75686 | 101, Andersey Way, Abingdon | Oxfordshire | Vale Of White Horse | OX14 5NW | ON83298 | Freehold | House | 3 | MV-T | £78,828 | £143,414 |
| 75817 | 6, Ashdown Way, Grove | Oxfordshire | Vale Of White Horse | OX12 0AG | ON76829 | Freehold | House | 3 | MV-T | £71,171 | £129,483 |
| | 29, Banbury Road, Woodstock | Oxfordshire | West Oxfordshire | OX20 1LH | ON300297 | Freehold | House | 2 | EUV-SH | £84,000 | |

| JLL |
|---------------------------------------|
| Sovereign Housing Association Limited |
| Sovereign Housing Capital Plc |
| 31 October 2019 |
| |

| 7113 1, kelamy wky, Cowmank Gifford Oxdorshine Subil Oxfordshine Ox10 8FN ON80059 Freehold Fal 1 NVT E68,116 4123.21 7214 2, Belamy Wky, Cowmank Gifford Oxfordshine Subil Oxfordshine Ox10 8FN ON80059 Freehold Fal 1 NVT E68,116 4123.21 7215 3, Belamy Wky, Cowmank Gifford Oxfordshine Subil Oxfordshine Ox10 8FN ON80059 Freehold Fal 1 NVT E68,116 4123.21 7217 3, Belamy Wky, Cowmank Gifford Oxfordshine Subil Oxfordshine Ox10 8FN ON80059 Freehold Fal 1 NVT E68,116 4123.21 7223 6, Belamy Wky, Cowmank Gifford Oxfordshine Subil Oxfordshine Ox10 8FN ON80059 Freehold Fal 1 NVT E68,116 4123.21 7223 8, Beny Ky, Cowmank Gifford Oxfordshine Subil Oxfordshine Ox10 8FN ON80059 Freehold Fal 1 NVT E68,116 4123.21 7223 8, Beny Ky, Cowmank Gifford Oxfordshine Subil Oxfordshine | | | | | | | | | Bedroom | Basis of | | |
|---|----------------------|-----------------------------------|--------------|---------------------|----------|--------------|------------------------|------------|---------|-----------|---------|----------|
| DialDisclos windpredOndowsisSum One should be shown in the shown | New ActiveH Asset ID | Address | County | Local Authority | Postcode | Title Number | Freehold or Leasehold? | Asset Type | Numbers | Valuation | EUV-SH | MV-T |
| 120122)2)2)Constrained with a start of a start | 75970 | 31, Barley Close, Wallingford | | | OX10 9BX | ON261580 | Freehold | | 2 | EUV-SH | £92,300 | |
| 193914. Interform. Willinging:OnderbateSouth OrderbateOX28180PredictalPredictal100.00000Predictal00.000000Predictal00.000000Predictal00.000000Predictal00.000000Predictal00 </td <td></td> | | | | | | | | | | | | |
| 193914. Interform. Willinging:OnderbateSouth OrderbateOX28180PredictalPredictal100.00000Predictal00.000000Predictal00.000000Predictal00.000000Predictal00.000000Predictal00 </td <td>75972</td> <td>33. Barley Close, Wallingford</td> <td>Oxfordshire</td> <td>South Oxfordshire</td> <td>OX10 9BX</td> <td>ON261580</td> <td>Freehold</td> <td>Flat</td> <td>2</td> <td>EUV-SH</td> <td>£93.800</td> <td></td> | 75972 | 33. Barley Close, Wallingford | Oxfordshire | South Oxfordshire | OX10 9BX | ON261580 | Freehold | Flat | 2 | EUV-SH | £93.800 | |
| 193/1613, herr der, WillingerOnderser, test der der WillingerOLGBURNURSUBEPrenzoPrenz1UUU< | 75973 | | Oxfordshire | South Oxfordshire | OX10 9BX | ON261580 | Freehold | Flat | 1 | EUV-SH | £68,400 | |
| 7975J. J. Lawis Co., Valing*odOxfordationSouth GendrationOXED 360PrenodeInterI.U.01/91ED/737976J. Lawis Co., Valing*odOxfordationSouth GendrationOXED 360PrenodeI.I.U.01/91I. <td></td> <td></td> <td></td> <td></td> <td></td> <td></td> <td></td> <td></td> <td>2</td> <td></td> <td></td> <td></td> | | | | | | | | | 2 | | | |
| 727581, kerry Cox, vinitalizedOuter kerry Key, vinitalizedSouth Outer kerry Key, vinitalizedNo. 1999First keyFirst key <td></td> <td></td> <td></td> <td></td> <td></td> <td></td> <td></td> <td></td> <td>1</td> <td></td> <td></td> <td></td> | | | | | | | | | 1 | | | |
| 7297 28. barrs (ors., value) Outer bar. State Outer bar. Final Mar. Final | | | | | | | | | - | | | |
| 797840. kinty Cox, WallingborObservationsStath Outcome/MOUTLANKOUTLANKParahaParaha1U.V.S.V.T.S.798440. kinty Cox, WallingborOutcome/MStath Outcome/MOUTLANKOUTLANKVerelediHace3U.V.S.V.V.S.79844. kinty Cox, WallingborOutcome/MOUTLANKOUTLANKVerelediHace3U.V.S.V.V.S.79144. kinty Cox, WallingborOutcome/MOUTLANKOUTLANKVerelediHace3U.V.S.U.V.S.79144. kinty Cox, WallingborOutcome/MOUTLANKOUTLANKVereledici/MU.V.S.U.V. | | | | | | | | | | | | |
| 701141, ketro41, ketro61, ketro | | | | | | | | | | | | |
| 701041, alory (be., Mulligher)Obter SuiteSuite Monodelline7010 W00213601FreeholdHesse2U.V.9U.V.970111. Barrow Cart, Yame NardObter SuiteWeb Obter Suite00240700121281Leared MHoose2U.V.968.0070111. Barrow Cart, Yame NardObter SuiteWeb Obter Suite0024070012282Leared MHoose3U.V.9115.4170134. Barrow Cart, Yame NardObter SuiteWeb Obter Suite0024070012282Leared MHoose3U.V.9115.4170134. Barrow Cart, Yame NardObter SuiteWeb Obter Suite0024070012282Leared MHoose3U.V.9115.4170144. Barrow Cart, Yame NardObter SuiteWeb Obter Suite0024070012028Leared MHoose3U.V.9U.V.970124. Barrow Cart, Yame NardObter SuiteWeb Obter Suite0024070012081Leared MHoose3U.V.9U.V.970124. Barrow Cart, Yame NardObter SuiteSate Obter Suite0024070012081U.B.10U.V.9U.V.9U.V.9U.V.970124. Barrow Cart, Yame NardObter SuiteSate Obter Suite0012081U.B.10U.V.9U.V.9U.V.9U.V.970124. Barrow Cart, Yame NardObter SuiteSate Obter Suite0012081U.B.10U.V.9U.V.9U.V.9U.V.970124. Barrow Cart, Yame Nar | | | | | | | | | - | | | |
| 79884, Jarrow Cox, Yaroon KadOnderakingSouth OxfachingOV234 OFOV23200IntraceIntraceIV </td <td></td> | | | | | | | | | | | | |
| 71151. barrow Court, Yarrow Tools and Yarrow Tools 200000132200LeasehodHouse2.EU/-34< | | | | | | | | | | | | |
| 7.112Å. karov Court, Yarton RoadOndolableWest DuforshineOD2 407ON312220LearsholdHouse2U.V.34E.101.5007.113Å. karov Court, Yarton RoadOndolableWest DuforshineOD2 407ON312220LearsholdHouse2U.V.34E.113.5007.113Å. karov Court, Yarton RoadOndolableWest DuforshineOD2 407ON312200LearsholdHouse1U.V.34E.113.5007.122Å. karov Court, Yarton RoadOndolableWest DuforshineOD2 407ON312200LearsholdMaiorentet1U.V.34E.113.5007.123Å. karov Court, Yarton RoadOndolableWest DuforshineOD2 407ON312200LearsholdMaiorentet1U.V.34E.113.5007.124Å. karov Court, Yarton RoadOndolableSoud OndolableOD2 407ON32200FreeholdFalt1U.V.74E.64.500E.113.5007.124Å. kalony West, Coursants OfferdOndolableSoud OndolableOD2 407ON32200FreeholdFalt1U.V.74E.64.500E.123.5007.125Å. kalony West, Coursants OfferdOndolableSoud OndolableOD2 407ON32200FreeholdFalt1U.V.74E.64.500E.123.5007.126Å. kalony West, Coursants OfferdOndolableSoud OndolableOD2 407ON32200FreeholdFalt1U.V.74E.64.500E.123.5007.126Å. kalony West, Coursants OfferdOndolable <t< td=""><td></td><td></td><td></td><td></td><td></td><td></td><td></td><td></td><td></td><td></td><td></td><td></td></t<> | | | | | | | | | | | | |
| 7111 Å. Larane Gaur, Yanten Raad Onderdane Weter Orderschine O.94 907 O.913 2220 Lasaebid House 2 LU/34 L113, 44 7121 A. Larane Gaur, Yanten Raad Onderdahe Weter Orderschine O.913 2200 Leazaböd House 3 LU/34 L133, 44 7121 A. Larane Gaur, Yanten Raad Onderdahe Weter Orderschine O.913 2200 Leazaböd House 3 LU/34 L133, 44 7121 A. Larane Gaur, Yanten Raad Onderdahe Weter Orderschine O.929 47 O.913 2200 Leazaböd Hals 1 LU/34 L133, 44 7121 A. Berlan War, Commun Grifford Onderdahe South Orderschine O.929 47 O.913 2200 Freehold Halt 1 Mult C161, 12 L123, 12 L143, 12 < | | | | | | | | | | | | |
| 71194. Rare Cart, Yarnen Road, S. Barw Cart, Yarnen Road, S. Barw Cart, Yarnen Road, OrderbinOrderbin Wate Orderbin0029 40° Wate Orderbin0021320 Wate OrderbinLeaseble HouseHouse House1Ulis, I71216. Rarew Cart, Yarnen Road, C. Sarw Cart, Yarnen Road, D. OrderbinOrderbin0020 40° Wate Orderbin0031200 Wate OrderbinLeaseble MainedHouse House1Ulis, I1Ulis, I71217. Barw Cart, Yarnen Road, M. SarwOrderbinWate Orderbin Wate Orderbin0023 40° Wate Orderbin1MUT16. Bark Wate Orderbin1MUT </td <td></td> <td>,</td> <td></td> <td></td> <td></td> <td></td> <td></td> <td></td> <td>-</td> <td></td> <td></td> <td></td> | | , | | | | | | | - | | | |
| 7121S. Barw Cort, Yarmon RoadOrderabineWate OrderabineOrder Orderabine <td></td> | | | | | | | | | | | | |
| 71216. Jame Carl, Yamén RoadOberdahéWeb Orderáhé0029 40°0012120LeashelHanes8U.U.SU.S.A71227. Jame Carl, Yamén RoadOberdahéWeb Orderáhé0029 40°0012120LeashelMaisonet1U.U.SU.S.A71238. Jame Karl, Jame | | | | | | | | | | | | |
| 71227. Altero Cont, Yanton RoadOrder MinitWite Order Minit0.094 yr0.013220LeaneloldMainoret1U. U.9.U.0.027.1233. Barro Cont, Yanton RoadOrder MinitVale Of Wite Horder0.02 GF0.08230FrecholdHau3M.767.321.63.337.1211. Jelahur Wa, Comanta GiffardOrder MinitSont Order Minit0.02 GF0.08230FrecholdHau1M.767.311.3.337.1211. Jelahur Wa, Comanta GiffardOrder MinitSont Order Minit0.010 GF0.010 GFFrecholdHau1M.768.111.3.337.1215. Belahur Wa, Comanta GiffardOrder MinitSont Order Minit0.010 GF0.010 GFFrecholdHau1M.768.111.3.337.1215. Belahur Wa, Comanta GiffardOrder MinitSont Order Minit0.010 GF0.010 GFM.768.111.3.33M.768.111.3.337.1236. Belahur Wa, Comanta GiffardOrder MinitSont Order Minit0.010 GFM.7M.768.111.3.33M.768.111.3.337.1247. Belahur Wa, Comanta GiffardOrder MinitM.104 Giffard0.010 GFM.7M.768.111.3.33M.77.3.3M.768.111.3.33M.768.111.3.33M.768.111.3.33M.77.3.3M.768.111.3.33M.77.3.3M.77.3.33M.77.3.33M.77.3.33M.7 <td></td> | | | | | | | | | | | | |
| 7122 8, Brow Court, Yunton Road Oxfordable Weich Oxfordable | | | | | | | | | | | | |
| 7212 21, Bech Road, Bediery Oxfordbire Oxfordb | | | | | | | | | | | | |
| 7113 1, kelamy wky, Cowmank Gifford Oxdorshine Subil Oxfordshine Ox10 8FN ON80059 Freehold Fal 1 NVT E68,116 4123.21 7214 2, Belamy Wky, Cowmank Gifford Oxfordshine Subil Oxfordshine Ox10 8FN ON80059 Freehold Fal 1 NVT E68,116 4123.21 7215 3, Belamy Wky, Cowmank Gifford Oxfordshine Subil Oxfordshine Ox10 8FN ON80059 Freehold Fal 1 NVT E68,116 4123.21 7217 3, Belamy Wky, Cowmank Gifford Oxfordshine Subil Oxfordshine Ox10 8FN ON80059 Freehold Fal 1 NVT E68,116 4123.21 7223 6, Belamy Wky, Cowmank Gifford Oxfordshine Subil Oxfordshine Ox10 8FN ON80059 Freehold Fal 1 NVT E68,116 4123.21 7223 8, Beny Ky, Cowmank Gifford Oxfordshine Subil Oxfordshine Ox10 8FN ON80059 Freehold Fal 1 NVT E68,116 4123.21 7223 8, Beny Ky, Cowmank Gifford Oxfordshine Subil Oxfordshine | | 8, Barrow Court, Yarnton Road | | | | | | Maisonette | 1 | | | |
| 7214 2, Bellamy, Way, Crownards (Girori Oxfordahre South Oxfordahre Ox00 SFN OR02059 Freehold Filt 1 NVT EE6, 116 122.21 7215 S. Bellamy, Way, Crownards (Girori Oxfordahre South Oxfordahre Ox00 SFN OR02059 Freehold Filt 1 NVT EE6, 116 122.21 7215 S. Bellamy, Way, Crownards (Girori Oxfordahre South Oxfordahre Ox00 SFN OR02059 Freehold Filt 1 NVT EE6, 116 122.21 7218 S. Bellamy, Way, Crownards (Girori Oxfordahre South Oxfordahre Ox10 SFN OR02059 Freehold House 2 EUV-SFN EVV-SFN 7223 S. Belmy, Crownards (Girori Oxfordahre South Oxfordahre Ox10 SFN OR02059 Freehold House 2 EUV-SFN EVV-SFN | | 23, Beech Road, Botley | | Vale Of White Horse | | | | House | 3 | | | £169,580 |
| 7225 1, Belamy W., Convanch Gifford Odrotshire Subt Odrotshire N218 FN ON20259 Freehol Fit 1 MVT E68,16 E122,22 72215 5, Bellamy W., Convanch Gifford Odrotshire Subt Odrotshire N218 FN ON30259 Freehol Fit 1 MVT E68,16 E123,22 72215 5, Bellamy W., Convanch Gifford Odrotshire Subt Odrotshire N218 FN ON30259 Freehol Fite 1 MVT E68,16 E123,22 72215 7, Bellamy W., Convanch Gifford Odrotshire Subt Odrotshire N218 FN ON30259 Freehol Hous 3 MVT E63,16 E123,22 72236 8, Belany W., Convanch Gifford Odrotshire N108 FN ON308 FN ON30259 Freehol Hous 3 MVT E63,16 E123,22 7236 8, Benyrch, Abington Contrany Odrotshire Vale Of Mitte Hone OX10 RN ON30259 Freehol Hous 3 MVT E53,06 E123,22 7245 18, Bradtock W.W., Subton Contrany Odrotshire Vale Of Mitte Hone OX12 GN | 76213 | 1, Bellamy Way, Crowmarsh Gifford | Oxfordshire | South Oxfordshire | OX10 8FN | ON302059 | Freehold | Flat | 1 | MV-T | £68,116 | £123,213 |
| 7226 4, kellowy, W., Cowanth Gilford Odrothire Subti Odrothire OX10 SPN ON20259 Freehol Filt 1 MV-7 6, 561, 40, 22, 22, 22, 22, 22, 22, 22, 22, 22, 2 | 76214 | 2, Bellamy Way, Crowmarsh Gifford | Oxfordshire | South Oxfordshire | OX10 8FN | ON302059 | Freehold | Flat | 1 | MV-T | £68,116 | £123,213 |
| 7221 5, Bellamy Way, Convartark fielded Oxfordshire South Oxfordshire Ox10 8PA ON820269 Freehold Flat 1 M-V1 66, Elia V2123 7223 7, Bellamy Way, Convartark fielded Oxfordshire South Oxfordshire OX10 8PA ON820259 Freehold House 2 EUV-SH E2320 7223 8, Bellamy Way, Convartark fielded Oxfordshire OX10 8PA ON820259 Freehold House 3 M-V1 E73.14 E132.24 72230 8, Bellamy Way, Convartark fielded Oxfordshire V140 PM hite Hone OX14 3PA ON832059 Freehold House 3 M-V1 E53.04 E132.86 72340 13, Bradstocks Way, Staton Contrenay Oxfordshire V140 PM hite Hone OX14 4P ON225058 Freehold House 3 M-V1 E73.04 E133.24 72544 13, Bradstocks Way, Staton Contrenay Oxfordshire V140 PM hite Hone OX12 4PA OX225058 Freehold House 3 M-V1 E73.04 E133.24 72545 1, Bradstocks Way, Staton Contrenay Oxfordshire V140 PM hite Hone | 76215 | 3, Bellamy Way, Crowmarsh Gifford | Oxfordshire | South Oxfordshire | OX10 8FN | ON302059 | Freehold | Flat | 1 | MV-T | £68,676 | £123,213 |
| 7218 6. Belamiry Way, Cowarsch Gifford Oxdordshire South Oxdordshire N210 8PN N20059 Freehold House 2 EUV-54 72230 72230 7. Belamy Way, Cowarsch Gifford Oxdordshire South Oxdordshire N210 8PN N20059 Freehold House 2 EUV-54 67330 72230 6. Belamy Way, Cowarsch Gifford Oxdordshire Vale Of White House N210 8PN N20059 Freehold House 3 MVT 658.08 612.08 73301 10. Bradtock Way, Sutton Courtenay Oxdordshire Vale Of White House N210 4P N202505 Freehold House 3 MVT 673.24 613.28 75541 10. Bradtock Way, Sutton Courtenay Oxdordshire Vale Of White House N210 4PN N202505 Freehold House 3 MVT 673.24 613.24 75654 10. Bradtock Way, Sutton Courtenay Oxdordshire Vale Of White House N210 4P N202505 Freehold House 3 MVT 673.24 613.24 75654 10. Suttome Cose, Grove Oxdordshire Vale Of White House N210 4 | 76216 | 4, Bellamy Way, Crowmarsh Gifford | Oxfordshire | South Oxfordshire | OX10 8FN | ON302059 | Freehold | Flat | 1 | MV-T | £68,116 | £123,213 |
| 7219 7, Belam, War, Corwanch Gifford Oxfordahie Sub Dordrabie Ox10 BPN Ox100205 Freehold Houze 2 EU-VSH E7230 7220 8, Belam, War, Corwanch Gifford Oxfordahie Vale OW here Horse OX14 JL OW130205 Freehold Houze 3 M-V E7316 E7336 7330 4, Bouzer Cose, Grove Oxfordahie Vale OW here Horse OX14 4BY OW122058 Freehold Frait 1 M-V E7532 E1336 7554 19, Bradtock Way, Sutton Courtenay Oxfordahie Vale OW here Horse OX14 4BY OW22058 Freehold Frait 3 M-V E71,473 E1344 E1344 7554 19, Bradtock Way, Sutton Courtenay Oxfordahie Vale OW here Horse OX14 4BY OW22058 Freehold House 3 M-V E71,473 E1346 76534 19, Gradtock Way, Sutton Courtenay Oxfordahie Vale OW here Horse OX10 000 OW12030 Freehold House 3 M-V E73,523 E13566 76534 1, Camore Cose, Grove Oxfordahie Vale OW here Horse | 76217 | 5, Bellamy Way, Crowmarsh Gifford | Oxfordshire | South Oxfordshire | OX10 8FN | ON302059 | Freehold | Flat | 1 | MV-T | £68,116 | £123,213 |
| 72197, kellamy Way, Corownarch GiffordOxfordshieSauth OxfordshieVAID 0871VAID 082059FreeholdHouse2EU-VSH673.000762308, Bernyroft, AbirgotnOxfordshieValo 0411VAID 0743512FreeholdHouse3M-VF73.168F123.668763304, Boutch Case, GroveOxfordshieValo 041141OX43205FreeholdHaut3M-VF53.06F123.6687634019, Bradstock Way, Sutton CourtenayOxfordshieValo 04114149OX22058FreeholdHaut3M-VF73.12F123.6687654419, Bradstock Way, Sutton CourtenayOxfordshieValo 04114149OX22058FreeholdHaut3M-VF73.12F123.6687654519, Bradstock Way, Sutton CourtenayOxfordshieValo 0411416106OX104 4897OX22058FreeholdHaut3M-VF73.12F13.5687654619, Bradstock Way, Sutton CourtenayOxfordshieValo 04116106OX104 04228FreeholdHaut3M-VF73.82F13.568765564, Catrone Close, GroveOxfordshieValo 04116106OX12001OX182020FreeholdHaut3M-VF73.82F13.5687787718, Columay, BiceterOxfordshieChorwshieOX12001OX182020FreeholdHaut3M-VF73.82F13.5687787819, Columay, BiceterOxfordshieChorwshieOx120.01Ox120.12F13.52F13.568F13 | 76218 | 6, Bellamy Way, Crowmarsh Gifford | Oxfordshire | South Oxfordshire | OX10 8FN | ON302059 | Freehold | Flat | 1 | MV-T | £68,116 | £123,213 |
| 7220 8, Bularry Way, Corwarsh Gilford Ordershine Oxto Grish With Ordershine Oxto Grish With Ordershine Oxto Grish With Ordershine With Ordershine <thwith ordershine<="" th=""> With Ordershine</thwith> | 76219 | | Oxfordshire | | | | Freehold | House | 2 | EUV-SH | | |
| 76258 5, kerrycoft, Åbingdorf Mordshire Viale Of White Horse OX14 JL OM4321 Freehold House 3 M.VT F36.04 123.268 76360 Jo, Braddock Way, Sutton Courtenay Ordordshire Viale Of White Horse OX14 48V ON25058 Freehold Fate 1 M.VT F57.243 F13.248 76546 Jo, Braddock Way, Sutton Courtenay Ordordshire Viale Of White Horse OX14 48V ON25058 Freehold Fate 3 M.VT F72.443 F13.543 76537 J. Branne Crose, Grove Ordordshire Viale Of White Horse OX12 ON ON158311 Freehold House 3 M.VT F72.433 F13.543 76563 J. Cartone Crose, Grove Ordordshire Viale Of White Horse OX12 OND ON158311 Freehold House 3 M.VT F72.543 F13.543 76574 J. Cartoneway, Bicster Ordordshire Viale Of White Horse OX12 OND ON124177 Freehold House 3 M.VT F72.547 F13.543 77574 J. Cartoneway, Bicster Ordordshire Ox12 ONT <td></td> <td></td> <td></td> <td></td> <td></td> <td></td> <td></td> <td></td> <td>2</td> <td></td> <td></td> <td></td> | | | | | | | | | 2 | | | |
| 7330 4, Boucher Closs, Grove Oxfordshire Vale Of White Horse Oxf1 4 BY Oxf00 5311 Freehold House 3 M-7 E56,064 E121,883 76543 19, Bradstock Way, Sutton Courtenay Oxfordshire Vale Of White Horse OX14 4 BY ON22505 Freehold House 3 M-7 E71,17 E123,49 E123,49 76554 19, Bradstock Way, Sutton Courtenay Oxfordshire Vale Of White Horse OX14 4 BY ON22505 Freehold House 3 M-7 E71,17 E123,49 E123,49 76554 18, Ground Cressen, Grove Oxfordshire Vale Of White Horse OX12 0M ON22505 Freehold House 3 M-7 E72,832 E133,46 76854 11, Cauroex Closs, Grove Oxfordshire Vale Of White Horse OX12 0M ON18927 Freehold House 3 M-7 E72,832 E153,56 76854 11, Cauroex B, Ecster Oxfordshire Cale Of White Horse OX12 0M ON18927 Freehold House 3 M-7 E72,512 E133,44 77957 18, Calurut Way, Grove | | | | | | | | House | 3 | MV-T | | £135,664 |
| 7634 10. Bradstock Way, Sutton Courtenary Orderdshire Vale of White Horse 0X14 48Y 0N22505 Freehold Hot 1 WVT E50,09 E101,89 76546 10. Bradstock Way, Sutton Courtenary Orderdshire Vale of White Horse 0X14 48Y ON22505 Freehold Hat 3 MVT E71,37 E123,94 76553 7. Bradmarsh Clase, Grove Ordordshire Vale of White Horse 0X12 0M1 ON42298 Freehold House 3 MVT E74,343 E123,94 76554 4. Catmore Close, Grove Ordordshire Vale of White Horse 0X12 0M1 ON189273 Freehold House 3 MVT E74,343 E123,64 76635 11. Catmore Close, Grove Ordordshire Vale of White Horse 0X12 0M1 ON189273 Freehold House 3 MVT E72,32 E123,64 76637 12. Causeway, Bicester Ordordshire Vale of White Horse 0X12 0M1 ON189273 Freehold House 3 MVT E72,52 E133,54 76873 12. Causeway, Bicester Ordordshire Vale of White Hor | | | | | | | | | 3 | MV-T | | |
| 7654 19, Bradstock Way, Sutton Courtenay 0xfordshire Vale Of White Horse 0X14 48Y 0N22508 Freehold House 3 MVT 772,342 f132,324 7653 10, Bradstock Way, Sutton Courtenay 0xfordshire Vale Of White Horse 0X12 0NH 0N42298 Freehold House 3 MVT f77,343 f132,443 76757 13, Brunel Cosce, Grove 0xfordshire Vale Of White Horse 0X12 0NS 0N65600 Freehold House 3 MVT f78,855 f134,844 76856 4, Catroner Close, Grove 0xfordshire Vale Of White Horse 0X12 0NS 0N65600 Freehold House 3 MVT f78,852 f134,044 76872 15, Catseway, Bicester 0xfordshire Vale Of White Horse 0X12 0N 0N12477 Freehold House 3 MVT f73,862 f134,444 77057 13, Columbia Way, Grove 0xfordshire Vale Of White Horse 0X12 0N 0N12477 Freehold House 3 MVT f73,462 f133,44 77157 13, Columbia Way, Grove 0xfordshire Vale Of White | | | | | | | | | | | | |
| 76534 10A, Braditocis Way, Sutton Courteray Ordordshire Vale Of White Horse 0X14 49' 0N225058 Freehold Flat 3 M.VT F.12, 12, 12, 12, 12, 12, 12, 12, 12, 12, | | | | | | | | | = | | | |
| 7,873 7,873 18,874 Oxfordshire Vale Of White Horse 0X12 0NH 0N42288 Freehold House 3 MV-T £74,811 £135,41 7657 18,8744 Crasser, Grove 0xfordshire Vale Of White Horse 0X12 0ND 0N189173 Freehold House 3 MV-T £28,223 £150,423 76858 11, Catmore Close, Grove Oxfordshire Vale Of White Horse 0X12 0ND 0N189173 Freehold House 3 MV-T £29,221 £15,223 £150,423 £150,423 £155,44 £155,44 £155,44 £155,44 £155,44 £155,44 £155,44 £155,44 £155,44 £155,44 £155,44 £155,44 £155,44 £155,44 £155,44 £155,45 £155,45 £155, | | | | | | | | | - | | | |
| 7677 18, Brunel Crescent, Grove Oxfordshire Vale Of White Horse 0X12 0N5 0N58600 Freehold House 3 MV-T F28,855 F143,466 76858 11, Catmore Close, Grove Oxfordshire Vale Of White Horse 0X12 0ND ON1892/30 Freehold House 3 MV-T F28,855 F143,468 76858 11, Catmore Close, Grove Oxfordshire | | | | | | | | | - | | , - | |
| 76855 4, Catmore Close, Grove Oxfordshire Vale Of White Horse OX12 0ND ON18973 Freehold House 3 MV-T £82,823 £15,068 76858 11, Catmore Close, Grove Oxfordshire Vale Of White Horse OX12 0ND ON189220 Freehold House 3 MV-T £82,823 £15,068 76872 15, Causeway, Bicester Oxfordshire Cherwell OX26 6AN ON214477 Freehold Flat 2 EUV-SH £72,523 £13,94 77097 18, Collett Way, Grove Oxfordshire Vale Of White Horse OX12 0N1 ON85860 Freehold House 2 MV-T £72,523 £13,94 77153 15, Coopers Close, Littleworth Oxfordshire South Oxfordshire OX33 1UA ON213558 Freehold House 2 MV-T £83,104 £13,24 77217 1, Cossicle Mead, Blewbury Oxfordshire Vale Of White Horse OX11 9FA ON295269 Freehold House 2 MV-T £83,007 £13,24 77214 1, Cossicle Mead, Blewbury Oxfordshire Vale Of White Horse < | | | | | | | | | | | | |
| 1688 1, Caturner Close, Grove Oxfordshire Vale Of White Horse 0X12 0ND 0N189220 Freehold House 3 M-T F79, 821 F14, 522 76872 15, Causeway, Bicester Oxfordshire Cherwell 0X26 6AN 0N214477 Freehold Flat 1 EUV-SH EF7, 50F 77097 18, Collett Way, Grove Oxfordshire Vale Of White Horse 0X12 0NT 0N58640 Freehold House 3 M-T EF7, 50F 77128 3. Collett Way, Grove Oxfordshire Vale Of White Horse 0X12 0NT 0N58640 Freehold House 3 M-T EF7, 50F F112, 42 F123, 42< | | | | | | | | | | | | |
| 7687215, Causeway, BicesterOxfordshireCherwellOX26 GANON214477FreeholdFlat1EUV-SHEG7,1377697317, Causeway, BicesterOxfordshireCherwellOX26 GANON214477FreeholdFlat2EUV-SHF72,521131,947709718, Collett Way, GroveOxfordshireVale Of White HorseOX12 001ON72710FreeholdHouse2MV-TE72,521613,947715315, Coopers Close, LittleworthOxfordshireSotth OxfordshireOX33 1UAON213558FreeholdHouse2MV-TE73,060E13,3247715417, Coopers Close, LittleworthOxfordshireVale Of White HorseOX13 1VAON213558FreeholdHouse3UV-TE50,168E14,324772171, Cossicle Mead, BlewburyOxfordshireVale Of White HorseOX11 9FAON296,269FreeholdHouse3UV-TE50,304E14,300UV-TE50,304UV | | | | | | | | | | | | |
| 76873 17, Causeway, Bicester Oxfordshire Cherwell 0X26 6AN 0N214477 Freehold Flat 2 EUV-SH £75,096 7709 18, Collett Way, Grove Oxfordshire Vale Of White Horse 0X12 0X1 ONNS6640 Freehold House 3 MV-T £72,521 €113,94 77128 3, Columbia Way, Grove Oxfordshire Vale Of White Horse 0X12 0X1 ONNS6640 Freehold House 3 MV-T £60,548 £132,94 77153 15, Coopers Close, Littleworth Oxfordshire South Oxfordshire Vale Of White Horse 0X31 1UA ON213558 Freehold House 2 MV-T £60,548 £132,94 77217 1, Cossicle Mead, Blewbury Oxfordshire Vale Of White Horse 0X11 9FA ON296269 Freehold House 2 EUV-SH £14,000 F72,255 F138,08 77220 3, Cossicle Mead, Blewbury Oxfordshire Vale Of White Horse 0X11 9FA ON296269 Freehold House 2 EUV-SH £72,555 F138,08 77221 5, Cossicle Mead, Blewbury Oxfordshire <td></td> <td></td> <td></td> <td></td> <td></td> <td></td> <td></td> <td></td> <td>-</td> <td></td> <td></td> <td>1145,220</td> | | | | | | | | | - | | | 1145,220 |
| 7709718, Collett Way, GroveOxfordshireVale Of White HorseOX12 ONTONS8640FreeholdHouse3MV-T£72,521£13,194771283, Columbia Way, GroveOxfordshireVale Of White HorseOX12 OQON72710FreeholdHouse2MV-T£69,548£61,133,247715315, Coopers Close, LittleworthOxfordshireSouth OxfordshireOX33 1UAON213558FreeholdHouse2MV-T£69,548£61,33,24772171, Cossicle Mead, BlewburyOxfordshireVale Of White HorseOX11 9FAON296269FreeholdHouse3EUV-SH£81,000772183, Cossicle Mead, BlewburyOxfordshireVale Of White HorseOX11 9FAON296269FreeholdHouse2EUV-SH£43,000772193, Cossicle Mead, BlewburyOxfordshireVale Of White HorseOX11 9FAON296269FreeholdHouse2EUV-SH£72,525£138,08772204, Cossicle Mead, BlewburyOxfordshireVale Of White HorseOX11 9FAON296269FreeholdHouse2EUV-SH£72,525£138,08772246, Cossicle Mead, BlewburyOxfordshireVale Of White HorseOX11 9FAON296269FreeholdFlat1MV-T£60,793£111,25772246, Cossicle Mead, BlewburyOxfordshireVale Of White HorseOX11 9FAON296269FreeholdFlat1MV-T£60,793£111,25772249, Cossicle | | | | | | | | | | | | |
| 771283, Columbia Way, GroveOxfordshireVale Of White HorseOX12 OUON72710FreeholdHouse2MV-TF71,426f129,947715315, Coopers Close, LittleworthOxfordshireSouth OxfordshireOX33 1UAON213558FreeholdHouse2MV-Tf50,0548f133,247715417, Coopers Close, LittleworthOxfordshireSouth OxfordshireOX31 UAON213558FreeholdHouse2MV-Tf50,0548f133,24772171, Cossicle Mead, BlewburyOxfordshireVale Of White HorseOX11 9FAON296269FreeholdHouse3EUV-SHf80,711f169,58772182, Cossicle Mead, BlewburyOxfordshireVale Of White HorseOX11 9FAON296269FreeholdHouse2EUV-SHf81,400772204, Cossicle Mead, BlewburyOxfordshireVale Of White HorseOX11 9FAON296269FreeholdHouse2EUV-SHf81,400772215, Cossicle Mead, BlewburyOxfordshireVale Of White HorseOX11 9FAON296269FreeholdHouse2EUV-SHf81,400772226, Cossicle Mead, BlewburyOxfordshireVale Of White HorseOX11 9FAON296269FreeholdHouse2EUV-SHf81,600772237, Cossicle Mead, BlewburyOxfordshireVale Of White HorseOX11 9FAON296269FreeholdFlat1MV-TE60,793f110,60772248, Cossicle Mead, BlewburyOxf | | | | | | | | | | | | |
| 7715315, Coopers Close, LittleworthOxfordshireSouth OxfordshireOX33 1UAON213558FreeholdHouse2MV-T£69,548£13,247715417, Coopers Close, LittleworthOxfordshireSouth OxfordshireOX33 1UAON213558FreeholdHouse2MV-T£69,548£133,24772171, Cossicle Mead, BlewburyOxfordshireVale Of White HorseOX11 9FAON296269FreeholdHouse3EUV-SH£81,400772193, Cossicle Mead, BlewburyOxfordshireVale Of White HorseOX11 9FAON296269FreeholdHouse2EUV-SH£43,000772204, Cossicle Mead, BlewburyOxfordshireVale Of White HorseOX11 9FAON296269FreeholdHouse2MV-T£72,52£138,08772215, Cossicle Mead, BlewburyOxfordshireVale Of White HorseOX11 9FAON296269FreeholdHouse2MV-T£60,790£110,59772226, Cossicle Mead, BlewburyOxfordshireVale Of White HorseOX11 9FAON296269FreeholdFlat1MV-T£61,512£111,25772248, Cossicle Mead, BlewburyOxfordshireVale Of White HorseOX11 9FAON296269FreeholdFlat1MV-T£61,152£111,25772259, Cossicle Mead, BlewburyOxfordshireVale Of White HorseOX11 9FAON296269FreeholdFlat1MV-T£61,152£111,25772249, Cossicle | | | | | | | | | | | | |
| 7715417, Coopers Close, LittleworthOxfordshireSouth OxfordshireOX33 1UAON213558FreeholdHouse2MV-T£73,060£13,24772171, Cossicle Mead, BlewburyOxfordshireVale Of White HorseOX11 9FAON296269FreeholdHouse3MV-T£80,711£169,58772182, Cossicle Mead, BlewburyOxfordshireVale Of White HorseOX11 9FAON296269FreeholdHouse3EUV-SH£80,711£169,58772193, Cossicle Mead, BlewburyOxfordshireVale Of White HorseOX11 9FAON296269FreeholdHouse2MV-T£72,525£138,08772204, Cossicle Mead, BlewburyOxfordshireVale Of White HorseOX11 9FAON296269FreeholdHouse2MV-T£60,730£113,50772215, Cossicle Mead, BlewburyOxfordshireVale Of White HorseOX11 9FAON296269FreeholdHouse2MV-T£60,730£113,50772237, Cossicle Mead, BlewburyOxfordshireVale Of White HorseOX11 9FAON296269FreeholdFlat1MV-T£61,152£111,25772248, Cossicle Mead, BlewburyOxfordshireVale Of White HorseOX11 9FAON296269FreeholdFlat1MV-T£60,793£110,607722610, Cossicle Mead, BlewburyOxfordshireVale Of White HorseOX11 9FAON296269FreeholdFlat1MV-T£60,793£110,60 <tr< td=""><td></td><td></td><td></td><td></td><td></td><td></td><td></td><td></td><td></td><td></td><td></td><td></td></tr<> | | | | | | | | | | | | |
| 772171, Cossicle Mead, BlewburyOxfordshireVale Of White HorseOX11 9FAON296269FreeholdHouse3MV-T£80,711£169,58772182, Cossicle Mead, BlewburyOxfordshireVale Of White HorseOX11 9FAON296269FreeholdHouse3EUV-SH£81,400772193, Cossicle Mead, BlewburyOxfordshireVale Of White HorseOX11 9FAON296269FreeholdHouse2EUV-SH£81,400772104, Cossicle Mead, BlewburyOxfordshireVale Of White HorseOX11 9FAON296269FreeholdHouse2MV-T£72,525£138,08772215, Cossicle Mead, BlewburyOxfordshireVale Of White HorseOX11 9FAON296269FreeholdHouse2MV-T£60,790£110,59772226, Cossicle Mead, BlewburyOxfordshireVale Of White HorseOX11 9FAON296269FreeholdFlat1MV-T£60,790£110,59772237, Cossicle Mead, BlewburyOxfordshireVale Of White HorseOX11 9FAON296269FreeholdFlat1MV-T£60,793£110,59772248, Cossicle Mead, BlewburyOxfordshireVale Of White HorseOX11 9FAON296269FreeholdFlat1MV-T£60,793£110,50772259, Cossicle Mead, BlewburyOxfordshireVale Of White HorseOX11 9FAON296269FreeholdFlat1MV-T£60,793£110,507722610, Cossicle M | | | | | | | | | | | | |
| 772182, Cossicle Mead, BlewburyOxfordshireVale Of White HorseOX11 9FAON296269FreeholdHouse3EUV-SH£81,400772193, Cossicle Mead, BlewburyOxfordshireVale Of White HorseOX11 9FAON296269FreeholdHouse2EUV-SH£43,000772204, Cossicle Mead, BlewburyOxfordshireVale Of White HorseOX11 9FAON296269FreeholdHouse2MV-T£72,525£138,08772215, Cossicle Mead, BlewburyOxfordshireVale Of White HorseOX11 9FAON296269FreeholdHouse2MV-T£60,790£110,59772226, Cossicle Mead, BlewburyOxfordshireVale Of White HorseOX11 9FAON296269FreeholdFlat1MV-T£60,790£111,55772248, Cossicle Mead, BlewburyOxfordshireVale Of White HorseOX11 9FAON296269FreeholdFlat1MV-T£60,793£111,55772248, Cossicle Mead, BlewburyOxfordshireVale Of White HorseOX11 9FAON296269FreeholdFlat1MV-T£60,793£111,55772259, Cossicle Mead, BlewburyOxfordshireVale Of White HorseOX11 9FAON296269FreeholdFlat1MV-T£60,793£111,557722610, Cossicle Mead, BlewburyOxfordshireVale Of White HorseOX11 9FAON296269FreeholdFlat1MV-T£68,310£12,277722711, Cossicle Me | | | | | | | | | | | | |
| 772193, Cossicle Mead, BlewburyOxfordshireVale Of White HorseOX11 9FAON296269FreeholdHouse2EUV-SH£43,000772204, Cossicle Mead, BlewburyOxfordshireVale Of White HorseOX11 9FAON296269FreeholdHouse2MV-T£72,525£138,08772215, Cossicle Mead, BlewburyOxfordshireVale Of White HorseOX11 9FAON296269FreeholdHouse2MV-T£72,525£138,08772226, Cossicle Mead, BlewburyOxfordshireVale Of White HorseOX11 9FAON296269FreeholdHouse2MV-T£60,793£110,60772237, Cossicle Mead, BlewburyOxfordshireVale Of White HorseOX11 9FAON296269FreeholdFlat1MV-T£61,152£111,25772248, Cossicle Mead, BlewburyOxfordshireVale Of White HorseOX11 9FAON296269FreeholdFlat1MV-T£60,793£110,60772259, Cossicle Mead, BlewburyOxfordshireVale Of White HorseOX11 9FAON296269FreeholdFlat1MV-T£60,793£110,607722610, Cossicle Mead, BlewburyOxfordshireVale Of White HorseOX11 9FAON296269FreeholdFlat1MV-T£68,310£12,277722711, Cossicle Mead, BlewburyOxfordshireVale Of White HorseOX11 9FAON296269FreeholdFlat2MV-T£68,310£12,27772281 | | | | | | | | | | | | £169,580 |
| 772204, Cossicle Mead, BlewburyOxfordshireVale Of White HorseOX11 9FAON296269FreeholdHouse2MV-T£72,52£138,08772215, Cossicle Mead, BlewburyOxfordshireVale Of White HorseOX11 9FAON296269FreeholdHouse2MV-T£72,52£138,08772226, Cossicle Mead, BlewburyOxfordshireVale Of White HorseOX11 9FAON296269FreeholdFlat1MV-T£60,790£110,59772248, Cossicle Mead, BlewburyOxfordshireVale Of White HorseOX11 9FAON296269FreeholdFlat1MV-T£61,152£111,59772248, Cossicle Mead, BlewburyOxfordshireVale Of White HorseOX11 9FAON296269FreeholdFlat1MV-T£60,793£110,60772259, Cossicle Mead, BlewburyOxfordshireVale Of White HorseOX11 9FAON296269FreeholdFlat1MV-T£60,793£110,607722610, Cossicle Mead, BlewburyOxfordshireVale Of White HorseOX11 9FAON296269FreeholdFlat1MV-T£68,310£124,277722711, Cossicle Mead, BlewburyOxfordshireVale Of White HorseOX11 9FAON296269FreeholdFlat2MV-T£68,310£124,277722711, Cossicle Mead, BlewburyOxfordshireVale Of White HorseOX11 9FAON296269FreeholdFlat2MV-T£68,310£124,2777 | | | | | | | | | - | | | |
| 772215, Cossicle Mead, BlewburyOxfordshireVale Of White HorseOX11 9FAON296269FreeholdHouse2MV-T£72,52£13,08772226, Cossicle Mead, BlewburyOxfordshireVale Of White HorseOX11 9FAON296269FreeholdFlat1MV-T£60,790£110,59772237, Cossicle Mead, BlewburyOxfordshireVale Of White HorseOX11 9FAON296269FreeholdFlat1MV-T£60,790£110,59772248, Cossicle Mead, BlewburyOxfordshireVale Of White HorseOX11 9FAON296269FreeholdFlat1MV-T£60,793£110,60772259, Cossicle Mead, BlewburyOxfordshireVale Of White HorseOX11 9FAON296269FreeholdFlat1MV-T£60,793£110,607722610, Cossicle Mead, BlewburyOxfordshireVale Of White HorseOX11 9FAON296269FreeholdFlat2MV-T£68,310£12,427722711, Cossicle Mead, BlewburyOxfordshireVale Of White HorseOX11 9FAON296269FreeholdFlat2MV-T£68,310£12,427722712, Cossicle Mead, BlewburyOxfordshireVale Of White HorseOX11 9FAON296269FreeholdFlat2MV-T£68,310£12,427722612, Cossicle Mead, BlewburyOxfordshireVale Of White HorseOX11 9FAON296269FreeholdFlat2MV-T£68,310£12,4277227< | | 3, Cossicle Mead, Blewbury | Oxfordshire | Vale Of White Horse | OX11 9FA | ON296269 | Freehold | House | 2 | EUV-SH | £43,000 | |
| 772226, Cossicle Mead, BlewburyOxfordshireVale Of White HorseOX11 9FAON296269FreeholdFlat1MV-T£60,790£110,59772237, Cossicle Mead, BlewburyOxfordshireVale Of White HorseOX11 9FAON296269FreeholdFlat1MV-T£61,152£111,25772248, Cossicle Mead, BlewburyOxfordshireVale Of White HorseOX11 9FAON296269FreeholdFlat1MV-T£60,793£110,60772259, Cossicle Mead, BlewburyOxfordshireVale Of White HorseOX11 9FAON296269FreeholdFlat1MV-T£60,793£110,607722610, Cossicle Mead, BlewburyOxfordshireVale Of White HorseOX11 9FAON296269FreeholdFlat2MV-T£68,310£124,297722711, Cossicle Mead, BlewburyOxfordshireVale Of White HorseOX11 9FAON296269FreeholdFlat2MV-T£68,310£124,297722812, Cossicle Mead, BlewburyOxfordshireVale Of White HorseOX11 9FAON296269FreeholdFlat2MV-T£69,205£124,297722913, Cossicle Mead, BlewburyOxfordshireVale Of White HorseOX11 9FAON296269FreeholdFlat2MV-T£69,205£124,297722913, Cossicle Mead, BlewburyOxfordshireVale Of White HorseOX11 9FAON296269FreeholdHouse4MV-T£96,205£205,31 <td< td=""><td>77220</td><td>4, Cossicle Mead, Blewbury</td><td>Oxfordshire</td><td>Vale Of White Horse</td><td>OX11 9FA</td><td>ON296269</td><td>Freehold</td><td>House</td><td>2</td><td>MV-T</td><td>£72,525</td><td>£138,087</td></td<> | 77220 | 4, Cossicle Mead, Blewbury | Oxfordshire | Vale Of White Horse | OX11 9FA | ON296269 | Freehold | House | 2 | MV-T | £72,525 | £138,087 |
| 772237, Cossicle Mead, BlewburyOxfordshireVale Of White HorseOX11 9FAON296269FreeholdFlat1MV-T£61,152£11,25772248, Cossicle Mead, BlewburyOxfordshireVale Of White HorseOX11 9FAON296269FreeholdFlat1MV-T£60,793£110,60772259, Cossicle Mead, BlewburyOxfordshireVale Of White HorseOX11 9FAON296269FreeholdFlat1MV-T£60,793£110,607722610, Cossicle Mead, BlewburyOxfordshireVale Of White HorseOX11 9FAON296269FreeholdFlat2MV-T£68,310£124,277722711, Cossicle Mead, BlewburyOxfordshireVale Of White HorseOX11 9FAON296269FreeholdFlat2MV-T£68,310£124,277722712, Cossicle Mead, BlewburyOxfordshireVale Of White HorseOX11 9FAON296269FreeholdFlat2MV-T£68,310£124,277722812, Cossicle Mead, BlewburyOxfordshireVale Of White HorseOX11 9FAON296269FreeholdFlat2MV-T£68,318£124,297722913, Cossicle Mead, BlewburyOxfordshireVale Of White HorseOX11 9FAON296269FreeholdFlat2MV-T£68,318£124,297722913, Cossicle Mead, BlewburyOxfordshireVale Of White HorseOX11 9FAON296269FreeholdHouse4MV-T£96,206£205,91 <td< td=""><td>77221</td><td>5, Cossicle Mead, Blewbury</td><td>Oxfordshire</td><td>Vale Of White Horse</td><td>OX11 9FA</td><td>ON296269</td><td>Freehold</td><td>House</td><td>2</td><td>MV-T</td><td>£72,525</td><td>£138,087</td></td<> | 77221 | 5, Cossicle Mead, Blewbury | Oxfordshire | Vale Of White Horse | OX11 9FA | ON296269 | Freehold | House | 2 | MV-T | £72,525 | £138,087 |
| 772248, cossicle Mead, BlewburyOxfordshireVale Of White HorseOX11 9FAON296269FreeholdFlat1MV-7£60,793£110,60772259, Cossicle Mead, BlewburyOxfordshireVale Of White HorseOX11 9FAON296269FreeholdFlat1MV-7£60,793£110,607722610, Cossicle Mead, BlewburyOxfordshireVale Of White HorseOX11 9FAON296269FreeholdFlat2MV-7£68,310£124,277722711, Cossicle Mead, BlewburyOxfordshireVale Of White HorseOX11 9FAON296269FreeholdFlat2MV-7£68,318£124,277722812, Cossicle Mead, BlewburyOxfordshireVale Of White HorseOX11 9FAON296269FreeholdFlat2MV-7£68,318£124,297722913, Cossicle Mead, BlewburyOxfordshireVale Of White HorseOX11 9FAON296269FreeholdHouse4MV-7£96,206£205,917722913, Cossicle Mead, BlewburyOxfordshireVale Of White HorseOX11 9FAON296269FreeholdHouse4MV-7£96,206£205,917722913, Cossicle Mead, BlewburyOxfordshireVale Of White HorseOX11 9FAON296269FreeholdHouse4MV-7£96,206£205,917722913, Cossicle Mead, BlewburyOxfordshireVale Of White HorseOX11 9FAON296269FreeholdHouse4MV-7£96,206£205,91 <t< td=""><td>77222</td><td>6, Cossicle Mead, Blewbury</td><td>Oxfordshire</td><td>Vale Of White Horse</td><td>OX11 9FA</td><td>ON296269</td><td>Freehold</td><td>Flat</td><td>1</td><td>MV-T</td><td>£60,790</td><td>£110,596</td></t<> | 77222 | 6, Cossicle Mead, Blewbury | Oxfordshire | Vale Of White Horse | OX11 9FA | ON296269 | Freehold | Flat | 1 | MV-T | £60,790 | £110,596 |
| 77225 9, Cossicle Mead, Blewbury Oxfordshire Vale Of White Horse OX11 9FA ON296269 Freehold Flat 1 MV-T £60,793 £110,60 77226 10, Cossicle Mead, Blewbury Oxfordshire Vale Of White Horse OX11 9FA ON296269 Freehold Flat 2 MV-T £68,310 £124,27 77227 11, Cossicle Mead, Blewbury Oxfordshire Vale Of White Horse OX11 9FA ON296269 Freehold Flat 2 MV-T £68,310 £124,27 77227 12, Cossicle Mead, Blewbury Oxfordshire Vale Of White Horse OX11 9FA ON296269 Freehold Flat 2 MV-T £68,310 £124,27 77228 12, Cossicle Mead, Blewbury Oxfordshire Vale Of White Horse OX11 9FA ON296269 Freehold Flat 2 MV-T £96,206 £124,29 77229 13, Cossicle Mead, Blewbury Oxfordshire Vale Of White Horse OX11 9FA ON296269 Freehold House 4 MV-T £96,206 £124,99 77229 13, Cossicle Mead, Blewbury Oxfordshire Vale | 77223 | 7, Cossicle Mead, Blewbury | Oxfordshire | Vale Of White Horse | OX11 9FA | ON296269 | Freehold | Flat | 1 | MV-T | £61,152 | £111,255 |
| 77226 10, Cossicle Mead, Blewbury Oxfordshire Vale Of White Horse OX11 9FA ON296269 Freehold Flat 2 MV-T £68,310 £124,27 77227 11, Cossicle Mead, Blewbury Oxfordshire Vale Of White Horse OX11 9FA ON296269 Freehold Flat 2 MV-T £68,318 £124,29 77228 12, Cossicle Mead, Blewbury Oxfordshire Vale Of White Horse OX11 9FA ON296269 Freehold House 4 MV-T £96,206 £205,91 77229 13, Cossicle Mead, Blewbury Oxfordshire Vale Of White Horse OX11 9FA ON296269 Freehold House 4 MV-T £96,206 £205,91 77229 13, Cossicle Mead, Blewbury Oxfordshire Vale Of White Horse OX11 9FA ON296269 Freehold House 4 MV-T £96,206 £205,91 77229 13, Cossicle Mead, Blewbury Oxfordshire Vale Of White Horse OX11 9FA ON296269 Freehold House 4 MV-T £96,206 £205,91 | 77224 | 8, Cossicle Mead, Blewbury | Oxfordshire | Vale Of White Horse | OX11 9FA | ON296269 | Freehold | Flat | 1 | MV-T | £60,793 | £110,602 |
| 77226 10, Cossicle Mead, Blewbury Oxfordshire Vale Of White Horse OX11 9FA ON296269 Freehold Flat 2 MV-T £68,310 £124,27 77227 11, Cossicle Mead, Blewbury Oxfordshire Vale Of White Horse OX11 9FA ON296269 Freehold Flat 2 MV-T £68,318 £124,29 77228 12, Cossicle Mead, Blewbury Oxfordshire Vale Of White Horse OX11 9FA ON296269 Freehold House 4 MV-T £96,206 £205,91 77229 13, Cossicle Mead, Blewbury Oxfordshire Vale Of White Horse OX11 9FA ON296269 Freehold House 4 MV-T £96,206 £205,91 77229 13, Cossicle Mead, Blewbury Oxfordshire Vale Of White Horse OX11 9FA ON296269 Freehold House 4 MV-T £96,206 £205,91 77229 13, Cossicle Mead, Blewbury Oxfordshire Vale Of White Horse OX11 9FA ON296269 Freehold House 4 MV-T £96,206 £205,91 | 77225 | | | | | | Freehold | Flat | 1 | MV-T | | £110,602 |
| 77227 11, Cossicle Mead, Blewbury Oxfordshire Vale Of White Horse OX11 9FA ON296269 Freehold Flat 2 MV-T £68,318 £124,29 77228 12, Cossicle Mead, Blewbury Oxfordshire Vale Of White Horse OX11 9FA ON296269 Freehold House 4 MV-T £96,206 £205,91 77229 13, Cossicle Mead, Blewbury Oxfordshire Vale Of White Horse OX11 9FA ON296269 Freehold House 4 MV-T £96,206 £205,91 77229 13, Cossicle Mead, Blewbury Oxfordshire Vale Of White Horse OX11 9FA ON296269 Freehold House 4 MV-T £96,206 £205,91 | | | | | | | | | 2 | MV-T | | £124,279 |
| 77228 12, Cossicle Mead, Blewbury Oxfordshire Vale Of White Horse OX11 9FA ON296269 Freehold House 4 MV-T £96,206 £205,91 77229 13, Cossicle Mead, Blewbury Oxfordshire Vale Of White Horse OX11 9FA ON296269 Freehold House 4 MV-T £96,206 £205,91 | | | | | | | | | 2 | | | £124,294 |
| 77229 13, Cossicle Mead, Blewbury Oxfordshire Vale Of White Horse OX11 9FA ON296269 Freehold House 4 MV-T £96,206 £205,91 | | | | | | | | | - | | | £205,919 |
| | | - | | | | | | | - | | | £205,919 |
| | | | | | | | | | | | | £169,580 |
| | | _ ,, ,, , , , , , , , , , , , | o nordonni e | | 0.11 0 | 0.1200200 | | nouse | 5 | | 201,001 | 2105,500 |

| JLL |
|---------------------------------------|
| Sovereign Housing Association Limited |
| Sovereign Housing Capital Plc |
| 31 October 2019 |
| |

| New ActiveH Asset ID | Address . | | | | | | | | | | |
|----------------------|---------------------------------|-------------|---------------------|----------------------|----------------------|------------------------|------------|---------|-----------|----------|----------------------|
| | Address | County | Local Authority | Postcode | Title Number | Freehold or Leasehold? | Asset Type | Numbers | Valuation | EUV-SH | MV-T |
| 77426 | 1, Cydel Court, High Street | Oxfordshire | Cherwell | OX5 2EH | ON261422 | Leasehold | Flat | 1 | EUV-SH | £81,000 | |
| 77427 | 2, Cydel Court, High Street | Oxfordshire | Cherwell | OX5 2EH | ON261422 | Leasehold | Flat | 1 | EUV-SH | £81,000 | |
| 77429 | 4, Cydel Court, High Street | Oxfordshire | Cherwell | OX5 2EH | ON261422 | Leasehold | Flat | 1 | EUV-SH | £67,500 | |
| 77440 | 50, Daisy Bank, Abingdon | Oxfordshire | Vale Of White Horse | OX14 3TP | ON195907 | Leasehold | Flat | 2 | MV-T | £62,632 | £133,242 |
| 77441 | 10B, Daisy Bank, Abingdon | Oxfordshire | Vale Of White Horse | OX14 3TW | ON82744 | Freehold | House | 2 | MV-T | £68,450 | £124,533 |
| 77622 | 6, Duffield Close, Abingdon | Oxfordshire | Vale Of White Horse | OX14 2RS | ON75000 | Leasehold | Maisonette | 1 | MV-T | £58,321 | £106,105 |
| 77666 | 10, Duke Of York Avenue, Milton | Oxfordshire | Vale Of White Horse | OX14 4DU | ON94015 | Freehold | House | 3 | MV-T | £76,640 | £139,432 |
| 77671 | 23, Dundas Close, Abingdon | Oxfordshire | Vale Of White Horse | OX14 3UZ | ON85569 | Freehold | House | 1 | MV-T | £60,931 | £110,853 |
| 77673 | 6, Dunmore Road, Abingdon | Oxfordshire | Vale Of White Horse | OX14 1LH | ON185194 | Freehold | House | 2 | MV-T | £67,459 | £122,730 |
| 77675 | 10, Eagles, Faringdon | Oxfordshire | Vale Of White Horse | SN7 7DT | ON50918 | Freehold | House | 3 | MV-T | £76,167 | £138,573 |
| 77792 | 53, Fairfax Gate, Holton | Oxfordshire | South Oxfordshire | OX33 1QE | ON184362 | Freehold | House | 3 | MV-T | £84,763 | £154,211 |
| 77793 | 55, Fairfax Gate, Holton | Oxfordshire | South Oxfordshire | OX33 1QE | ON184362 | Freehold | House | 2 | MV-T | £80,498 | £146,452 |
| 77794 | 57, Fairfax Gate, Holton | Oxfordshire | South Oxfordshire | 0X33 1QE | ON184362 ON184362 | Freehold | House | 2 | MV-T | £80,498 | £146,452 |
| | | | | | | | | - | | | |
| 77795 | 59, Fairfax Gate, Holton | Oxfordshire | South Oxfordshire | OX33 1QE | ON184362 | Freehold | House | 2 | MV-T | £76,274 | £138,767 |
| 77796 77842 | 61, Fairfax Gate, Holton | Oxfordshire | South Oxfordshire | OX33 1QE OX12 0BD | ON184362 | Freehold Freehold | House | 3 2 | MV-T | £78,242 | £142,348 |
| | 13, Farmstead Close, Grove | Oxfordshire | Vale Of White Horse | | ON142521 | | House | | MV-T | £66,787 | £121,507 |
| 78059 | 7, Fitchett Yard, Ock Street | Oxfordshire | Vale Of White Horse | OX14 5AQ | ON220985 | Freehold | Flat | 1 | MV-T | £49,708 | £85,015 |
| 78060 | 8, Fitchett Yard, Ock Street | Oxfordshire | Vale Of White Horse | OX14 5AQ | ON220985 | Freehold | Flat | 1 | MV-T | £46,800 | £85,015 |
| 78061 | 9, Fitchett Yard, Ock Street | Oxfordshire | Vale Of White Horse | OX14 5AQ | ON220985 | Freehold | Flat | 1 | MV-T | £46,800 | £85,015 |
| 78062 | 10, Fitchett Yard, Ock Street | Oxfordshire | Vale Of White Horse | OX14 5AQ | ON220985 | Freehold | Flat | 1 | MV-T | £52,616 | £85,015 |
| 78130 | 11, Franklyn Close, Abingdon | Oxfordshire | Vale Of White Horse | OX14 1YF | ON104678 | Freehold | Flat | 1 | MV-T | £54,624 | £99,379 |
| 78318 | 1, Glebe Close, Shrivenham | Wiltshire | Vale Of White Horse | SN6 8DW | ON279779 | Leasehold | House | 3 | EUV-SH | £97,118 | |
| 78319 | 2, Glebe Close, Shrivenham | Wiltshire | Vale Of White Horse | SN6 8DW | ON279779 | Leasehold | House | 2 | EUV-SH | £85,025 | |
| 78320 | 3, Glebe Close, Shrivenham | Wiltshire | Vale Of White Horse | SN6 8DW | ON279779 | Leasehold | House | 2 | EUV-SH | £86,346 | |
| 78321 | 4, Glebe Close, Shrivenham | Wiltshire | Vale Of White Horse | SN6 8DW | ON279779 | Leasehold | Flat | 1 | EUV-SH | £63,701 | |
| 78322 | 5, Glebe Close, Shrivenham | Wiltshire | Vale Of White Horse | SN6 8DW | ON279779 | Leasehold | Flat | 1 | EUV-SH | £63,701 | |
| 78323 | 6, Glebe Close, Shrivenham | Wiltshire | Vale Of White Horse | SN6 8DW | ON279779 | Leasehold | Flat | 1 | EUV-SH | £63,701 | |
| 78324 | 7, Glebe Close, Shrivenham | Wiltshire | Vale Of White Horse | SN6 8DW | ON279779 | Leasehold | Flat | 1 | EUV-SH | £63,701 | |
| 78325 | 8, Glebe Close, Shrivenham | Wiltshire | Vale Of White Horse | SN6 8DW | ON279779 | Leasehold | Flat | 1 | EUV-SH | £63,701 | |
| 78326 | 9, Glebe Close, Shrivenham | Wiltshire | Vale Of White Horse | SN6 8DW | ON279779 | Leasehold | Flat | 1 | EUV-SH | £63,701 | |
| 78327 | 10, Glebe Close, Shrivenham | Wiltshire | Vale Of White Horse | SN6 8DW | ON279779 | Leasehold | Flat | 1 | EUV-SH | £63,701 | |
| 78328 | 11, Glebe Close, Shrivenham | Wiltshire | Vale Of White Horse | SN6 8DW | ON279779 | Leasehold | Flat | 1 | EUV-SH | £63,701 | |
| 78329 | 12, Glebe Close, Shrivenham | Wiltshire | Vale Of White Horse | SN6 8DW | ON279779 | Leasehold | House | 2 | EUV-SH | £86,346 | |
| 78330 | 13, Glebe Close, Shrivenham | Wiltshire | Vale Of White Horse | SN6 8DW | ON279779 | Leasehold | House | 2 | EUV-SH | £85,319 | |
| 78331 | 14, Glebe Close, Shrivenham | Wiltshire | Vale Of White Horse | SN6 8DW | ON279779 | Leasehold | House | 3 | EUV-SH | £108,700 | |
| 78419 | 1, Greengates, The Lees | Oxfordshire | Vale Of White Horse | SN7 7QX | ON234638 | Freehold | House | 2 | MV-T | £67,465 | £122,741 |
| 78420 | 2, Greengates, The Lees | Oxfordshire | Vale Of White Horse | SN7 7QX | ON234638 | Freehold | House | 2 | MV-T | £67,465 | £122,741 |
| 78421 | 3, Greengates, The Lees | Oxfordshire | Vale Of White Horse | SN7 7QX | ON234638 | Freehold | House | 2 | MV-T | £67,496 | £122,797 |
| 78422 | 4, Greengates, The Lees | Oxfordshire | Vale Of White Horse | SN7 7QX | ON234638 | Freehold | Flat | 2 | MV-T | £59,691 | £95,832 |
| 78423 | 5, Greengates, The Lees | Oxfordshire | Vale Of White Horse | SN7 7QX | ON234638 | Freehold | Flat | 2 | MV-T | £59,691 | £95,832 |
| 78424 | 6, Greengates, The Lees | Oxfordshire | Vale Of White Horse | SN7 7QX | ON234638 | Freehold | Flat | 1 | MV-T | £55,183 | £88,987 |
| 78425 | 7, Greengates, The Lees | Oxfordshire | Vale Of White Horse | SN7 7QX | ON234638 | Freehold | Flat | 1 | MV-T | £55,183 | £88,987 |
| 78426 | 8, Greengates, The Lees | Oxfordshire | Vale Of White Horse | SN7 7QX | ON234638 | Freehold | Flat | 1 | MV-T | £55,183 | £88,987 |
| 78427 | 9, Greengates, The Lees | Oxfordshire | Vale Of White Horse | SN7 7QX | ON234638 | Freehold | Flat | 1 | MV-T | £55,184 | £88,987 |
| 78428 | 10, Greengates, The Lees | Oxfordshire | Vale Of White Horse | SN7 7QX | ON234638 | Freehold | Flat | 1 | MV-T | £55,184 | £88,987 |
| 78429 | 11, Greengates, The Lees | Oxfordshire | Vale Of White Horse | SN7 7QX | ON234638 | Freehold | Flat | 1 | MV-T | £55,183 | £88,987 |
| 78430 | 12, Greengates, The Lees | Oxfordshire | Vale Of White Horse | SN7 7QX | ON234638 | Freehold | Flat | 1 | MV-T | £55,184 | £88,987 |
| 78431 | 13, Greengates, The Lees | Oxfordshire | Vale Of White Horse | SN7 7QX | ON234638 | Freehold | Flat | 1 | MV-T | £54,925 | £88,987 |
| 78432 | 14, Greengates, The Lees | Oxfordshire | Vale Of White Horse | SN7 7QX | ON234638 | Freehold | Flat | 1 | MV-T | £54,925 | £88,987 |
| 78486 | 16, Haines Court, Marcham | Oxfordshire | Vale Of White Horse | OX13 6PN | ON71008 | Freehold | House | 3 | MV-T | £73,569 | £157,467 |
| 78487 | 18, Haines Court, Marcham | Oxfordshire | Vale Of White Horse | OX13 6PN | ON148975 | Freehold | House | 3 | MV-T | £75,780 | £157,467 |
| 78488 | 21, Haines Court, Marcham | Oxfordshire | Vale Of White Horse | OX13 6PN | ON54029 | Freehold | House | 2 | MV-T | £71,426 | £135,664 |
| 78534 | 37, Halse Water, Didcot | Oxfordshire | South Oxfordshire | OX13 BPN OX11 7TX | ON167226 | Freehold | | 2 | MV-T | £73,188 | £135,664 £133,154 |
| | | | | | | | House | 2 | | | |
| 78535 | 39, Halse Water, Didcot | Oxfordshire | South Oxfordshire | OX11 7TX | ON167226 | Freehold | House | - | MV-T | £74,662 | £135,835 |
| 78536 | 41, Halse Water, Didcot | Oxfordshire | South Oxfordshire | OX11 7TX | ON167226 | Freehold | House | 2 | MV-T | £74,411 | £135,378 |
| 78537 | 43, Halse Water, Didcot | Oxfordshire | South Oxfordshire | OX11 7TX | ON167226 | Freehold | House | 2 | MV-T | £74,664 | £135,838 |
| | 45, Halse Water, Didcot | Oxfordshire | South Oxfordshire | OX11 7TX | ON167226 | Freehold | House | 3 | MV-T | £83,088 | £151,164 |
| 78538 78539 | 47, Halse Water, Didcot | Oxfordshire | South Oxfordshire | OX11 7TX | ON167226 | Freehold | House | 3 | MV-T | £83,088 | £151,164 |

| Valuer: | JLL |
|--------------------|---------------------------------------|
| Borrower: | Sovereign Housing Association Limited |
| Issuer: | Sovereign Housing Capital Plc |
| Date of Valuation: | 31 October 2019 |
| | |

| | | | | | | | | Bedroom | Basis of | | |
|----------------------|--|-------------|---------------------|----------------------|----------------------|------------------------|------------|---------|-----------|----------------------|----------------------|
| New ActiveH Asset ID | Address | County | Local Authority | Postcode | Title Number | Freehold or Leasehold? | Asset Type | Numbers | Valuation | EUV-SH | MV-T |
| 78540 | 49, Halse Water, Didcot | Oxfordshire | South Oxfordshire | OX11 7TX | ON167226 | Freehold | House | 3 | MV-T | £83,088 | £151,164 |
| 78541 | 51, Halse Water, Didcot | Oxfordshire | South Oxfordshire | OX11 7TX | ON167226 | Freehold | House | 3 | MV-T | £83,088 | £151,164 |
| 78744 | 5, Havers Avenue, Milton | Oxfordshire | Vale Of White Horse | OX14 4DZ | ON134976 | Freehold | House | 3 | MV-T | £84,763 | £154,211 |
| 78748 | 12, Havers Avenue, Milton | Oxfordshire | Vale Of White Horse | OX14 4DZ | ON92918 | Freehold | House | 2 | MV-T | £75,209 | £136,830 |
| 78808 | 49, Hawkins Way, Wootton | Oxfordshire | Vale Of White Horse | OX13 6LB | ON113790 | Freehold | House | 2 | MV-T | £72,927 | £135,664 |
| 78821 | 4, Hawksworth Close, Grove | Oxfordshire | Vale Of White Horse | OX12 0NU | ON58269 | Freehold | House | 2 | MV-T | £72,016 | £131,020 |
| 78823 | 23, Hawksworth Close, Grove | Oxfordshire | Vale Of White Horse | OX12 0NU | ON59087 | Freehold | House | 3 | MV-T | £70,319 | £127,934 |
| 78824 | 25, Hawksworth Close, Grove | Oxfordshire | Vale Of White Horse | OX12 0NU | ON59107 | Freehold | House | 3 | MV-T | £70,319 | £127,934 |
| 78888 | 1, Heath End, Crays Pond | Wiltshire | South Oxfordshire | RG8 7SQ | ON254069 | Freehold | House | 1 | EUV-SH | £71,264 | 2127,551 |
| 78889 | 2, Heath End, Crays Pond | Wiltshire | South Oxfordshire | RG8 7SQ | ON254069 | Freehold | House | 1 | EUV-SH | £71,264 | |
| 78890 | 3, Heath End, Crays Pond | Wiltshire | South Oxfordshire | RG8 7SQ | ON254069 | Freehold | House | 2 | EUV-SH | £80,616 | |
| 78891 | 4, Heath End, Crays Pond | Wiltshire | South Oxfordshire | RG8 75Q | ON254069 | Freehold | House | 2 | EUV-SH | £80,616 | |
| 78892 | | Wiltshire | South Oxfordshire | RG8 75Q | ON254069 | Freehold | House | 2 | EUV-SH | £79,472 | |
| | 7, Heath End, Crays Pond | | | | | | | - | | | |
| 78893 | 8, Heath End, Crays Pond | Wiltshire | South Oxfordshire | RG8 7SQ | ON254069 | Freehold | House | 3 | EUV-SH | £93,933 | |
| 79049 | 16, Hill Crescent, Finstock | Oxfordshire | West Oxfordshire | OX7 3BS | ON170648 | Freehold | House | 3 | MV-T | £77,935 | £141,790 |
| 79119 | 4, Hiskins, Wantage | Oxfordshire | Vale Of White Horse | OX12 9HU | ON51484 | Freehold | House | 2 | MV-T | £66,685 | £121,322 |
| 79378 | 4, Kennet Close, Grove | Oxfordshire | Vale Of White Horse | OX12 ONJ | ON47571 | Freehold | House | 2 | MV-T | £65,716 | £119,558 |
| 79379 | 14, Kennet Close, Grove | Oxfordshire | Vale Of White Horse | OX12 0NJ | ON46978 | Freehold | House | 2 | MV-T | £67,891 | £123,516 |
| 79380 | 21, Kennet Close, Grove | Oxfordshire | Vale Of White Horse | OX12 ONJ | ON47554 | Freehold | House | 3 | MV-T | £73,686 | £134,058 |
| 79393 | 1, Keys Court, School Lane | Oxfordshire | Cherwell | OX16 2AZ | ON285409 | Freehold | Flat | 1 | MV-T | £57,768 | £102,677 |
| 79394 | 2, Keys Court, School Lane | Oxfordshire | Cherwell | OX16 2AZ | ON285409 | Freehold | Flat | 1 | MV-T | £57,774 | £102,677 |
| 79395 | 3, Keys Court, School Lane | Oxfordshire | Cherwell | OX16 2AZ | ON285409 | Freehold | Flat | 1 | MV-T | £57,774 | £102,677 |
| 79396 | 4, Keys Court, School Lane | Oxfordshire | Cherwell | OX16 2AZ | ON285409 | Freehold | Flat | 1 | MV-T | £57,774 | £102,677 |
| 79397 | 5, Keys Court, School Lane | Oxfordshire | Cherwell | OX16 2AZ | ON285409 | Freehold | Flat | 1 | MV-T | £57,774 | £102,677 |
| 79398 | 6, Keys Court, School Lane | Oxfordshire | Cherwell | OX16 2AZ | ON285409 | Freehold | Flat | 1 | MV-T | £57,774 | £102,677 |
| 79399 | 7, Keys Court, School Lane | Oxfordshire | Cherwell | OX16 2AZ | ON285409 | Freehold | Flat | 2 | MV-T | £65,084 | £109,522 |
| 79400 | 8, Keys Court, School Lane | Oxfordshire | Cherwell | OX16 2AZ | ON285409 | Freehold | Flat | 2 | MV-T | £65,831 | £109,522 |
| 79401 | 9, Keys Court, School Lane | Oxfordshire | Cherwell | OX16 2AZ | ON285409 | Freehold | Flat | 2 | MV-T | £65,831 | £109,522 |
| 79402 | 10, Keys Court, School Lane | Oxfordshire | Cherwell | OX16 2AZ | ON285409 | Freehold | Flat | 1 | MV-T | £57,695 | £102,677 |
| 79403 | 11, Keys Court, School Lane | Oxfordshire | Cherwell | OX16 2AZ | ON285409 | Freehold | Flat | 1 | MV-T | £58,131 | £102,677 |
| 79404 | 12, Keys Court, School Lane | Oxfordshire | Cherwell | OX16 2AZ | ON285409 | Freehold | Flat | 1 | MV-T | £58,131 | £102,677 |
| 79405 | 14, Keys Court, School Lane | Oxfordshire | Cherwell | OX16 2AZ | ON285409 | Freehold | Flat | 1 | MV-T | £57,867 | £102,677 |
| 79406 | 15, Keys Court, School Lane | Oxfordshire | Cherwell | OX16 2AZ | ON285409 | Freehold | Flat | 1 | MV-T | £58,131 | £102,677 |
| 79407 | 16, Keys Court, School Lane | Oxfordshire | Cherwell | OX16 2AZ | ON285409 | Freehold | Flat | 1 | MV-T | £57,774 | £102,677 |
| 79408 | 17, Keys Court, School Lane | Oxfordshire | Cherwell | OX16 2AZ | ON285409 | Freehold | Flat | 1 | MV-T | £58,145 | £102,677 |
| 79408 | 18, Keys Court, School Lane | Oxfordshire | Cherwell | OX16 2AZ | ON285409 ON285409 | Freehold | Flat | 2 | MV-T | £65,537 | £102,877 |
| | | | | | | | | 2 | | | |
| 79410 | 19, Keys Court, School Lane | Oxfordshire | Cherwell | OX16 2AZ | ON285409 | Freehold | Flat | | MV-T | £66,200 | £109,522 |
| 79411 | 20, Keys Court, School Lane | Oxfordshire | Cherwell | OX16 2AZ | ON285409 | Freehold | Flat | 2 | EUV-SH | £71,900 | |
| 79412 | 21, Keys Court, School Lane | Oxfordshire | Cherwell | OX16 2AZ | ON285409 | Freehold | Flat | 1 | MV-T | £58,145 | £102,677 |
| 79413 | 22, Keys Court, School Lane | Oxfordshire | Cherwell | OX16 2AZ | ON285409 | Freehold | Flat | 1 | MV-T | £58,131 | £102,677 |
| 79414 | 23, Keys Court, School Lane | Oxfordshire | Cherwell | OX16 2AZ | ON285409 | Freehold | Flat | 1 | MV-T | £58,131 | £102,677 |
| 79415 | 24, Keys Court, School Lane | Oxfordshire | Cherwell | OX16 2AZ | ON285409 | Freehold | Flat | 1 | MV-T | £58,137 | £102,677 |
| 79416 | 25, Keys Court, School Lane | Oxfordshire | Cherwell | OX16 2AZ | ON285409 | Freehold | Flat | 1 | MV-T | £58,145 | £102,677 |
| 79417 | 26, Keys Court, School Lane | Oxfordshire | Cherwell | OX16 2AZ | ON285409 | Freehold | Flat | 1 | MV-T | £57,774 | £102,677 |
| 79418 | 27, Keys Court, School Lane | Oxfordshire | Cherwell | OX16 2AZ | ON285409 | Freehold | Flat | 1 | MV-T | £58,131 | £102,677 |
| 79419 | 28, Keys Court, School Lane | Oxfordshire | Cherwell | OX16 2AZ | ON285409 | Freehold | Flat | 2 | MV-T | £65,470 | £109,522 |
| 79420 | 29, Keys Court, School Lane | Oxfordshire | Cherwell | OX16 2AZ | ON285409 | Freehold | Flat | 2 | MV-T | £65,831 | £109,522 |
| 79421 | 30, Keys Court, School Lane | Oxfordshire | Cherwell | OX16 2AZ | ON285409 | Freehold | Flat | 2 | EUV-SH | £59,900 | |
| 79422 | 31, Keys Court, School Lane | Oxfordshire | Cherwell | OX16 2AZ | ON285409 | Freehold | Flat | 1 | MV-T | £57,774 | £102,677 |
| 79450 | Flat 1, Regis Place, Kings Close, Letcombe Regis | Oxfordshire | Vale Of White Horse | OX12 9JF | ON155701 | Freehold | Flat | 1 | MV-T | £55,183 | £100,396 |
| 79457 | Flat 2, Regis Place, Kings Close, Letcombe Regis | Oxfordshire | Vale Of White Horse | OX12 9JF | ON155701 | Freehold | Flat | 1 | MV-T | £55,183 | £100,396 |
| 79466 | Flat 3, Regis Place, Kings Close, Letcombe Regis | Oxfordshire | Vale Of White Horse | OX12 9JF | ON155701 | Freehold | Flat | 1 | MV-T | £55,184 | £100,399 |
| 79467 | Flat 4, Regis Place, Kings Close, Letcombe Regis | Oxfordshire | Vale Of White Horse | OX12 9JF | ON155701 | Freehold | Flat | 1 | MV-T | £55,183 | £100,396 |
| 80030 | 1, Magnette Close, Abingdon | Oxfordshire | Vale Of White Horse | OX14 3PU | ON231171 | Freehold | Flat | 2 | MV-T | £62,632 | £133,242 |
| 80030 | 2, Magnette Close, Abingdon | Oxfordshire | Vale Of White Horse | OX14 3PU | ON231171 ON231171 | Freehold | Flat | 2 | MV-T | £119,894 | £162,002 |
| 80032 | 3, Magnette Close, Abingdon | Oxfordshire | Vale Of White Horse | OX14 3PU OX14 3PU | ON231171 ON231171 | Freehold | Flat | 2 | MV-T | £62,629 | £102,002 £133,242 |
| 80032 | 4, Magnette Close, Abingdon | Oxfordshire | Vale Of White Horse | OX14 3PU OX14 3PU | ON231171 ON231171 | Freehold | Flat | 2 | MV-T | £126,828 | £155,242 £171,372 |
| 80033 | 5, Magnette Close, Abingdon | Oxfordshire | Vale Of White Horse | OX14 3PU OX14 3PU | ON231171 ON231171 | Freehold | Flat | 2 | MV-T | £126,828 £136,394 | £171,372 £184,296 |
| | 3. IVIDENELLE CLOSE, ADITIZION | oxtorasnire | vale of white Horse | UX14 3PU | UN2311/1 | rieenola | ríat | 2 | IVI V-I | £130,394 | £184,296 |

| Valuer: | JLL |
|--------------------|---------------------------------------|
| Borrower: | Sovereign Housing Association Limited |
| Issuer: | Sovereign Housing Capital Plc |
| Date of Valuation: | 31 October 2019 |

| | | | | | | | | Bedroom | Basis of | | |
|----------------------|--|-------------|--|----------------------|----------------------|------------------------|------------|---------|-----------|----------------------|----------------------|
| New ActiveH Asset ID | Address | County | Local Authority | Postcode | Title Number | Freehold or Leasehold? | Asset Type | Numbers | Valuation | EUV-SH | MV-T |
| 80035 | 6, Magnette Close, Abingdon | Oxfordshire | Vale Of White Horse | OX14 3PU | ON231171 | Freehold | Flat | 2 | MV-T | £124,768 | £168,587 |
| 80036 | 7, Magnette Close, Abingdon | Oxfordshire | Vale Of White Horse | OX14 3PU | ON231171 | Freehold | Flat | 2 | MV-T | £62,399 | £133,242 |
| 80037 | 8, Magnette Close, Abingdon | Oxfordshire | Vale Of White Horse | OX14 3PU | ON231171 | Freehold | Flat | 2 | MV-T | £62,629 | £133,242 |
| 80038 | 9, Magnette Close, Abingdon | Oxfordshire | Vale Of White Horse | OX14 3PU | ON231171 | Freehold | Flat | 2 | MV-T | £62,632 | £133,242 |
| 80039 | 10, Magnette Close, Abingdon | Oxfordshire | Vale Of White Horse | OX14 3PU | ON231171 | Freehold | Flat | 2 | MV-T | £136,394 | £184,296 |
| 80040 | 11, Magnette Close, Abingdon | Oxfordshire | Vale Of White Horse | OX14 3PU | ON231171 | Freehold | Flat | 2 | MV-T | £62,629 | £133,242 |
| 80041 | 12, Magnette Close, Abingdon | Oxfordshire | Vale Of White Horse | OX14 3PU | ON231171 | Freehold | Flat | 2 | MV-T | £62,632 | £133,242 |
| 80042 | 13, Magnette Close, Abingdon | Oxfordshire | Vale Of White Horse | OX14 3PU | ON264467 | Freehold | House | 4 | MV-T | £136,828 | £198,835 |
| 80043 | 14, Magnette Close, Abingdon | Oxfordshire | Vale Of White Horse | OX14 3PU | ON264467 | Freehold | House | 4 | MV-T | £195,375 | £263,992 |
| 80044 | 15, Magnette Close, Abingdon | Oxfordshire | Vale Of White Horse | OX14 3PU | ON264467 | Freehold | House | 4 | MV-T | £136,828 | £198,835 |
| 80045 | 16, Magnette Close, Abingdon | Oxfordshire | Vale Of White Horse | OX14 3PU | ON264467 | Freehold | House | 4 | MV-T | £136,828 | £198,835 |
| 80046 | 17, Magnette Close, Abingdon | Oxfordshire | Vale Of White Horse | OX14 3PU | ON264467 | Freehold | Flat | 2 | MV-T | £100,733 | £136,699 |
| 80047 | 18, Magnette Close, Abingdon | Oxfordshire | Vale Of White Horse | OX14 3PU | ON264467 | Freehold | Flat | 2 | MV-T | £94,070 | £136,699 |
| 80048 | 19, Magnette Close, Abingdon | Oxfordshire | Vale Of White Horse | OX14 3PU | ON264467 | Freehold | Flat | 2 | MV-T | £124,768 | £168,587 |
| 80049 | 20, Magnette Close, Abingdon | Oxfordshire | Vale Of White Horse | OX14 3PU | ON264467 | Freehold | Flat | 2 | MV-T | £127,650 | £172,481 |
| 80050 | 21, Magnette Close, Abingdon | Oxfordshire | Vale Of White Horse | OX14 3PU | ON264467 | Freehold | Flat | 2 | MV-T | £100,733 | £136,699 |
| 80051 | 22, Magnette Close, Abingdon | Oxfordshire | Vale Of White Horse | OX14 3PU | ON264467 | Freehold | Flat | 2 | MV-T | £120,259 | £162,495 |
| 80052 | 23, Magnette Close, Abingdon | Oxfordshire | Vale Of White Horse | OX14 3PU | ON264467 | Freehold | Flat | 1 | MV-T | £94,070 | £136,699 |
| 80053 | 24, Magnette Close, Abingdon | Oxfordshire | Vale Of White Horse | OX14 3PU | ON264467 ON264468 | Freehold | Flat | 2 | MV-T | £98,374 | £136,699 |
| 80053 | 25, Magnette Close, Abingdon | Oxfordshire | Vale Of White Horse | OX14 3PU | ON264468 | Freehold | Flat | 2 | MV-T | £98,374 £98,374 | £136,699 |
| 80055 | | Oxfordshire | | OX14 3PU | ON264468 | Freehold | Flat | 1 | MV-T | £103,161 | |
| 80055 | 26, Magnette Close, Abingdon 27, Magnette Close, Abingdon | Oxfordshire | Vale Of White Horse Vale Of White Horse | OX14 3PU OX14 3PU | ON264468 ON264468 | Freehold | Flat | 2 | MV-T | £103,161 £128,798 | £139,392 £174,032 |
| 80057 | 28, Magnette Close, Abingdon | Oxfordshire | Vale Of White Horse | OX14 3PU | ON264468 | Freehold | Flat | 2 | MV-T | £139,184 | £174,052 £188,067 |
| 80058 | | | | | | | Flat | 2 | | £139,184 £98,374 | |
| | 29, Magnette Close, Abingdon | Oxfordshire | Vale Of White Horse | OX14 3PU | ON264468 | Freehold | | _ | MV-T | - | £136,699 |
| 80059 | 30, Magnette Close, Abingdon | Oxfordshire | Vale Of White Horse | OX14 3PU | ON264468 | Freehold | Flat | 2 | MV-T | £128,197 | £173,221 |
| 80060 | 31, Magnette Close, Abingdon | Oxfordshire | Vale Of White Horse | OX14 3PU | ON264468 | Freehold | Flat | 2 | MV-T | £98,374 | £136,699 |
| 80061 | 32, Magnette Close, Abingdon | Oxfordshire | Vale Of White Horse | OX14 3PU | ON264468 | Freehold | Flat | 2 | MV-T | £98,374 | £136,699 |
| 80062 | 33, Magnette Close, Abingdon | Oxfordshire | Vale Of White Horse | OX14 3PU | ON264468 | Freehold | Flat | 2 | MV-T | £98,374 | £136,699 |
| 80063 | 34, Magnette Close, Abingdon | Oxfordshire | Vale Of White Horse | OX14 3PU | ON264468 | Freehold | Flat | 2 | MV-T | £98,374 | £136,699 |
| 80064 | 35, Magnette Close, Abingdon | Oxfordshire | Vale Of White Horse | OX14 3PU | ON264468 | Freehold | Flat | 2 | MV-T | £98,374 | £136,699 |
| 80159 | 1, Mallow Close, Southmoor | Oxfordshire | Vale Of White Horse | OX13 5FN | ON310787 | Freehold | House | 2 | EUV-SH | £95,700 | |
| 80160 | 2, Mallow Close, Southmoor | Oxfordshire | Vale Of White Horse | OX13 5FN | ON310787 | Freehold | House | 2 | EUV-SH | £94,500 | |
| 80161 | 3, Mallow Close, Southmoor | Oxfordshire | Vale Of White Horse | OX13 5FN | ON310787 | Freehold | House | 2 | EUV-SH | £118,125 | |
| 80162 | 4, Mallow Close, Southmoor | Oxfordshire | Vale Of White Horse | OX13 5FN | ON310787 | Freehold | House | 2 | EUV-SH | £118,125 | |
| 80163 | 5, Mallow Close, Southmoor | Oxfordshire | Vale Of White Horse | OX13 5FN | ON310787 | Freehold | House | 2 | EUV-SH | £118,125 | |
| 80164 | 6, Mallow Close, Southmoor | Oxfordshire | Vale Of White Horse | OX13 5FN | ON310787 | Freehold | House | 2 | EUV-SH | £118,125 | |
| 80165 | 7, Mallow Close, Southmoor | Oxfordshire | Vale Of White Horse | OX13 5FN | ON310787 | Freehold | House | 2 | EUV-SH | £118,125 | |
| 80166 | 8, Mallow Close, Southmoor | Oxfordshire | Vale Of White Horse | OX13 5FN | ON310787 | Freehold | House | 2 | EUV-SH | £118,125 | |
| 80167 | 9, Mallow Close, Southmoor | Oxfordshire | Vale Of White Horse | OX13 5FN | ON310787 | Freehold | House | 2 | EUV-SH | £118,125 | |
| 80168 | 10, Mallow Close, Southmoor | Oxfordshire | Vale Of White Horse | OX13 5FN | ON310787 | Freehold | House | 2 | EUV-SH | £118,125 | |
| 80169 | 11, Mallow Close, Southmoor | Oxfordshire | Vale Of White Horse | OX13 5FN | ON310787 | Freehold | House | 2 | EUV-SH | £118,125 | |
| 80170 | 12, Mallow Close, Southmoor | Oxfordshire | Vale Of White Horse | OX13 5FN | ON310787 | Freehold | House | 2 | EUV-SH | £95,700 | |
| 80171 | 14, Mallow Close, Southmoor | Oxfordshire | Vale Of White Horse | OX13 5FN | ON310787 | Freehold | House | 2 | EUV-SH | £95,700 | |
| 80205 | 6, Marines Drive, Faringdon | Oxfordshire | Vale Of White Horse | SN7 7UG | ON35304 | Freehold | House | 3 | MV-T | £69,541 | £126,518 |
| 80206 | 8, Marines Drive, Faringdon | Oxfordshire | Vale Of White Horse | SN7 7UG | BK125385 | Freehold | House | 3 | MV-T | £71,893 | £130,796 |
| 80207 | 12, Marines Drive, Faringdon | Oxfordshire | Vale Of White Horse | SN7 7UG | ON160276 | Freehold | House | 3 | MV-T | £69,215 | £125,925 |
| 80208 | 20, Marines Drive, Faringdon | Oxfordshire | Vale Of White Horse | SN7 7UG | BK128256 | Freehold | House | 3 | MV-T | £73,719 | £134,119 |
| 80210 | 34, Marines Drive, Faringdon | Oxfordshire | Vale Of White Horse | SN7 7UG | ON35466 | Freehold | House | 3 | MV-T | £72,947 | £132,715 |
| 80213 | 45, Marines Drive, Faringdon | Oxfordshire | Vale Of White Horse | SN7 7UG | ON48746 | Freehold | House | 3 | MV-T | £72,282 | £131,505 |
| 80215 | 54, Marines Drive, Faringdon | Oxfordshire | Vale Of White Horse | SN7 7UG | ON38563 | Freehold | House | 3 | MV-T | £71,870 | £130,754 |
| 80217 | 104, Marines Drive, Faringdon | Oxfordshire | Vale Of White Horse | SN7 7UG | ON50779 | Freehold | House | 3 | MV-T | £78,043 | £141,986 |
| 80218 | 106, Marines Drive, Faringdon | Oxfordshire | Vale Of White Horse | SN7 7UG | ON49088 | Freehold | House | 3 | MV-T | £78,156 | £142,192 |
| 80219 | 108, Marines Drive, Faringdon | Oxfordshire | Vale Of White Horse | SN7 7UG | ON50250 | Freehold | House | 3 | MV-T | £78,156 | £142,192 |
| 80363 | 1, Marns Hey, Stockham Way | Oxfordshire | Vale Of White Horse | OX12 9BJ | ON209650 | Freehold | House | 2 | MV-T | £66,083 | £120,227 |
| 80364 | 2, Marns Hey, Stockham Way | Oxfordshire | Vale Of White Horse | OX12 9BJ | ON209650 | Freehold | House | 2 | MV-T | £67,465 | £122,741 |
| 80365 | 3, Marns Hey, Stockham Way | Oxfordshire | Vale Of White Horse | OX12 9BJ | ON209650 | Freehold | House | 2 | MV-T | £67,465 | £122,741 |
| 80366 | 5, Marns Hey, Stockham Way | Oxfordshire | Vale Of White Horse | OX12 9BJ | ON209650 | Freehold | House | 2 | MV-T | £64,358 | £117,087 |
| 80367 | 6, Marns Hey, Stockham Way | Oxfordshire | Vale Of White Horse | OX12 9BJ | ON209650 | Freehold | House | 2 | MV-T | £67,465 | £122,741 |
| | | | | | | | | | | | |

| Valuer: | JLL |
|--------------------|---------------------------------------|
| Borrower: | Sovereign Housing Association Limited |
| Issuer: | Sovereign Housing Capital Plc |
| Date of Valuation: | 31 October 2019 |
| | |

| Instruction Outery Load failures Particle Instruction Name | | | | | | | | | Bedroom | Basis of | | | | | | | | | | | | | | | | | | | | | | | | | | | | | | | | | | | | | | | | | | | | | | | | | | | | | | | | | | | | | | | | | | | | | | | | | | | | | | | | | | | | | | | | | | | | | | | | | | | | | | | | | | | | | | | | | | | | | | | |
|--|----------------------|-------------------------------------|--------------|---------------------|----------|--------------|------------------------|------------|---------|-----------|----------|----------|--|--|--|--|--|--|--|--|--|--|--|--|--|---|--|--|--|--|--|--|--|--|--|--|--|--|--|--|--|--|--|--|--|--|--|--|--|--|----------|--|--|--|--|--|--|--|--|--|--|--|--|--|--|--|--|--|--|--|--|--|--|---|--|--|--|---|--|--|--|--|--|--|--|--|--|--|--|--|--|--|--|--|--|--|--|--|--|--|--|--|--|---|--|--|--|--|--|--|--|--|--|--|--|--|--|-------|--------------------------|--------------|---------------------|----------|----------|----------|-------|---|--------|---------|----------|
| 88891AmenColumbreColumbre0.019Mode <th>New ActiveH Asset ID</th> <th>Address</th> <th>County</th> <th>Local Authority</th> <th>Postcode</th> <th>Title Number</th> <th>Freehold or Leasehold?</th> <th>Asset Type</th> <th>Numbers</th> <th>Valuation</th> <th>EUV-SH</th> <th>MV-T</th> | New ActiveH Asset ID | Address | County | Local Authority | Postcode | Title Number | Freehold or Leasehold? | Asset Type | Numbers | Valuation | EUV-SH | MV-T | | | | | | | | | | | | | | | | | | | | | | | | | | | | | | | | | | | | | | | | | | | | | | | | | | | | | | | | | | | | | | | | | | | | | | | | | | | | | | | | | | | | | | | | | | | | | | | | | | | | | | | | | | | | | | | | | | | | | |
| 8.Mem9.Mem key, Saxbar WeyOctobeleVery Of Wint Ixry02.12 MI02.128/MI <th< td=""><td>80368</td><td>7, Marns Hey, Stockham Way</td><td></td><td></td><td>OX12 9BJ</td><td>ON209650</td><td>Freehold</td><td>House</td><td></td><td>MV-T</td><td>£67,465</td><td>£122,741</td></th<> | 80368 | 7, Marns Hey, Stockham Way | | | OX12 9BJ | ON209650 | Freehold | House | | MV-T | £67,465 | £122,741 | | | | | | | | | | | | | | | | | | | | | | | | | | | | | | | | | | | | | | | | | | | | | | | | | | | | | | | | | | | | | | | | | | | | | | | | | | | | | | | | | | | | | | | | | | | | | | | | | | | | | | | | | | | | | | | | | | | | | |
| 801210. Numley, Sachum YangOrdersityVery Of Witchigon01.12 80.00.00050rendedNerget2Numl77.2010.100801310. Numley, Sachum Yang00.00050Very Of Witchigon00.00050Very Of Witchigon00.00050Feeded10.000710. | 80369 | 8, Marns Hey, Stockham Way | Oxfordshire | Vale Of White Horse | OX12 9BJ | ON209650 | Freehold | House | 2 | MV-T | £67,465 | £122,741 | | | | | | | | | | | | | | | | | | | | | | | | | | | | | | | | | | | | | | | | | | | | | | | | | | | | | | | | | | | | | | | | | | | | | | | | | | | | | | | | | | | | | | | | | | | | | | | | | | | | | | | | | | | | | | | | | | | | | |
| MD11Lb. Nurshing, Sachard WargeOchesingWord With SingD12 80.D002561FradedFradedLargebox2MoT7.2.2Life.00MD21Lb. Nurshing, Sachard WargeboxMilleinWord With SingD714D10240FradedLargebox3MoTD714D10240MD21MilleinWord With SingD774D10247FradedHeats1MoTD710D10240MD21MilleinWord With SingD774D10247D10247Heats1MoTD10240D10240MD21MilleinMilleinWord With SingD10247D10247Heats1UNAD10240D10240MD21Millein <td>80370</td> <td>9, Marns Hey, Stockham Way</td> <td>Oxfordshire</td> <td>Vale Of White Horse</td> <td>OX12 9BJ</td> <td>ON209650</td> <td>Freehold</td> <td>House</td> <td>2</td> <td>MV-T</td> <td>£67,465</td> <td>£122,741</td> | 80370 | 9, Marns Hey, Stockham Way | Oxfordshire | Vale Of White Horse | OX12 9BJ | ON209650 | Freehold | House | 2 | MV-T | £67,465 | £122,741 | | | | | | | | | | | | | | | | | | | | | | | | | | | | | | | | | | | | | | | | | | | | | | | | | | | | | | | | | | | | | | | | | | | | | | | | | | | | | | | | | | | | | | | | | | | | | | | | | | | | | | | | | | | | | | | | | | | | | |
| MD721, Norts, Scothar WyOnderlowVoid OWN-HWOx1291OnD0050FranceIntegrator2Nort7, 22, 16, 55, 16, 15, 15, 15, 15, 15, 15, 15, 15, 15, 15 | 80371 | | | | | | | | 2 | MV-T | | | | | | | | | | | | | | | | | | | | | | | | | | | | | | | | | | | | | | | | | | | | | | | | | | | | | | | | | | | | | | | | | | | | | | | | | | | | | | | | | | | | | | | | | | | | | | | | | | | | | | | | | | | | | | | | | | | | | | | |
| 21)21)Abded Wis, Ford, KorniganOlded Wis (Ford Wis (| | | | | | | | | 2 | | | | | | | | | | | | | | | | | | | | | | | | | | | | | | | | | | | | | | | | | | | | | | | | | | | | | | | | | | | | | | | | | | | | | | | | | | | | | | | | | | | | | | | | | | | | | | | | | | | | | | | | | | | | | | | | | | | | | | | | |
| BAD2A. Macor Wr. FerriganMultimeWater | | | | | | | | - | 2 | | | | | | | | | | | | | | | | | | | | | | | | | | | | | | | | | | | | | | | | | | | | | | | | | | | | | | | | | | | | | | | | | | | | | | | | | | | | | | | | | | | | | | | | | | | | | | | | | | | | | | | | | | | | | | | | | | | | | | | | |
| Bh216. Made wig / aregin of a set of a s | | | | | | | | | | | | | | | | | | | | | | | | | | | | | | | | | | | | | | | | | | | | | | | | | | | | | | | | | | | | | | | | | | | | | | | | | | | | | | | | | | | | | | | | | | | | | | | | | | | | | | | | | | | | | | | | | | | | | | | | | | | | | | | | | |
| Bible B | | | | | | | | | | | | | | | | | | | | | | | | | | | | | | | | | | | | | | | | | | | | | | | | | | | | | | | | | | | | | | | | | | | | | | | | | | | | | | | | | | | | | | | | | | | | | | | | | | | | | | | | | | | | | | | | | | | | | | | | | | | | | | | | | |
| BitAdA. Mallager Back WallagedObdenby ControlSuch Gardenby Such GardenbyOx12 High ControlPredocHeatQHeatHeatHeatHeatHeatHeatHeatHeatHeatHea | | | | | | | | | | | | | | | | | | | | | | | | | | | | | | | | | | | | | | | | | | | | | | | | | | | | | | | | | | | | | | | | | | | | | | | | | | | | | | | | | | | | | | | | | | | | | | | | | | | | | | | | | | | | | | | | | | | | | | | | | | | | | | | | | |
| BitAdS.M. Malegori Add. Wallageri Add. W | | | | | | | | | | | | 2123,103 | | | | | | | | | | | | | | | | | | | | | | | | | | | | | | | | | | | | | | | | | | | | | | | | | | | | | | | | | | | | | | | | | | | | | | | | | | | | | | | | | | | | | | | | | | | | | | | | | | | | | | | | | | | | | | | | | | | | | |
| Biol12, Millinger host, WeilingerOxfordshipeSoch OxfordshipeOM22234Preshol< | | | | | | | | | - | | | | | | | | | | | | | | | | | | | | | | | | | | | | | | | | | | | | | | | | | | | | | | | | | | | | | | | | | | | | | | | | | | | | | | | | | | | | | | | | | | | | | | | | | | | | | | | | | | | | | | | | | | | | | | | | | | | | | | | | |
| BioleSh. Molange hask. WallagedDefaultiveSoch OnderådeOLD2354PerediaPitalIU.V.94E45.3BIOSSh. Molange hask. WallagedDefaultiveSoch OnderådeOLD137NO23554PerediaPitalIU.V.94E45.3BIOSSh. Molange hask. WallagedDefaultiveSoch OnderådeOLD137NO23554PerediaPitalIU.V.94E45.3BIOSSh. Molange hask. WallagedDefaultiveSoch OnderådeOLD137OV23554PerediaPitalIU.V.94E45.3BIOSSh. Molange hask. WallagedDefaultiveSoch OnderådeOUD17OV23554PerediaPitalIU.V.94E45.34BIOSSh. Molange hask. WallagedDefaultiveSoch OnderådeOUD17OV23554PerediaHoneIU.V.94C7.74BIOSSh. Molange hask. WallagedOuderådeSoch OnderådeOUD17OV23554PerediaHoneIU.V.94C7.74BIOSSh. Molange hask. WallagedOuderådeSoch OnderådeOUD17OV23554PerediaHoneIU.V.94C7.74BIOSSh. Molange hask. WallagedOuderådeSoch OnderådeOUD17OV23554PerediaHoneIU.V.94U.V.94U.V.94BIOSSh. Molange hask. WallagedOuderådeSoch OnderådeOUD17OV23554PerediaHoneIU.V.94U.V.94U.V.94BIOSSh. Molange hask. WallagedO | | | | | | | | | - | | | | | | | | | | | | | | | | | | | | | | | | | | | | | | | | | | | | | | | | | | | | | | | | | | | | | | | | | | | | | | | | | | | | | | | | | | | | | | | | | | | | | | | | | | | | | | | | | | | | | | | | | | | | | | | | | | | | | | | | |
| 85865, Millingen haz, Willingen haz, Wil | | | | | | | | | • | | | | | | | | | | | | | | | | | | | | | | | | | | | | | | | | | | | | | | | | | | | | | | | | | | | | | | | | | | | | | | | | | | | | | | | | | | | | | | | | | | | | | | | | | | | | | | | | | | | | | | | | | | | | | | | | | | | | | | | | |
| 805055, Milligen hazi, WallegroupOndorbineSouth OxfordshireOX10 BFON23554FreeholdFirle1U,VU,VU805157, Milligen hazi, WallegroupOxfordshireSouth OxfordshireOX10 BFON23554FreeholdFirle1U,VUU | | | | | | | | | | | | | | | | | | | | | | | | | | | | | | | | | | | | | | | | | | | | | | | | | | | | | | | | | | | | | | | | | | | | | | | | | | | | | | | | | | | | | | | | | | | | | | | | | | | | | | | | | | | | | | | | | | | | | | | | | | | | | | | | | |
| 86.50 57. Milligen kodd, Wallingerd Oxfordine Sund) Sofdedake 0X10 BFF 0V23554 Freehold Fall 1 BU/S4 65.403 80636 63. Milligen kodd, Wallingerd Oxfordine Sund) Sofdedake 0X10 BFF 0V23554 Freehold Fall 1 BU/S4 65.403 8064 63. Milligen kodd, Wallingerd Oxfordine Sund) Addredake 0X10 BFF 0V32554 Freehold Hous 2 BU/S4 C77.45 V 8065 63. Milligen kodd, Wallingerd Oxfordine Sund) Addredake 0X10 BFF 0V32554 Freehold Hous 2 BU/S4 C77.45 V 8066 63. Milligen kodd, Wallingerd Oxfordine Sund) Addredake 0X10 BFF 0V32554 Freehold Hous 2 BU/S4 C77.45 V 8066 73. Milligen kodd, Wallingerd Oxfordine Sund) Addredake 0X10 BFF 0V32554 Freehold Hous 2 BU/S4 C77.45 V 8164 73. Milligen kodd, Wallingerd Oxfordine Vall OfWalline Kodd X10 BFF 0V32554 Freehold Hous | | | | | | | | | - | | | | | | | | | | | | | | | | | | | | | | | | | | | | | | | | | | | | | | | | | | | | | | | | | | | | | | | | | | | | | | | | | | | | | | | | | | | | | | | | | | | | | | | | | | | | | | | | | | | | | | | | | | | | | | | | | | | | | | | | |
| BB52 57. Millington Road, Wallington Oxfordshire South Oxfordshire OX10 BFF | | | | | | | | | - | | | | | | | | | | | | | | | | | | | | | | | | | | | | | | | | | | | | | | | | | | | | | | | | | | | | | | | | | | | | | | | | | | | | | | | | | | | | | | | | | | | | | | | | | | | | | | | | | | | | | | | | | | | | | | | | | | | | | | | | |
| 886551. Minigen Road, WainigeringOxfonderingSouth OxfordshieOX10 EFOV122554FreeholdFilt1U.V.SHE6A.SH8065463. Minigen Road, WainigeringOxfordshieSouth OxfordshieOX10 EFOV122554FreeholdHouse2U.V.SHC77.388065663. Minigen Road, WainigeringOxfordshieSouth OxfordshieOX10 EFOV122554FreeholdHouse2U.V.SHC77.388065663. Minigen Road, WainigeringOxfordshieSouth OxfordshieOX10 EFOV122554FreeholdHouse2U.V.SHC77.388065673. Minigen Road, WainigeringOxfordshieSouth OxfordshieOX10 EFOV122554FreeholdHouse2U.V.SHC77.388065073. Minigen Road, WainigeringOxfordshieSouth OxfordshieOX10 EFOV122554FreeholdHouse2U.V.SHC77.388065173. Minigen Road, WainigeringOxfordshieSouth OxfordshieOX10 EFOV122554FreeholdHouse2U.V.SHC77.388065273. Minigen Road, WainigeringOxfordshieSouth OxfordshieOX10 EFOX12357FreeholdHouse2U.V.SHC77.388065463. OxfordshieSouth OxfordshieSouth OxfordshieOX12 EFOX12357FreeholdHouse2U.V.SHC77.388065473. Minigen Road, WainigeringOxfordshieSouth OxfordshieOX12 EFOX12 EFOX12 EFOX12 EF | | | | | | | | | | | | | | | | | | | | | | | | | | | | | | | | | | | | | | | | | | | | | | | | | | | | | | | | | | | | | | | | | | | | | | | | | | | | | | | | | | | | | | | | | | | | | | | | | | | | | | | | | | | | | | | | | | | | | | | | | | | | | | | | | |
| 88854 61. Millingtor Nod, Wallingford Oxfordshire South Oxfordshire Oxf0 SPF OVR22554 Freebold File 1 U.V.SP U.V.SP U.V.SP 88055 65. Millingtor Nod, Wallingford Oxfordshire South Oxfordshire OXR125F OVR22554 Freebold House 2 U.V.SP U.V. | | | | | | | | | | | | | | | | | | | | | | | | | | | | | | | | | | | | | | | | | | | | | | | | | | | | | | | | | | | | | | | | | | | | | | | | | | | | | | | | | | | | | | | | | | | | | | | | | | | | | | | | | | | | | | | | | | | | | | | | | | | | | | | | | |
| 806561, Milling moda, WallingfordOdorshineSuch OdorshineSuch | | | | | | | | | | | | | | | | | | | | | | | | | | | | | | | | | | | | | | | | | | | | | | | | | | | | | | | | | | | | | | | | | | | | | | | | | | | | | | | | | | | | | | | | | | | | | | | | | | | | | | | | | | | | | | | | | | | | | | | | | | | | | | | | | |
| 88856 61, Milling no kai, Wallingford Oxfor shine Suth Oxfor shine OX10 BF OX23554 Freehold House 2 LUX-3H F77.75 80657 67, Milling no kai, Wallingford Oxfor shine Suth Oxfor shine OX10 BF OX23554 Freehold House 2 LUX-3H F77.75 80650 71, Milling no kai, Wallingford Oxfor shine Suth Oxfor shine OX10 BF OX23554 Freehold House 2 LUX-3H F77.75 80640 77, Milling no kai, Wallingford Oxfor shine Suth Oxfor shine OX10 BF OX23554 Freehold House 2 LUX-3H F77.75 81364 6. Oxford Close, Fingston Baguite Oxfor shine Valid OWInth House OX13 SW OX23554 Freehold House 2 LUX-3H F77.75 81364 6. Oxford Close, Fingston Baguite Oxford Shine Valid OWInth House OX13 SW OX7252 Freehold House 2 LUX-3H E77.75 81364 6. Oxford Close, Fingston Baguite Oxford Shine | | | | | | | | | - | | | | | | | | | | | | | | | | | | | | | | | | | | | | | | | | | | | | | | | | | | | | | | | | | | | | | | | | | | | | | | | | | | | | | | | | | | | | | | | | | | | | | | | | | | | | | | | | | | | | | | | | | | | | | | | | | | | | | | | | |
| 8055 67, Millingen kaal, Vallingeri Ourdarbite Sauth Oxfordrive NX20 SF NX22554 Freehold House 2 EU/54 E77,34 80656 71, Millingon Rad, Vallingeri Oxfordrive South Oxfordrive NX10 SF NX22554 Freehold House 2 EU/54 E77,34 80661 73, Millingon Rad, Wallingeri Oxfordrive South Oxfordrive NX10 SF Ox722554 Freehold House 2 EU/54 E77,34 80661 73, Millingon Rad, Wallingeri Oxfordrive South Oxfordrive NX10 SF Ox722554 Freehold House 2 EU/54 E77,45 80661 75, Millingon Rad, Wallingeri Oxfordrive Null of Willit Oxfordrive Null of Willit Null OX STAN Freehold House 2 EU/54 E77,45 81564 6.0xford Coxe, Kington Rageurize Oxfordrive Vale Of Willit Honee OX13 SF ON024522 Freehold House 2 MVT E12,54 E72,84 81564 6.0xford Coxe, Kington Rageurize Oxfordrive Vale Of Willit Honee OX13 SF ON024722 Freehol | | | | | | | | | | | | | | | | | | | | | | | | | | | | | | | | | | | | | | | | | | | | | | | | | | | | | | | | | | | | | | | | | | | | | | | | | | | | | | | | | | | | | | | | | | | | | | | | | | | | | | | | | | | | | | | | | | | | | | | | | | | | | | | | | |
| B665 9, Millingen koad, Wallingerin Oxtorbite South Oxtorbite NCR BF NCR BF NR2256 Freehold House 2 EUV34 E77.37 88660 73, Millingen koad, Wallingerin Oxtorbite South Oxtorbite NCR BF NR22564 Freehold House 2 EUV34 E77.37 88661 73, Millingen koad, Wallingerin Oxtorbite South Oxtorbite NCR BF NR22554 Freehold House 2 EUV34 E77.37 88662 77, Millingen koad, Wallingerin Oxtorbite Valor Oxtorbite Notal STAF OR122554 Freehold House 2 EUV34 E77.37 81662 0.0404 Close, Kington Baguite Oxtorbite Valor Oxtorbite Notal STAF OR12554 Freehold House 2 E07.34 E77.34 81163 0.0404 Close, Kington Baguite Oxtorbite Valor Oxtorbite | | | | | | | | | | | | | | | | | | | | | | | | | | | | | | | | | | | | | | | | | | | | | | | | | | | | | | | | | | | | | | | | | | | | | | | | | | | | | | | | | | | | | | | | | | | | | | | | | | | | | | | | | | | | | | | | | | | | | | | | | | | | | | | | | |
| BRSS7, Millingfor Rod, WillingfordOrdordshireSoth OrdordshireOX10 SFFON232554FreeholdHouse2EU/V 5HC77, XBRSG73, Millingfor Rod, WillingfordOrdordshireSoth OrdordshireOX10 SFFON232554FreeholdHouse2EU/V 5HC77, XBRSG77, Millingfor Rod, WillingfordOrdordshireSoth OrdordshireOX10 SFFON232554FreeholdHouse2EU/V 5HC77, XB11625, Odord Close, Kingston BaguizeOrdordshireValo O'Mithe IorseOX13 SFYON265580FreeholdHouse2EU/V 5HEF6, 54B11645, Odord Close, Kingston BaguizeOrdordshireValo O'Mithe IorseOX13 SFYON265580FreeholdHouse2M/V 7120, 15061, 74, 74B11645, Odord Close, Kingston BaguizeOrdordshireValo O'Mithe IorseOX13 SFYON265780FreeholdHouse2M/V 7120, 15061, 74, 74B11645, Odord Close, Kingston BaguizeOrdordshireValo O'Mithe IorseOX13 SFYON263782FreeholdHouse2M/V 7120, 15011, 150 <t< td=""><td></td><td></td><td></td><td></td><td></td><td></td><td></td><td></td><td></td><td></td><td></td><td></td></t<> | | | | | | | | | | | | | | | | | | | | | | | | | | | | | | | | | | | | | | | | | | | | | | | | | | | | | | | | | | | | | | | | | | | | | | | | | | | | | | | | | | | | | | | | | | | | | | | | | | | | | | | | | | | | | | | | | | | | | | | | | | | | | | | | | |
| 886607, Millington Road, WillingfordOdordshireSouth OdordshireSOU.087FM222554FreeholdHouse2EU-SHF7.74806217, Millington Road, WillingfordObordshireSouth OdordshireN20.087FM222554FreeholdHouse2EU-SHF7.7481624, Odord Cose, Ingston BagaviteOdordshireVile Of White HorseN23.357VM222580FreeholdHouse2EU-SHF7.8481646, Odord Cose, Ingston BagaviteOdordshireVile Of White HorseN23.357VM0423800FreeholdHouse2MV-7F1.81F1.8481646, Odord Cose, Ingston BagaviteOdordshireVile Of White HorseN23.357VM040372FreeholdHouse2MV-7F1.91F1.74F1.84 <td></td> | | | | | | | | | | | | | | | | | | | | | | | | | | | | | | | | | | | | | | | | | | | | | | | | | | | | | | | | | | | | | | | | | | | | | | | | | | | | | | | | | | | | | | | | | | | | | | | | | | | | | | | | | | | | | | | | | | | | | | | | | | | | | | | | | |
| 806617, Millington Road, WillingfordOdordshireSouth OdordshireN.0.89FPreholdFreeholdHouse2FU-N3HC7.74811624, Odord Close, Kington BagunizeOdordshireVale Of White HouseVX13 SFVOM225380FreeholdHouse2FU-N3HRestord811636, Sodord Close, Kington BagunizeOdordshireVale Of White HouseVX13 SFVOM225380FreeholdHouse3EU-N3HRestord811646, Odord Close, Kington BagunizeOdordshireVale Of White HouseVX13 SFVOM804782FreeholdHouse2M-V1F12.65F22.337811668, Odord Close, Kington BagunizeOdordshireVale Of White HouseVX13 SFVOM804782FreeholdHouse3M-V1F12.65F12.838811679, Odord Close, Kington BagunizeOdordshireVale Of White HouseVX13 SFVOM804782FreeholdHouse3M-V1F12.54F | | | | | | | | | | | | | | | | | | | | | | | | | | | | | | | | | | | | | | | | | | | | | | | | | | | | | | | | | | | | | | | | | | | | | | | | | | | | | | | | | | | | | | | | | | | | | | | | | | | | | | | | | | | | | | | | | | | | | | | | | | | | | | | | | |
| 80662 7, Wilnighton Road, Wallingford Oxfordshire Valo Oxfordshire | | | | | | | | | - | | | | | | | | | | | | | | | | | | | | | | | | | | | | | | | | | | | | | | | | | | | | | | | | | | | | | | | | | | | | | | | | | | | | | | | | | | | | | | | | | | | | | | | | | | | | | | | | | | | | | | | | | | | | | | | | | | | | | | | | |
| 811529. Ardraf Case, Kington BaganizeOrder ShireVale of White HonzeOX3 SPYONX63580PrenholHouse2EUV-SH7.86.753811646. Oxford Cose, Kington BaganizeOxfordshireVale of White HonzeOX3 SPYONX63580PrenholHouse3EUV-SHETA-SH811657. Oxford Cose, Kington BaganizeOxfordshireVale of White HonzeOX3 SPYONX63580PrenholHouse2MV-HE129.10E174.454811669. Oxford Cose, Kington BaganizeOxfordshireVale of White HonzeOX3 SPYONX6782PrenholHouse3MV-HE149.50E174.454811679. Oxford Cose, Kington BaganizeOxfordshireVale of White HonzeOX3 SPYONX6782PrenholHouse3MV-HE143.52E113.5438116910. Oxford Cose, Kington BaganizeOxfordshireVale of White HonzeOX3 SPYONX6782PrenholFilt3MV-HE43.52E113.5438117114. Oxford Cose, Kington BaganizeOxfordshireVale of White HonzeOX3 SPYONX6782PrenholFilt3MV-HE43.54E143.5438117414. Oxford Cose, Kington BaganizeOxfordshireVale of White HonzeOX3 SPYONX6782PrenholFilt3MV-HE43.54E145.4268117414. Oxford Cose, Kington BaganizeOxfordshireVale of White HonzeOX3 SPYONX6782FrenholHouse2MV-HE43.54E145.426 </td <td></td> <td></td> <td></td> <td>South Oxfordshire</td> <td></td> <td></td> <td></td> <td>House</td> <td></td> <td></td> <td></td> <td></td> | | | | South Oxfordshire | | | | House | | | | | | | | | | | | | | | | | | | | | | | | | | | | | | | | | | | | | | | | | | | | | | | | | | | | | | | | | | | | | | | | | | | | | | | | | | | | | | | | | | | | | | | | | | | | | | | | | | | | | | | | | | | | | | | | | | | | | | | | | |
| 811635. Adord Close, Knapton BagouizeOrdedshireVale Of White HorseOX3 SFVONX63580FreeholdHouse2EUV-SHF76374811646. Adord Close, Knapton BagouizeOrderdshireVale Of White HorseOX3 SFVON804782FreeholdHouse4M.VTE152,012E123,012< | 80662 | 77, Millington Road, Wallingford | Oxfordshire | South Oxfordshire | | ON232554 | Freehold | House | 2 | EUV-SH | £77,745 | | | | | | | | | | | | | | | | | | | | | | | | | | | | | | | | | | | | | | | | | | | | | | | | | | | | | | | | | | | | | | | | | | | | | | | | | | | | | | | | | | | | | | | | | | | | | | | | | | | | | | | | | | | | | | | | | | | | | | |
| 811646. Jorder Lose, Angston BagupuizeOrder JoineVale Of White HorseOX3 SFYONR33 SFYONR3472FreeholdHouse3EUVXE77.65.62E22.817811666. Jorder Lose, Angston BagupuizeOrderdshireVale Of White HorseOX3 SFYON94072FreeholdHouse2MVTE12.91.0E17.454811679. Jorder Lose, Angston BagupuizeOrderdshireVale Of White HorseOX3 SFYON94072FreeholdHouse3MVTE13.63.2E13.03.28116910. Jorder Close, Kingston BagupuizeOrderdshireVale Of White HorseOX3 SFYON94072FreeholdFild1MVTE43.52.2E13.03.28117012. Jorder Close, Kingston BagupuizeOrderdshireVale Of White HorseOX13 SFYON94072FreeholdFild1MVTE43.52.2E13.528117114. Jorder Close, Kingston BagupuizeOrderdshireVale Of White HorseOX13 SFYON94072FreeholdFild1MVTE43.52.2E15.02.08117414. Jorder Close, Kingston BagupuizeOrderdshireVale Of White HorseOX13 SFYON9472FreeholdFild1MVTE43.52.2E15.02.08117414. Jorder Close, Kingston BagupuizeOrderdshireVale Of White HorseOX13 SFYON9472FreeholdFildNVTE43.52.2E15.02.08117414. Jorder Close, Kingston BagupuizeOrderdshireVale Of White HorseOX13 SFYON9472.2Freehold <t< td=""><td></td><td></td><td></td><td></td><td></td><td></td><td></td><td>House</td><td></td><td></td><td></td><td></td></t<> | | | | | | | | House | | | | | | | | | | | | | | | | | | | | | | | | | | | | | | | | | | | | | | | | | | | | | | | | | | | | | | | | | | | | | | | | | | | | | | | | | | | | | | | | | | | | | | | | | | | | | | | | | | | | | | | | | | | | | | | | | | | | | | | | | |
| 81166 7, Orderd Cicee, Kingsten Bagpuize Oxfordshire Vale Of White Horse 0X13 SFV 0N304782 Freehold House 2 M-V E129,101 E174,544 81166 8, Orderd Cicee, Kingsten Bagpuize Oxfordshire Vale Of White Horse 0X13 SFV 0N304782 Freehold House 2 M-V E129,101 E174,544 81168 10, Orderd Cicee, Kingsten Bagpuize Oxfordshire Vale Of White Horse 0X13 SFV 0N304782 Freehold File 1 M-V E63,001 E143,524 E143,504 | | | | | | | | | | | | | | | | | | | | | | | | | | | | | | | | | | | | | | | | | | | | | | | | | | | | | | | | | | | | | | | | | | | | | | | | | | | | | | | | | | | | | | | | | | | | | | | | | | | | | | | | | | | | | | | | | | | | | | | | | | | | | | | | | |
| 81166 9, Odrod Close, Kingston Bagpuize Oxfordshire Vale Of White Horse 0X13 SFY 0N304722 Freehold House 2 M-VT 1212,110 1217,454 81167 10, Odrod Close, Kingston Bagpuize Oxfordshire Vale Of White Horse 0X13 SFY 0N304722 Freehold House 3 M-VT 162,312 1614,054 81169 11, Odrod Close, Kingston Bagpuize Oxfordshire Vale Of White Horse 0X13 SFY 0N30472 Freehold Fiat 2 EUV-SH 660,00 EUV-SH 670,00 EUV-SH 660,00 EUV-SH 660,00 EUV-SH 660,00 EUV-SH 660,00 EUV-SH E101,00 EUV-SH E101,00 | | | | | | | | House | - | | | | | | | | | | | | | | | | | | | | | | | | | | | | | | | | | | | | | | | | | | | | | | | | | | | | | | | | | | | | | | | | | | | | | | | | | | | | | | | | | | | | | | | | | | | | | | | | | | | | | | | | | | | | | | | | | | | | | | | | |
| 81167 9. Order Close, Kingston Baguize Orderdshire Vale Of White Horse 0X13 SFY 0N304722 Freehold House 2 MVT £129,10 £174,404 81168 10. Order Close, Kingston Baguize Orderdshire Vale Of White Horse 0X13 SFY 0N304782 Freehold Flat 1 MVT £86,731 £11,354 81170 12. Order Close, Kingston Baguize Orderdshire Vale Of White Horse 0X13 SFY 0N304782 Freehold Flat 1 MVT £86,731 £11,354 81171 14. Order Close, Kingston Baguize Orderdshire Vale Of White Horse 0X13 SFY 0N304782 Freehold Flat 1 MVT £86,731 £11,354 81171 14. Jorder Close, Kingston Baguize Orderdshire Vale Of White Horse 0X13 SVT 0N304782 Freehold House 2 MVT £86,731 £11,454 81173 14. Packhorse Lane, Marcham Orderdshire Vale Of White Horse 0X13 SVT 0N277210 Freehold House 2 MVT £86,852 £154,426 81204 14. Packhorse Lane, Marcham Or | 81165 | 7, Oxford Close, Kingston Bagpuize | Oxfordshire | Vale Of White Horse | OX13 5FY | ON304782 | Freehold | House | 4 | MV-T | £165,642 | £223,817 | | | | | | | | | | | | | | | | | | | | | | | | | | | | | | | | | | | | | | | | | | | | | | | | | | | | | | | | | | | | | | | | | | | | | | | | | | | | | | | | | | | | | | | | | | | | | | | | | | | | | | | | | | | | | | | | | | | | | |
| 81184 10. Oxford Close, Kingston Bagnuize Oxfordshire Vale Of White Horse OX13 SFY ON304782 Freehold House 3 MV- F143.52 E111.534 81190 11. Oxford Close, Kingston Bagnuize Oxfordshire Vale Of White Horse OX13 SFY ON304782 Freehold Filt 2 EUV-SH F667.01 81172 13. Oxford Close, Kingston Bagnuize Oxfordshire Vale Of White Horse OX13 SFY ON304782 Freehold Filt 2 EUV-SH F67.100 81172 13. Oxford Close, Kingston Bagnuize Oxfordshire Vale Of White Horse OX13 SFY ON304782 Freehold House 2 EUV-SH F67.100 81179 14. Axfords Lane, Marcham Oxfordshire Vale Of White Horse OX13 SFT ON277210 Freehold House 2 MV-T E84.881 E154.426 81199 15. Fackhorse Lane, Marcham Oxfordshire Vale Of White Horse OX13 SFT ON277210 Freehold House 3 MV-T E84.881 E154.426 81200 15. Fackhorse Lane, Marcham Oxfordshire Vale Of White Horse | 81166 | 8, Oxford Close, Kingston Bagpuize | Oxfordshire | Vale Of White Horse | OX13 5FY | ON304782 | Freehold | House | 2 | MV-T | £129,110 | £174,454 | | | | | | | | | | | | | | | | | | | | | | | | | | | | | | | | | | | | | | | | | | | | | | | | | | | | | | | | | | | | | | | | | | | | | | | | | | | | | | | | | | | | | | | | | | | | | | | | | | | | | | | | | | | | | | | | | | | | | |
| 81169 1, Odrord Closs, Kingston Bagpuize Odrordshire Vale Of White Horse OX13 5FY ON304782 Freehold Flat 1 MV-T K85,731 f11,534 81170 12, Odrord Close, Kingston Bagpuize Oxfordshire Vale Of White Horse OX13 5FY ON304782 Freehold Flat 2 EUV-SH £60,731 F11,534 81171 14, Oxford Close, Kingston Bagpuize Oxfordshire Vale Of White Horse OX13 5FY ON304782 Freehold Flat 1 MV-T £80,731 F11,534 81177 12, Ackhorse Lane, Marcham Oxfordshire Vale Of White Horse OX13 5FY ON304782 Freehold House 2 MV-T £80,731 F154,426 81199 14, Packhorse Lane, Marcham Oxfordshire Vale Of White Horse OX13 6NT ON277210 Freehold House 2 MV-T £83,802 E155,602 81208 14, Parsons Marcham Oxfordshire Vale Of White Horse OX13 6NT ON277210 Freehold House 3 MV-T £63,402 E124,533 81208 14, Parsons Marcham Oxfordshire | 81167 | 9, Oxford Close, Kingston Bagpuize | Oxfordshire | Vale Of White Horse | OX13 5FY | ON304782 | Freehold | House | 2 | MV-T | £129,110 | £174,454 | | | | | | | | | | | | | | | | | | | | | | | | | | | | | | | | | | | | | | | | | | | | | | | | | | | | | | | | | | | | | | | | | | | | | | | | | | | | | | | | | | | | | | | | | | | | | | | | | | | | | | | | | | | | | | | | | | | | | |
| 81170 12, Oxford Close, Kingston Baguize Oxfordshire Vale Of White Horse OX13 5FY ON304722 Freehold Flat 2 EUV-SH 660,00 81171 14, Oxford Close, Kingston Baguize Oxfordshire Vale Of White Horse OX13 5FY ON304782 Freehold Flat 2 EUV-SH 626,731 £11,534 81172 15, Oxford Close, Kingston Baguize Oxfordshire Vale Of White Horse OX13 5FY ON304782 Freehold Flat 2 EUV-SH 626,731 £11,534 81172 12, Packhorse Lane, Marcham Oxfordshire Vale Of White Horse OX13 5FY ON304782 Freehold House 2 EUV-SH €154,425 81198 14, Packhorse Lane, Marcham Oxfordshire Vale Of White Horse OX13 5FY ON327210 Freehold House 2 MV-T €84,818 €154,425 81200 18, Packhorse Lane, Marcham Oxfordshire Vale Of White Horse OX13 5FY ON327210 Freehold House 3 MV-T €84,818 €154,425 81200 14, Paimer Place, Abingdon Oxfordshire Vale Of White Hor | 81168 | 10, Oxford Close, Kingston Bagpuize | Oxfordshire | Vale Of White Horse | OX13 5FY | ON304782 | Freehold | House | 3 | MV-T | £143,582 | £194,009 | | | | | | | | | | | | | | | | | | | | | | | | | | | | | | | | | | | | | | | | | | | | | | | | | | | | | | | | | | | | | | | | | | | | | | | | | | | | | | | | | | | | | | | | | | | | | | | | | | | | | | | | | | | | | | | | | | | | | |
| 8117.1 14, Oxford Close, Kingston Bagpuize Oxfordshire Vale Of White Horse 0X13 SFY 0N304782 Freehold Flat 2 EUV-SH E72.100 81172 15, Oxford Close, Kingston Bagpuize Oxfordshire Vale Of White Horse 0X13 SFY 0N304782 Freehold Flat 1 M-T E30.73 F11134 81197 12, Packhorse Lane, Marcham Oxfordshire Vale Of White Horse 0X13 SFY 0N277210 Freehold House 2 M-VT E83.481 E154.426 81199 16, Packhorse Lane, Marcham Oxfordshire Vale Of White Horse 0X13 SFY 0N277210 Freehold House 2 M-VT E83.481 E154.426 81200 18, Packhorse Lane, Marcham Oxfordshire Vale Of White Horse 0X13 SFY 0N277210 Freehold House 2 M-VT E83.482 E154.426 81204 14, Palmer Place, Abingdon Oxfordshire Vale Of White Horse 0X13 SFY 0N277210 Freehold House 3 M-VT E83.492 E154.426 81204 18, Portrway, Faringdon Oxfordshire Vale Of | 81169 | 11, Oxford Close, Kingston Bagpuize | Oxfordshire | Vale Of White Horse | OX13 5FY | ON304782 | Freehold | Flat | 1 | MV-T | £86,731 | £111,534 | | | | | | | | | | | | | | | | | | | | | | | | | | | | | | | | | | | | | | | | | | | | | | | | | | | | | | | | | | | | | | | | | | | | | | | | | | | | | | | | | | | | | | | | | | | | | | | | | | | | | | | | | | | | | | | | | | | | | |
| 8112215, Orderd Close, Kingston BaguuizeOndorshineVale Of White HorseOX13 5YTONX04782FreeholdFlat1MV-TE86,731f111,548119012, Packhorse Lane, MarchamOxfordshineVale Of White HorseOX13 6NTON277210FreeholdHouse2LUV-SHE110,4008119816, Packhorse Lane, MarchamOxfordshineVale Of White HorseOX13 6NTON277210FreeholdHouse2MV-TE84,881E154,4268119016, Packhorse Lane, MarchamOxfordshineVale Of White HorseOX13 6NTON277210FreeholdHouse2MV-TE84,881E154,4268120018, Packhorse Lane, MarchamOxfordshineVale Of White HorseOX14 512ON56074FreeholdHouse3MV-TE70,522E128,5388120412, Parsons Mead, AbingdonOxfordshineVale Of White HorseSN7 70XON12824FreeholdHouse3MV-TE73,73E141,548815759, Portwar, FaringdonOxfordshineVale Of White HorseSN7 70XON124933FreeholdHouse3MV-TE73,73E136,5088162148, Fortsmar, AbingdonOxfordshineVale Of White HorseSN7 70XON124933FreeholdHouse3MV-TE73,73E136,5088162148, Fortsmar, AbingdonOxfordshineVale Of White HorseOX14 5NGON02077FreeholdHouse3MV-TE73,607E166,50881621 <td< td=""><td>81170</td><td>12, Oxford Close, Kingston Bagpuize</td><td>Oxfordshire</td><td>Vale Of White Horse</td><td>OX13 5FY</td><td>ON304782</td><td>Freehold</td><td>Flat</td><td>2</td><td>EUV-SH</td><td>£60,100</td><td></td></td<> | 81170 | 12, Oxford Close, Kingston Bagpuize | Oxfordshire | Vale Of White Horse | OX13 5FY | ON304782 | Freehold | Flat | 2 | EUV-SH | £60,100 | | | | | | | | | | | | | | | | | | | | | | | | | | | | | | | | | | | | | | | | | | | | | | | | | | | | | | | | | | | | | | | | | | | | | | | | | | | | | | | | | | | | | | | | | | | | | | | | | | | | | | | | | | | | | | | | | | | | | | |
| 8119712, Packhorse Lane, MarchamOxfordshireVale Of White HorseOX13 6NTON277210FreeholdHouse2EUV-SHE110,1008119814, Packhorse Lane, MarchamOxfordshireVale Of White HorseOX13 6NTON277210FreeholdHouse2MV-TE84,881f154,4268119916, Packhorse Lane, MarchamOxfordshireVale Of White HorseOX13 6NTON277210FreeholdHouse2MV-TE84,881f154,4268120814, Palmer Place, AbingdonOxfordshireVale Of White HorseOX14 5K2ON56074FreeholdHouse2MV-TE76,520f128,5388130421, Parson Mead, AbingdonOxfordshireVale Of White HorseOX14 1L5ON125244FreeholdHouse3MV-TE73,338f140,7038158018, Portway, FaringdonOxfordshireVale Of White HorseSN7 70XON124933FreeholdHouse3MV-TE84,916f128,5388158018, Portway, FaringdonOxfordshireVale Of White HorseSN7 70XON124933FreeholdHouse3MV-TE84,916f126,6088162148, Pretson Road, AbingdonOxfordshireVale Of White HorseOX14 51YON139393FreeholdHouse3MV-TE84,916f126,6088162171, Pretson Road, AbingdonOxfordshireVale Of White HorseOX14 51YON130297FreeholdHouse3MV-TE75,600F126,80881621 | 81171 | 14, Oxford Close, Kingston Bagpuize | Oxfordshire | Vale Of White Horse | OX13 5FY | ON304782 | Freehold | Flat | 2 | EUV-SH | £72,100 | | | | | | | | | | | | | | | | | | | | | | | | | | | | | | | | | | | | | | | | | | | | | | | | | | | | | | | | | | | | | | | | | | | | | | | | | | | | | | | | | | | | | | | | | | | | | | | | | | | | | | | | | | | | | | | | | | | | | | |
| 81198 14, Packhorse Lane, Marcham Oxfordshire Vale Of White Horse OX13 6NT ON277210 Freehold House 2 MV-T £84,881 £154,426 81199 16, Packhorse Lane, Marcham Oxfordshire Vale Of White Horse OX13 6NT ON277210 Freehold House 2 MV-T £84,881 £154,426 81200 18, Packhorse Lane, Marcham Oxfordshire Vale Of White Horse OX13 6NT ON277210 Freehold House 2 MV-T £84,881 £154,202 81200 14, Palmer Place, Abingdon Oxfordshire Vale Of White Horse OX14 5L2 ON56074 Freehold House 3 MV-T £68,450 £124,533 81304 21, Parsons Mead, Abingdon Oxfordshire Vale Of White Horse SN7 7DX ON124933 Freehold House 3 MV-T £68,450 £169,530 81620 14, Preston Road, Abingdon Oxfordshire Vale Of White Horse OX14 5LY ON130297 Freehold House 3 MV-T £69,701 £126,830 81629 17, Preston Road, Abingdon Oxfordshire <t< td=""><td>81172</td><td>15, Oxford Close, Kingston Bagpuize</td><td>Oxfordshire</td><td>Vale Of White Horse</td><td>OX13 5FY</td><td>ON304782</td><td>Freehold</td><td>Flat</td><td>1</td><td>MV-T</td><td>£86,731</td><td>£111,534</td></t<> | 81172 | 15, Oxford Close, Kingston Bagpuize | Oxfordshire | Vale Of White Horse | OX13 5FY | ON304782 | Freehold | Flat | 1 | MV-T | £86,731 | £111,534 | | | | | | | | | | | | | | | | | | | | | | | | | | | | | | | | | | | | | | | | | | | | | | | | | | | | | | | | | | | | | | | | | | | | | | | | | | | | | | | | | | | | | | | | | | | | | | | | | | | | | | | | | | | | | | | | | | | | | |
| 8119916, Packhorse Lane, MarchamOxfordshireVale Of White HorseOX13 6NTON277210FreeholdHouse2MV-T£84,881£154,4268120018, Packhorse Lane, MarchamOxfordshireVale Of White HorseOX13 6NTON277210FreeholdHouse2MV-T£85,002£152,0358120814, Palmer Place, AbingdonOxfordshireVale Of White HorseOX14 LSONS074FreeholdHouse2MV-T£86,480£124,3358130421, Parson Mead, AbingdonOxfordshireVale Of White HorseOX14 LSON185405FreeholdHouse2MV-T£86,490£124,303815759, Portway, FaringdonOxfordshireVale Of White HorseSN7 7DXON178284FreeholdHouse3MV-T£84,961£149,3038158018, Portway, FaringdonOxfordshireVale Of White HorseSN7 7DXON124333FreeholdHouse3MV-T£84,961£169,5008162971, Preston Road, AbingdonOxfordshireVale Of White HorseOX14 SN6ON61126FreeholdHouse3MV-T£97,031£126,008818146, Ramilles Close, WoodstockOxfordshireVale Of White HorseOX20 1FAON300297FreeholdHouse3MV-T£97,001£126,003818146, Ramilles Close, WoodstockOxfordshireWest OxfordshireOX20 1FAON300297FreeholdHouse3MV-T£97,001£126,0038 | 81197 | 12, Packhorse Lane, Marcham | Oxfordshire | Vale Of White Horse | OX13 6NT | ON277210 | Freehold | House | 2 | EUV-SH | £110,100 | | | | | | | | | | | | | | | | | | | | | | | | | | | | | | | | | | | | | | | | | | | | | | | | | | | | | | | | | | | | | | | | | | | | | | | | | | | | | | | | | | | | | | | | | | | | | | | | | | | | | | | | | | | | | | | | | | | | | | |
| 8120018, Packhorse Lane, MarchamOxfordshireVale Of White HorseOX13 6NTON277210FreeholdHouse2MV-T£85,802£156,1028120414, Pairons Mead, AbingdonOxfordshireVale Of White HorseOX14 5L2ON86074FreeholdHouse3MV-T£70,552£128,3588130421, Parons Mead, AbingdonOxfordshireVale Of White HorseOX14 SL2ON185405FreeholdHouse3MV-T£77,338£140,703815038, Portway, FaringdonOxfordshireVale Of White HorseSN7 7DXON178284FreeholdHouse4MV-T£84,916£169,5008162148, Perston Road, AbingdonOxfordshireVale Of White HorseSN7 7DXON1242933FreeholdHouse3MV-T£73,273£133,0008162148, Perston Road, AbingdonOxfordshireVale Of White HorseOX14 SIYON81260FreeholdHouse3MV-T£73,273£133,000818124, Ramillies Close, WoodstockOxfordshireWest OxfordshireOX20 1FAON300297FreeholdHouse2EUV-SH£57,000818139, Ramillies Close, WoodstockOxfordshireWest OxfordshireOX20 1FAON300297FreeholdHouse2EUV-SH£56,0008184318, Reynolds Way, AbingdonOxfordshireWest OxfordshireOX20 1FAON300297FreeholdHouse3MV-T£78,562£124,3338184318, Reynolds W | 81198 | 14, Packhorse Lane, Marcham | Oxfordshire | Vale Of White Horse | OX13 6NT | ON277210 | Freehold | House | 2 | MV-T | £84,881 | £154,426 | | | | | | | | | | | | | | | | | | | | | | | | | | | | | | | | | | | | | | | | | | | | | | | | | | | | | | | | | | | | | | | | | | | | | | | | | | | | | | | | | | | | | | | | | | | | | | | | | | | | | | | | | | | | | | | | | | | | | |
| 8120814, Palmer Place, AbingdonOxfordshireVale Of White HorseOX14 SLZONS6074FreeholdHouse3MV-T£70,552£128,3388130421, Parsons Mead, AbingdonOxfordshireVale Of White HorseOX14 SLZON185405FreeholdHouse2MV-T£67,433£144,733815759, Portway, FaringdonOxfordshireVale Of White HorseSN7 7DXON178248FreeholdHouse3MV-T£67,433£140,7038158018, Portway, FaringdonOxfordshireVale Of White HorseSN7 7DXON1782483FreeholdHouse3MV-T£67,633£126,5088152148, Preton Road, AbingdonOxfordshireVale Of White HorseOX14 SLYON193093FreeholdHouse3MV-T£69,701£126,5088162148, Preison Road, AbingdonOxfordshireVale Of White HorseOX14 SLYON193093FreeholdHouse3MV-T£69,701£126,508818124, Ramilles Close, WoodstockOxfordshireWest OxfordshireOX20 1FAON300297FreeholdHouse2EUV-SH£57,6008184312, Reynolds Way, AbingdonOxfordshireWest OxfordshireOX20 1FAON300297FreeholdHouse2EUV-SH£54,0008184312, Reynolds Way, AbingdonOxfordshireWest OxfordshireOX20 1FAON300297FreeholdHouse3MV-T£74,02£142,9308184513, Reynolds Way, Abing | 81199 | 16, Packhorse Lane, Marcham | Oxfordshire | Vale Of White Horse | OX13 6NT | ON277210 | Freehold | House | 2 | MV-T | £84,881 | £154,426 | | | | | | | | | | | | | | | | | | | | | | | | | | | | | | | | | | | | | | | | | | | | | | | | | | | | | | | | | | | | | | | | | | | | | | | | | | | | | | | | | | | | | | | | | | | | | | | | | | | | | | | | | | | | | | | | | | | | | |
| 8130421, Parsons Mead, AbingdonOxfordshireVale Of White HorseOX14 1LSON185405FreeholdHouse2MV-T£68,450£124,533815759, Portway, FaringdonOxfordshireVale Of White HorseSN7 7DXON178284FreeholdHouse3MV-T£77,338£140,7038158018, Portway, FaringdonOxfordshireVale Of White HorseSN7 7DXON124933FreeholdHouse3MV-T£84,916£169,7018162148, Preston Road, AbingdonOxfordshireVale Of White HorseOX14 5NGON61126FreeholdHouse3MV-T£73,273£133,308818124, Ramillies Close, WoodstockOxfordshireVale Of White HorseOX20 1FAON300297FreeholdFlat1EUV-SH£57,600818136, Ramillies Close, WoodstockOxfordshireWest OxfordshireOX20 1FAON300297FreeholdHouse2EUV-SH£57,600818146, Ramillies Close, WoodstockOxfordshireWest OxfordshireOX20 1FAON300297FreeholdHouse2EUV-SH£57,6008181312, Reynolds Way, AbingdonOxfordshireWest OxfordshireOX20 1FAON300297FreeholdHouse2EUV-SH£57,6008184312, Reynolds Way, AbingdonOxfordshireWest OxfordshireOX20 1FAON300297FreeholdHouse2EUV-SH£57,6008184313, Reynolds Way, AbingdonOxfordshireVale Of W | 81200 | 18, Packhorse Lane, Marcham | Oxfordshire | Vale Of White Horse | OX13 6NT | ON277210 | Freehold | House | 2 | MV-T | £85,802 | £156,102 | | | | | | | | | | | | | | | | | | | | | | | | | | | | | | | | | | | | | | | | | | | | | | | | | | | | | | | | | | | | | | | | | | | | | | | | | | | | | | | | | | | | | | | | | | | | | | | | | | | | | | | | | | | | | | | | | | | | | |
| 815759, Portway, FaringdonOxfordshireVale Of White HorseSN 7 DXON178284FreeholdHouse3MV-T£77,338£140,7038158018, Portway, FaringdonOxfordshireVale Of White HorseSN 7 DXON124933FreeholdHouse4MV-T£84,916£169,5808162148, Preston Road, AbingdonOxfordshireVale Of White HorseOX14 5LYON193093FreeholdHouse3MV-T£69,701£126,8088162971, Preston Road, AbingdonOxfordshireVale Of White HorseOX14 5LYON190297FreeholdHouse3MV-T£77,600818124, Ramillies Close, WoodstockOxfordshireWest OxfordshireOX20 1FAON300297FreeholdFlat1EUV-SH£57,600818135, Ramillies Close, WoodstockOxfordshireWest OxfordshireOX20 1FAON300297FreeholdHouse2EUV-SH£57,600818146, Ramillies Close, WoodstockOxfordshireWest OxfordshireOX20 1FAON300297FreeholdHouse2EUV-SH£57,600818159, Ramilles Close, WoodstockOxfordshireWest OxfordshireOX20 1FAON300297FreeholdHouse2EUV-SH£57,6008181512, Reynolds Way, AbingdonOxfordshireWest OxfordshireOX20 1FAON300297FreeholdHouse3MV-T£78,402£131,7228183412, Reynolds Way, AbingdonOxfordshireVale Of Whi | 81208 | 14, Palmer Place, Abingdon | Oxfordshire | | OX14 5LZ | ON56074 | Freehold | House | 3 | MV-T | £70,552 | | | | | | | | | | | | | | | | | | | | | | | | | | | | | | | | | | | | | | | | | | | | | | | | | | | | | | | | | | | | | | | | | | | | | | | | | | | | | | | | | | | | | | | | | | | | | | | | | | | | | | | | | | | | | | | | | | | | | | |
| 8158018, Portway, FaringdonOxfordshireVale Of White HorseSN 7 DXON124933FreeholdHouse4MV-T£8,916£169,5808162148, Preston Road, AbingdonOxfordshireVale Of White HorseOX14 SLYON193093FreeholdHouse3MV-T£9,7273£126,8088162971, Preston Road, AbingdonOxfordshireVale Of White HorseOX14 SNGON61126FreeholdHouse3MV-T£9,7273£133,308818124, Ramillies Close, WoodstockOxfordshireWest OxfordshireOX20 1FAON300297FreeholdFlat1EUV-SH£57,600818135, Ramillies Close, WoodstockOxfordshireWest OxfordshireOX20 1FAON300297FreeholdHouse2EUV-SH£57,600818430, Ramillies Close, WoodstockOxfordshireWest OxfordshireOX20 1FAON300297FreeholdHouse2EUV-SH£57,6008184312, Reynolds Way, AbingdonOxfordshireWest OxfordshireOX20 1FAON300297FreeholdHouse2EUV-SH£57,6008184518, Reynolds Way, AbingdonOxfordshireVale Of White HorseOX14 SJTON103437FreeholdHouse2EUV-SH£57,6008184518, Reynolds Way, AbingdonOxfordshireVale Of White HorseOX14 SJTON103437FreeholdHouse3MV-T£78,562£142,9308184518, Reynolds Way, AbingdonOxfordshireVale | 81304 | 21, Parsons Mead, Abingdon | Oxfordshire | Vale Of White Horse | OX14 1LS | ON185405 | Freehold | House | 2 | MV-T | £68,450 | £124,533 | | | | | | | | | | | | | | | | | | | | | | | | | | | | | | | | | | | | | | | | | | | | | | | | | | | | | | | | | | | | | | | | | | | | | | | | | | | | | | | | | | | | | | | | | | | | | | | | | | | | | | | | | | | | | | | | | | | | | |
| 8162148, Preston Road, AbingdonOxfordshireVale Of White HorseOX14 SLYON193093FreeholdHouse3MV-T£69,701£126,8088162971, Preston Road, AbingdonOxfordshireVale Of White HorseOX14 SNGON61126FreeholdHouse3MV-T£73,273£133,308818124, Ramilies Close, WoodstockOxfordshireWest OxfordshireOX20 1FAON300297FreeholdFlat1EUV-SH£57,600818135, Ramilies Close, WoodstockOxfordshireWest OxfordshireOX20 1FAON300297FreeholdHouse2EUV-SH£57,600818146, Ramilies Close, WoodstockOxfordshireWest OxfordshireOX20 1FAON300297FreeholdHouse2EUV-SH£57,6008184312, Reynolds Way, AbingdonOxfordshireWest OxfordshireOX20 1FAON300297FreeholdHouse2EUV-SH£57,6008184312, Reynolds Way, AbingdonOxfordshireWest OxfordshireOX20 1FAON300297FreeholdHouse2EUV-SH£57,6008184312, Reynolds Way, AbingdonOxfordshireVale Of White HorseOX14 SITON1030297FreeholdHouse3MV-T£78,252£142,9308184312, Reynolds Way, AbingdonOxfordshireVale Of White HorseOX14 SITON103437FreeholdHouse3MV-T£72,402£131,7228184318, Reynolds Way, AbingdonOxfordshireVal | 81575 | 9, Portway, Faringdon | Oxfordshire | Vale Of White Horse | SN7 7DX | ON178284 | Freehold | House | 3 | MV-T | £77,338 | £140,703 | | | | | | | | | | | | | | | | | | | | | | | | | | | | | | | | | | | | | | | | | | | | | | | | | | | | | | | | | | | | | | | | | | | | | | | | | | | | | | | | | | | | | | | | | | | | | | | | | | | | | | | | | | | | | | | | | | | | | |
| 8162148, Preston Road, ÅbingdonOxfordshireVale Of White HorseOX14 SLYON193093FreeholdHouse3MV-T£69,701£126,8088162971, Preston Road, AbingdonOxfordshireVale Of White HorseOX14 SNGON61126FreeholdHouse3MV-T£73,73£133,308818124, Ramillies Close, WoodstockOxfordshireWest OxfordshireOX20 1FAON300297FreeholdFlat1EUV-SH£57,600818135, Ramillies Close, WoodstockOxfordshireWest OxfordshireOX20 1FAON300297FreeholdHouse2EUV-SH£57,600818146, Ramillies Close, WoodstockOxfordshireWest OxfordshireOX20 1FAON300297FreeholdHouse2EUV-SH£57,6008184312, Reynolds Way, AbingdonOxfordshireVale Of White HorseOX20 1FAON300297FreeholdHouse2EUV-SH£57,6008184312, Reynolds Way, AbingdonOxfordshireVale Of White HorseOX20 1FAON300297FreeholdHouse2EUV-SH£57,6008184312, Reynolds Way, AbingdonOxfordshireVale Of White HorseOX14 SLTON1030297FreeholdHouse3MV-T£78,562£142,9308184313, Reynolds Way, AbingdonOxfordshireVale Of White HorseOX14 SLTON103437FreeholdHouse3MV-T£72,402£131,7228184318, Reynolds Way, AbingdonOxfordshire <td>81580</td> <td>18, Portway, Faringdon</td> <td>Oxfordshire</td> <td>Vale Of White Horse</td> <td>SN7 7DX</td> <td>ON124933</td> <td>Freehold</td> <td>House</td> <td>4</td> <td>MV-T</td> <td>£84,916</td> <td>£169,580</td> | 81580 | 18, Portway, Faringdon | Oxfordshire | Vale Of White Horse | SN7 7DX | ON124933 | Freehold | House | 4 | MV-T | £84,916 | £169,580 | | | | | | | | | | | | | | | | | | | | | | | | | | | | | | | | | | | | | | | | | | | | | | | | | | | | | | | | | | | | | | | | | | | | | | | | | | | | | | | | | | | | | | | | | | | | | | | | | | | | | | | | | | | | | | | | | | | | | |
| 8162971, Preston Road, AbingdonOxfordshireVale Of White HorseOX14 SNGON61126FreeholdHouse3MV-T£73,273£133,308818124, Ramillies Close, WoodstockOxfordshireWest OxfordshireOX20 1FAON300297FreeholdFlat1EUV-SH£57,600818135, Ramillies Close, WoodstockOxfordshireWest OxfordshireOX20 1FAON300297FreeholdFlat1EUV-SH£57,600818146, Ramillies Close, WoodstockOxfordshireWest OxfordshireOX20 1FAON300297FreeholdHouse2EUV-SH£57,600818159, Ramillies Close, WoodstockOxfordshireWest OxfordshireOX20 1FAON300297FreeholdHouse2EUV-SH£58,600818159, Ramillies Close, WoodstockOxfordshireWest OxfordshireOX20 1FAON300297FreeholdHouse2EUV-SH£84,000818159, Ramillies Close, WoodstockOxfordshireWest OxfordshireOX20 1FAON300297FreeholdHouse3MV-T£78,562£142,9308184312, Reynolds Way, AbingdonOxfordshireVale Of White HorseOX14 SJTON13437FreeholdHouse3MV-T£78,402£131,7228187413, Riley Close, AbingdonOxfordshireVale Of White HorseOX14 SJRON96510FreeholdHouse1MV-T£78,402£131,7228187411, River View, KenningtonOxfordshire <td< td=""><td>81621</td><td></td><td>Oxfordshire</td><td>Vale Of White Horse</td><td>OX14 5LY</td><td>ON193093</td><td></td><td>House</td><td>3</td><td>MV-T</td><td>£69.701</td><td></td></td<> | 81621 | | Oxfordshire | Vale Of White Horse | OX14 5LY | ON193093 | | House | 3 | MV-T | £69.701 | | | | | | | | | | | | | | | | | | | | | | | | | | | | | | | | | | | | | | | | | | | | | | | | | | | | | | | | | | | | | | | | | | | | | | | | | | | | | | | | | | | | | | | | | | | | | | | | | | | | | | | | | | | | | | | | | | | | | | |
| 818124, Ramillies Close, WoodstockOxfordshireWest OxfordshireOX20 1FAON300297FreeholdFlat1EUV-SH£57,600818135, Ramillies Close, WoodstockOxfordshireWest OxfordshireOX20 1FAON300297FreeholdFlat1EUV-SH£57,600818146, Ramillies Close, WoodstockOxfordshireWest OxfordshireOX20 1FAON300297FreeholdHouse2EUV-SH£57,600818159, Ramilles Close, WoodstockOxfordshireWest OxfordshireOX20 1FAON300297FreeholdHouse2EUV-SH£57,600818159, Ramilles Close, WoodstockOxfordshireWest OxfordshireOX20 1FAON300297FreeholdHouse2EUV-SH£57,6008181512, Reynolds Way, AbingdonOxfordshireWest OxfordshireOX20 1FAON300297FreeholdHouse3MV-T£78,562£142,9308184512, Reynolds Way, AbingdonOxfordshireVale Of White HorseOX14 5JTON103437FreeholdHouse3MV-T£72,402£131,7228187411, River Yiew, KenningtonOxfordshireVale Of White HorseOX14 5RRON96100FreeholdHouse1MV-T£69,255£135,6028187411, River Yiew, KenningtonOxfordshireVale Of White HorseOX14 5JRON99534FreeholdHouse3MV-T£69,255£135,6028187411, River Yiew, KenningtonOxfordshireVa | | | | | | | | | 3 | | | | | | | | | | | | | | | | | | | | | | | | | | | | | | | | | | | | | | | | | | | | | | | | | | | | | | | | | | | | | | | | | | | | | | | | | | | | | | | | | | | | | | | | | | | | | | | | | | | | | | | | | | | | | | | | | | | | | | | | |
| 818135, Ramillies Close, Woodstock0xfordshireWest Oxfordshire0X20 1FA0N300297FreeholdFlat1EUV-SHE57,600818146, Ramillies Close, Woodstock0xfordshireWest Oxfordshire0X20 1FA0N300297FreeholdHouse2EUV-SHE55,600818159, Ramillies Close, Woodstock0xfordshireWest Oxfordshire0X20 1FA0N300297FreeholdHouse2EUV-SHE56,0008184312, Reynolds Way, AbingdonOxfordshireVale Of White Horse0X14 5JT0N103437FreeholdHouse3MV-TF78,562f142,9308184518, Reynolds Way, AbingdonOxfordshireVale Of White Horse0X14 5JT0N117152FreeholdHouse3MV-TF72,402f131,722818733, Riley Close, AbingdonOxfordshireVale Of White Horse0X14 5JT0N194534FreeholdHouse1MV-TF63,925f135,6408187411, River View, KenningtonOxfordshireVale Of White Horse0X15 0J0N99534FreeholdHouse3MV-TF63,925f135,640820183, Ruski Avenue, AbingdonOxfordshireVale Of White Horse0X15 0J0N99534FreeholdHouse3MV-TF63,925f135,6408187411, River View, KenningtonOxfordshireVale Of White Horse0X15 0J0N9554FreeholdHouse3MV-TF63,925f135,640820183, Ruski Avenue, Abingdon <td></td> <td></td> <td></td> <td></td> <td></td> <td></td> <td></td> <td></td> <td>1</td> <td></td> <td></td> <td></td> | | | | | | | | | 1 | | | | | | | | | | | | | | | | | | | | | | | | | | | | | | | | | | | | | | | | | | | | | | | | | | | | | | | | | | | | | | | | | | | | | | | | | | | | | | | | | | | | | | | | | | | | | | | | | | | | | | | | | | | | | | | | | | | | | | | | |
| 818146, Ramillies Close, Woodstock0xfordshireWest Oxfordshire0X20 1FA0N300297FreeholdHouse2EUV-SH£56,000818159, Ramillies Close, Woodstock0xfordshireWest Oxfordshire0X20 1FA0N300297FreeholdHouse2EUV-SH£84,0008184312, Reynolds Way, AbingdonOxfordshireVale Of White Horse0X14 5JTON103437FreeholdHouse3MV-T£78,562£142,9308184318, Reynolds Way, AbingdonOxfordshireVale Of White Horse0X14 5JTON117152FreeholdHouse3MV-T£78,642£113,722818733, Riley Close, AbingdonOxfordshireVale Of White Horse0X14 5JTON196340FreeholdHouse1MV-T£69,637£113,7428187411, River View, KenningtonOxfordshireVale Of White Horse0X14 5JRON96340FreeholdHouse3MV-T£69,255£133,5628187411, River View, KenningtonOxfordshireVale Of White Horse0X14 5JRON95340FreeholdHouse3MV-T£69,255£133,562820183, Ruskin Avenue, AbingdonOxfordshireVale Of White Horse0X14 5JRON175165FreeholdHouse3MV-T£69,255£133,562820183, Ruskin Avenue, AbingdonOxfordshireVale Of White Horse0X14 5JRON175165FreeholdHouse3MV-T£69,255£133,562 <tr <tr="">82018<td< td=""><td></td><td></td><td></td><td></td><td></td><td></td><td></td><td></td><td>-</td><td></td><td></td><td></td></td<></tr> <tr><td>818159, Ramillies Close, Woodstock0xfordshireWest Oxfordshire0X20 1FA0N300297FreeholdHouse2EUV-SHE84,0008184312, Reynolds Way, Abingdon0xfordshireVale Of White Horse0X14 5JT0N103437FreeholdHouse3MV-T£78,562£142,9308184518, Reynolds Way, Abingdon0xfordshireVale Of White Horse0X14 5JT0N117152FreeholdHouse3MV-T£78,652£131,722818733, Riley Close, Abingdon0xfordshireVale Of White Horse0X14 5JR0N96410FreeholdHouse1MV-T£78,632£131,6428187411, River View, Kennington0xfordshireVale Of White Horse0X15 SJ0N95541FreeholdHouse3MV-T£69,255£133,642820183, Ruskin Avenue, Abingdon0xfordshireVale Of White Horse0X14 5JR0N95155FreeholdHouse3MV-T£69,255£132,562820183, Ruskin Avenue, Abingdon0xfordshireVale Of White Horse0X14 5JR0N175165FreeholdHouse3MV-T£78,336£142,512</td><td></td><td></td><td></td><td></td><td></td><td></td><td></td><td></td><td></td><td></td><td></td><td></td></tr> <tr><td>81843 12, Reynolds Way, Abingdon Oxfordshire Vale Of White Horse OX14 5JT ON103437 Freehold House 3 MV-T £78,562 £142,930 81845 18, Reynolds Way, Abingdon Oxfordshire Vale Of White Horse OX14 5JT ON103437 Freehold House 3 MV-T £78,562 £142,930 81845 18, Reynolds Way, Abingdon Oxfordshire Vale Of White Horse OX14 5JT ON117152 Freehold House 3 MV-T £72,402 £131,722 81874 11, River View, Kennington Oxfordshire Vale Of White Horse OX14 5R ON96540 Freehold House 1 MV-T £69,255 £131,520 81874 11, River View, Kennington Oxfordshire Vale Of White Horse OX14 5JR ON96540 Freehold House 1 MV-T £69,255 £131,520 82018 3, Ruskin Avenue, Abingdon Oxfordshire Vale Of White Horse OX14 5JR ON95541 Freehold House 3 MV-T £78,350 £1</td><td></td><td></td><td></td><td></td><td></td><td></td><td></td><td></td><td></td><td></td><td></td><td></td></tr> <tr><td>81845 18, Reynolds Way, Abingdon Oxfordshire Vale Of White Horse OX14 5JT ON17152 Freehold House 3 MV-T £72,402 £131,722 81873 3, Riley Close, Abingdon Oxfordshire Vale Of White Horse OX14 5KR ON96410 Freehold House 1 MV-T £63,402 £131,722 81874 11, River View, Kennington Oxfordshire Vale Of White Horse OX150 NP040 Freehold House 1 MV-T £63,9255 £135,640 82018 3, Ruskin Avenue, Abingdon Oxfordshire Vale Of White Horse OX150J ON175165 Freehold House 3 MV-T £78,305 £142,510</td><td></td><td></td><td></td><td></td><td></td><td></td><td></td><td></td><td></td><td></td><td></td><td>£142 930</td></tr> <tr><td>81873 3, Riley Close, Abingdon Oxfordshire Vale Of White Horse OX14 SR ON96410 Freehold House 1 MV-T £63,474 £115,480 81874 11, River View, Kennington Oxfordshire Vale Of White Horse OX15QJ ON99534 Freehold House 2 MV-T £69,255 £135,664 82018 3, Ruskin Avenue, Abingdon Oxfordshire Vale Of White Horse OX14 SJR ON175165 Freehold House 3 MV-T £78,336 £142,519</td><td></td><td></td><td></td><td></td><td></td><td></td><td></td><td></td><td></td><td></td><td></td><td></td></tr> <tr><td>81874 11, River View, Kennington Oxfordshire Vale Of White Horse OX1 5Q ON99534 Freehold House 2 MV-T £69,255 £135,664 82018 3, Ruskin Avenue, Abingdon Oxfordshire Vale Of White Horse OX14 5JR ON175165 Freehold House 3 MV-T £78,336 £142,519</td><td></td><td></td><td></td><td></td><td></td><td></td><td></td><td></td><td>-</td><td></td><td></td><td></td></tr> <tr><td>82018 3, Ruskin Avenue, Abingdon Oxfordshire Vale Of White Horse OX14 5JR ON175165 Freehold House 3 MV-T £78,336 £142,519</td><td></td><td></td><td></td><td></td><td></td><td></td><td></td><td></td><td></td><td></td><td></td><td></td></tr> <tr><td></td><td></td><td></td><td></td><td></td><td></td><td></td><td></td><td></td><td></td><td></td><td></td><td></td></tr> <tr><td>02107 22, 3axun riade, waintage Uxiofusine Vale Di Winte Horse UX12 9AX UN053565 Freehold House 2 MV-1 £68,/69 £125,114</td><td></td><td></td><td></td><td></td><td></td><td></td><td></td><td></td><td></td><td></td><td></td><td></td></tr> <tr><td></td><td>02107</td><td>22, Janui Fidle, Wallage</td><td>Oxiorustiire</td><td>vale of white horse</td><td>OVIT AUY</td><td>01033583</td><td>rieenoia</td><td>nouse</td><td>2</td><td>1111-1</td><td>100,/09</td><td>1125,114</td></tr> | | | | | | | | | - | | | | 818159, Ramillies Close, Woodstock0xfordshireWest Oxfordshire0X20 1FA0N300297FreeholdHouse2EUV-SHE84,0008184312, Reynolds Way, Abingdon0xfordshireVale Of White Horse0X14 5JT0N103437FreeholdHouse3MV-T£78,562£142,9308184518, Reynolds Way, Abingdon0xfordshireVale Of White Horse0X14 5JT0N117152FreeholdHouse3MV-T£78,652£131,722818733, Riley Close, Abingdon0xfordshireVale Of White Horse0X14 5JR0N96410FreeholdHouse1MV-T£78,632£131,6428187411, River View, Kennington0xfordshireVale Of White Horse0X15 SJ0N95541FreeholdHouse3MV-T£69,255£133,642820183, Ruskin Avenue, Abingdon0xfordshireVale Of White Horse0X14 5JR0N95155FreeholdHouse3MV-T£69,255£132,562820183, Ruskin Avenue, Abingdon0xfordshireVale Of White Horse0X14 5JR0N175165FreeholdHouse3MV-T£78,336£142,512 | | | | | | | | | | | | | 81843 12, Reynolds Way, Abingdon Oxfordshire Vale Of White Horse OX14 5JT ON103437 Freehold House 3 MV-T £78,562 £142,930 81845 18, Reynolds Way, Abingdon Oxfordshire Vale Of White Horse OX14 5JT ON103437 Freehold House 3 MV-T £78,562 £142,930 81845 18, Reynolds Way, Abingdon Oxfordshire Vale Of White Horse OX14 5JT ON117152 Freehold House 3 MV-T £72,402 £131,722 81874 11, River View, Kennington Oxfordshire Vale Of White Horse OX14 5R ON96540 Freehold House 1 MV-T £69,255 £131,520 81874 11, River View, Kennington Oxfordshire Vale Of White Horse OX14 5JR ON96540 Freehold House 1 MV-T £69,255 £131,520 82018 3, Ruskin Avenue, Abingdon Oxfordshire Vale Of White Horse OX14 5JR ON95541 Freehold House 3 MV-T £78,350 £1 | | | | | | | | | | | | | 81845 18, Reynolds Way, Abingdon Oxfordshire Vale Of White Horse OX14 5JT ON17152 Freehold House 3 MV-T £72,402 £131,722 81873 3, Riley Close, Abingdon Oxfordshire Vale Of White Horse OX14 5KR ON96410 Freehold House 1 MV-T £63,402 £131,722 81874 11, River View, Kennington Oxfordshire Vale Of White Horse OX150 NP040 Freehold House 1 MV-T £63,9255 £135,640 82018 3, Ruskin Avenue, Abingdon Oxfordshire Vale Of White Horse OX150J ON175165 Freehold House 3 MV-T £78,305 £142,510 | | | | | | | | | | | | £142 930 | 81873 3, Riley Close, Abingdon Oxfordshire Vale Of White Horse OX14 SR ON96410 Freehold House 1 MV-T £63,474 £115,480 81874 11, River View, Kennington Oxfordshire Vale Of White Horse OX15QJ ON99534 Freehold House 2 MV-T £69,255 £135,664 82018 3, Ruskin Avenue, Abingdon Oxfordshire Vale Of White Horse OX14 SJR ON175165 Freehold House 3 MV-T £78,336 £142,519 | | | | | | | | | | | | | 81874 11, River View, Kennington Oxfordshire Vale Of White Horse OX1 5Q ON99534 Freehold House 2 MV-T £69,255 £135,664 82018 3, Ruskin Avenue, Abingdon Oxfordshire Vale Of White Horse OX14 5JR ON175165 Freehold House 3 MV-T £78,336 £142,519 | | | | | | | | | - | | | | 82018 3, Ruskin Avenue, Abingdon Oxfordshire Vale Of White Horse OX14 5JR ON175165 Freehold House 3 MV-T £78,336 £142,519 | | | | | | | | | | | | | | | | | | | | | | | | | | 02107 22, 3axun riade, waintage Uxiofusine Vale Di Winte Horse UX12 9AX UN053565 Freehold House 2 MV-1 £68,/69 £125,114 | | | | | | | | | | | | | | 02107 | 22, Janui Fidle, Wallage | Oxiorustiire | vale of white horse | OVIT AUY | 01033583 | rieenoia | nouse | 2 | 1111-1 | 100,/09 | 1125,114 |
| | | | | | | | | - | | | | | | | | | | | | | | | | | | | | | | | | | | | | | | | | | | | | | | | | | | | | | | | | | | | | | | | | | | | | | | | | | | | | | | | | | | | | | | | | | | | | | | | | | | | | | | | | | | | | | | | | | | | | | | | | | | | | | | | | | |
| 818159, Ramillies Close, Woodstock0xfordshireWest Oxfordshire0X20 1FA0N300297FreeholdHouse2EUV-SHE84,0008184312, Reynolds Way, Abingdon0xfordshireVale Of White Horse0X14 5JT0N103437FreeholdHouse3MV-T£78,562£142,9308184518, Reynolds Way, Abingdon0xfordshireVale Of White Horse0X14 5JT0N117152FreeholdHouse3MV-T£78,652£131,722818733, Riley Close, Abingdon0xfordshireVale Of White Horse0X14 5JR0N96410FreeholdHouse1MV-T£78,632£131,6428187411, River View, Kennington0xfordshireVale Of White Horse0X15 SJ0N95541FreeholdHouse3MV-T£69,255£133,642820183, Ruskin Avenue, Abingdon0xfordshireVale Of White Horse0X14 5JR0N95155FreeholdHouse3MV-T£69,255£132,562820183, Ruskin Avenue, Abingdon0xfordshireVale Of White Horse0X14 5JR0N175165FreeholdHouse3MV-T£78,336£142,512 | | | | | | | | | | | | | | | | | | | | | | | | | | | | | | | | | | | | | | | | | | | | | | | | | | | | | | | | | | | | | | | | | | | | | | | | | | | | | | | | | | | | | | | | | | | | | | | | | | | | | | | | | | | | | | | | | | | | | | | | | | | | | | | | | |
| 81843 12, Reynolds Way, Abingdon Oxfordshire Vale Of White Horse OX14 5JT ON103437 Freehold House 3 MV-T £78,562 £142,930 81845 18, Reynolds Way, Abingdon Oxfordshire Vale Of White Horse OX14 5JT ON103437 Freehold House 3 MV-T £78,562 £142,930 81845 18, Reynolds Way, Abingdon Oxfordshire Vale Of White Horse OX14 5JT ON117152 Freehold House 3 MV-T £72,402 £131,722 81874 11, River View, Kennington Oxfordshire Vale Of White Horse OX14 5R ON96540 Freehold House 1 MV-T £69,255 £131,520 81874 11, River View, Kennington Oxfordshire Vale Of White Horse OX14 5JR ON96540 Freehold House 1 MV-T £69,255 £131,520 82018 3, Ruskin Avenue, Abingdon Oxfordshire Vale Of White Horse OX14 5JR ON95541 Freehold House 3 MV-T £78,350 £1 | | | | | | | | | | | | | | | | | | | | | | | | | | | | | | | | | | | | | | | | | | | | | | | | | | | | | | | | | | | | | | | | | | | | | | | | | | | | | | | | | | | | | | | | | | | | | | | | | | | | | | | | | | | | | | | | | | | | | | | | | | | | | | | | | |
| 81845 18, Reynolds Way, Abingdon Oxfordshire Vale Of White Horse OX14 5JT ON17152 Freehold House 3 MV-T £72,402 £131,722 81873 3, Riley Close, Abingdon Oxfordshire Vale Of White Horse OX14 5KR ON96410 Freehold House 1 MV-T £63,402 £131,722 81874 11, River View, Kennington Oxfordshire Vale Of White Horse OX150 NP040 Freehold House 1 MV-T £63,9255 £135,640 82018 3, Ruskin Avenue, Abingdon Oxfordshire Vale Of White Horse OX150J ON175165 Freehold House 3 MV-T £78,305 £142,510 | | | | | | | | | | | | £142 930 | | | | | | | | | | | | | | | | | | | | | | | | | | | | | | | | | | | | | | | | | | | | | | | | | | | | | | | | | | | | | | | | | | | | | | | | | | | | | | | | | | | | | | | | | | | | | | | | | | | | | | | | | | | | | | | | | | | | | |
| 81873 3, Riley Close, Abingdon Oxfordshire Vale Of White Horse OX14 SR ON96410 Freehold House 1 MV-T £63,474 £115,480 81874 11, River View, Kennington Oxfordshire Vale Of White Horse OX15QJ ON99534 Freehold House 2 MV-T £69,255 £135,664 82018 3, Ruskin Avenue, Abingdon Oxfordshire Vale Of White Horse OX14 SJR ON175165 Freehold House 3 MV-T £78,336 £142,519 | | | | | | | | | | | | | | | | | | | | | | | | | | | | | | | | | | | | | | | | | | | | | | | | | | | | | | | | | | | | | | | | | | | | | | | | | | | | | | | | | | | | | | | | | | | | | | | | | | | | | | | | | | | | | | | | | | | | | | | | | | | | | | | | | |
| 81874 11, River View, Kennington Oxfordshire Vale Of White Horse OX1 5Q ON99534 Freehold House 2 MV-T £69,255 £135,664 82018 3, Ruskin Avenue, Abingdon Oxfordshire Vale Of White Horse OX14 5JR ON175165 Freehold House 3 MV-T £78,336 £142,519 | | | | | | | | | - | | | | | | | | | | | | | | | | | | | | | | | | | | | | | | | | | | | | | | | | | | | | | | | | | | | | | | | | | | | | | | | | | | | | | | | | | | | | | | | | | | | | | | | | | | | | | | | | | | | | | | | | | | | | | | | | | | | | | | | | |
| 82018 3, Ruskin Avenue, Abingdon Oxfordshire Vale Of White Horse OX14 5JR ON175165 Freehold House 3 MV-T £78,336 £142,519 | | | | | | | | | | | | | | | | | | | | | | | | | | | | | | | | | | | | | | | | | | | | | | | | | | | | | | | | | | | | | | | | | | | | | | | | | | | | | | | | | | | | | | | | | | | | | | | | | | | | | | | | | | | | | | | | | | | | | | | | | | | | | | | | | |
| | | | | | | | | | | | | | | | | | | | | | | | | | | | | | | | | | | | | | | | | | | | | | | | | | | | | | | | | | | | | | | | | | | | | | | | | | | | | | | | | | | | | | | | | | | | | | | | | | | | | | | | | | | | | | | | | | | | | | | | | | | | | | | | | | |
| 02107 22, 3axun riade, waintage Uxiofusine Vale Di Winte Horse UX12 9AX UN053565 Freehold House 2 MV-1 £68,/69 £125,114 | | | | | | | | | | | | | | | | | | | | | | | | | | | | | | | | | | | | | | | | | | | | | | | | | | | | | | | | | | | | | | | | | | | | | | | | | | | | | | | | | | | | | | | | | | | | | | | | | | | | | | | | | | | | | | | | | | | | | | | | | | | | | | | | | |
| | 02107 | 22, Janui Fidle, Wallage | Oxiorustiire | vale of white horse | OVIT AUY | 01033583 | rieenoia | nouse | 2 | 1111-1 | 100,/09 | 1125,114 | | | | | | | | | | | | | | | | | | | | | | | | | | | | | | | | | | | | | | | | | | | | | | | | | | | | | | | | | | | | | | | | | | | | | | | | | | | | | | | | | | | | | | | | | | | | | | | | | | | | | | | | | | | | | | | | | | | | | |

| Valuer: | JLL |
|--------------------|---------------------------------------|
| Borrower: | Sovereign Housing Association Limited |
| Issuer: | Sovereign Housing Capital Plc |
| Date of Valuation: | 31 October 2019 |

| | | | | | | | | Bedroom | Basis of | | |
|----------------------|----------------------------------|-------------|---------------------|----------|----------------------|------------------------|----------------|---------|------------------|----------|----------|
| New ActiveH Asset ID | Address | County | Local Authority | Postcode | Title Number | Freehold or Leasehold? | Asset Type | Numbers | Valuation | EUV-SH | MV-T |
| 82137 | 38, Saxton Road, Abingdon | Oxfordshire | Vale Of White Horse | OX14 5HZ | ON208560 | Freehold | House | 3 | MV-T | £77,198 | £140,449 |
| 82141 | 44, Saxton Road, Abingdon | Oxfordshire | Vale Of White Horse | OX14 5HZ | ON209027 | Freehold | House | 4 | MV-T | £80,684 | £169,580 |
| 82154 | 60, Saxton Road, Abingdon | Oxfordshire | Vale Of White Horse | OX14 5HZ | ON213119 | Freehold | House | 3 | MV-T | £77,391 | £140,800 |
| 82174 | 84, Saxton Road, Abingdon | Oxfordshire | Vale Of White Horse | OX14 5HZ | ON160613 | Freehold | House | 3 | MV-T | £79,580 | £144,782 |
| 82227 | 162, Saxton Road, Abingdon | Oxfordshire | Vale Of White Horse | OX14 5JA | ON137262 | Freehold | House | 2 | MV-T | £66,168 | £120,382 |
| 82562 | 5, Spenlove Close, Abingdon | Oxfordshire | Vale Of White Horse | OX14 1YE | ON102271 | Freehold | House | 2 | MV-T | £70,306 | £127,910 |
| 82663 | 70, Springfield Road, Wantage | Oxfordshire | Vale Of White Horse | OX12 8EY | ON124232 | Freehold | House | 3 | MV-T | £75,209 | £145,354 |
| 82718 | 18, Stanbridge Close, Banbury | Oxfordshire | Cherwell | OX16 ONR | ON164749 | Freehold | House | 3 | MV-T | £71,678 | £130,405 |
| 82719 | 20, Stanbridge Close, Banbury | Oxfordshire | Cherwell | OX16 ONR | ON164749 | Freehold | House | 2 | MV-T | £65,084 | £118,409 |
| 82720 | 22, Stanbridge Close, Banbury | Oxfordshire | Cherwell | OX16 ONR | ON164749 | Freehold | House | 2 | MV-T | £66,200 | £119,790 |
| 82721 | 24, Stanbridge Close, Banbury | Oxfordshire | Cherwell | OX16 ONR | ON164749 | Freehold | House | 3 | MV-T | £71,678 | £130,405 |
| 82722 | 26, Stanbridge Close, Banbury | Oxfordshire | Cherwell | OX16 ONR | ON164749 | Freehold | House | 3 | MV-T | £71.678 | £130,405 |
| 82723 | 28, Stanbridge Close, Banbury | Oxfordshire | Cherwell | OX16 ONR | ON164749 | Freehold | House | 3 | MV-T | £71,678 | £130,405 |
| 82724 | 30, Stanbridge Close, Banbury | Oxfordshire | Cherwell | OX16 ONR | ON164749 | Freehold | House | 3 | MV-T | £71,328 | £129,768 |
| 82725 | 32, Stanbridge Close, Banbury | Oxfordshire | Cherwell | OX16 ONR | ON164749 | Freehold | House | 2 | MV-T | £94,862 | £121,990 |
| 82726 | 34, Stanbridge Close, Banbury | Oxfordshire | Cherwell | OX16 ONR | ON164749 | Freehold | House | 2 | MV-T | £65,094 | £118,428 |
| 82727 | 36, Stanbridge Close, Banbury | Oxfordshire | Cherwell | OX16 ONR | ON164749 | Freehold | House | 3 | MV-T | £71,678 | £130,405 |
| 82733 | 27, Stenter Lane, Witney | Oxfordshire | West Oxfordshire | OX28 6AW | ON256414 | Freehold | House | 4 | EUV-SH | £95,116 | 1130,405 |
| 82733 | | Oxfordshire | West Oxfordshire | 0X28 6AW | ON256414 ON256414 | Freehold | | 4 | EUV-SH | £95,116 | |
| 82735 | 29, Stenter Lane, Witney | Oxfordshire | West Oxfordshire | 0X28 6AW | ON256414 ON256414 | Freehold | House House | 2 | EUV-SH | £47,258 | |
| 82735 | Room 1, 31, Stenter Lane, Witney | | | | | | | 2 | EUV-SH | | |
| 82738 | 33, Stenter Lane, Witney | Oxfordshire | West Oxfordshire | OX28 GAW | ON256414 | Freehold | House | 4 | EUV-SH EUV-SH | £102,069 | |
| | 35, Stenter Lane, Witney | Oxfordshire | West Oxfordshire | OX28 GAW | ON256414 | Freehold | House | | | £93,717 | |
| 82739 | 37, Stenter Lane, Witney | Oxfordshire | West Oxfordshire | OX28 6AW | ON256414 | Freehold | House | 3 | EUV-SH | £98,295 | |
| 82740 | 39, Stenter Lane, Witney | Oxfordshire | West Oxfordshire | OX28 6AW | ON256414 | Freehold | House | 3 | EUV-SH | £90,452 | |
| 82741 | 41, Stenter Lane, Witney | Oxfordshire | West Oxfordshire | OX28 6AW | ON256414 | Freehold | House | 3 | EUV-SH | £90,452 | |
| 82742 | 47, Stenter Lane, Witney | Oxfordshire | West Oxfordshire | OX28 6AW | ON256414 | Freehold | House | 3 | EUV-SH | £90,447 | |
| 82743 | 49, Stenter Lane, Witney | Oxfordshire | West Oxfordshire | OX28 6AW | ON256414 | Freehold | House | 3 | EUV-SH | £90,447 | |
| 82744 | 51, Stenter Lane, Witney | Oxfordshire | West Oxfordshire | OX28 6AW | ON256414 | Freehold | House | 3 | EUV-SH | £90,447 | |
| 82746 | 7, Stenter Square, Witney | Oxfordshire | West Oxfordshire | OX28 6BN | ON256414 | Freehold | House | 3 | EUV-SH | £90,447 | |
| 82747 | 8, Stenter Square, Witney | Oxfordshire | West Oxfordshire | OX28 6BN | ON256414 | Freehold | House | 2 | EUV-SH | £79,910 | |
| 82748 | 10, Stenter Square, Witney | Oxfordshire | West Oxfordshire | OX28 6BN | ON256414 | Freehold | House | 2 | EUV-SH | £79,910 | |
| 82749 | 12, Stenter Square, Witney | Oxfordshire | West Oxfordshire | OX28 6BN | ON256414 | Freehold | House | 2 | EUV-SH | £79,910 | |
| 82750 | 14, Stenter Square, Witney | Oxfordshire | West Oxfordshire | OX28 6BN | ON256414 | Freehold | House | 2 | EUV-SH | £79,910 | |
| 82751 | 16, Stenter Square, Witney | Oxfordshire | West Oxfordshire | OX28 6BN | ON256414 | Freehold | House | 3 | EUV-SH | £90,447 | |
| 82752 | 18, Stenter Square, Witney | Oxfordshire | West Oxfordshire | OX28 6BN | ON256414 | Freehold | House | 3 | EUV-SH | £90,447 | |
| 82753 | 20, Stenter Square, Witney | Oxfordshire | West Oxfordshire | OX28 6BN | ON256414 | Freehold | House | 2 | EUV-SH | £79,910 | |
| 82889 | 1, St Johns Court, Oxford Lane | Oxfordshire | Vale Of White Horse | OX12 7EY | ON61487 | Freehold | House | 4 | MV-T | £176,173 | £226,553 |
| 82890 | 2, St Johns Court, Oxford Lane | Oxfordshire | Vale Of White Horse | OX12 7EY | ON61487 | Freehold | House | 2 | MV-T | £110,503 | £149,312 |
| 82891 | 3, St Johns Court, Oxford Lane | Oxfordshire | Vale Of White Horse | OX12 7EY | ON61487 | Freehold | House | 2 | MV-T | £118,502 | £160,121 |
| 82892 | 4, St Johns Court, Oxford Lane | Oxfordshire | Vale Of White Horse | OX12 7EY | ON61487 | Freehold | House | 2 | MV-T | £110,503 | £149,312 |
| 82893 | 5, St Johns Court, Oxford Lane | Oxfordshire | Vale Of White Horse | OX12 7EY | ON61487 | Freehold | House | 2 | MV-T | £110,503 | £149,312 |
| 82894 | 6, St Johns Court, Oxford Lane | Oxfordshire | Vale Of White Horse | OX12 7EY | ON61487 | Freehold | House | 3 | MV-T | £132,001 | £178,361 |
| 82895 | 7, St Johns Court, Oxford Lane | Oxfordshire | Vale Of White Horse | OX12 7EY | ON61487 | Freehold | House | 3 | MV-T | £123,392 | £166,728 |
| 82896 | 8, St Johns Court, Oxford Lane | Oxfordshire | Vale Of White Horse | OX12 7EY | ON61487 | Freehold | House | 3 | MV-T | £123,947 | £167,478 |
| 82897 | 9, St Johns Court, Oxford Lane | Oxfordshire | Vale Of White Horse | OX12 7EY | ON61487 | Freehold | House | 3 | MV-T | £132,001 | £178,361 |
| 82898 | 10, St Johns Court, Oxford Lane | Oxfordshire | Vale Of White Horse | OX12 7EY | ON61487 | Freehold | House | 3 | MV-T | £132,001 | £178,361 |
| 82899 | 11, St Johns Court, Oxford Lane | Oxfordshire | Vale Of White Horse | OX12 7EY | ON61487 | Freehold | Bungalow | 3 | MV-T | £139,125 | £187,987 |
| 83081 | 33, Stockey End, Abingdon | Oxfordshire | Vale Of White Horse | OX14 2NF | ON44081 | Freehold | House | 3 | MV-T | £69,634 | £135,664 |
| 83209 | 6, Stonehill Walk, Abingdon | Oxfordshire | Vale Of White Horse | OX14 5QH | ON76066 | Freehold | House | 3 | MV-T | £78,856 | £143,466 |
| 83210 | 8, Stonehill Walk, Abingdon | Oxfordshire | Vale Of White Horse | OX14 5QH | ON78245 | Freehold | House | 3 | MV-T | £74,950 | £136,358 |
| 83226 | 19, Stonhouse Crescent, Radley | Oxfordshire | Vale Of White Horse | OX14 3AF | ON62468 | Freehold | House | 3 | MV-T | £77,850 | £157,467 |
| 83235 | 10, Storksbill Lane, Southmoor | Oxfordshire | Vale Of White Horse | OX13 5FQ | ON310787 | Freehold | House | 3 | EUV-SH | £114,400 | |
| 83236 | 12, Storksbill Lane, Southmoor | Oxfordshire | Vale Of White Horse | OX13 5FQ | ON310787 | Freehold | House | 3 | EUV-SH | £110,300 | |
| 83237 | 14, Storksbill Lane, Southmoor | Oxfordshire | Vale Of White Horse | OX13 5FQ | ON310787 | Freehold | Flat | 1 | EUV-SH | £87,993 | |
| 83238 | 16, Storksbill Lane, Southmoor | Oxfordshire | Vale Of White Horse | OX13 5FQ | ON310787 | Freehold | Flat | 1 | EUV-SH | £87,993 | |
| 83239 | 18, Storksbill Lane, Southmoor | Oxfordshire | Vale Of White Horse | OX13 5FQ | ON310787 | Freehold | Flat | 1 | EUV-SH | £87,993 | |
| 83240 | 20, Storksbill Lane, Southmoor | Oxfordshire | Vale Of White Horse | OX13 5FQ | ON310787 | Freehold | House | 3 | EUV-SH | £139,791 | |
| 83241 | 22, Storksbill Lane, Southmoor | Oxfordshire | Vale Of White Horse | OX13 5FQ | ON310787 | Freehold | House | 3 | EUV-SH | £139,791 | |
| | | | | | | | | | | | |

| JLL |
|---------------------------------------|
| Sovereign Housing Association Limited |
| Sovereign Housing Capital Plc |
| 31 October 2019 |
| |

| | | | | | | | | Bedroom | Basis of | | |
|----------------------|------------------------------|-------------|---------------------|----------|--------------|------------------------|------------|---------|-----------|----------|----------|
| New ActiveH Asset ID | Address | County | Local Authority | Postcode | Title Number | Freehold or Leasehold? | Asset Type | Numbers | Valuation | EUV-SH | MV-T |
| 83273 | 6, Strode Court, Kennington | Oxfordshire | Vale Of White Horse | OX1 5NW | ON246586 | Freehold | Flat | 2 | EUV-SH | £82,500 | |
| 83274 | 7, Strode Court, Kennington | Oxfordshire | Vale Of White Horse | OX1 5NW | ON246586 | Freehold | Flat | 2 | EUV-SH | £82,500 | |
| 83275 | 8, Strode Court, Kennington | Oxfordshire | Vale Of White Horse | OX1 5NW | ON246586 | Freehold | Flat | 1 | EUV-SH | £71,300 | |
| 83284 | 1, Stuart Place, Wallingford | Oxfordshire | South Oxfordshire | OX10 9GL | ON233603 | Freehold | House | 2 | EUV-SH | £78,707 | |
| 83285 | 2, Stuart Place, Wallingford | Oxfordshire | South Oxfordshire | OX10 9GL | ON233603 | Freehold | House | 2 | EUV-SH | £79,080 | |
| 83286 | 3, Stuart Place, Wallingford | Oxfordshire | South Oxfordshire | OX10 9GL | ON233603 | Freehold | House | 2 | EUV-SH | £79,086 | |
| 83287 | 4, Stuart Place, Wallingford | Oxfordshire | South Oxfordshire | OX10 9GL | ON233603 | Freehold | House | 2 | EUV-SH | £79,086 | |
| 83288 | 5, Stuart Place, Wallingford | Oxfordshire | South Oxfordshire | OX10 9GL | ON233603 | Freehold | House | 3 | EUV-SH | £91,827 | |
| 83325 | 2, Synderford Close, Didcot | Oxfordshire | South Oxfordshire | OX11 7TU | ON167226 | Freehold | House | 2 | MV-T | £74,662 | £135,835 |
| 83326 | 4, Synderford Close, Didcot | Oxfordshire | South Oxfordshire | OX11 7TU | ON167226 | Freehold | House | 2 | MV-T | £73,557 | £133,824 |
| 83327 | 6, Synderford Close, Didcot | Oxfordshire | South Oxfordshire | OX11 7TU | ON167226 | Freehold | House | 2 | MV-T | £74,306 | £135,187 |
| 83328 | 8, Synderford Close, Didcot | Oxfordshire | South Oxfordshire | OX11 7TU | ON167226 | Freehold | House | 2 | MV-T | £74,662 | £135,835 |
| 83329 | 10, Synderford Close, Didcot | Oxfordshire | South Oxfordshire | OX11 7TU | ON167226 | Freehold | House | 2 | MV-T | £74,664 | £135,838 |
| 83330 | 12, Synderford Close, Didcot | Oxfordshire | South Oxfordshire | OX11 7TU | ON167226 | Freehold | House | 2 | MV-T | £74,662 | £135,835 |
| 83331 | 14, Synderford Close, Didcot | Oxfordshire | South Oxfordshire | OX11 7TU | ON167226 | Freehold | House | 2 | MV-T | £118,511 | £160,133 |
| 83332 | 16, Synderford Close, Didcot | Oxfordshire | South Oxfordshire | OX11 7TU | ON167226 | Freehold | House | 2 | MV-T | £74,662 | £135,835 |
| 83333 | 18, Synderford Close, Didcot | Oxfordshire | South Oxfordshire | OX11 7TU | ON167226 | Freehold | House | 2 | MV-T | £74,662 | £135,835 |
| 83334 | 20, Synderford Close, Didcot | Oxfordshire | South Oxfordshire | OX11 7TU | ON167226 | Freehold | House | 2 | MV-T | £74,662 | £135,835 |
| 83335 | 22, Synderford Close, Didcot | Oxfordshire | South Oxfordshire | OX11 7TU | ON167226 | Freehold | House | 2 | MV-T | £74,662 | £135,835 |
| 83336 | 24, Synderford Close, Didcot | Oxfordshire | South Oxfordshire | OX11 7TU | ON167226 | Freehold | House | 2 | MV-T | £74,662 | £135,835 |
| 83337 | 26, Synderford Close, Didcot | Oxfordshire | South Oxfordshire | OX11 7TU | ON167226 | Freehold | House | 2 | MV-T | £74,662 | £135,835 |
| 83338 | 28, Synderford Close, Didcot | Oxfordshire | South Oxfordshire | OX11 7TU | ON167226 | Freehold | House | 3 | MV-T | £83,088 | £151,164 |
| 83339 | 30, Synderford Close, Didcot | Oxfordshire | South Oxfordshire | OX11 7TU | ON167226 | Freehold | House | 3 | MV-T | £80,514 | £146,482 |
| 83340 | 32, Synderford Close, Didcot | Oxfordshire | South Oxfordshire | OX11 7TU | ON167226 | Freehold | House | 3 | MV-T | £83,088 | £151,164 |
| 83341 | 43, Synderford Close, Didcot | Oxfordshire | South Oxfordshire | OX11 7UT | ON167226 | Freehold | House | 3 | MV-T | £83,088 | £151,164 |
| 83342 | 45, Synderford Close, Didcot | Oxfordshire | South Oxfordshire | OX11 7UT | ON167226 | Freehold | House | 3 | MV-T | £80,514 | £146,482 |
| 83343 | 47, Synderford Close, Didcot | Oxfordshire | South Oxfordshire | OX11 7UT | ON167226 | Freehold | House | 3 | MV-T | £83,088 | £151,164 |
| 83344 | 49, Synderford Close, Didcot | Oxfordshire | South Oxfordshire | OX11 7UT | ON167226 | Freehold | House | 3 | MV-T | £83.088 | £151.164 |
| 83345 | 51, Synderford Close, Didcot | Oxfordshire | South Oxfordshire | OX11 7TU | ON167226 | Freehold | House | 3 | MV-T | £83,088 | £151,164 |
| 83494 | 2, The Green, Townsend Road | Wiltshire | Vale Of White Horse | SN6 8AR | ON197055 | Freehold | House | 3 | EUV-SH | £90,447 | |
| 83495 | 4, The Green, Townsend Road | Wiltshire | Vale Of White Horse | SN6 8AR | ON197055 | Freehold | House | 3 | EUV-SH | £90,447 | |
| 83496 | 6, The Green, Townsend Road | Wiltshire | Vale Of White Horse | SN6 8AR | ON197055 | Freehold | House | 3 | EUV-SH | £88,645 | |
| 83497 | 8, The Green, Townsend Road | Wiltshire | Vale Of White Horse | SN6 8AR | ON197055 | Freehold | House | 3 | EUV-SH | £90,452 | |
| 83498 | 17, The Green, Townsend Road | Wiltshire | Vale Of White Horse | SN6 8AR | ON197055 | Freehold | House | 2 | EUV-SH | £78,380 | |
| 83499 | 19, The Green, Townsend Road | Wiltshire | Vale Of White Horse | SN6 8AR | ON197055 | Freehold | House | 2 | EUV-SH | £75,665 | |
| 83500 | 21, The Green, Townsend Road | Wiltshire | Vale Of White Horse | SN6 8AR | ON197055 | Freehold | House | 3 | EUV-SH | £90,447 | |
| 83501 | 23, The Green, Townsend Road | Wiltshire | Vale Of White Horse | SN6 8AR | ON197055 | Freehold | House | 3 | EUV-SH | £90,447 | |
| 83600 | 2, The Paddocks, Enstone | Oxfordshire | West Oxfordshire | OX7 4AZ | ON306738 | Freehold | House | 3 | EUV-SH | £129,918 | |
| 83601 | 4, The Paddocks, Enstone | Oxfordshire | West Oxfordshire | OX7 4AZ | ON306738 | Freehold | House | 3 | EUV-SH | £129,918 | |
| 83602 | 5, The Paddocks, Enstone | Oxfordshire | West Oxfordshire | OX7 4AZ | ON306738 | Freehold | Maisonette | 1 | EUV-SH | £82,494 | |
| 83603 | 6, The Paddocks, Enstone | Oxfordshire | West Oxfordshire | OX7 4AZ | ON306738 | Freehold | House | 3 | EUV-SH | £129,918 | |
| 83604 | 7, The Paddocks, Enstone | Oxfordshire | West Oxfordshire | OX7 4AZ | ON306738 | Freehold | Maisonette | 1 | EUV-SH | £82,494 | |
| 83605 | 9, The Paddocks, Enstone | Oxfordshire | West Oxfordshire | OX7 4AZ | ON306738 | Freehold | House | 2 | EUV-SH | £113,634 | |
| 83606 | 10, The Paddocks, Enstone | Oxfordshire | West Oxfordshire | OX7 4AZ | ON306738 | Freehold | Maisonette | 2 | EUV-SH | £80,000 | |
| 83607 | 11, The Paddocks, Enstone | Oxfordshire | West Oxfordshire | OX7 4AZ | ON306738 | Freehold | House | 2 | EUV-SH | £115,753 | |
| 83608 | 12, The Paddocks, Enstone | Oxfordshire | West Oxfordshire | OX7 4AZ | ON306738 | Freehold | Maisonette | 2 | EUV-SH | £78,900 | |
| 83609 | 13, The Paddocks, Enstone | Oxfordshire | West Oxfordshire | OX7 4AZ | ON306738 | Freehold | Maisonette | 2 | EUV-SH | £101,904 | |
| 83610 | 14, The Paddocks, Enstone | Oxfordshire | West Oxfordshire | OX7 4AZ | ON306738 | Freehold | Bungalow | 1 | EUV-SH | £94,231 | |
| 83611 | 15, The Paddocks, Enstone | Oxfordshire | West Oxfordshire | OX7 4AZ | ON306738 | Freehold | Maisonette | 2 | EUV-SH | £101,904 | |
| 83612 | 27, The Paddocks, Enstone | Oxfordshire | West Oxfordshire | OX7 4AZ | ON306738 | Freehold | House | 2 | EUV-SH | £58,000 | |
| 83613 | 29, The Paddocks, Enstone | Oxfordshire | West Oxfordshire | OX7 4AZ | ON306738 | Freehold | House | 2 | EUV-SH | £85,600 | |
| 83614 | 31, The Paddocks, Enstone | Oxfordshire | West Oxfordshire | OX7 4AZ | ON306738 | Freehold | House | 2 | EUV-SH | £115,767 | |
| 83615 | 33, The Paddocks, Enstone | Oxfordshire | West Oxfordshire | OX7 4AZ | ON306738 | Freehold | House | 2 | EUV-SH | £115,767 | |
| 83649 | 1, The Sidings, Wallingford | Oxfordshire | South Oxfordshire | OX10 9GN | ON233603 | Freehold | House | 3 | EUV-SH | £91,827 | |
| 83650 | 2, The Sidings, Wallingford | Oxfordshire | South Oxfordshire | OX10 9GN | ON233603 | Freehold | House | 2 | EUV-SH | £79,086 | |
| 83651 | 3, The Sidings, Wallingford | Oxfordshire | South Oxfordshire | OX10 9GN | ON233603 | Freehold | House | 3 | EUV-SH | £87,608 | |
| 83652 | 4, The Sidings, Wallingford | Oxfordshire | South Oxfordshire | OX10 9GN | ON233603 | Freehold | House | 2 | EUV-SH | £79,086 | |
| 83653 | 5, The Sidings, Wallingford | Oxfordshire | South Oxfordshire | OX10 9GN | ON233603 | Freehold | House | 3 | EUV-SH | £91,827 | |
| | | | | | | | | | | | |

| JLL |
|---------------------------------------|
| Sovereign Housing Association Limited |
| Sovereign Housing Capital Plc |
| 31 October 2019 |
| |

| | | | | | | | | Bedroom | Basis of | | |
|----------------------|--|-------------|---------------------|----------------------|----------------------|------------------------|------------|---------|------------------|--------------------|----------------------|
| New ActiveH Asset ID | Address | County | Local Authority | Postcode | Title Number | Freehold or Leasehold? | Asset Type | Numbers | Valuation | EUV-SH | MV-T |
| 83654 | 6, The Sidings, Wallingford | Oxfordshire | South Oxfordshire | OX10 9GN | ON233603 | Freehold | House | 2 | EUV-SH | £145,000 | |
| 83655 | 9, The Street, Crowmarsh Gifford | Oxfordshire | South Oxfordshire | OX10 8EA | ON302059 | Freehold | House | 2 | EUV-SH | £90,600 | |
| 83656 | 7A, The Street, Crowmarsh Gifford | Oxfordshire | South Oxfordshire | OX10 8EA | ON302059 | Freehold | House | 2 | EUV-SH | £90,600 | |
| 83676 | 12A, The Tower Centre, Alvescot Road | Oxfordshire | West Oxfordshire | OX18 3JG | ON204996 | Leasehold | Flat | 1 | MV-T | £59,691 | £95,832 |
| 83677 | 12B, The Tower Centre, Alvescot Road | Oxfordshire | West Oxfordshire | OX18 3JG | ON204996 | Leasehold | Flat | 1 | MV-T | £59,691 | £95,832 |
| 83678 | 13A, The Tower Centre, Alvescot Road | Oxfordshire | West Oxfordshire | OX18 3JG | ON204996 | Leasehold | Flat | 1 | MV-T | £59,691 | £95,832 |
| 83679 | 13B, The Tower Centre, Alvescot Road | Oxfordshire | West Oxfordshire | OX18 3JG | ON204996 | Leasehold | Flat | 1 | MV-T | £59,691 | £95,832 |
| 83682 | 1, The Vines, Abbey Close | Oxfordshire | Vale Of White Horse | OX14 3LJ | ON231171 | Freehold | House | 3 | MV-T | £82,823 | £150,683 |
| 83683 | 2, The Vines, Abbey Close | Oxfordshire | Vale Of White Horse | OX14 3LJ | ON231171 | Freehold | House | 3 | MV-T | £82,823 | £150,683 |
| 83684 | 3, The Vines, Abbey Close | Oxfordshire | Vale Of White Horse | OX14 3LJ | ON231171 | Freehold | House | 3 | MV-T | £82,823 | £150,683 |
| 83685 | 4, The Vines, Abbey Close | Oxfordshire | Vale Of White Horse | OX14 3LJ | ON231171 | Freehold | House | 3 | MV-T | £82,823 | £150,683 |
| 83686 | 5, The Vines, Abbey Close | Oxfordshire | Vale Of White Horse | OX14 3LJ | ON231171 | Freehold | House | 2 | MV-T | £71,424 | £129,943 |
| 83687 | 6, The Vines, Abbey Close | Oxfordshire | Vale Of White Horse | OX14 3LJ | ON231171 | Freehold | House | 2 | MV-T | £71,424 | £129,943 |
| 83688 | 7, The Vines, Abbey Close | Oxfordshire | Vale Of White Horse | OX14 3LJ | ON231171 | Freehold | House | 2 | MV-T | £71,424 | £129,943 |
| 83689 | 8, The Vines, Abbey Close | Oxfordshire | Vale Of White Horse | OX14 3LJ | ON231171 | Freehold | House | 2 | MV-T | £111,471 | £150,621 |
| 83690 | 9, The Vines, Abbey Close | Oxfordshire | Vale Of White Horse | OX14 3LJ | ON231171 | Freehold | House | 2 | MV-T | £71,426 | £129,947 |
| 83730 | 1, The Willows, Causeway | Oxfordshire | Cherwell | OX26 6DY | ON214477 | Freehold | Flat | 1 | EUV-SH | £53,697 | |
| 83731 | 2, The Willows, Causeway | Oxfordshire | Cherwell | OX26 6DY | ON214477 | Freehold | Flat | 1 | EUV-SH | £53,697 | |
| 83732 | 3, The Willows, Causeway | Oxfordshire | Cherwell | OX26 6DY | ON214477 | Freehold | Flat | 1 | EUV-SH | £52,657 | |
| 83733 | 4, The Willows, Causeway | Oxfordshire | Cherwell | OX26 6DY | ON214477 | Freehold | Flat | 1 | EUV-SH | £52,645 | |
| 83734 | 5, The Willows, Causeway | Oxfordshire | Cherwell | OX26 6DY | ON214477 | Freehold | Flat | 1 | EUV-SH | £53,697 | |
| 83735 | 6, The Willows, Causeway | Oxfordshire | Cherwell | OX26 6DY | ON214477 | Freehold | Flat | 1 | EUV-SH | £53,697 | |
| 83736 | 7, The Willows, Causeway | Oxfordshire | Cherwell | OX26 6DY | ON214477 | Freehold | Flat | 1 | EUV-SH | £51,506 | |
| 83737 | 8, The Willows, Causeway | Oxfordshire | Cherwell | OX26 6DY | ON214477 | Freehold | Flat | 1 | EUV-SH | £52,645 | |
| 83738 | 9, The Willows, Causeway | Oxfordshire | Cherwell | OX26 6DY | ON214477 | Freehold | Flat | 1 | EUV-SH | £53,697 | |
| 83739 | 10, The Willows, Causeway | Oxfordshire | Cherwell | OX26 6DY | ON214477 | Freehold | Flat | 1 | EUV-SH | £52,645 | |
| 83740 | 11, The Willows, Causeway | Oxfordshire | Cherwell | OX26 6DY | ON214477 | Freehold | Flat | 1 | EUV-SH | £52,657 | |
| 83741 | 12, The Willows, Causeway | Oxfordshire | Cherwell | OX26 6DY | ON214477 | Freehold | Flat | 1 | EUV-SH | £52,645 | |
| 83742 | 13, The Willows, Causeway | Oxfordshire | Cherwell | OX26 6DY | ON214477 | Freehold | Flat | 1 | EUV-SH | £53,696 | |
| 83743 | 14, The Willows, Causeway | Oxfordshire | Cherwell | OX26 6DY | ON214477 | Freehold | Flat | 1 | EUV-SH | £53,697 | |
| 83744 | 15, The Willows, Causeway | Oxfordshire | Cherwell | OX26 6DY | ON214477 | Freehold | Flat | 1 | EUV-SH | £52,400 | |
| 83745 | 16, The Willows, Causeway | Oxfordshire | Cherwell | OX26 6DY | ON214477 | Freehold | Flat | 1 | EUV-SH | £52,645 | |
| 83746 | 17, The Willows, Causeway | Oxfordshire | Cherwell | OX26 6DY | ON214477 | Freehold | Flat | 1 | EUV-SH | £53,696 | |
| 83747 | 18, The Willows, Causeway | Oxfordshire | Cherwell | OX26 6DY | ON214477 | Freehold | Flat | 1 | EUV-SH | £52,400 | |
| 83748 | 19, The Willows, Causeway | Oxfordshire | Cherwell | OX26 6DY | ON214477 | Freehold | Flat | 1 | EUV-SH | £51,506 | |
| 83749 | 20, The Willows, Causeway | Oxfordshire | Cherwell | OX26 6DY | ON214477 | Freehold | Flat | 1 | EUV-SH | £53,697 | |
| 83803 | 7, Town End Road, Faringdon | Oxfordshire | Vale Of White Horse | SN7 7UP | ON80480 | Freehold | House | 3 | MV-T | £72,648 | £132,170 |
| 83804 | 9, Town End Road, Faringdon | Oxfordshire | Vale Of White Horse | SN7 7UW | ON196307 | Freehold | House | 3 | MV-T | £73,792 | £134,252 |
| 83808 | 18, Town End Road, Faringdon | Oxfordshire | Vale Of White Horse | SN7 7UP | ON38965 | Freehold | House | 3 | MV-T | £75,485 | £137,332 |
| 83809 | 23, Town End Road, Faringdon | Oxfordshire | Vale Of White Horse | SN7 7UW | ON42167 | Freehold | House | 3 | MV-T | £75,153 | £136,729 |
| 83810 | 26, Town End Road, Faringdon | Oxfordshire | Vale Of White Horse | SN7 7UR | ON39635 | Freehold | House | 3 | MV-T | £74,072 | £134,760 |
| 83811 | 33, Town End Road, Faringdon | Oxfordshire | Vale Of White Horse | SN7 7UW | ON42831 | Freehold | House | 3 | MV-T | £87,956 | £160,021 |
| 83812 | 34, Town End Road, Faringdon | Oxfordshire | Vale Of White Horse | SN7 7UR | ON42831 ON47071 | Freehold | House | 3 | MV-T | £73,007 | £132,824 |
| 83814 | 46, Town End Road, Faringdon | Oxfordshire | Vale Of White Horse | SN7 7UR | ON53233 | Freehold | House | 3 | MV-T | £75,236 | £132,824 £136,879 |
| 83816 | 63, Town End Road, Faringdon | Oxfordshire | Vale Of White Horse | SN7 7UR | ON53233 ON51327 | Freehold | House | 3 | MV-T | £74,517 | £135,571 |
| 83844 | 1, Towns End, Giernalls Road | Oxfordshire | West Oxfordshire | OX29 9TX | ON239306 | Freehold | House | 2 | EUV-SH | £71,852 | 1155,571 |
| 83845 | 2, Towns End, Giernalls Road | Oxfordshire | West Oxfordshire | OX29 9TX OX29 9TX | ON239306 ON239306 | Freehold | Flat | 2 | EUV-SH EUV-SH | £71,852 £58,773 | |
| 83845 | 3, Towns End, Giernalls Road | Oxfordshire | West Oxfordshire | OX29 9TX OX29 9TX | ON239306 ON239306 | Freehold | House | 2 | EUV-SH EUV-SH | £71,852 | |
| 83845 | Towns End, Giernalis Road Towns End, Giernalls Road | Oxfordshire | West Oxfordshire | OX29 91X OX29 9TX | ON239306 ON239306 | Freehold | Flat | 2 | EUV-SH EUV-SH | £71,852 £58,772 | |
| 83847 83848 | 4, Towns End, Giernalis Road 5, Towns End, Giernalls Road | Oxfordshire | West Oxfordshire | OX29 91X OX29 9TX | ON239306 ON239306 | Freehold | House | 2 | EUV-SH EUV-SH | £58,772 £71,852 | |
| 83848 83849 | | Oxfordshire | | OX29 9TX OX29 9TX | ON239306 ON239306 | Freehold | Flat | 2 | EUV-SH EUV-SH | £71,852 £66,705 | |
| | 6, Towns End, Giernalls Road | | West Oxfordshire | | | | | 2 | | | |
| 83850 | 7, Towns End, Giernalls Road | Oxfordshire | West Oxfordshire | OX29 9TX | ON239306 | Freehold | House | - | EUV-SH | £71,852 | |
| 83851 | 8, Towns End, Giernalls Road | Oxfordshire | West Oxfordshire | OX29 9TX | ON239306 | Freehold | Flat | 2 | EUV-SH | £65,704 | |
| 83852 | 10, Towns End, Giernalls Road | Oxfordshire | West Oxfordshire | OX29 9TX | ON239306 | Freehold | House | 2 | EUV-SH | £71,852 | |
| 83853 | 12, Towns End, Giernalls Road | Oxfordshire | West Oxfordshire | OX29 9TX | ON239306 | Freehold | House | 2 | EUV-SH | £71,852 | |
| 83854 | 14, Towns End, Giernalls Road | Oxfordshire | West Oxfordshire | OX29 9TX | ON239306 | Freehold | House | 3 | EUV-SH | £83,985 | |
| 83855 | 16, Towns End, Giernalls Road | Oxfordshire | West Oxfordshire | OX29 9TX | ON239306 | Freehold | House | 3 | EUV-SH | £83,985 | C12C 005 |
| 83970 | 40, Tuckers Road, Faringdon | Oxfordshire | Vale Of White Horse | SN7 7YG | ON165354 | Freehold | House | 2 | MV-T | £69,301 | £126,081 |
| | | | | | | | | | | | |

| JLL |
|---------------------------------------|
| Sovereign Housing Association Limited |
| Sovereign Housing Capital Plc |
| 31 October 2019 |
| |

| | | | | | | | | Bedroom | Basis of | | |
|----------------------|--|-------------|---------------------|----------------------|----------------------|------------------------|------------|---------|------------------|----------|----------|
| New ActiveH Asset ID | Address | County | Local Authority | Postcode | Title Number | Freehold or Leasehold? | Asset Type | Numbers | Valuation | EUV-SH | MV-T |
| 83971 | 1, Tudor Close, Wallingford | Oxfordshire | South Oxfordshire | OX10 9GP | ON233603 | Freehold | House | 2 | EUV-SH | £145,000 | |
| 83972 | 2, Tudor Close, Wallingford | Oxfordshire | South Oxfordshire | OX10 9GP | ON233603 | Freehold | House | 2 | EUV-SH | £79,086 | |
| 83973 | 3, Tudor Close, Wallingford | Oxfordshire | South Oxfordshire | OX10 9GP | ON233603 | Freehold | House | 2 | EUV-SH | £79,086 | |
| 83974 | 4, Tudor Close, Wallingford | Oxfordshire | South Oxfordshire | OX10 9GP | ON233603 | Freehold | House | 2 | EUV-SH | £79,080 | |
| 83975 | 5, Tudor Close, Wallingford | Oxfordshire | South Oxfordshire | OX10 9GP | ON233603 | Freehold | House | 2 | EUV-SH | £79,086 | |
| 83976 | 6, Tudor Close, Wallingford | Oxfordshire | South Oxfordshire | OX10 9GP | ON233603 | Freehold | Flat | 1 | EUV-SH | £64,521 | |
| 83977 | 7, Tudor Close, Wallingford | Oxfordshire | South Oxfordshire | OX10 9GP | ON233603 | Freehold | Flat | 1 | EUV-SH | £64,521 | |
| 83978 | 8, Tudor Close, Wallingford | Oxfordshire | South Oxfordshire | OX10 9GP | ON233603 | Freehold | Flat | 1 | EUV-SH | £64,527 | |
| 83979 | 9, Tudor Close, Wallingford | Oxfordshire | South Oxfordshire | OX10 9GP | ON233603 | Freehold | Flat | 1 | EUV-SH | £64,521 | |
| 83980 | 10, Tudor Close, Wallingford | Oxfordshire | South Oxfordshire | OX10 9GP | ON233603 | Freehold | Flat | 1 | EUV-SH | £64,521 | |
| 83981 | 11, Tudor Close, Wallingford | Oxfordshire | South Oxfordshire | OX10 9GP | ON233603 | Freehold | Flat | 1 | EUV-SH | £64,521 | |
| 83982 | 12, Tudor Close, Wallingford | Oxfordshire | South Oxfordshire | OX10 9GP | ON233603 | Freehold | Flat | 1 | EUV-SH | £64,521 | |
| 83983 | 14, Tudor Close, Wallingford | Oxfordshire | South Oxfordshire | OX10 9GP | ON233603 | Freehold | Flat | 1 | EUV-SH | £64,521 | |
| 83984 | 15, Tudor Close, Wallingford | Oxfordshire | South Oxfordshire | OX10 9GP | ON233603 | Freehold | Flat | 1 | EUV-SH | £64,220 | |
| 83985 | 16, Tudor Close, Wallingford | Oxfordshire | South Oxfordshire | OX10 9GP | ON233603 | Freehold | Flat | 1 | EUV-SH | £64,521 | |
| 84159 | 53, Upavon Way, Carterton | Oxfordshire | West Oxfordshire | OX18 1AS | ON100867 | Freehold | House | 3 | MV-T | £77,935 | £141,790 |
| 84235 | 1, Vine Cottages, Causeway | Oxfordshire | Cherwell | OX26 6DL | ON214477 | Freehold | House | 1 | EUV-SH | £69,472 | |
| 84236 | 2, Vine Cottages, Causeway | Oxfordshire | Cherwell | OX26 6DL | ON214477 | Freehold | House | 1 | EUV-SH | £69,871 | |
| 84237 | 3, Vine Cottages, Causeway | Oxfordshire | Cherwell | OX26 6DL | ON214477 | Freehold | House | 1 | EUV-SH | £69,871 | |
| 84238 | 4, Vine Cottages, Causeway | Oxfordshire | Cherwell | OX26 6DL | ON214477 | Freehold | House | 1 | EUV-SH | £69,862 | |
| 84239 | 5, Vine Cottages, Causeway | Oxfordshire | Cherwell | OX26 6DL | ON214477 | Freehold | House | 2 | EUV-SH | £78,857 | |
| 84240 | 6, Vine Cottages, Causeway | Oxfordshire | Cherwell | OX26 6DL | ON214477 | Freehold | House | 2 | EUV-SH | £78,046 | |
| 84241 | 7, Vine Cottages, Causeway | Oxfordshire | Cherwell | OX26 6DL | ON214477 | Freehold | House | 2 | EUV-SH | £76,182 | |
| 84242 | 8, Vine Cottages, Causeway | Oxfordshire | Cherwell | OX26 6DL | ON214477 | Freehold | House | 2 | EUV-SH | £78,046 | |
| 84243 | 26, Vintner Road, Abingdon | Oxfordshire | Vale Of White Horse | OX14 3PF | ON254030 | Freehold | Flat | 1 | EUV-SH | £61,785 | |
| 84243 | 28, Vintner Road, Abingdon | Oxfordshire | Vale Of White Horse | OX14 3PF | ON254030 | Freehold | Flat | 1 | EUV-SH | £61,785 | |
| 84245 | 30, Vintner Road, Abingdon | Oxfordshire | Vale Of White Horse | OX14 3PF | ON254030 | Freehold | Flat | 2 | EUV-SH | £64,647 | |
| 84245 | 32, Vintner Road, Abingdon | Oxfordshire | Vale Of White Horse | OX14 3PF | ON254030 | Freehold | Flat | 1 | EUV-SH | £61,785 | |
| 84240 | 34, Vintner Road, Abingdon | Oxfordshire | Vale Of White Horse | OX14 3PF | ON254030 | Freehold | Flat | 2 | EUV-SH | £62,798 | |
| 84248 | 36, Vintner Road, Abingdon | Oxfordshire | Vale Of White Horse | OX14 3PF | ON254030 | Freehold | Flat | 1 | EUV-SH | £61,785 | |
| 84249 | 38, Vintner Road, Abingdon | Oxfordshire | Vale Of White Horse | OX14 3PF | ON254030 | Freehold | Flat | 2 | EUV-SH | £65,611 | |
| 84250 | 40, Vintner Road, Abingdon | Oxfordshire | Vale Of White Horse | OX14 3PF | ON254030 | Freehold | Flat | 2 | EUV-SH | £65,611 | |
| 84251 | 40, Vintner Road, Abingdon 42, Vintner Road, Abingdon | Oxfordshire | Vale Of White Horse | OX14 3PF | ON254030 | Freehold | Flat | 1 | EUV-SH | £61,785 | |
| 84252 | 42, Vintner Road, Abingdon 44, Vintner Road, Abingdon | Oxfordshire | Vale Of White Horse | OX14 3PF OX14 3PF | ON254030 | Freehold | Flat | 2 | EUV-SH | £62,805 | |
| 84252 | 46, Vintner Road, Abingdon | Oxfordshire | Vale Of White Horse | OX14 3PF OX14 3PF | ON254030 | Freehold | Flat | 2 | EUV-SH | £61,785 | |
| 84253 | 48, Vintner Road, Abingdon 48, Vintner Road, Abingdon | Oxfordshire | Vale Of White Horse | OX14 3PF | ON254030 | Freehold | Flat | 2 | EUV-SH | £62,487 | |
| 84750 | 22, Whitelock Road, Abingdon | Oxfordshire | Vale Of White Horse | OX14 1NZ | ON141971 | Freehold | House | 3 | MV-T | £73,972 | £135.664 |
| 84788 | 13, Wick Close, Peachcroft | Oxfordshire | Vale Of White Horse | OX14 1N2 OX14 2NQ | ON44144 | Freehold | House | 3 | MV-T | £74,564 | £135,664 |
| 84849 | 26, Willow Brook, Abingdon | Oxfordshire | Vale Of White Horse | OX14 2NQ OX14 1UN | ON225238 | Freehold | Flat | 1 | EUV-SH | £61,231 | 1135,004 |
| 84850 | 28, Willow Brook, Abingdon | Oxfordshire | Vale Of White Horse | OX14 10N OX14 1UN | ON225238 | Freehold | Flat | 1 | EUV-SH | £60,557 | |
| 84851 | 30, Willow Brook, Abingdon | Oxfordshire | Vale Of White Horse | OX14 10N OX14 1UN | ON225238 | Freehold | Flat | 1 | EUV-SH | £61,231 | |
| 84852 | 32, Willow Brook, Abingdon | Oxfordshire | Vale Of White Horse | OX14 10N OX14 1UN | ON225238 | Freehold | Flat | 1 | EUV-SH | £60,559 | |
| 84853 | 34, Willow Brook, Abingdon | Oxfordshire | Vale Of White Horse | OX14 10N OX14 1UN | ON225238 | Freehold | Flat | 1 | EUV-SH | £61,239 | |
| 84854 | 36, Willow Brook, Abingdon | Oxfordshire | Vale Of White Horse | OX14 10N OX14 1UN | ON225238 | Freehold | Flat | 1 | EUV-SH | £61,239 | |
| 84855 | · · · · · · · · · · · · · · · · · · · | Oxfordshire | Vale Of White Horse | OX14 10N OX14 1UN | ON225238 | Freehold | Flat | 1 | EUV-SH | £61,239 | |
| 84855 | 38, Willow Brook, Abingdon 40, Willow Brook, Abingdon | Oxfordshire | Vale Of White Horse | OX14 10N OX14 1UN | ON225238 ON225238 | Freehold | Flat | 1 | EUV-SH EUV-SH | £60,339 | |
| | · · · · · · · · · · · · · · · · · · · | | | | | | | - | | | |
| 84857 | 42, Willow Brook, Abingdon | Oxfordshire | Vale Of White Horse | OX14 1UN | ON225238 | Freehold | Flat | 1 | EUV-SH | £61,231 | C424 420 |
| 84859 | 83, Willow Road, Ambrosden | Oxfordshire | Cherwell | OX25 2RT | ON263873 | Freehold | House | 2 | MV-T | £68,398 | £124,439 |
| 84860 | 85, Willow Road, Ambrosden | Oxfordshire | Cherwell | OX25 2RT | ON263873 | Freehold | House | 2 | MV-T | £68,398 | £124,439 |
| 84861 | 87A, Willow Road, Ambrosden | Oxfordshire | Cherwell | OX25 2RT | ON263873 | Freehold | Flat | - | MV-T | £63,048 | £114,705 |
| 84862 | 87B, Willow Road, Ambrosden | Oxfordshire | Cherwell | OX25 2RT | ON263873 | Freehold | Flat | 2 | MV-T | £63,050 | £114,708 |
| 84863 | 89A, Willow Road, Ambrosden | Oxfordshire | Cherwell | OX25 2RT | ON263873 | Freehold | House | 3 | MV-T | £74,816 | £136,114 |
| 84864 | 89B, Willow Road, Ambrosden | Oxfordshire | Cherwell | OX25 2RT | ON263873 | Freehold | House | 3 | MV-T | £78,672 | £143,131 |
| 84867 | 26, Willow Walk, Wantage | Oxfordshire | Vale Of White Horse | OX12 9EN | ON122454 | Freehold | House | 3 | MV-T | £74,072 | £134,760 |
| 84923 | 2, Woodcote Way, Abingdon | Oxfordshire | Vale Of White Horse | OX14 5NE | ON77279 | Freehold | House | 3 | MV-T | £73,140 | £133,066 |
| 84924 | 4, Woodcote Way, Abingdon | Oxfordshire | Vale Of White Horse | OX14 5NE | ON74210 | Freehold | House | 3 | MV-T | £72,077 | £131,131 |
| 85023 | 130 Abbey Road, Popley, Basingstoke | Hampshire | Basingstoke & Deane | RG24 9ED | HP536298 | Freehold | House | 3 | MV-T | £74,613 | £135,746 |
| 85024 | 390 Abbey Road, Popley, Basingstoke | Hampshire | Basingstoke & Deane | RG24 9EL | HP351801 | Freehold | House | 3 | MV-T | £74,613 | £135,746 |
| | | | | | | | | | | | |

| Valuer: | JLL |
|--------------------|---------------------------------------|
| Borrower: | Sovereign Housing Association Limited |
| Issuer: | Sovereign Housing Capital Plc |
| Date of Valuation: | 31 October 2019 |

| New ActiveH Asset ID | | | | | | | | | | | |
|----------------------|--|-----------|--|----------------------|----------------------|------------------------|----------------|---------|------------------|---------------------|----------------------|
| | Address | County | Local Authority | Postcode | Title Number | Freehold or Leasehold? | Asset Type | Numbers | Valuation | EUV-SH | MV-T |
| 85066 | 3 Aldbury Court, Grove Road, | Hampshire | New Forest | BH25 7DJ | HP614199 | Freehold | Flat | 2 | EUV-SH | £75,998 | |
| 85067 | 4 Aldbury Court, Grove Road, | Hampshire | New Forest | BH25 7DJ | HP614199 | Freehold | Flat | 2 | EUV-SH | £75,998 | |
| 85068 | 5 Aldbury Court, Grove Road, | Hampshire | New Forest | BH25 7DJ | HP614199 | Freehold | Flat | 1 | EUV-SH | £78,194 | |
| 85070 | 7 Aldbury Court, Grove Road, | Hampshire | New Forest | BH25 7DJ | HP614199 | Freehold | Flat | 2 | EUV-SH | £75,842 | |
| 85072 | 9 Aldbury Court, Grove Road, | Hampshire | New Forest | BH25 7DJ | HP614057 | Freehold | Flat | 2 | EUV-SH | £76,047 | |
| 85073 | 10 Aldbury Court, Grove Road, | Hampshire | New Forest | BH25 7DJ | HP614057 | Freehold | Flat | 2 | EUV-SH | £75,977 | |
| 85074 | 11 Aldbury Court, Grove Road, | Hampshire | New Forest | BH25 7DJ | HP614057 | Freehold | Flat | 1 | EUV-SH | £78,216 | |
| 85075 | 12 Aldbury Court, Grove Road, | Hampshire | New Forest | BH25 7DJ | HP614057 | Freehold | Flat | 1 | EUV-SH | £78,216 | |
| 85076 | 14 Aldbury Court, Grove Road, | Hampshire | New Forest | BH25 7DJ | HP614057 | Freehold | Flat | 2 | EUV-SH | £75,899 | |
| 85078 | 16 Aldbury Court, Grove Road, | Hampshire | New Forest | BH25 7DJ | HP614057 | Freehold | Flat | 1 | EUV-SH | £78,565 | |
| 85165 | 47 Allington Rise, Sherfield On Loddon, Hook | Hampshire | Basingstoke & Deane | RG27 0ST | HP698454 | Freehold | House | 3 | EUV-SH | £83,743 | |
| 85195 | 63 Alma Road,Bordon | Hampshire | East Hampshire | GU35 0DH | HP533877 | Freehold | House | 2 | MV-T | £114,321 | £154,471 |
| 85243 | 15 Apollo Drive,Bordon | Hampshire | East Hampshire | GU35 0DY | HP401304 | Freehold | House | 3 | MV-T | £76,453 | £139,094 |
| 85252 | 1 Aspen House, The Hollies, Mapledurwell | Hampshire | Basingstoke & Deane | RG24 7NJ | HP657496 | Freehold | Flat | 2 | EUV-SH | £83,300 | |
| 85253 | 2 Aspen House, The Hollies, Mapledurwell | Hampshire | Basingstoke & Deane | RG24 7NJ | HP657496 | Freehold | Flat | 2 | EUV-SH | £83,300 | |
| 85254 | 3 Aspen House, The Hollies, Mapledurwell | Hampshire | Basingstoke & Deane | RG24 7NJ | HP657496 | Freehold | Flat | 2 | EUV-SH | £83,300 | |
| 85255 | 4 Aspen House, The Hollies, Mapledurwell | Hampshire | Basingstoke & Deane | RG24 7NJ | HP657496 | Freehold | Flat | 2 | EUV-SH | £83,300 | |
| 85256 | 5 Aspen House, The Hollies, Mapledurwell | Hampshire | Basingstoke & Deane | RG24 7NJ | HP657496 | Freehold | Flat | 2 | EUV-SH | £83,300 | |
| 85257 | 6 Aspen House, The Hollies, Mapledurwell | Hampshire | Basingstoke & Deane | RG24 7NJ | HP657496 | Freehold | Flat | 2 | EUV-SH | £83,300 | |
| 85258 | 7 Aspen House, The Hollies, Mapledurwell | Hampshire | Basingstoke & Deane | RG24 7NJ | HP657496 | Freehold | Flat | 2 | EUV-SH | £83,300 | |
| 85259 | 8 Aspen House, The Hollies, Mapledurwell | Hampshire | Basingstoke & Deane | RG24 7NJ | HP657496 | Freehold | Flat | 2 | EUV-SH | £83,300 | |
| 85260 | 9 Aspen House, The Hollies, Mapledurwell | Hampshire | Basingstoke & Deane | RG24 7NJ | HP657496 | Freehold | Flat | 2 | EUV-SH | £83,300 | |
| 85261 | 10 Aspen House, The Hollies, Mapledurwell | Hampshire | Basingstoke & Deane | RG24 7NJ | HP657496 | Freehold | Flat | 2 | EUV-SH | £83,300 | |
| 85262 | 11 Aspen House, The Hollies, Mapledurwell | Hampshire | Basingstoke & Deane | RG24 7NJ | HP657496 | Freehold | Flat | 2 | EUV-SH | £83,300 | |
| 85263 | 12 Aspen House, The Hollies, Mapledurwell | Hampshire | Basingstoke & Deane | RG24 7NJ | HP657496 | Freehold | Flat | 2 | EUV-SH | £83,300 | |
| 85264 | 13 Aspen House, The Hollies, Mapledurwell | Hampshire | Basingstoke & Deane | RG24 7NJ | HP657496 | Freehold | Flat | 2 | EUV-SH | £83,300 | |
| 85265 | 14 Aspen House, The Hollies, Mapledurwell | Hampshire | Basingstoke & Deane | RG24 7NJ | HP657496 | Freehold | Flat | 2 | EUV-SH | £83,300 | |
| 85266 | 15 Aspen House, The Hollies, Mapledurwell | Hampshire | Basingstoke & Deane | RG24 7NJ | HP657496 | Freehold | Flat | 2 | EUV-SH | £83,300 | |
| 85267 | 16 Aspen House, The Hollies, Mapledurwell | Hampshire | Basingstoke & Deane | RG24 7NJ | HP657496 | Freehold | Flat | 2 | EUV-SH | £83,300 | |
| 85318 | 1 Avington Way, Taylors Farm, Sherfield On Loddon | Hampshire | Basingstoke & Deane | RG27 0AY | HP710656 | Freehold | Flat | 1 | EUV-SH | £59,454 | |
| 85320 | 3 Avington Way, Taylors Farm, Sherfield On Loddon | Hampshire | Basingstoke & Deane | RG27 0AY | HP710656 | Freehold | Flat | 1 | EUV-SH | £59,454 | |
| 85322 | 5 Avington Way, Taylors Farm, Sherfield On Loddon | Hampshire | Basingstoke & Deane | RG27 0AY | HP710656 | Freehold | Flat | 1 | EUV-SH | £59,454 | |
| 85324 | 7 Avington Way, Taylors Farm, Sherfield On Loddon | Hampshire | Basingstoke & Deane | RG27 0AY | HP710656 | Freehold | Flat | 1 | EUV-SH | £59,454 | |
| 85326 | 9 Avington Way, Taylors Farm, Sherfield On Loddon | Hampshire | Basingstoke & Deane | RG27 0AY | HP710656 | Freehold | Flat | 1 | EUV-SH | £59,454 | |
| 85328 | 11 Avington Way, Taylors Farm, Sherfield On Loddon | Hampshire | Basingstoke & Deane | RG27 0AY | HP710656 | Freehold | Flat | 1 | EUV-SH | £59,454 | |
| 85404 | 43 Bain Avenue, | Surrey | Surrey Heath | GU15 2RX | SY491529 | Freehold | House | 3 | EUV-SH | £93,000 | |
| 85514 | 17 Barton Cross,Horndean | Hampshire | East Hampshire | PO8 9PQ | HP363564 | Freehold | House | 2 | MV-T | £75,701 | £137,726 |
| 85557 | Flat 22 Bath Place, Winchester | Hampshire | Winchester | SO22 5HH | HP662019 | Freehold | Flat | 1 | EUV-SH | £105,800 | 1137,720 |
| 85558 | Flat 23 Bath Place, Winchester | Hampshire | Winchester | SO22 5HH | HP662019 | Freehold | Flat | 1 | EUV-SH | £105,800 | |
| 85559 | Flat 24 Bath Place, Winchester | Hampshire | Winchester | SO22 5HH | HP662019 | Freehold | Flat | 1 | EUV-SH | £105,800 | |
| 85550 | Flat 25 Bath Place, Winchester | Hampshire | Winchester | SO22 5HH | HP662019 | Freehold | Flat | 1 | EUV-SH | £105,800 | |
| 85563 | Flat 32 Bath Place, Winchester | Hampshire | Winchester | SO22 5HH | HP662019 | Freehold | Flat | 1 | EUV-SH | £105,800 | |
| 85565 | Flat 34 Bath Place, Winchester | Hampshire | Winchester | SO22 5HH | HP662019 | Freehold | Flat | 1 | EUV-SH | £105,800 | |
| 85569 | 1 Beales Court, West Tytherley | Wiltshire | Test Valley | SP5 1TH | HP445250 | Freehold | House | 3 | EUV-SH | £89,141 | |
| 85570 | 2 Beales Court, West Tytherley | Wiltshire | Test Valley | SP5 1TH | HP445250 | Freehold | House | 2 | EUV-SH | £79,278 | |
| | | Wiltshire | Test Valley | SP5 1TH | HP445250 HP445250 | Freehold | House | 2 | EUV-SH EUV-SH | £79,278 £94,770 | |
| 85571 | 3 Beales Court, West Tytherley | | | | | | | | | | |
| 85572 | 4 Beales Court, West Tytherley | Wiltshire | Test Valley | SP5 1TH | HP445250 | Freehold | House | 3 | EUV-SH | £89,141 | |
| 85573 | 5 Beales Court, West Tytherley | Wiltshire | Test Valley | SP5 1TH | HP445250 | Freehold | House | 2 | EUV-SH | £79,278 | |
| 85574 | 6 Beales Court, West Tytherley | Wiltshire | Test Valley | SP5 1TH | HP445250 | Freehold | House | 2 | EUV-SH | £79,276 | |
| 85575 | 7 Beales Court, West Tytherley | Wiltshire | Test Valley | SP5 1TH | HP445250 | Freehold | House | - | EUV-SH | £89,141 | |
| 85576 | 8 Beales Court, West Tytherley | Wiltshire | Test Valley | SP5 1TH | HP445250 | Freehold | House | 3 | EUV-SH | £89,141 | |
| 85577 | 9 Beales Court, West Tytherley | Wiltshire | Test Valley | SP5 1TH | HP445250 | Freehold | House | 2 | EUV-SH | £79,276 | |
| 85578 | 10 Beales Court, West Tytherley | Wiltshire | Test Valley | SP5 1TH | HP445250 | Freehold | House | 3 | EUV-SH | £89,141 | |
| 85579 | 5 Beaufort Road,Bordon | Hampshire | East Hampshire | GU35 0JQ | HP358342 | Freehold | House | 2 | MV-T | £71,278 | £129,679 |
| 85693 | 91 Bernstein Road, Brighton Hill, Basingstoke | Hampshire | Basingstoke & Deane | RG22 4NG | HP339005 | Freehold | House | 2 | EUV-SH | £59,200 | |
| 85866 | 9 Brahms Road, Brighton Hill, Basingstoke | Hampshire | Basingstoke & Deane | RG22 4JH | HP466207 | Freehold | House | 3 | EUV-SH | £106,800 | |
| 85869 | 12 Brahms Road, Brighton Hill, Basingstoke | Hampshire | Basingstoke & Deane Basingstoke & Deane | RG22 4JH RG22 4JH | HP310108 HP459444 | Freehold Freehold | House House | 2 | MV-T MV-T | £97,119 £100,718 | £145,309 £150,692 |
| 85872 | 15 Brahms Road, Brighton Hill, Basingstoke | Hampshire | | | | | | | | | |

| Valuer: | JLL |
|--------------------|---------------------------------------|
| Borrower: | Sovereign Housing Association Limited |
| Issuer: | Sovereign Housing Capital Plc |
| Date of Valuation: | 31 October 2019 |

| 1 2.2 atoms Road, Bington Hill, Saingstoke Hampphire Baingstoke Access P622 4/H M5595 Freehold House 3 M 5556 1 Bridge Mead, Meenstoke Hampphire Winchester 5023 208 H4489908 Freehold House 1 CLI 5556 3 Bridge Mead, Meenstoke Hampphire Winchester 5023 208 H4489908 Freehold House 1 CLI 5556 4 fringe Mead, Meenstoke Hampphire Winchester 5023 208 H448908 Freehold House 2 CLI 55571 5 fringe Mead, Meenstoke Hampphire Winchester 5023 208 H489908 Freehold House 2 CLI 55571 9 fringe Mead, Meenstoke Hampphire Winchester 5023 208 H489908 Freehold House 2 CLI 55581 11 Broadver Cles, Engeworthy Hampphire Winchester 5023 207 H489908 Freehold House 3 MM 55581 11 Broadver Cles, Engeworthy </th <th></th> <th>Address</th> <th>County</th> <th>Local Australian</th> <th></th> <th></th> <th></th> <th></th> <th></th> <th></th> <th></th> <th></th> | | Address | County | Local Australian | | | | | | | | |
|---|--------------------|---|-----------|---------------------|----------|--------------|------------------------|------------|---------|-----------|----------|----------|
| Bisse Hamphire Winchester SO2 300 HM89908 Freehold Bunglow 2 EU BSSF 2 Bridge Maxi, Meentske HampShire Winchester SO2 300 HM89908 Freehold House 1 EU BSSF 3 Bridge Maxi, Meentske HampShire Winchester SO2 300 HM89908 Freehold House 3 EU BSS7 3 Bridge Maxi, Meentske HampShire Winchester SO2 300 HM89908 Freehold House 3 EU BSS7 3 Bridge Maxi, Meentske HampShire Winchester SO2 300 HM89908 Freehold House 3 EU BSS7 9 Bridge Maxi, Meentske HampShire Winchester SO2 376, HV73514 Freehold Hat 2 EU BSS8 10 froadwer Clase, Meentske HampShire Winchester SO2 377, HV73514 Freehold Hat 2 EU BSS9 14 froadwer Clase, Maxikan, Basingtoke A Bane ManpShire So2 377, < | w ActiveH Asset ID | | County | Local Authority | Postcode | Title Number | Freehold or Leasehold? | Asset Type | Numbers | Valuation | EUV-SH | MV-T |
| 8586 2 indige Maad, Meentokie Hampphre Winchetter 5023 208 Prekad0 Freehold Nouse 1 ULU 8596 3 indige Maad, Meentokie Hampphre Winchetter 5023 208 Prekad08 Freehold Nouse 2 ULU 8597 5 indige Maad, Meentokie Hampphre Winchetter 5032 208 Prekad08 Freehold Nouse 2 ULU 8597 5 indige Maad, Meentokie Hampphre Winchetter 5032 208 Prekad08 Freehold Nouse 2 ULU 8597 7 indige Maad, Meentokie Hampphre Winchetter 5032 208 Prekad08 Freehold Nouse 2 ULU 8597 8 indige Maad, Meentokie Hampphre Winchetter 5032 208 Prekad08 Freehold House 2 ULU 8597 8 indige Maad, Meentokie Hampphre Winchetter 5032 208 Prekad08 Freehold House 2 ULU 8598 1 indisonierro Cres, Micksing Ansampter Hampphre Winchetter 5022 77L Preshold House 3 Moad 8504 1 indisonierro Cres, Micksing Ansampter Hampphre Baingtoke Roarne RO22 502 Preshold < | 375 | 22 Brahms Road, Brighton Hill, Basingstoke | Hampshire | Basingstoke & Deane | RG22 4JH | HP599793 | Freehold | House | 3 | MV-T | £100,718 | £150,692 |
| 8586 3 kruige Mead, Meontole Hampphre Winchetter 5023 208 HP489988 Freebold Bung 9 8597 5 krige Mead, Meontole Hampphre Winchetter 5032 208 HP489988 Freebold Biolog 3 ULU 8597 6 krige Mead, Meontole Hampphre Winchetter 5032 208 HP489988 Freebold Noose 3 ULU 8597 6 krige Mead, Meontole Hampphre Winchetter 5032 208 HP489988 Freebold Noose 3 ULU 8598 10 Broadriew Close, Kingsworthy Hampphre Winchetter 5023 71 HP489988 Freebold Freeb | 966 | 1 Bridge Mead, Meonstoke | Hampshire | Winchester | SO32 3DB | HP489908 | Freehold | Bungalow | 2 | EUV-SH | £82,183 | |
| BSB6 A Indige Mead, Meontobie Hampphre Winchetter SD22 200 HP489900 Freebold Nouse 2 ULU BS971 6 Indige Mead, Meontobie Hampphre Winchetter SD23 200 HP489900 Freebold Nouse 2 ULU BS972 7 Indige Mead, Meontobie Hampphre Winchetter SD23 200 HP489900 Freebold Nouse 2 ULU BS974 8 Indige Mead, Meontobie Hampphre Winchetter SD23 200 HP489900 Freebold Nouse 2 ULU BS974 8 Indige Mead, Meontobie Hampphre Winchetter SD23 200 HP489900 Freebold Rouse 2 ULU BS98 10 Inordewe Cose, Indivision, Rasingstroke Hampphre Winchetter SD23 200 HP499000 Freebold House 3 MMD BS94 11 Inordewe Cose, Indivision, Rasingstroke Hampphre Basingstroke Rouse ROUSE Freebold House 3 MMD BS040 10 Contall frouse | 967 | 2 Bridge Mead, Meonstoke | Hampshire | Winchester | SO32 3DB | HP489908 | Freehold | House | 1 | EUV-SH | £71,187 | |
| 8570 5 findiger Mead, Meontolate Hampshire Numbetstr 5022 200 HP448908 Freehold Noase 2 U 8572 7 findiger Mead, Meontolate Hampshire Winchestr 5022 200 HP448908 Freehold House 2 U 8573 8 findiger Mead, Meontolate Hampshire Winchestr 5022 200 HP485908 Freehold House 2 U 8574 9 findiger Mead, Meontolate Hampshire Winchestr 5023 207 HP735124 Freehold Hau 2 U 8598 118 tradievice Coos, Kingsworthy Hampshire Winchestr 5023 7R HP735124 Freehold Hau 2 U 8591 14 Bradaview Coos, Kingsworthy Hampshire Winchestr 5023 7R HP735124 Freehold Hau 2 U U 86147 14 Bradaview Coos, Kingsworthy Hampshire Winchestr 5023 7R HP735124 Freehold House 3 MM 80264 16 Consel-Machin, Basingstoke Sampse 622 500 H9137034 Freehold House 3 MM 80264 16 Consel-Machin, Basingstoke Hampshire Basingstoke & Donae 622 200 H9139134 | 968 | 3 Bridge Mead, Meonstoke | Hampshire | Winchester | SO32 3DB | HP489908 | Freehold | House | 1 | EUV-SH | £71,180 | |
| 83971 6 fordige Moad, Meentotek Hamgshire Nunchster 5022 308 HH489908 Freehold House 2 CUU 83972 8 fordige Mead, Meentotek Hamgshire Winchster 5022 308 HH489908 Freehold House 2 CUU 83974 9 fordige Mead, Meentotek Hamgshire Winchster 5022 378 HH489908 Freehold File 2 CUU 83984 10 Broadview Close, Kingsworthy Hamgshire Winchster 5023 7FL HP735124 Freehold File 2 CUU 85091 11 Broadview Close, Kingsworthy Hamgshire Winchster 5023 7FL HP735124 Freehold House 3 MM 86104 12 Campsie Close, Buckkin, Basingtoche Samgtoche Singtoche Singto | 969 | 4 Bridge Mead, Meonstoke | Hampshire | Winchester | SO32 3DB | HP489908 | Freehold | Bungalow | 2 | EUV-SH | £82,183 | |
| B3972Prindige Macal, MenatobieHampshireHampshireWinchester5022 208HP48908FreeholdHouse2CUU85973Bindige Macal, MenatobieHampshireWinchester5022 208HP48908FreeholdHau2CUU8598410 Brackiver Close, fingsworthyHampshireWinchester5022 378HP735124FreeholdFlat2CUU8598511 Brackiver Close, fingsworthyHampshireWinchester5023 774HP735124FreeholdFlat2CUU8504013 Gradier Close, fucksin, BasingstokeMampshireWinchester5023 774HP735124FreeholdHouse3MA8504114 Gradier Close, fucksin, BasingstokeHampshireBasingstoke RobeneR622 50CH731736FreeholdHouse3MA8504213 Carmichel Var, Mighton HII, BasingstokeHampshireBasingstoke RobeneR622 50CH731736FreeholdHouse3MA8504413 Carmichel Var, Mighton HII, BasingstokeHampshireBasingstoke RobeneR624 70CH731746FreeholdHouse3MA8626710 Challer Vare, Tiche KlaseHampshireBasingstoke RobeneR624 70CH731746HreeholdHouse3MA8626710 Charler Vare, Tiche KlaseHampshireBasingstoke RobeneR624 70CH731746HreeholdHouse3MA8626710 Charler Vare, Tiche KlaseHampshireBasingstoke RobeneR624 7 | 970 | 5 Bridge Mead, Meonstoke | Hampshire | Winchester | SO32 3DB | HP489908 | Freehold | House | 3 | EUV-SH | £88,838 | |
| BisPrigeBindrige Mard, MonstoheHampshrieMinchesterS022 308MP489908FreeholdHuceQCUUBS984Dindradver Close, fingsworthyHampshrieWinchesterS023 7F.MP735124FreeholdFildQCUUBS985Di Braadver Close, fingsworthyHampshrieWinchesterS023 7F.MP735124FreeholdFildQCUUBS974Di Roadver Close, fingsworthyHampshrieMinchesterS023 7F.MP735124FreeholdHauQCUUBS140Di Cachegi Luckkin, BasingstokeNampshrieBasingstoke BoeneR622 SD.H37303FreeholdHouseQMMBS203BS Campie Close, Buckkin, BasingstokeHampshrieBasingstoke BoeneR622 SD.H31344FreeholdHouseQMMBS244S1 Carrichele Way, Brighton Hu, BasingstokeHampshrieBasingstoke BoeneR624 RCH31344FreeholdHouseQMMBS245S1 Carrichele Way, Brighton Hu, BasingstokeHampshrieBasingstoke BoeneR624 RCH31344FreeholdHouseQMMBS246G Chalet Hu, BasingstokeHampshrieBasingstoke BoeneR624 RCH31344FreeholdHouseQMMBS247G Chalot Maw, Then Holler, MajneghtoneHampshrieBasingstoke BoeneR624 RCH31344FreeholdHouseQMMBS247G Chalot Maw, Then Holler, MajneghtoneHampshrieBasingstoke BoeneR624 RCH313 | 971 | 6 Bridge Mead, Meonstoke | Hampshire | Winchester | SO32 3DB | HP489908 | Freehold | House | 2 | EUV-SH | £80,221 | |
| 857349 slage Mead, MenashkeHamphireWinchester5032 208PH28390PrecholdHsuse2CU8598911 broadvev Cose, IngravorthyHamphireWinchester5023 71.PH733124FrecholdFlat2CUU8549114 broadvev Cose, IngravorthyHamphireWinchester5023 71.PH733124FrecholdFlat2CUU8540415 Cabell Road,SurreyGuildlordGU2 81.S7586652PrecholdHouse4CUU8540481 Campic Cose, Buckkin, BasingstokeHamphireBasingstoke AbeaneR622 SDQPH307016House3MM8503481 Campic Cose, Buckkin, BasingstokeHamphireBasingstoke AbeaneR622 SDQPH307015FrecholdHouse3MM8503412 Camichael Was, Birghton Hill, BasingstokeHamphireBasingstoke AbeaneR622 ANLPH32330FrecholdHouse3MM8524443 Cammo Close, Polerk, BasingstokeHamphireBasingstoke AbeaneR622 ANLPH32343FrecholdHouse3MM8526412 Cahline Close, South Han, BasingstokeHamphireBasingstoke AbeaneR622 ANLPH31544FrecholdHouse3MM8526412 Chalmore Close, South Han, BasingstokeHamphireBasingstoke AbeaneR622 ANLPH31544FrecholdHouse3MM8526412 Chalmore Close, South Han, BasingstokeHamphireBasingstoke AbeaneR624 ANLPH3154 | 972 | 7 Bridge Mead, Meonstoke | Hampshire | Winchester | SO32 3DB | HP489908 | Freehold | House | 3 | EUV-SH | £89,269 | |
| 15988 11 Broadview Closk, Kingsworthy Hamphire Winchester SO23 7FL HP735124 Freehold Fild 2 EUR 85599 11 Broadview Closk, Kingsworthy Hamphire Winchester SO23 7FL HP735124 Freehold Field Field 2 EUR 85540 12 Grable Rad. Surger Guildord Clu 2U Sty56955 Freehold House 3 MM 85640 13 Carapie Close, Buckkin, Basingstole Hamphire Basingstole & Deane RC22 SO2 HP31334 Freehold House 3 MM 85624 53 Carapie Close, Buckkin, Basingstole Hamphire Basingstole & Deane RC22 SO2 HP31334 Freehold House 3 MM 85264 64 Chentry Maes, Match Wars, Basingstole Hamphire Basingstole & Deane RC22 SO2 HP31334 Freehold House 3 MM 85264 64 Chentry Mees, Match Wars, Basingstole Hamphire Basingstole & Deane RC24 SOL HP31344 Freehold House 3 MM 85267 12 Cheltrer Mees, Thetholies, Maledurwell Hamphire | 973 | 8 Bridge Mead, Meonstoke | Hampshire | Winchester | SO32 3DB | HP489908 | Freehold | House | 2 | EUV-SH | £80,221 | |
| is Page1 Brandview Cose, KngeworthyHamphireWinchesterSO23 7k.HP73124PreeholFileLQUU864911/5 Cabell Road,SurreyGuildfordGU2 8J.Sy6662PreeholHouseAGUID86404A Garmon Cose, Suckkin, BasingstokeHamphireBasingstoke AbeaneRG2 2502HP37033PreeholHouseAM86204S Campie Cose, Suckkin, BasingstokeHamphireBasingstoke AbeaneRG2 2502HP33043FreeholHouseAM86204S Camrichael Way, Brighton Hill, BasingstokeHamphireBasingstoke AbeaneRG2 4VAHP33123FreeholdHouseAM86264A Garmin Cose, Socky BasingstokeHamphireBasingstoke AbeaneRG2 4VAHP33124FreeholdHouseAM8626412 Calineer Cose, Socky Ham, BasingstokeHamphireBasingstoke AbeaneRG2 4VAHP33134FreeholdHouseAM8626412 Calineer Cose, Socky Ham, BasingstokeHamphireBasingstoke AbeaneRG2 4VIHP33134FreeholdHouseAM863676 Chahet Hill, Rodel CurvellHamphireBasingstoke AbeaneRG2 4VIHP63496FreeholdHouseAM863686 Charty Mews, The Holles, Mapled curvellHamphireBasingstoke AbeaneRG2 4VIHP65496FreeholdHouseAM863676 Charty Mews, The Holles, Mapled curvellHamphireBasingstoke Abea | 974 | 9 Bridge Mead, Meonstoke | Hampshire | Winchester | SO32 3DB | HP489908 | Freehold | House | 2 | EUV-SH | £80,221 | |
| is 991 14 Brandview Cose, Magsworthy Hampshire Winchester 5022 7P. HP32132 Freehold House 4 EUX 86140 14 Gaingrom Cose, Buckkin, Basingstole Hampshire Basingstole & Deare RG22 500 H937016 Freehold House 3 MM 86203 83 Carges Cose, Buckkin, Basingstole Hampshire Basingstole & Deare RG22 500 H937016 Freehold House 3 MM 86204 84 Carges Cose, Buckkin, Basingstole Hampshire Basingstole & Deare RG22 400 H935032 Freehold House 3 MM 86264 64 Cargen Cose, Buckkin, Basingstole Hampshire Basingstole & Deare RG24 401 H935132 Freehold House 3 MM 86266 66 Cale Hill Bordon Hampshire Basingstole & Deare RG24 401 H935132 Freehold House 3 MM 86267 6 Chary Meex, Inter Mills, Basingstole Hampshire Basingstole & Deare RG24 701 H951796 Freehold House 3 MM 86267 6 Chary Meex, Inter Mills, Basingstole Hampshire Basingstole & Deare RG24 701 H951796 Freehold House 3 MM 86267 | 988 | 10 Broadview Close, Kingsworthy | Hampshire | Winchester | SO23 7FL | HP735124 | Freehold | Flat | 2 | EUV-SH | £74,800 | |
| 65.40 176 Cahell Road, 2000 176 Cahell Road, 2000 | 989 | 11 Broadview Close, Kingsworthy | Hampshire | Winchester | | HP735124 | Freehold | Flat | 2 | EUV-SH | £74,800 | |
| 16147 43 Cairagorm Close, Buckkin, Basingstoke Hampshire Basingstoke Boane RG2 2505 HP3733 Freehold House 3 MM 86203 83 Compsic Close, Buckkin, Basingstoke Hampshire Basingstoke & Deane RG2 2500 HP37034 Freehold House 3 MM 86204 51 Carmichael Way, Brighton Hill, Basingstoke Hampshire Basingstoke & Deane RG2 2401 HP35030 Freehold House 3 MM 86204 61 Charler Hill, Braingstoke Hampshire Basingstoke & Deane RG2 401 HP35030 Freehold House 3 MM 86264 12 Challoner Close, South Ham, Basingstoke Hampshire Basingstoke & Deane RG2 241E HP31434 Freehold House 1 DUR 4 | 991 | 14 Broadview Close, Kingsworthy | Hampshire | | | HP735124 | | Flat | 2 | EUV-SH | £74,800 | |
| 83 Campace Cose, Buckkin, Basingstoke Hampshire Basingstoke & Deane RC22 SDQ HP307016 Freehold House 3 MM 86204 87 Campic Cose, Buckkin, Basingstoke Hampshire Basingstoke & Deane RG22 AU HP30710 Freehold House 3 MM 86204 91 Carmichael Way, Brighton Hil, Basingstoke Hampshire Basingstoke & Deane RG22 AU HP3052 Freehold House 3 MM 86268 66 Chalet Hill,Bordon Hampshire Basingstoke & Deane RG22 BL HP30542 Freehold House 2 MM 86267 61 Charlt Mill,Bordon Hampshire Basingstoke & Deane RG22 BL HP301434 Freehold House 3 MM 86367 61 Cherry Mews, The Hollies, Mapledurwell Hampshire Basingstoke & Deane RG24 TV HP657466 Freehold House 3 MM 86369 63 Cherry Mews, The Hollies, Mapledurwell Hampshire Basingstoke & Deane RG24 TV HP657466 Freehold House 3 MM 86369 63 Cherry Mews, The Hollies, Mapledurwell Hampshire | 140 | 176 Cabell Road, | Surrey | Guildford | GU2 8JJ | SY569652 | Freehold | House | 4 | EUV-SH | £102,000 | |
| 6620487 Campsie Close, Buckkin, BasingstokeHampshireBasingstoke RoameRC22 SDQHP13494FreeholdHouse3MM8624849 Cayman Close, Popley, BasingstokeHampshireBasingstoke RoameRC24 9AQHP152032FreeholdHouse3MM8624662 Chalt Hill, BordonHampshireBasingstoke RoameRC24 9AQHP159052FreeholdHouse2MM8626612 Challoner Close, South Ham, BasingstokeHampshireBasingstoke RoameRC22 4UEHP31434FreeholdHouse3MM8627662 Charty, Mexy, Hatch Warren, BasingstokeHampshireBasingstoke RoameRC22 4UEHP31344FreeholdHouse3MM8636761 Cherry, Mexy, The Hollies, MapledurwellHampshireBasingstoke RoameRC24 7N1HP657496FreeholdHouse3MM8636862 Cherry, Mexy, The Hollies, MapledurwellHampshireBasingstoke RoameRC24 7N1HP657496FreeholdHouse3MM8636963 Cherry, Mexy, The Hollies, MapledurwellHampshireBasingstoke RoameRC24 7N1HP657496FreeholdHouse3MM8637064 Cherry, Mexy, The Hollies, MapledurwellHampshireBasingstoke RoameRC24 7N1HP657496FreeholdHouse3MM8637165 Cherry, Mexy, The Hollies, MapledurwellHampshireBasingstoke RoameRC24 7N1HP657496FreeholdHouse3MM863724 Chestnut | | | Hampshire | | | | | | | MV-T | £74,613 | £135,746 |
| i624451 Carmichael Way, Brighton HL, BasingstokeHampshireBasingstoke & DeaneRG22 4NLHP35012FreeholdHouse3M8624849 Cayman Close, Popley, BasingstokeHampshireEast HampshireG035 06QHP35052FreeholdHouse2MM8626666 Chalet Hill, BordonHampshireBasingstoke & DeaneRG22 40LHP310484FreeholdHouse2MM8626761 Charly Mews, Hat Maren, BasingstokeHampshireBasingstoke & DeaneRG22 40LHP310484FreeholdHouse3MM8636761 Charly Mews, Hat Maren, BasingstokeHampshireBasingstoke & DeaneRG24 7NIHP657496FreeholdHouse3MM8636862 Cherry Mews, The Hollies, MapledurwellHampshireBasingstoke & DeaneRG24 7NIHP657496FreeholdHouse3MM8636963 Cherry Mews, The Hollies, MapledurwellHampshireBasingstoke & DeaneRG24 7NIHP657496FreeholdHouse3MM8637064 Cherry Mews, The Hollies, MapledurwellHampshireBasingstoke & DeaneRG24 7NIHP657496FreeholdHouse3MM8637165 Cherry Mews, The Hollies, MapledurwellHampshireBasingstoke & DeaneRG24 7NIHP657496FreeholdHouse3MM863734 Chesth Urkenue,SurgeryWaveryGU9 8ULSY543613FreeholdHouse3MM863744 Cherry Mews, The Hollies, Mapledurwell </td <td></td> <td></td> <td></td> <td>-</td> <td></td> <td></td> <td></td> <td></td> <td></td> <td>MV-T</td> <td>£74,613</td> <td>£135,746</td> | | | | - | | | | | | MV-T | £74,613 | £135,746 |
| 8624849 Cayman Close, Popley, BasingstokeHampshireBasingstoke & DeaneRG24 9AQ,HP159052FreeholdHouse3MM8626661 Chalet Hill, BordonHampshireEast HampshireGU35 0BQ,HP365472FreeholdHouse2MM8628612 Chaltor Close, South Ham, BasingstokeHampshireBasingstoke & DeaneRG22 4UEHP31364FreeholdHouse3MM862876 Chantry Mews, Hatch Waren, BasingstokeHampshireBasingstoke & DeaneRG22 4UEHP31364FreeholdHouse3MM8636761 Cherry Mews, The Hollies, MapledurwellHampshireBasingstoke & DeaneRG24 7NIHP657496FreeholdHouse3MM8636663 Cherry Mews, The Hollies, MapledurwellHampshireBasingstoke & DeaneRG24 7NIHP657496FreeholdHouse3MM8636764 Cherry Mews, The Hollies, MapledurwellHampshireBasingstoke & DeaneRG24 7NIHP657496FreeholdHouse3MM8637165 Cherry Mews, The Hollies, MapledurwellHampshireBasingstoke & DeaneRG24 7NIHP657496FreeholdHouse3MM8637264 Cherry Mews, The Hollies, MapledurwellHampshireBasingstoke & DeaneRG24 7NIHP657496FreeholdHouse3MM8637344 Cherry Mews, The Hollies, MapledurwellHampshireTest ValleySO310ATHP73780FreeholdHouse2CM8638640 Cher | | | | - | | | | | | MV-T | £74,478 | £135,500 |
| 662666 Chalet Hill,BardonHampshireEar HampshireGU3 DBQHP365472FreeholdHouse2MM8628612 Challoner Close, South Ham, BasingstokeHampshireBasingstoke & DeaneRG22 6LEHP310484FreeholdHouse1EU8624732 Charnwood Close, Buckkin, BasingstokeHampshireBasingstoke & DeaneRG22 SDEHP30133FreeholdHouse3MM8636761 Cherry Mews, The Hollies, MapledurvellHampshireBasingstoke & DeaneRG24 TNIHP657496FreeholdHouse3MM8636963 Cherry Mews, The Hollies, MapledurvellHampshireBasingstoke & DeaneRG24 TNIHP657496FreeholdHouse3MM8636964 Cherry Mews, The Hollies, MapledurvellHampshireBasingstoke & DeaneRG24 TNIHP657496FreeholdHouse3MM8637165 Cherry Mews, The Hollies, MapledurvellHampshireBasingstoke & DeaneRG24 TNIHP657496FreeholdHouse3MM863734 Chestin Lerrace, WinchesterSurgeryWaverleyGU3 BULSY543613FreeholdHouse3MM863844 Chestin Lerrace, WinchesterSurgeryWaverleyGU3 BULSY543613FreeholdHouse3MM863844 Chestin Lerrace, WinchesterHampshireTest ValleySOS10ATHP739780FreeholdHouse2EU864444 Chivers Coad,HampshireTest ValleySOS10A | 244 | 51 Carmichael Way, Brighton Hill, Basingstoke | Hampshire | Basingstoke & Deane | RG22 4NL | HP352130 | Freehold | House | 3 | MV-T | £77,331 | £140,691 |
| 8628612 Challoner Close, South Ham, BasingstokeHampshireBasingstoke & DeaneRG22 GLEHP310484FreeholdHouse2MM862876 Chantry Mews, Hatch Warre, BasingstokeHampshireBasingstoke & DeaneRG22 UEHP341364FreeholdHouse1EU8638761 Cherry Mews, The Hollies, MapledurwellHampshireBasingstoke & DeaneRG24 7N1HP657496FreeholdHouse3MM8636863 Cherry Mews, The Hollies, MapledurwellHampshireBasingstoke & DeaneRG24 7N1HP657496FreeholdHouse3MM8636963 Cherry Mews, The Hollies, MapledurwellHampshireBasingstoke & DeaneRG24 7N1HP657496FreeholdHouse3MM8637064 Cherry Mews, The Hollies, MapledurwellHampshireBasingstoke & DeaneRG24 7N1HP657496FreeholdHouse3MM8637165 Cherry Mews, The Hollies, MapledurwellHampshireBasingstoke & DeaneRG24 7N1HP657496FreeholdHouse3MM863864 Chesri Mews, The Hollies, MapledurwellHampshireBasingstoke & DeaneRG24 7N1HP657496FreeholdHouse3MM8637165 Cherry Mews, The Hollies, MapledurwellHampshireBasingstoke & DeaneRG24 7N1HP657496FreeholdHouse2CM863864 Chesri Mews, The Hollies, MapledurwellHampshireTest ValleyS051 0ATHP73780FreeholdHouse2CM | 248 | 49 Cayman Close, Popley, Basingstoke | Hampshire | Basingstoke & Deane | RG24 9AQ | HP159052 | Freehold | House | 3 | MV-T | £74,613 | £135,746 |
| 862876 Chantry Mews, Hatch Warren, BasingstokeHampshireBasingstoke & DeaneRG22 4UEHP341364FreeholdHouse1EU863673 2 Charrwood Close, Buckskin, BasingstokeHampshireBasingstoke & DeaneRG22 5DEHP309133FreeholdHouse3MM8636761 Chrry Mews, The Hollies, MapledurwellHampshireBasingstoke & DeaneRG24 7NJHP657496FreeholdHouse3MM8636963 Chrry Mews, The Hollies, MapledurwellHampshireBasingstoke & DeaneRG24 7NJHP657496FreeholdHouse3MM8637064 Cherry Mews, The Hollies, MapledurwellHampshireBasingstoke & DeaneRG24 7NJHP657496FreeholdHouse3MM8637165 Cherry Mews, The Hollies, MapledurwellHampshireBasingstoke & DeaneRG24 7NJHP657496FreeholdHouse3MM863734 Chesil Terrace, WinchesterHampshireBasingstoke & DeaneRG24 7NJHP657496FreeholdHouse3MM863744 Chesil Terrace, WinchesterHampshireBasingstoke & DeaneRG24 7NJHP657496FreeholdHouse3MM863734 Chesil Terrace, WinchesterHampshireBasingstoke & DeaneRG24 7NJHP657496FreeholdHouse3MM863744 Chesil Terrace, WinchesterHampshireTest ValleySUD ATHP739780FreeholdHouse2EU864414 Chivers Road,Hamps | | 66 Chalet Hill,Bordon | Hampshire | East Hampshire | | HP365472 | | House | 2 | MV-T | £71,278 | £129,679 |
| 8634732 Charnwood Close, Buckskin, BasingstokeHampshireBasingstoke & DeaneRG22 SDEHP309133FreeholdHouse3MM8636761 Cherry Mews, The Hollies, MapledurwellHampshireBasingstoke & DeaneRG24 7NJHP657496FreeholdHouse3MM8636862 Cherry Mews, The Hollies, MapledurwellHampshireBasingstoke & DeaneRG24 7NJHP657496FreeholdHouse3MM8636963 Cherry Mews, The Hollies, MapledurwellHampshireBasingstoke & DeaneRG24 7NJHP657496FreeholdHouse3MM8637165 Cherry Mews, The Hollies, MapledurwellHampshireBasingstoke & DeaneRG24 7NJHP657496FreeholdHouse3MM8637165 Cherry Mews, The Hollies, MapledurwellHampshireBasingstoke & DeaneRG24 7NJHP657496FreeholdHouse3MM863734 Chesint Creace, WinchesterSurgeryWaveleyGU9 8ULSY534613FreeholdHouse3MM863864 Chesint Creace, South Ham, BasingstokeHampshireTest ValleySO51 0ATHP739780FreeholdHouse2EUU8644216 Chivers Road,HampshireTest ValleySO51 0ATHP739780FreeholdHouse2EUU8644318 Chivers Road,HampshireTest ValleySO51 0ATHP739780FreeholdHouse3EUU8644426 Chivers Road,HampshireTest ValleySO5 | | | | 0 | | | | | | MV-T | £73,121 | £133,031 |
| 8636761 Cherry Mews, The Hollies, MapledurvellHampshireBasingstoke & DeaneRG24 7NJHP657496FreeholdHouse3MM8636862 Cherry Mews, The Hollies, MapledurvellHampshireBasingstoke & DeaneRG24 7NJHP657496FreeholdHouse3MM8637064 Cherry Mews, The Hollies, MapledurvellHampshireBasingstoke & DeaneRG24 7NJHP657496FreeholdHouse3MM8637165 Cherry Mews, The Hollies, MapledurvellHampshireBasingstoke & DeaneRG24 7NJHP657496FreeholdHouse3MM8637364 Cherry Mews, The Hollies, MapledurvellHampshireBasingstoke & DeaneRG24 7NJHP657496FreeholdHouse3MM8637364 Cherry Mews, The Hollies, MapledurvellHampshireBasingstoke & DeaneRG24 7NJHP657496FreeholdHouse3MM8637364 Cherry Mews, The Hollies, MapledurvellHampshireWinchesterSO23 9HYHP34786FreeholdHouse3MM863844 Cheistru Arenue,SurreyWaverleyGU3 ULSY543613FreeholdHouse2EUV8644114 Chivers Road,HampshireTest ValleySO51 0ATHP739780FreeholdHouse2EUV8644216 Chivers Road,HampshireTest ValleySO51 0ATHP739780FreeholdHouse3EUV8644420 Chivers Road,HampshireTest ValleySO51 0AT <t< td=""><td></td><td>,</td><td></td><td>U U</td><td></td><td></td><td></td><td></td><td>-</td><td>EUV-SH</td><td>£53,600</td><td></td></t<> | | , | | U U | | | | | - | EUV-SH | £53,600 | |
| 8636862 Cherry Mews, The Hollies, MapledurvellHampshireBasingstoke & DeaneRG24 7NJHP657496FreeholdHouse3MM8636963 Cherry Mews, The Hollies, MapledurvellHampshireBasingstoke & DeaneRG24 7NJHP657496FreeholdHouse3MM8637165 Cherry Mews, The Hollies, MapledurvellHampshireBasingstoke & DeaneRG24 7NJHP657496FreeholdHouse3MM863734 Chesiri Terrace, WinchesterHampshireBasingstoke & DeaneRG24 7NJHP657496FreeholdHouse3MM863734 Chesiri Terrace, WinchesterHampshireBasingstoke & DeaneRG24 7NJHP657496FreeholdHouse3MM863864 Chesiri Terrace, WinchesterManpshireBasingstoke & DeaneRG24 7NJHP657496FreeholdHouse3MM8642440 Chivers Close, South Ham, BasingstokeMampshireWinchesterSO23 9HYHP348669FreeholdHouse3MM8644114 Chivers Road,HampshireTest ValleySO51 0ATHP739780FreeholdHouse2EUU8644216 Chivers Road,HampshireTest ValleySO51 0ATHP739780FreeholdHouse3EUU8644318 Chivers Road,HampshireTest ValleySO51 0ATHP739780FreeholdHouse3EUU8644420 Chivers Road,HampshireTest ValleySO51 0ATHP739780Freehold <td></td> <td>· · · · · · · · · · · · · · · · · · ·</td> <td>Hampshire</td> <td>Basingstoke & Deane</td> <td></td> <td></td> <td></td> <td>House</td> <td></td> <td>MV-T</td> <td>£74,613</td> <td>£135,746</td> | | · · · · · · · · · · · · · · · · · · · | Hampshire | Basingstoke & Deane | | | | House | | MV-T | £74,613 | £135,746 |
| 8636963 Cherry Mews, The Hollies, MapledurwellHampshireBasingstoke & DeaneRG24 7NJHP657496FreeholdHouse3MM8637064 Cherry Mews, The Hollies, MapledurwellHampshireBasingstoke & DeaneRG24 7NJHP657496FreeholdHouse3MM8637165 Cherry Mews, The Hollies, MapledurwellHampshireBasingstoke & DeaneRG24 7NJHP657496FreeholdHouse3MM863734 Chesil Terrace, WinchesterHampshireMinchesterSO23 9HYHP657496FreeholdHouse3EUV8642440 Chivers Close, South Ham, BasingstokeHampshireWaverleyGU9 8ULSY543613FreeholdHouse3EUV8644114 Chivers Road,HampshireTest ValleySO51 0ATHP739780FreeholdHouse2EUV8644216 Chivers Road,HampshireTest ValleySO51 0ATHP739780FreeholdHouse2EUV8644318 Chivers Road,HampshireTest ValleySO51 0ATHP739780FreeholdHouse3EUV8644626 Chivers Road,HampshireTest ValleySO51 0ATHP739780FreeholdHouse3EUV8644728 Chivers Road,HampshireTest ValleySO51 0ATHP739780FreeholdHouse3EUV8644626 Chivers Road,HampshireTest ValleySO51 0ATHP739780FreeholdHouse3EUV | | | Hampshire | - | | | | | | MV-T | £95,593 | £173,915 |
| 8637064 Cherry Mews, The Hollies, MapledurwellHampshireBasingstoke & DeaneRG24 7NJHP657496FreeholdHouse3MM8637165 Cherry Mews, The Hollies, MapledurwellHampshireBasingstoke & DeaneRG24 7NJHP657496FreeholdHouse3MM863734 Chesil Terrace, WinchesterHampshireBasingstoke & DeaneRG24 7NJHP657496FreeholdHouse3MM863864 Chestrut Avenue,SurreyWaverleyGU9 8ULSY543613FreeholdHouse3EUV8642440 Chivers Close, South Ham, BasingstokeHampshireBasingstoke & DeaneRG22 6SFHP297779FreeholdHouse3EUV8644114 Chivers Road,HampshireTest ValleySO51 0ATHP739780FreeholdHouse2EUV8644216 Chivers Road,HampshireTest ValleySO51 0ATHP739780FreeholdHouse2EUV8644318 Chivers Road,HampshireTest ValleySO51 0ATHP739780FreeholdHouse3EUV8644420 Chivers Road,HampshireTest ValleySO51 0ATHP739780FreeholdHouse3EUV8644524 Chivers Road,HampshireTest ValleySO51 0ATHP739780FreeholdHouse3EUV8644626 Chivers Road,HampshireTest ValleySO51 0ATHP739780FreeholdHouse3EUV8644626 | | | | | | | | | | MV-T | £95,593 | £173,915 |
| 8637165 Cherry Mews, The Hollies, MapledurwellHampshireBasingstoke & DeaneRG24 7NJHP657496FreeholdHouse3MM863734 Chesil Terrace, WinchesterHampshireWinchesterSC23 9HYHP348669FreeholdHouse2MM863864 Chestnut Avenue,SurreyWaverleyGU9 8ULSY543613FreeholdHouse3EUV8642440 Chivers Close, South Ham, BasingstokeHampshireBasingstoke & DeaneRG22 657H297779FreeholdHouse2EUV8644114 Chivers Road,HampshireTest ValleySO51 0ATHP739780FreeholdHouse2EUV8644216 Chivers Road,HampshireTest ValleySO51 0ATHP739780FreeholdHouse2EUV8644318 Chivers Road,HampshireTest ValleySO51 0ATHP739780FreeholdHouse2EUV8644524 Chivers Road,HampshireTest ValleySO51 0ATHP739780FreeholdHouse3EUV8644626 Chivers Road,HampshireTest ValleySO51 0ATHP739780FreeholdHouse3EUV8644626 Chivers Road,HampshireTest ValleySO51 0ATHP739780FreeholdHouse3EUV8644728 Chivers Road,HampshireTest ValleySO51 0ATHP739780FreeholdHouse3EUV8644626 Chivers Road,HampshireTe | | | Hampshire | Basingstoke & Deane | | | | | - | MV-T | £95,593 | £173,915 |
| 863734 Chesil Terrace, WinchesterHampshireWinchesterSO23 9HYHP348669FreeholdHouse2MM863864 Chestnut Avenue,SurreyWaverleyGU9 8ULSY543613FreeholdHouse3EU8642440 Chivers Cose, South Ham, BasingstokeHampshireBasingstoke & DeaneRG22 6SFHP39779FreeholdHouse3EU8644114 Chivers Road,HampshireTest ValleySO51 0ATHP739780FreeholdHouse2EU8644216 Chivers Road,HampshireTest ValleySO51 0ATHP739780FreeholdHouse2EU8644318 Chivers Road,HampshireTest ValleySO51 0ATHP739780FreeholdHouse2EU8644520 Chivers Road,HampshireTest ValleySO51 0ATHP739780FreeholdHouse3EU8644620 Chivers Road,HampshireTest ValleySO51 0ATHP739780FreeholdHouse3EU8644728 Chivers Road,HampshireTest ValleySO51 0ATHP739780FreeholdHouse3EU8644832 Chivers Road,HampshireTest ValleySO51 0ATHP739780FreeholdHouse3EU8644626 Chivers Road,HampshireTest ValleySO51 0ATHP739780FreeholdHouse3EU8644738 Chivers Road,HampshireTest ValleySO51 0ATHP739780 | 370 | 64 Cherry Mews, The Hollies, Mapledurwell | Hampshire | Basingstoke & Deane | RG24 7NJ | HP657496 | | House | 3 | MV-T | £95,593 | £173,915 |
| 863864 Chestnut Avenue,SurreyWaverleyGU9 8ULSY543613FreeholdHouse3EUX8642440 Chivers Close, South Ham, BasingstokeHampshireBasingstoke & DeaneRG22 6SFHP297779FreeholdHouse3MM8644114 Chivers Road,HampshireTest ValleySO51 0ATHP739780FreeholdHouse2EUX8644216 Chivers Road,HampshireTest ValleySO51 0ATHP739780FreeholdHouse2EUX8644318 Chivers Road,HampshireTest ValleySO51 0ATHP739780FreeholdHouse2EUX8644420 Chivers Road,HampshireTest ValleySO51 0ATHP739780FreeholdHouse2EUX8644524 Chivers Road,HampshireTest ValleySO51 0ATHP739780FreeholdHouse3EUX8644626 Chivers Road,HampshireTest ValleySO51 0ATHP739780FreeholdHouse3EUX8644626 Chivers Road,HampshireTest ValleySO51 0ATHP739780FreeholdHouse3EUX8644728 Chivers Road,HampshireTest ValleySO51 0ATHP739780FreeholdHouse3EUX8644832 Chivers Road,HampshireTest ValleySO51 0ATHP739780FreeholdHouse3MM8644934 Chivers Road,HampshireTest ValleySO51 0ATHP739780 | | | | | | | | | | MV-T | £95,593 | £173,915 |
| 8642440 Chivers Close, South Ham, BasingstokeHampshireBasingstoke & DeaneRG22 6SFHP297779FreeholdHouse3MM8644114 Chivers Road,HampshireTest ValleySO51 0ATHP739780FreeholdHouse2EUV8644216 Chivers Road,HampshireTest ValleySO51 0ATHP739780FreeholdHouse2EUV8644318 Chivers Road,HampshireTest ValleySO51 0ATHP739780FreeholdHouse2EUV8644420 Chivers Road,HampshireTest ValleySO51 0ATHP739780FreeholdHouse2EUV8644524 Chivers Road,HampshireTest ValleySO51 0ATHP739780FreeholdHouse3EUV8644626 Chivers Road,HampshireTest ValleySO51 0ATHP739780FreeholdHouse3EUV8644728 Chivers Road,HampshireTest ValleySO51 0ATHP739780FreeholdHouse3EUV8644832 Chivers Road,HampshireTest ValleySO51 0ATHP739780FreeholdHouse3MM8644934 Chivers Road,HampshireTest ValleySO51 0ATHP739780FreeholdHouse3MM8645036 Chivers Road,HampshireTest ValleySO51 0ATHP739780FreeholdHouse3MM8645138 Chivers Road,HampshireTest ValleySO51 0ATHP739 | | - | - | | | | | | | MV-T | £107,524 | £230,144 |
| 8644114 Chivers Road,HampshireTest ValleySO51 0ATHP739780FreeholdHouse2EUV8644216 Chivers Road,HampshireTest ValleySO51 0ATHP739780FreeholdHouse2EUV8644318 Chivers Road,HampshireTest ValleySO51 0ATHP739780FreeholdHouse2EUV8644420 Chivers Road,HampshireTest ValleySO51 0ATHP739780FreeholdHouse2EUV8644524 Chivers Road,HampshireTest ValleySO51 0ATHP739780FreeholdHouse3EUV8644626 Chivers Road,HampshireTest ValleySO51 0ATHP739780FreeholdHouse3EUV8644728 Chivers Road,HampshireTest ValleySO51 0ATHP739780FreeholdHouse3EUV8644832 Chivers Road,HampshireTest ValleySO51 0ATHP739780FreeholdHouse3EUV8644934 Chivers Road,HampshireTest ValleySO51 0ATHP739780FreeholdHouse3MM8645036 Chivers Road,HampshireTest ValleySO51 0ATHP739780FreeholdHouse3MM8645138 Chivers Road,HampshireTest ValleySO51 0ATHP739780FreeholdHouse3MM8645240 Chivers Road,HampshireTest ValleySO51 0ATHP739780FreeholdHo | | - | | , | | | | | | EUV-SH | £82,600 | |
| 8644216 Chivers Road,HampshireTest ValleySO51 0ATHP739780FreeholdHouse2EUX8644318 Chivers Road,HampshireTest ValleySO51 0ATHP739780FreeholdHouse2EUX8644320 Chivers Road,HampshireTest ValleySO51 0ATHP739780FreeholdHouse2EUX8644420 Chivers Road,HampshireTest ValleySO51 0ATHP739780FreeholdHouse2EUX8644524 Chivers Road,HampshireTest ValleySO51 0ATHP739780FreeholdHouse3EUX8644626 Chivers Road,HampshireTest ValleySO51 0ATHP739780FreeholdHouse3EUX8644728 Chivers Road,HampshireTest ValleySO51 0ATHP739780FreeholdHouse3EUX8644832 Chivers Road,HampshireTest ValleySO51 0ATHP739780FreeholdHouse3MM8644934 Chivers Road,HampshireTest ValleySO51 0ATHP739780FreeholdHouse3MM8645036 Chivers Road,HampshireTest ValleySO51 0ATHP739780FreeholdHouse3MM8645138 Chivers Road,HampshireTest ValleySO51 0ATHP739780FreeholdHouse3MM8645240 Chivers Road,HampshireTest ValleySO51 0ATHP739780FreeholdHou | | | - | - | | | | | | MV-T | £111,963 | £168,077 |
| 8644318 Chivers Road,HampshireTest ValleySO51 0ATHP739780FreeholdHouse2EUX8644420 Chivers Road,HampshireTest ValleySO51 0ATHP739780FreeholdHouse2EUX8644524 Chivers Road,HampshireTest ValleySO51 0ATHP739780FreeholdHouse3EUX8644626 Chivers Road,HampshireTest ValleySO51 0ATHP739780FreeholdHouse3EUX8644728 Chivers Road,HampshireTest ValleySO51 0ATHP739780FreeholdHouse3EUX8644832 Chivers Road,HampshireTest ValleySO51 0ATHP739780FreeholdHouse3MM8644934 Chivers Road,HampshireTest ValleySO51 0ATHP739780FreeholdHouse3MM8645036 Chivers Road,HampshireTest ValleySO51 0ATHP739780FreeholdHouse3MM8645138 Chivers Road,HampshireTest ValleySO51 0ATHP739780FreeholdHouse3MM8645240 Chivers Road,HampshireTest ValleySO51 0ATHP739780FreeholdHouse2MM8645240 Chivers Road,HampshireTest ValleySO51 0ATHP739780FreeholdHouse2MM8645240 Chivers Road,HampshireTest ValleySO51 0ATHP739780FreeholdHouse | | | - | , | | | | | | EUV-SH | £105,700 | |
| 8644420 Chivers Road,HampshireTest ValleySO51 0ATHP739780FreeholdHouse2EUV8644524 Chivers Road,HampshireTest ValleySO51 0ATHP739780FreeholdHouse3EUV8644626 Chivers Road,HampshireTest ValleySO51 0ATHP739780FreeholdHouse3EUV8644728 Chivers Road,HampshireTest ValleySO51 0ATHP739780FreeholdHouse3EUV8644728 Chivers Road,HampshireTest ValleySO51 0ATHP739780FreeholdHouse3EUV8644832 Chivers Road,HampshireTest ValleySO51 0ATHP739780FreeholdHouse3MM8644934 Chivers Road,HampshireTest ValleySO51 0ATHP739780FreeholdHouse3MM8645036 Chivers Road,HampshireTest ValleySO51 0ATHP739780FreeholdHouse3MM8645138 Chivers Road,HampshireTest ValleySO51 0ATHP739780FreeholdHouse3MM8645240 Chivers Road,HampshireTest ValleySO51 0ATHP739780FreeholdHouse3MM8645240 Chivers Road,HampshireTest ValleySO51 0ATHP739780FreeholdHouse3MM8645240 Chivers Road,HampshireTest ValleySO51 0ATHP739780FreeholdHouse | | | | , | | | | | | EUV-SH | £61,600 | |
| 8644524 Chivers Road,HampshireTest ValleySO51 0ATHP739780FreeholdHouse3EUX8644626 Chivers Road,HampshireTest ValleySO51 0ATHP739780FreeholdHouse3EUX8644728 Chivers Road,HampshireTest ValleySO51 0ATHP739780FreeholdHouse3EUX8644832 Chivers Road,HampshireTest ValleySO51 0ATHP739780FreeholdHouse3EUX8644934 Chivers Road,HampshireTest ValleySO51 0ATHP739780FreeholdHouse3MM8645036 Chivers Road,HampshireTest ValleySO51 0ATHP739780FreeholdHouse3MM8645138 Chivers Road,HampshireTest ValleySO51 0ATHP739780FreeholdHouse3MM8645240 Chivers Road,HampshireTest ValleySO51 0ATHP739780FreeholdHouse< | | | | , | | | | | | EUV-SH | £105,700 | |
| 8644626 Chivers Road,HampshireTest ValleySO51 0ATHP739780FreeholdHouse3EUV8644728 Chivers Road,HampshireTest ValleySO51 0ATHP739780FreeholdHouse3EUV8644832 Chivers Road,HampshireTest ValleySO51 0ATHP739780FreeholdHouse3MM8644934 Chivers Road,HampshireTest ValleySO51 0ATHP739780FreeholdHouse3MM8645036 Chivers Road,HampshireTest ValleySO51 0ATHP739780FreeholdHouse3MM8645138 Chivers Road,HampshireTest ValleySO51 0ATHP739780FreeholdHouse3MM8645240 Chivers Road,HampshireTest ValleySO51 0ATHP739780FreeholdHouse2MM8645240 Chivers Road,HampshireTest ValleySO51 0ATHP739780FreeholdHouse2MM | | | - | | | | | | | EUV-SH | £88,000 | |
| 8644728 Chivers Road,HampshireTest ValleySO51 0ATHP739780FreeholdHouse3EUX8644832 Chivers Road,HampshireTest ValleySO51 0ATHP739780FreeholdHouse3MM8644934 Chivers Road,HampshireTest ValleySO51 0ATHP739780FreeholdHouse3MM8645036 Chivers Road,HampshireTest ValleySO51 0ATHP739780FreeholdHouse3MM8645138 Chivers Road,HampshireTest ValleySO51 0ATHP739780FreeholdHouse3MM8645240 Chivers Road,HampshireTest ValleySO51 0ATHP739780FreeholdHouse2MM | | | - | | | | | | | EUV-SH | £101,600 | |
| 8644832 Chivers Road,HampshireTest ValleySO51 0ATHP739780FreeholdHouse3MV8644934 Chivers Road,HampshireTest ValleySO51 0ATHP739780FreeholdHouse3MV8645036 Chivers Road,HampshireTest ValleySO51 0ATHP739780FreeholdHouse3MV8645138 Chivers Road,HampshireTest ValleySO51 0ATHP739780FreeholdHouse3MV8645240 Chivers Road,HampshireTest ValleySO51 0ATHP739780FreeholdHouse2MV | | | - | | | | | | | EUV-SH | £119,300 | |
| 8644934 Chivers Road,HampshireTest ValleySO51 0ATHP739780FreeholdHouse3MM8645036 Chivers Road,HampshireTest ValleySO51 0ATHP739780FreeholdHouse3MM8645138 Chivers Road,HampshireTest ValleySO51 0ATHP739780FreeholdHouse2MM8645240 Chivers Road,HampshireTest ValleySO51 0ATHP739780FreeholdHouse2MM | | | - | | | | | | | EUV-SH | £98,300 | |
| 8645036 Chivers Road,HampshireTest ValleySO51 0ATHP739780FreeholdHouse3MM8645138 Chivers Road,HampshireTest ValleySO51 0ATHP739780FreeholdHouse2MM8645240 Chivers Road,HampshireTest ValleySO51 0ATHP739780FreeholdHouse2MM | | | - | | | | | | | MV-T | £79,765 | £145,119 |
| 86451 38 Chivers Road, Hampshire Test Valley SO51 0AT HP739780 Freehold House 2 MV 86452 40 Chivers Road, Hampshire Test Valley SO51 0AT HP739780 Freehold House 2 MV | | | - | | | | | | - | MV-T | £79,765 | £145,119 |
| 86452 40 Chivers Road, Hampshire Test Valley SO51 0AT HP739780 Freehold House 2 MM | | | - | | | | | | | MV-T | £79,765 | £145,119 |
| | | | | , | | | | | | MV-T | £72,746 | £132,349 |
| | | | | | | | | | | MV-T | £72,746 | £132,349 |
| | | | | | | | | | | MV-T | £79,765 | £145,119 |
| | | | | , | | | | | | MV-T | £72,746 | £132,349 |
| | | | | , | | | | | | EUV-SH | £102,400 | |
| | | | | | | | | | | EUV-SH | £99,200 | |
| | | | | - | | | | | | MV-T | £78,755 | £143,281 |
| | | | | | | | | | | MV-T | £79,028 | £143,779 |
| | | | - | | | | | | | EUV-SH | £83,381 | |
| | | · - | | | | | | | | EUV-SH | £83,374 | |
| | | | - | | | | | | | EUV-SH | £83,381 | |
| | | | | | | | | | | EUV-SH | £83,381 | |
| | | | | | | | | | | EUV-SH | £68,856 | |
| | | | - | | | | | | | EUV-SH | £68,750 | |
| | | | - | | | | | | | EUV-SH | £68,792 | |
| | | | - | | | | | | | EUV-SH | £68,856 | |
| 86495 131A Christchurch Road, Ringwood Hampshire New Forest BH24 3AQ HP759105 Freehold House 3 EUV | 192 | 131A Unristchurch Road, Ringwood | Hampshire | New Forest | BH24 3AQ | HP/59105 | Freehold | House | 3 | EUV-SH | £83,381 | |

| JLL |
|---------------------------------------|
| Sovereign Housing Association Limited |
| Sovereign Housing Capital Plc |
| 31 October 2019 |
| |

| | | | | | | | | Bedroom | Basis of | | |
|----------------------|--|------------------------|--|----------------------|--------------|------------------------|----------------|---------|----------------|--------------------|----------------------|
| New ActiveH Asset ID | Address | County | Local Authority | Postcode | Title Number | Freehold or Leasehold? | Asset Type | Numbers | Valuation | EUV-SH | MV-T |
| 86517 | 4 Claines Street, | Hampshire | East Hampshire | GU34 4DG | SH37144 | Freehold | House | 2 | EUV-SH | £81,244 | |
| 86518 | 6 Claines Street, | Hampshire | East Hampshire | GU34 4DG | SH37144 | Freehold | House | 3 | EUV-SH | £91,016 | |
| 86519 | 8 Claines Street, | Hampshire | East Hampshire | GU34 4DG | SH37144 | Freehold | Flat | 1 | EUV-SH | £67,889 | |
| 86520 | 10 Claines Street, | Hampshire | East Hampshire | GU34 4DG | SH37144 | Freehold | Flat | 2 | EUV-SH | £76,657 | |
| 86521 | 12 Claines Street, | Hampshire | East Hampshire | GU34 4DG | SH37144 | Freehold | House | 2 | EUV-SH | £80,433 | |
| 86522 | 14 Claines Street, | Hampshire | East Hampshire | GU34 4DG | SH37144 | Freehold | House | 3 | EUV-SH | £91,016 | |
| 86524 | 18 Claines Street, Alton | Hampshire | East Hampshire | GU34 4DG | SH37144 | Freehold | House | 3 | EUV-SH | £92,245 | |
| 86525 | 23 Claines Street, | Hampshire | East Hampshire | GU34 4DN | SH37144 | Freehold | House | 2 | EUV-SH | £80,433 | |
| 86526 | 25 Claines Street, | Hampshire | East Hampshire | GU34 4DN | SH37144 | Freehold | House | 2 | EUV-SH | £80,616 | |
| 86527 | 27 Claines Street, | Hampshire | East Hampshire | GU34 4DN | SH37144 | Freehold | House | 2 | EUV-SH | £80,433 | |
| 86528 | 29 Claines Street, | Hampshire | East Hampshire | GU34 4DN | SH37144 | Freehold | House | 2 | EUV-SH | £80,433 | |
| 86529 | 45 Claines Street, | Hampshire | East Hampshire | GU34 4DN | SH38806 | Freehold | Flat | 1 | EUV-SH | £67,954 | |
| 86530 | 47 Claines Street, | Hampshire | East Hampshire | GU34 4DN | SH38806 | Freehold | Flat | 1 | EUV-SH | £67,954 | |
| 86531 | 49 Claines Street, | Hampshire | East Hampshire | GU34 4DN | SH38806 | Freehold | Flat | 1 | EUV-SH | £68,048 | |
| 86532 | 50 Claines Street, | Hampshire | East Hampshire | GU34 4DG | SH38806 | Freehold | House | 3 | EUV-SH | £90,931 | |
| 86533 | 51 Claines Street, | Hampshire | East Hampshire | GU34 4DN | SH38806 | Freehold | Flat | 1 | EUV-SH | £90,644 | |
| 86534 | 52 Claines Street, | Hampshire | East Hampshire | GU34 4DG | SH38806 | Freehold | House | 2 | EUV-SH | £80,348 | |
| 86535 | 53 Claines Street, | Hampshire | East Hampshire | GU34 4DN | SH38806 | Freehold | Flat | 1 | EUV-SH | £90,644 | |
| 86536 | 54 Claines Street, | Hampshire | East Hampshire | GU34 4DG | SH38806 | Freehold | House | 3 | EUV-SH | £90,931 | |
| 86537 | 55 Claines Street, | Hampshire | East Hampshire | GU34 4D0 | SH38806 | Freehold | Flat | 1 | EUV-SH | £92,446 | |
| 86538 | 68 Claines Street, | Hampshire | East Hampshire | GU34 4DG | SH41317 | Freehold | House | 3 | EUV-SH | £104,000 | |
| 86539 | 71 Claines Street, | Hampshire | East Hampshire | GU34 4D0 | SH39303 | Freehold | House | 3 | EUV-SH | £111,200 | |
| 86540 | 73 Claines Street, | Hampshire | East Hampshire | GU34 4DN | SH39303 | Freehold | House | 3 | EUV-SH | £89,100 | |
| 86541 | 75 Claines Street, | Hampshire | East Hampshire | GU34 4DN GU34 4DN | SH39303 | Freehold | House | 3 | EUV-SH | £106,900 | |
| 86561 | 19 Cleaver Road, South Ham, Basingstoke | Hampshire | Basingstoke & Deane | RG22 6SD | HP315170 | Freehold | House | 3 | MV-T | £74,610 | £135,741 |
| 86637 | 14 Cobbetts View, Burghclere | Berkshire | Basingstoke & Deane | RG22 03D RG20 9AJ | HP733510 | Freehold | House | 2 | MV-T | £78,107 | £155,741 £157,467 |
| 86638 | 15 Cobbetts View, Burghclere | Berkshire | Basingstoke & Deane | RG20 9AJ | HP733510 | Freehold | House | 2 | MV-T | £78,107 | £157,467 £157,467 |
| | | | - | | HP733510 | | | 2 | MV-T | | |
| 86639 86640 | 16 Cobbetts View, Burghclere 17 Cobbetts View, Burghclere | Berkshire Berkshire | Basingstoke & Deane Basingstoke & Deane | RG20 9AJ RG20 9AJ | HP733510 | Freehold Freehold | House House | 2 | MV-T | £79,790 £92,811 | £157,467 £198,651 |
| 86641 | 18 Cobbetts View, Burghclere | Berkshire | Basingstoke & Deane | RG20 9AJ | HP733510 | Freehold | House | 3 | MV-T | £92,811 | £198,651 £198,651 |
| 86677 | | | | RG22 6SE | HP152923 | Freehold | | 3 | MV-T | £92,811 £82,042 | |
| 86690 | 28 Colyer Close, South Ham, Basingstoke | Hampshire | Basingstoke & Deane | | HP351198 | | House | 4 | MV-T | £79,765 | £149,260 |
| | 11 Coniston Road, Bordon | Hampshire | East Hampshire | GU35 ONP | | Freehold | House | 3 | | | £145,119 |
| 86691 | 28 Constantine Way, Hatch Warren, Basingstoke | Hampshire | Basingstoke & Deane | RG22 4UR | HP381014 | Freehold | House | - | EUV-SH | £56,200 | |
| 86747 | 3 Cornish Close, South Ham, Basingstoke | Hampshire | Basingstoke & Deane | RG22 6SQ | HP531396 | Freehold | House | 2 | EUV-SH | £58,300 | |
| 86771 | 33 Corsair Drive, Dibden, Southampton | Hampshire | New Forest | SO45 5UF | HP185776 | Freehold | House | 2 | EUV-SH MV-T | £67,700 | C125 746 |
| 86779 | 19 Cotswold Close, Buckskin, Basingstoke | Hampshire | Basingstoke & Deane | RG22 5BA | HP305431 | Freehold | House | 3 | | £74,613 | £135,746 |
| 86802 | 1 Croft Close,Hythe | Hampshire | New Forest | SO45 5AH | HP775594 | Freehold | House | - | EUV-SH | £121,409 | |
| 86803 | 2 Croft Close, Hythe | Hampshire | New Forest | SO45 5AH | HP775594 | Freehold | House | 3 | EUV-SH | £121,409 | |
| 86804 | 3 Croft Close,Hythe | Hampshire | New Forest | SO45 5AH | HP775594 | Freehold | House | 3 | EUV-SH | £121,409 | |
| 86805 | 4 Croft Close, Hythe | Hampshire | New Forest | SO45 5AH | HP775594 | Freehold | House | 3 | EUV-SH | £120,751 | |
| 86806 | 5 Croft Close, Hythe | Hampshire | New Forest | SO45 5AH | HP775594 | Freehold | House | 3 | EUV-SH | £121,409 | |
| 86807 | 6 Croft Close,Hythe | Hampshire | New Forest | SO45 5AH | HP775594 | Freehold | House | 3 | EUV-SH | £121,409 | |
| 86808 | 7 Croft Close,Hythe | Hampshire | New Forest | SO45 5AH | HP775594 | Freehold | House | 3 | EUV-SH | £121,409 | |
| 86809 | 8 Croft Close,Hythe | Hampshire | New Forest | SO45 5AH | HP775594 | Freehold | House | 3 | EUV-SH | £121,409 | |
| 86810 | 9 Croft Close,Hythe | Hampshire | New Forest | SO45 5AH | HP775594 | Freehold | House | 3 | EUV-SH | £121,409 | |
| 86888 | 48 Cutforth Way, | Hampshire | Test Valley | SO51 0BD | HP739780 | Freehold | Flat | 2 | EUV-SH | £70,600 | |
| 86889 | 50 Cutforth Way, | Hampshire | Test Valley | SO51 0BD | HP739780 | Freehold | Flat | 2 | EUV-SH | £70,600 | |
| 86891 | 54 Cutforth Way, | Hampshire | Test Valley | SO51 0BD | HP739780 | Freehold | Flat | 2 | EUV-SH | £70,100 | |
| 86893 | 58 Cutforth Way, | Hampshire | Test Valley | SO51 0BD | HP739780 | Freehold | Flat | 2 | EUV-SH | £69,700 | |
| 86894 | 60 Cutforth Way, | Hampshire | Test Valley | SO51 0BD | HP739780 | Freehold | House | 3 | MV-T | £99,459 | £180,949 |
| 86895 | 62 Cutforth Way, | Hampshire | Test Valley | SO51 0BD | HP739780 | Freehold | House | 3 | MV-T | £99,459 | £180,949 |
| 87095 | 1 Down Farm Place, Waterlooville | Hampshire | East Hampshire | PO8 0UP | HP393994 | Freehold | House | 2 | MV-T | £66,487 | £120,962 |
| 87096 | 2 Down Farm Place, Waterlooville | Hampshire | East Hampshire | PO8 0UP | HP393994 | Freehold | House | 2 | MV-T | £66,487 | £120,962 |
| 87097 | 3 Down Farm Place, Waterlooville | Hampshire | East Hampshire | PO8 0UP | HP393994 | Freehold | House | 2 | MV-T | £66,488 | £120,964 |
| 87098 | 4 Down Farm Place, Waterlooville | Hampshire | East Hampshire | PO8 0UP | HP393994 | Freehold | House | 2 | MV-T | £66,487 | £120,962 |
| 87099 | 5 Down Farm Place, Waterlooville | Hampshire | East Hampshire | PO8 0UP | HP393994 | Freehold | House | 2 | MV-T | £66,487 | £120,962 |
| | C Devue Force Block Materia eville | Hampshire | East Hampshire | PO8 0UP | HP393994 | Freehold | House | 2 | MV-T | £66,394 | £120,793 |
| 87100 | 6 Down Farm Place, Waterlooville | nampsine | Last nampsine | F0800F | 11F 393994 | ricenolu | House | 2 | 1010-1 | £66,394 | 1120,755 |

| Valuer: | JLL |
|--------------------|---------------------------------------|
| Borrower: | Sovereign Housing Association Limited |
| Issuer: | Sovereign Housing Capital Plc |
| Date of Valuation: | 31 October 2019 |

| B. Dom Fam Rack Watchoole Hengebie East Hengebie PGB 0.00 HP333934 Freebol Hoase 2 MVT 5718 10 Dom Fam Rack Watchoole Hangbier East Hengebier PGB 0.00 H933934 Freebold Hoase 2 MVT 5718 10 Dom Fam Rack Watchoole Hangbier East Hengebier PGB 0.00 H933934 Freebold Hoase 2 MVT 5718 Fait J Som Fam Rack Watchoole Hangbier East Hengebier PGB 0.00 H933934 Freebold Hait A Som Fam Rack Watchoole Hangbier PGB 0.00 H933934 Freebold Hait A Som Fam Rack Watchoole Hangbier PGB 0.00 H933934 Freebold Hait A Som Fam Rack Watchoole Hait A Som Fam Rack Watchoole Hangbier PGB 0.00 H933934 Freebold Hait A Som Fam Rack Watchoole Hangbier Hangbier PGB 0.00 H933934 Freebold Hangbier Hangbier <th></th> <th>sis of</th> <th>Basis of</th> <th>Bedroom</th> <th></th> <th></th> <th></th> <th></th> <th></th> <th></th> <th></th> <th></th> | | sis of | Basis of | Bedroom | | | | | | | | |
|--|----------------|----------------|-----------|---------|------------|------------------------|--------------|----------|-----------------|-----------|--|----------------------|
| B71089 Down Fam Fax, WaterbowikHangpherEast HampherP00 DuPP1933934FreebolHoaze2MVTB7108In Down Fam Fax, WaterbowikHangpherEast HampherP00 DuPP1933934FreebolHatIMVTB7109Fat Is Down Fam Fax, WaterbowikHangpherEast HampherP00 DuPP1933934FreebolFatIMVTB7109Fat Is Down Fam Fax, WaterbowikHangpherEast HampherP00 DuPP1933934FreebolFatIWTB7204Fat Is Down Fam Fax, WaterbowikHangpherBatWaterbowikP193394FreebolMaiosenteJWTB7204Fat Is Down Fam Fax, WaterbowikHangpherWirebetterS021374P794891FreebolMaiosenteJWTB7304J Elis Dive, Methodow Staton,HampherWirebetterS021374P794891FreebolHang, IWTIB7304J Elis Dive, Methodow Staton,HampherWirebetterS021374P794891FreebolHang, IWTIB7304J Elis Dive, Methodow Staton,HampherMinchetterS021374P794891FreebolHang, IWTIWTB7304J Elis Dive, Methodow Staton,HampherMinchetterS021374P794891FreebolHang, IWTIWTB7305J Elis Dive, Methodow Staton,HampherBasegottok StatonR021374P794891FreebolHang, IWTIWT< | UV-SH MV-T | uation EUV-SH | Valuation | Numbers | Asset Type | Freehold or Leasehold? | Title Number | Postcode | Local Authority | County | Address | New ActiveH Asset ID |
| B7126D.0 Com Fam Mack WaterbounieHampahneEast HampahnePOB UP19732934FreeholdHouse2MVT87105First J.S. Com Fack WaterbounieHampahneEast HampahnePOB UP19732934First-IoldFirst J. Com Fack WaterbounieMVT87105First J.S. Com Fack WaterbounieHampahneEast HampahnePOB UP19732934First-IoldFirst J. Com Fack WaterbounieMVT87105First J.S. Com Fack WaterbounieHampahneKampahnePOB UP19732934First-IoldMicro WaterbounieMVT87216J.B. Drive, Micro Hales WaterbounieHampahneWirchesterS021 37A1974891First-IoldMicro WaterbounieJ.E. UV SH87286J.D. Bith Drive, Micro Hales WaterbounieHampahneWirchesterS021 37A1974891First-IoldHitopasJ.E. UV SH87287J.B. Bith J.K. Micro Hales WaterbounieHampahneNacro ForstB024 3119742931First-IoldHitopasJ.E. UV SH87287J.B. Bith J.K. Micro Hales WaterbounieHampahneN | 66,487 £120,96 | /IV-T £66,487 | MV-T | 2 | House | Freehold | HP393994 | PO8 0UP | East Hampshire | Hampshire | 8 Down Farm Place, Waterlooville | 87102 |
| B7106100 com fam Back, MatenovineHampshireEast HampshirePOI 00/P19733934FreeholdHouse2MVTB7105Hat JA Dom fam Back, MatenovineHampshireEast HampshirePOI 00/P19733934FreeholdFat1MVTB7105Hat JA Dom fam Back, MatenovineHampshireEast HampshirePOI 00/P19733934FreeholdFat1MVTB7105Hat JA Dom fam Back, MatenovineHampshireKathon Point11MVT11MVTB7205JA Dom fam Back, MatenovineHampshireWinchesterSO21 37.411974891FreeholdMusicoster3EUX 94B7265J2 Bib Srine, Michelderer Station,HampshireWinchesterSO21 37.411974891FreeholdHouse3EUX 94B7265J2 Bib Srine, Michelderer Station,HampshireWinchesterSO21 37.411974891FreeholdHouse3EUX 94B7365J2 Bib Srine, Michelderer Station,HampshireWinchesterSO21 37.411974891FreeholdHouse3EUX 94B7367J3 Bib Srine, Michelderer Station,HampshireWinchesterSO21 37.411974891FreeholdHouse3EUX 94B7367J3 Bib Srine, Michelderer Station,HampshireMichelserSO21 37.411974891FreeholdHouse3EUX 94B7367J3 Bib Srine, Michelderer Station,HampshireMichelserSO21 37.411974891Freehold | 67,159 £122,18 | /V-T £67,159 | MV-T | 2 | House | Freehold | HP393994 | PO8 0UP | East Hampshire | Hampshire | 9 Down Farm Place, Waterlooville | 87103 |
| B1215Filt J2 Down farm Back, MeterologineHampahreEast HampahreP010 UPH933934FrenholdFilt JIMMB7136Filt J3 Down farm Back, MeterologineHampahreEast HampahreP010 UPH933934FrenholdFilt JMMMB7137Filt J3 Down farm Back, MeterologineHampahreEast HampahreP010 UPH933934FrenholdFilt JMMMMB7136Filt J3 Down farm Back, MeterologineHampahreEast HampahreP010 UPH933934FrenholdMalorett1UPMB7364J2 Elli Down, Micheldere Staton,HampahreWinchesterS021 JAH74891FrenholdH00a UPUPUPUPB7364J2 Elli Down, Micheldere Staton,HampahreWinchesterS021 JAH74891FrenholdH00a UPUPUPUPB7364J2 Elli Down, Micheldere Staton,HampahreWinchesterS021 JAH74891FrenholdH00a UP <t< td=""><td>66,501 £120,98</td><td>/V-T £66,501</td><td>MV-T</td><td>2</td><td>House</td><td>Freehold</td><td>HP393994</td><td>PO8 0UP</td><td></td><td>Hampshire</td><td>10 Down Farm Place, Waterlooville</td><td>87104</td></t<> | 66,501 £120,98 | /V-T £66,501 | MV-T | 2 | House | Freehold | HP393994 | PO8 0UP | | Hampshire | 10 Down Farm Place, Waterlooville | 87104 |
| 81.13 Come fram Pace, Material control Hamphire Fat Hamphire 100 (10) Herbald First A M-VT 8728 First Borne, Micheldeer's Staton, Hamphire Witchetter S02.13 /A H874.500 Freehald Mainoretter 100.000 8736 Fills Dree, Micheldeer's Staton, Hamphire Witchetter S02.13 /A H874.500 Freehald Mainoretter 100.000 <td>54,679 £99,47</td> <td>/IV-T £54,679</td> <td>MV-T</td> <td>1</td> <td>Flat</td> <td>Freehold</td> <td>HP393994</td> <td>PO8 0UP</td> <td>East Hampshire</td> <td></td> <td>Flat 13 Down Farm Place, Waterlooville</td> <td>87105</td> | 54,679 £99,47 | /IV-T £54,679 | MV-T | 1 | Flat | Freehold | HP393994 | PO8 0UP | East Hampshire | | Flat 13 Down Farm Place, Waterlooville | 87105 |
| Bit 30 First 30 cons fram Place, Materiaboulite Hampabre East Hampabre Vorchester SO213 HP3293 Freebal First Materiaboulity HV-1 87364 4 Ells Dive, Michelderer Staton, Hampabre Wirchester SO21 3/A HP74991 Freebal Maisorett 2 HU-X8 87366 30 fills Drive, Michelderer Staton, Hampabre Wirchester SO21 3/A HP74991 Freebal Honse 3 HU-X8 87366 30 fills Drive, Michelderer Staton, Hampabre Wirchester SO21 3/A HP74991 Freebal Honse 3 HU-X8 87366 21 fills Drive, Michelderer Staton, Hampabre Wirchester SO21 3/A HP74991 Hreebal Honse 3 HU-X8 87360 6 fills Drive, Michelderer Staton, Hampabre Norderster SO21 3/A HP74991 Hreebal Honse 3 HU-X8 87360 6 fills Drive, Michelderer Staton Hampabre Norder Staton He7423 Freebal Honse SO HU-X8 | 54,428 £99,02 | /IV-T £54,428 | MV-T | 1 | Flat | Freehold | HP393994 | PO8 0UP | East Hampshire | Hampshire | Flat 14 Down Farm Place, Waterlooville | 87106 |
| Bit Down fam Piece, Watericowile Hamphrie East Hamphrie P08 0UP P192394 Prechod Part 1 MVT 8736 3 Illi Drive, Micheldever Statin, Hamphire Winchester S021 3FA HP74891 Frenhold Mainentet 1 EUX 3FA 8736 3 Pills Drive, Micheldever Statin, Hamphire Winchester S021 3FA HP74891 Frenhold Hours 3 EUX 3FA 8736 3 Pills Drive, Micheldever Statin, Hamphire Winchester S021 3FA HP74891 Frenhold Hours 3 EUX 3FA 8736 2 Elli Drive, Micheldever Statin, Hamphire Bamgetoke Rome S021 3FA HP74891 Frenhold Hours 3 EUX 3FA 8736 6 Ilfin Rod, Chrone, Shangetoke Manine Hamphire Neargetoke Rome S021 3FA HP74891 Frenhold Hours 3 EUX 3FA 8736 6 Ilfin Rod, Chrone, Shangetoke Manine Hamphire Neargetoke Rome S021 3FA HP74891 Frenhold Hours 3 EUX 3FA | 54,679 £99,47 | /V-T £54,679 | MV-T | 1 | Flat | Freehold | HP393994 | PO8 0UP | | | Flat 15 Down Farm Place, Waterlooville | 87107 |
| 8735 9743891 9743891 9743891 9743891 Predix 1 820-3 87365 10 Bills brie, Michelderer Station, Hampibire Windvetter 502.3 14 19743891 Freehold House 3 820-3 87367 21 Bills brie, Michelderer Station, Hampibire Windvetter 502.3 14 19743891 Freehold House 2 820-3 87368 21 Bills brie, Michelderer Station, Hampibire Windvetter 502.3 14 19743891 Freehold House 2 620-3 87369 21 Bills brie, Michelderer Station, Hampibire Bisingtork State 862.3 19743891 Freehold Hata 2 620-3 87369 Bills Dirk, Michelderer Station Hampibire Bisingtork State 862.3 19743891 Freehold Hata 2 100-3 87360 Bills Dirk, Michelderer Station Hampibire Bisingtork State 862.3 19743831 1974394 1974 14 4 100-3 100-3 87370 Freehold House 4 100-3 1 | 54,679 £99,47 | /V-T £54,679 | MV-T | 1 | Flat | Freehold | HP393994 | PO8 0UP | East Hampshire | | Flat 16 Down Farm Place, Waterlooville | 87108 |
| 1918 101110/104, Micheldeer Station, Hampbire Winchester 5021 3/A HP74891 Freehold House 3 EUV-94 87366 201115/014, Micheldeer Station, Hampbire Winchester 5021 3/A HP74891 Freehold House 2 EUV-94 87368 22 Ellis/Niv, Micheldeer Station, Hampbire Winchester 5021 3/A HP74891 Freehold House 2 EUV-94 87368 22 Ellis/Niv, Micheldeer Station, Hampbire Winchester 5021 3/A HP74891 Freehold House 2 EUV-94 87369 6 Infrakt, Chrotinn, Minisplater Hampbire New Forset H124 18 HP748912 Freehold House 2 EUV-94 19740 Fratel, Kinton Grow, Hampbire New Forset H124 18 HP429822 Freehold House 2 EUV-94 197471 1 Arares Fried, Ellisfeld Hampbire Baingtoke & Daene R622 20X HP481934 Freehold House 2 EUV-94 8747 1 Arares Fried, Ellisfeld Hampbire Baingtoke & Daene R622 20X H | .75,155 | JV-SH £75,155 | EUV-SH | 2 | Maisonette | Freehold | HP748991 | SO21 3FA | Winchester | Hampshire | 3 Ellis Drive, Micheldever Station, | 87363 |
| B736 1911b Driv, Michaldeer Station, Hampbire Winchester SO213 /A HP74891 Freebold House 3 EU-V-S B736 2011 BDriv, Michaldeer Station, Hampbire Winchester SO213 /A HP74891 Freebold House 2 EU-V-S B736 22 Ellis Driv, Michaldeer Station, Hampbire Winchester SO213 /A HP74891 Freebold House 2 EU-V-S B738 2 Ellis Driv, Michaldeer Station, Hampbire Winchester SO213 /A HP74891 Freebold House 2 EU-V-S B738 6 Enh Aod, Okrotho, Asingtote Hampbire Winchester SO213 /A HP74891 Freebold House 2 EU-V-S B736 6 Enh Aod, Okrotho, Asingtote Hampbire New Forcet H12 /B HP42892 Freebold House 2 EU-V-S B747 1 farmer Frief, Ellisfield Hampbire Baingtote & Dane R625 20X HP481934 Freebold House 2 EU-V-S B747 1 farmer Frief, Ellisfield Hampbire Baingtote & Dane R625 20X HP4 | .65,682 | JV-SH £65,682 | EUV-SH | 1 | Maisonette | Freehold | HP748991 | SO21 3FA | Winchester | Hampshire | 4 Ellis Drive, Micheldever Station, | 87364 |
| B7367Dills Durb, Michaldeer Station,HampbireWindbasterSO21 3/AHP74891FreeholdHouse2EUV->B736822 Elis Durb, Michaldeer Station,HampbireWindbasterSO21 3/AHP74891FreeholdHouse2EUV->B736923 Elis Durb, Michaldeer Station,HampbireWindbasterSO21 3/AHP74891FreeholdHouse2EUV->B73826 Elin Road, Coverton, EssingatokeHampbireNew ForetB124 1/BHP728921FreeholdFitd2EUV->B7382Hat 6, Escoto Grove,HampbireNew ForetB124 1/BHP728921FreeholdFitd2EUV->B7382Hat 6, Escoto Grove,HampbireNew ForetB124 1/BHP728921FreeholdFitd2EUV->B7474Hardee, Escoto Grove,HampbireBasingstoke BoaneRG2 20XHP421893FreeholdHouse2EUV->B7474Jarrens Field, ElisfeldHampbireBasingstoke BoaneRG2 20XHP481934FreeholdHouse2EUV->B7474Jarrens Field, ElisfeldHampbireBasingstoke BoaneRG2 20XHP481934FreeholdHouse2EUV->B7474Jarrens Field, ElisfeldHampbireBasingstoke BoaneRG2 20XHP481934FreeholdHouse2EUV->B7474Jarrens Field, ElisfeldHampbireBasingstoke BoaneRG2 20XHP481934FreeholdHouse2EUV->>< | | | EUV-SH | 3 | House | Freehold | HP748991 | | | | | 87365 |
| 8736 2.1 Bib Drive, Micholever Station, Hamphire Windhester 50.1 Jr.A HP748991 Freehold House 2 EUU-Viet 87368 2.2 Bib Drive, Micholever Station, Hamphire Windhester 50.1 Jr.A HP748991 Freehold House 2 EUU-Viet 87362 6 Elm Road, Overton, Essingtorsko Hamphire Basingtorsko Ko Pere RIZ List HP743991 Freehold Hau 2 EUU-Viet 87369 Flat GL Station Grove, Hamphire New Forst RIZ List HP428952 Freehold Flat 2 EUU-Viet 87400 Flat GL Station Grove, Hamphire New Forst RIZ List HR42852 Freehold Flat 2 EUU-Viet 87407 Flat GL Station Grove, Hamphire New Forst RIZ List HR428184 Freehold House 1 EUU-Viet 87407 Flat GL Station Grove, Hamphire Basingtole & Doem RG2 ZOX HR483184 Freehold House 2 EUU-Viet 87477 Flat GL Station Grove, Hamphire Basingtole & Doem RG2 ZOX <t< td=""><td></td><td></td><td></td><td></td><td></td><td></td><td></td><td></td><td></td><td></td><td></td><td></td></t<> | | | | | | | | | | | | |
| 17368 21 lib forw, Micheldever Station, Hamphire Winchester 5021 is A HP74891 Freehold House 2 EUV-SH 87369 21 lib forw, Micheldever Station, Hamphire Bernagiote & Dean R275 31 HP739187 Freehold Hauge 3 MV-T 4 87369 Flat 65, Lucton Grove, Hat 61, Bucton Grove, Hat 61, Bucton Grove, Hamphire New Forest H21 H9 H423852 Freehold Flat 1 EUV-SH 87406 Flat 81, Eucton Grove, Hamphire New Forest H21 H9 H423852 Freehold Flat 1 EUV-SH 87471 Flatres Field, Ellifield Hamphire Basingstoke & Deane R652 30X H441934 Freehold House 2 EUV-SH 87473 S Farriers Field, Ellifield Hamphire Basingstoke & Deane R652 30X H441934 Freehold House 2 EUV-SH 87473 S Farriers Field, Ellifield Hamphire Basingstoke & Deane R652 30X H441934 Freehold House 2 EUV-SH 87475 S Farriers Field, Ellifield </td <td></td> | | | | | | | | | | | | |
| 17382 211is Drin, Michderer Satton, Hampshre Mannschre 5021 54. HP74391 Freehold Bunglow 2 EUK var 17382 6 Elm Kaok, Overon, Samptoke Hampshre New Forest BY21 FB HP43952 Freehold Flad 2 EUK var 87400 Flat 65, Euton Grove, Hampshre New Forest BY21 FB HP43952 Freehold Flat 2 EUK var 87407 Flat 81, Euton Grove, Hampshre New Forest BY21 FB HP43952 Freehold Flat 2 EUK var 87407 Flatrafes, Fleid, Elfield Hampshre New Forest BY21 FB HP43954 Freehold Hau 2 EUK var 87473 Farriers, Fleid, Elfield Hampshre Basingtoke & Dene RG5 20X HP41934 Freehold House 2 EUK var 87473 Farriers, Fleid, Elfield Hampshre Basingtoke & Dene RG5 20X HP41934 Freehold House 2 EUK var 87477 Farriers, Fleid, Elfield Hampshre Basingtoke & Dene RG5 20X HP41934 Herehold< | | | | | | | | | | | | |
| B7392Elin Boad, Overton, Basingtoke AHamphireNew ForestBF2393PH2402FreeholdBugalow3MW-VMW-V87309Flat G. Exton Growe,Han BpahreNew ForestBF24 IFHP429852FreeholdFlat2EUV.SH87406Flat S. Exton Growe,Han BpahreNew ForestBF24 IFHP429852FreeholdFlat2EUV.SH87407I Fariers Fede, ElifieldHan BpahreNew ForestBF24 IFHP429852FreeholdHouse1EUV.SH87471I Fariers Fede, ElifieldHan BpahreBasingstoke & DeaneRG25 X20HP481334FreeholdHouse1EUV.SH87473I Fariers Fede, ElifieldHan BpahreBasingstoke & DeaneRG25 X20HP481334FreeholdHouse2EUV.SH87474I Fariers Fede, ElifieldHangshireBasingstoke & DeaneRG25 X20HP481334FreeholdHouse2EUV.SH87475S Fariers Fede, ElifieldHangshireBasingstoke & DeaneRG25 X20HP481344FreeholdHouse2EUV.SH87477Fariers Fede, ElifieldHangshireBasingstoke & DeaneRG25 X20HP481344FreeholdHouse2EUV.SH87477Fariers Fede, ElifieldHangshireBasingstoke & DeaneRG25 X20HP481344FreeholdHouse2EUV.SH87477Fariers Fede, ElifieldHangshireBasingstoke & DeaneRG25 X20HP481344Freehold | | | | | | | | | | | | |
| 1739Int 62, Eucon Grow, Part 62, Eucon Grow, Part 63, Eucon Grow, Part 64, Eucon Gro | | | | | | | | | | | | |
| 197400 Flat 63, Extorn Grow, Hamphire New Forest B1/4 1/8 HH42952 Freehold Flat 2 EUV.SH 197407 Flat 84, Extorn Grow, Hamphire New Forest B1/4 1/8 HH42952 Freehold Flat 1 EUV.SH 197471 1 arrenes field, Ellifelid Hamphire Basingtröke 8.Deane RG25 20X HH431934 Freehold House 1 EUV.SH 197472 2 arrenes field, Ellifelid Hamphire Basingtröke 8.Deane RG25 20X HH431934 Freehold House 2 EUV.SH 197475 S farrenes field, Ellifelid Hamphire Basingtröke 8.Deane RG25 20X HH431934 Freehold House 2 EUV.SH 197475 S farrens field, Ellifelid Hamphire Basingtröke 8.Deane RG25 20X HH431934 Freehold Bangalow 2 EUV.SH 87477 1 forest Heaht Ottages, Station Road, Sway Hamphire Basingtöke 8.Deane RG25 20X HH431934 Freehold House 2 EUV.SH 87572 2 forster Way, Hamphire Basingtöke 8.Deane RG | | | | | | | | | | | | |
| 17400 Flat 8, Luxon Grow, Flat 8, Luxon Grow, <th< td=""><td></td><td></td><td>EUV-SH</td><td>2</td><td></td><td></td><td></td><td></td><td></td><td></td><td></td><td>87400</td></th<> | | | EUV-SH | 2 | | | | | | | | 87400 |
| B747Bat & Luton Growe, Part Seld, Elitric Field, Eli | | | | 2 | | | | | | | | |
| 1747.11 Farries Field, ElisticitedHampabrieBasingstole & DeaneRG25 20XHP481394FreeholdHouse1EUV-SH6747.22 Farries Field, ElisticitedHampabrieBasingstole & DeaneRG25 20XHP481394FreeholdHouse2EUV-SH6747.33 Farries Field, ElisticitedHampabrieBasingstole & DeaneRG25 20XHP481394FreeholdHouse2EUV-SH6747.66 Farries Field, ElisticitedHampabrieBasingstole & DeaneRG25 20XHP481394FreeholdBunglow2EUV-SH8747.66 Farries Field, ElisticitedHampabrieBasingstole & DeaneRG25 20XHP481394FreeholdBunglow2EUV-SH8747.77 Farries Field, ElisticitedHampabrieBasingstole & DeaneRG25 20XHP481394FreeholdBunglow2EUV-SH8747.71 Farries Field, ElisticitedHampabrieBasingstole & DeaneRG25 20XHP481394FreeholdHouse2EUV-SH8747.71 Farries Field, ElisticitedHampabrieBasingstole & DeaneRG25 20XHP481394FreeholdHouse2EUV-SH8757.81 Farriegton Way, Tabley, HampabrieHampabrieBasingstole & DeaneRG25 20XHP481394FreeholdHouse2EUV-SH8757.62 Foret Heath Cottage, Staton Road, SwayHampabrieFet ValleySO51 0AWHP723980FreeholdHouse2EUV-SH8757.86 Forter Way,Fareban | | | | 1 | | | | | | | | |
| 127472 2 Farriers Field, Ellisfield Hampshire Basingstoke & Deane RG25 20X HPA81934 Freehold House 1 EUV-SH 87473 3 Farriers Field, Ellisfield Hampshire Basingstoke & Deane RG25 20X HPA81934 Freehold House 2 EUV-SH 87475 5 Farriers Field, Ellisfield Hampshire Basingstoke & Deane RG25 20X HPA81934 Freehold Bungslow 2 EUV-SH 87476 6 Farriers Field, Ellisfield Hampshire Basingstoke & Deane RG25 20X HPA81934 Freehold Bungslow 2 EUV-SH 87476 Farriers Field, Ellisfield Hampshire Basingstoke & Deane RG25 20X HPA81934 Freehold Bungslow 2 EUV-SH 87476 13 ferrigdon Way, Tadley, Hampshire Hampshire Basingstoke & Deane RG25 20X HPA81934 Freehold House 2 EUV-SH 8777 15 forst Heaht Cottages, Staton Road, Sway Hampshire New Forest SO41 6PA HP752548 Freehold House 2 EUV-SH 87572 2 foster Way, Hampshire | | | | | | | | | | | | |
| 37 arr3 rars3 rarsField, EllisfieldHampshireBasing toke & DeameRG25 ZOXHP481934FreeholdHouse2EUV-SH874756 Farriers Field, EllisfieldHampshireBasing toke & DeameRG25 ZOXHP481934FreeholdHouse2EUV-SH874756 Farriers Field, EllisfieldHampshireBasing toke & DeameRG25 ZOXHP481934FreeholdBungalow2EUV-SH874777 Farriers Field, EllisfieldHampshireBasing toke & DeameRG25 ZOXHP481934FreeholdBungalow2EUV-SH8747717 forst Field, EllisfieldHampshireBasing toke & DeameRG25 ZOXHP481934FreeholdHouse2EUV-SH8747717 forst Heath Cottages, Station Road, SwayHampshireNew ForstSO1 6PAHP752548FreeholdHouse2EUV-SH875774 Foster Way,HampshireTest ValleySO51 0AWHP739780FreeholdHouse2EUV-SH875774 Foster Way,HampshireTest ValleySO51 0AWHP739780FreeholdHouse2EUV-SH875786 foster Way,HampshireTest ValleySO51 0AWHP739780FreeholdHouse2EUV-SH875798 foster Way,HampshireTest ValleySO51 0AZHP739780FreeholdHouse2EUV-SH875798 foster Way,HampshireTest ValleySO51 0AZHP739780FreeholdHouse <td></td> <td>-</td> <td></td> | | | | | | | | | | | - | |
| 37.744 Farriers Field, EllisfieldHampshireBasingstoke & DeaneRGS 20XHP481934FreeholdHouse2EUV-SH37.756 Farriers Field, EllisfieldHampshireBasingstoke & DeaneRGS 20XHP481934FreeholdBungalow2EUV-SH87.4777 Farriers Field, EllisfieldHampshireBasingstoke & DeaneRG25 20XHP481934FreeholdBungalow2EUV-SH87.47718 Farringdon Way, Talley, HampshireHampshireBasingstoke & DeaneRG25 20XHP481934FreeholdHouse2EUV-SH87.7715 fortes Heath Cottages, Station Road, SwayHampshireNew ForestSO41 6FAHP725484FreeholdHouse2EUV-SH87.572 foster Way,HampshireNew ForestSO41 6FAHP725484FreeholdHouse2EUV-SH87.574 foster Way,HampshireTest ValleySO51 0AWHP739780FreeholdHouse2EUV-SH87.576 foster Way,HampshireTest ValleySO51 0AVHP739780FreeholdHouse2EUV-SH87.578 foster Way,HampshireTest ValleySO51 0AZHP739780FreeholdHouse2EUV-SH87.663 freemantle Road,HampshireTest ValleySO51 0AZHP739780FreeholdHouse2EUV-SH87.663 freemantle Road,HampshireTest ValleySO51 0AZHP739780FreeholdHouse2EUV-SH | | | | - | | | | | 0 | | | |
| 373755 Farriers Field, EllisfieldHampshire Basingstoke & Deane Basingstoke & Deane Basingstoke & Deane Basingstoke & Deane BG25 20XHP481934Freehold PreeholdHouse Bungalow Bungalow Bungalow Bungalow CEUV-SH874777 Farriers Field, EllisfieldHampshireBasingstoke & Deane Busingstoke & DeaneRG25 20XHP481934FreeholdBungalow Bungalow2EUV-SH874771 Foretheth Cottages, Station Road, SwayHampshireBasingstoke & Deane BungalowRG26 30AHP752548FreeholdHouse2EUV-SH875712 ForetHeth Cottages, Station Road, SwayHampshireNew ForestSO41 6PAHP752548FreeholdHouse2EUV-SH875722 ForetHeth Cottages, Station Road, SwayHampshireTest ValleySO51 0AWHP739780FreeholdHouse2EUV-SH875736 Foster Way,HampshireTest ValleySO51 0AVHP739780FreeholdHouse2EUV-SH875746 Foster Way,HampshireTest ValleySO51 0AZHP739780FreeholdHouse2EUV-SH875758 Foremantle Road,HampshireTest ValleySO51 0AZHP739780FreeholdHouse2EUV-SH8766033 Freemantle Road,HampshireTest ValleySO51 0AZHP739780FreeholdHouse2EUV-SH8766035 Freemantle Road,HampshireTest ValleySO51 0AZHP739780FreeholdHouse2 <td></td> <td>-</td> <td></td> | | | | | | | | | | | - | |
| 87766 Farriers Field, EllisfieldHampshireBasingtoke & DeanRG25 20XHP481934FreeholdBungalow2EUV-SH87777 Farriers Field, EllisfieldHampshireHampshireBasingtoke & DeanRG25 20XHP481934FreeholdHouse2EUV-SH877371 Forest Heath Cottages, Station Road, SwayHampshireNew ForestS041 6PAHP725548FreeholdHouse2EUV-SH875722 Foster Math Cottages, Station Road, SwayHampshireNew ForestS051 0AWHP739780FreeholdHouse4MV-T875774 Foster Way,HampshireTest ValleyS051 0AWHP739780FreeholdHouse2EUV-SH875786 Foster Way,HampshireTest ValleyS051 0AWHP739780FreeholdHouse2EUV-SH875786 Foster Way,HampshireTest ValleyS051 0AWHP739780FreeholdHouse2EUV-SH875788 Foster Way,HampshireTest ValleyS051 0AZHP739780FreeholdHouse2EUV-SH8760433 Freemantle Road,HampshireTest ValleyS051 0AZHP739780FreeholdHouse2EUV-SH8760535 Freemantle Road,HampshireTest ValleyS051 0AZHP739780FreeholdHouse2EUV-SH8760635 Freemantle Road,HampshireTest ValleyS051 0AZHP739780FreeholdHouse2EUV-SH< | | | | | | | | | | | - | |
| 87777 Farriers field, EllisfieldHampshireBasingstoke & DeameRGS 20XHP431934FreeholdBungalow2EUV-SH8747818 Farringdon Way, Tadley, HampshireHampshireBasingstoke & DeameRG26 3UAHP236271FreeholdHouse2EUV-SH875711 Forest Heaht Cottages, Station Road, SwayHampshireNew ForestSO41 6PAHP752548FreeholdHouse2EUV-SH875722 Forest Heaht Cottages, Station Road, SwayHampshireNew ForestSO51 0AWHP73780FreeholdHouse2EUV-SH875764 Foster Way,HampshireTest ValleySO51 0AWHP73780FreeholdHouse2EUV-SH875774 Foster Way,HampshireTest ValleySO51 0AWHP73780FreeholdHouse2EUV-SH875786 Foster Way,HampshireTest ValleySO51 0AZHP73780FreeholdHouse2EUV-SH875788 Foster Way,HampshireTest ValleySO51 0AZHP73780FreeholdHouse2EUV-SH8760431 Freemantle Road,HampshireTest ValleySO51 0AZHP73780FreeholdHouse2EUV-SH8760535 Freemantle Road,HampshireTest ValleySO51 0AZHP73780FreeholdHouse2EUV-SH8760637 Freemantle Road,HampshireTest ValleySO51 0AZHP73780FreeholdHouse2EUV-SH8760 | | | | | | | | | - | | | |
| 878818 Farringdon Way, Tadley, HampshireHampshireBasingstoke & DeaneRG26 3UAHP23681FreeholdHouse2EUV-SH875711 forest Heath Cottages, Station Road, SwayHampshireNew ForestSO41 6PAHP752548FreeholdHouse2EUV-SH875722 forset Heath Cottages, Station Road, SwayHampshireNew ForestSO51 0AWHP739780FreeholdHouse4MV-T875752 foster Way,HampshireTest ValleySO51 0AWHP739780FreeholdHouse2EUV-SH875776 foster Way,HampshireTest ValleySO51 0AWHP739780FreeholdHouse2EUV-SH875786 foster Way,HampshireTest ValleySO51 0AWHP739780FreeholdHouse2EUV-SH48760331 freemantle Road,HampshireTest ValleySO51 0AWHP739780FreeholdHouse2EUV-SH48760433 freemantle Road,HampshireTest ValleySO51 0AZHP739780FreeholdHouse2EUV-SH8760535 freemantle Road,HampshireTest ValleySO51 0AZHP739780FreeholdHouse2EUV-SH8760635 freemantle Road,HampshireTest ValleySO51 0AZHP739780FreeholdHouse2EUV-SH8760645 freemantle Road,HampshireTest ValleySO51 0AZHP739780FreeholdHouse2EUV-SH | | | | | - | | | | - | | | |
| 875711 Forest Heath Cottages, Station Road, SwayHampshireNew ForestSO41 6PAHP752548FreeholdHouse2EUV-SH875722 Forest Heath Cottages, Station Road, SwayHampshireNew ForestSO41 6PAHP752548FreeholdHouse2EUV-SH875762 Forstr Way,HampshireTest ValleySO51 0AWHP739780FreeholdHouse4MV-T875774 Foster Way,HampshireTest ValleySO51 0AWHP739780FreeholdHouse2EUV-SH875786 Foster Way,HampshireTest ValleySO51 0AWHP739780FreeholdHouse2EUV-SH875798 Foster Way,HampshireTest ValleySO51 0AVHP739780FreeholdHouse2EUV-SH8760331 Freemantle Road,HampshireTest ValleySO51 0AZHP739780FreeholdHouse2EUV-SH8760433 Freemantle Road,HampshireTest ValleySO51 0AZHP739780FreeholdHouse2EUV-SH8760537 Freemantle Road,HampshireTest ValleySO51 0AZHP739780FreeholdHouse2EUV-SH8760637 Freemantle Road,HampshireTest ValleySO51 0AZHP739780FreeholdHouse2EUV-SH8760739 Freemantle Road,HampshireTest ValleySO51 0AZHP739780FreeholdHouse2EUV-SH8760943 Freemantle Road, <td< td=""><td></td><td></td><td></td><td></td><td>-</td><td></td><td></td><td></td><td></td><td></td><td>-</td><td></td></td<> | | | | | - | | | | | | - | |
| 87572 Forest Heah Cottages, Station Road, SwayHampshireNew ForestSOA1 6PAHP752548FreeholdHouse2EUV-SH875762 Foster Way,HampshireTest ValleySO51 0AWHP739780FreeholdHouse4MV-T875776 Foster Way,HampshireTest ValleySO51 0AWHP739780FreeholdHouse2EUV-SH4875786 Foster Way,HampshireTest ValleySO51 0AWHP739780FreeholdHouse2EUV-SH48760331 Freemantle Road,HampshireTest ValleySO51 0AZHP739780FreeholdHouse2EUV-SH48760433 Freemantle Road,HampshireTest ValleySO51 0AZHP739780FreeholdHouse2EUV-SH8760535 Freemantle Road,HampshireTest ValleySO51 0AZHP739780FreeholdHouse2EUV-SH8760637 Freemantle Road,HampshireTest ValleySO51 0AZHP739780FreeholdHouse2EUV-SH8760739 Freemantle Road,HampshireTest ValleySO51 0AZHP739780FreeholdHouse2EUV-SH8760841 Freemantle Road,HampshireTest ValleySO51 0AZHP739780FreeholdHouse2EUV-SH8760943 Freemantle Road,HampshireTest ValleySO51 0AZHP739780FreeholdHouse2EUV-SH8761045 Freemantle Ro | | | | - | | | | | 0 | | | |
| 875762 Foster Way,HampshireTest ValleySOS1 0AWHP739780FreeholdHouse4MV-T875774 Foster Way,HampshireTest ValleySOS1 0AWHP739780FreeholdHouse4MV-T875786 Foster Way,HampshireTest ValleySOS1 0AWHP739780FreeholdHouse2EUV-SH4875786 Foster Way,HampshireTest ValleySOS1 0AWHP739780FreeholdHouse2EUV-SH48760331 Freemantie Road,HampshireTest ValleySOS1 0AZHP739780FreeholdHouse2EUV-SH8760433 Freemantie Road,HampshireTest ValleySOS1 0AZHP739780FreeholdHouse2EUV-SH8760535 Freemantie Road,HampshireTest ValleySOS1 0AZHP739780FreeholdHouse2EUV-SH8760637 Freemantie Road,HampshireTest ValleySOS1 0AZHP739780FreeholdHouse2EUV-SH8760739 Freemantie Road,HampshireTest ValleySOS1 0AZHP739780FreeholdHouse2EUV-SH8760841 Freemantie Road,HampshireTest ValleySOS1 0AZHP739780FreeholdHouse2EUV-SH8760943 Freemantie Road,HampshireTest ValleySOS1 0AZHP739780FreeholdHouse2EUV-SH8761147 Freemantie Road,HampshireTest Vall | | | | | | | | | | | | |
| 875774 Foster Way,HampshireTest ValleySO51 0AWHP739780FreeholdHouse4MV-T875786 Foster Way,HampshireTest ValleySO51 0AWHP739780FreeholdHouse2EUV-SHf875798 Foster Way,HampshireTest ValleySO51 0AWHP739780FreeholdHouse2EUV-SHf8760331 Freemantle Road,HampshireTest ValleySO51 0AZHP739780FreeholdHouse2EUV-SHf8760433 Freemantle Road,HampshireTest ValleySO51 0AZHP739780FreeholdHouse2EUV-SH8760535 Freemantle Road,HampshireTest ValleySO51 0AZHP739780FreeholdHouse2EUV-SH8760637 Freemantle Road,HampshireTest ValleySO51 0AZHP739780FreeholdHouse2EUV-SH8760739 Freemantle Road,HampshireTest ValleySO51 0AZHP739780FreeholdHouse2EUV-SH8760841 Freemantle Road,HampshireTest ValleySO51 0AZHP739780FreeholdHouse2EUV-SH8761045 Freemantle Road,HampshireTest ValleySO51 0AZHP739780FreeholdHouse2MV-T8761147 Freemantle Road,HampshireTest ValleySO51 0AZHP739780FreeholdHouse2MV-T8761351 Freemantle Road,Hampshire <td></td> | | | | | | | | | | | | |
| 875786 Foster Way,HampshireTest ValleySO51 0AWHP739780FreeholdHouse2EUV-SH4875798 Foster Way,HampshireTest ValleySO51 0AWHP739780FreeholdHouse2EUV-SH48760331 Freemantle Road,HampshireTest ValleySO51 0AZHP739780FreeholdHouse2EUV-SH48760433 Freemantle Road,HampshireTest ValleySO51 0AZHP739780FreeholdHouse2EUV-SH8760535 Freemantle Road,HampshireTest ValleySO51 0AZHP739780FreeholdHouse2EUV-SH8760637 Freemantle Road,HampshireTest ValleySO51 0AZHP739780FreeholdHouse2EUV-SH8760637 Freemantle Road,HampshireTest ValleySO51 0AZHP739780FreeholdHouse2EUV-SH8760739 Freemantle Road,HampshireTest ValleySO51 0AZHP739780FreeholdHouse2EUV-SH8760943 Freemantle Road,HampshireTest ValleySO51 0AZHP739780FreeholdHouse2MV-T8761045 Freemantle Road,HampshireTest ValleySO51 0AZHP739780FreeholdHouse2MV-T8761147 Freemantle Road,HampshireTest ValleySO51 0AZHP739780FreeholdHouse2EUV-SH8761351 Freemantle Road,Hamps | | | | - | | | | | , | | | |
| 875798 Foster Way,HampshireTest ValleySO51 0AWHP739780FreeholdHouse2EUV-SH48760331 Freemantle Road,HampshireTest ValleySO51 0AZHP739780FreeholdHouse2EUV-SH48760433 Freemantle Road,HampshireTest ValleySO51 0AZHP739780FreeholdHouse2EUV-SH8760535 Freemantle Road,HampshireTest ValleySO51 0AZHP739780FreeholdHouse2EUV-SH8760637 Freemantle Road,HampshireTest ValleySO51 0AZHP739780FreeholdHouse2EUV-SH8760637 Freemantle Road,HampshireTest ValleySO51 0AZHP739780FreeholdHouse2EUV-SH8760739 Freemantle Road,HampshireTest ValleySO51 0AZHP739780FreeholdHouse2EUV-SH8760841 Freemantle Road,HampshireTest ValleySO51 0AZHP739780FreeholdHouse2EUV-SH8761043 Freemantle Road,HampshireTest ValleySO51 0AZHP739780FreeholdHouse2EUV-SH8761147 Freemantle Road,HampshireTest ValleySO51 0AZHP739780FreeholdHouse2EUV-SH8761351 Freemantle Road,HampshireTest ValleySO51 0AZHP739780FreeholdHouse2EUV-SH8761449 Freemantle Road,Hamps | | | | - | | | | | , | | | |
| 8760331 Freemantle Road,HampshireTest ValleySO51 0AZHP739780FreeholdHouse2EUV-SH48760433 Freemantle Road,HampshireTest ValleySO51 0AZHP739780FreeholdHouse2EUV-SH8760535 Freemantle Road,HampshireTest ValleySO51 0AZHP739780FreeholdHouse2EUV-SH8760637 Freemantle Road,HampshireTest ValleySO51 0AZHP739780FreeholdHouse2EUV-SH8760739 Freemantle Road,HampshireTest ValleySO51 0AZHP739780FreeholdHouse2EUV-SH8760841 Freemantle Road,HampshireTest ValleySO51 0AZHP739780FreeholdHouse2EUV-SH8760943 Freemantle Road,HampshireTest ValleySO51 0AZHP739780FreeholdHouse2EUV-SH8761045 Freemantle Road,HampshireTest ValleySO51 0AZHP739780FreeholdHouse2EUV-SH8761147 Freemantle Road,HampshireTest ValleySO51 0AZHP739780FreeholdHouse2EUV-SH8761351 Freemantle Road,HampshireTest ValleySO51 0AZHP739780FreeholdHouse2EUV-SH8761351 Freemantle Road,HampshireTest ValleySO51 0AZHP739780FreeholdHouse2EUV-SH8761453 Freemantle Road,Hampshire | | | | | | | | | , | | | |
| 8760433 Freemantle Road,HampshireTest ValleySO51 0AZHP739780FreeholdHouse2EUV-SH8760535 Freemantle Road,HampshireTest ValleySO51 0AZHP739780FreeholdHouse2EUV-SH8760637 Freemantle Road,HampshireTest ValleySO51 0AZHP739780FreeholdHouse2EUV-SH8760739 Freemantle Road,HampshireTest ValleySO51 0AZHP739780FreeholdHouse2EUV-SH8760841 Freemantle Road,HampshireTest ValleySO51 0AZHP739780FreeholdHouse2EUV-SH8760943 Freemantle Road,HampshireTest ValleySO51 0AZHP739780FreeholdHouse2EUV-SH8761045 Freemantle Road,HampshireTest ValleySO51 0AZHP739780FreeholdHouse2EUV-SH8761147 Freemantle Road,HampshireTest ValleySO51 0AZHP739780FreeholdHouse2EUV-SH8761249 Freemantle Road,HampshireTest ValleySO51 0AZHP739780FreeholdHouse2EUV-SH8761351 Freemantle Road,HampshireTest ValleySO51 0AZHP739780FreeholdHouse2EUV-SH8761351 Freemantle Road,HampshireTest ValleySO51 0AZHP739780FreeholdHouse2EUV-SH8761453 Freemantle Road,HampshireT | | | | | | | | | , | | | |
| 8760535 Freemantle Road,HampshireTest ValleyS051 0AZHP739780FreeholdHouse2EUV-SH8760637 Freemantle Road,HampshireTest ValleyS051 0AZHP739780FreeholdHouse2EUV-SH8760739 Freemantle Road,HampshireTest ValleyS051 0AZHP739780FreeholdHouse2EUV-SH8760841 Freemantle Road,HampshireTest ValleyS051 0AZHP739780FreeholdHouse2EUV-SH8760943 Freemantle Road,HampshireTest ValleyS051 0AZHP739780FreeholdHouse2MV-T8761045 Freemantle Road,HampshireTest ValleyS051 0AZHP739780FreeholdHouse2MV-T8761147 Freemantle Road,HampshireTest ValleyS051 0AZHP739780FreeholdHouse2EUV-SH8761349 Freemantle Road,HampshireTest ValleyS051 0AZHP739780FreeholdHouse2EUV-SH8761351 Freemantle Road,HampshireTest ValleyS051 0AZHP739780FreeholdHouse2EUV-SH8761453 Freemantle Road,HampshireTest ValleyS051 0AZHP739780FreeholdHouse2EUV-SH8761351 Freemantle Road,HampshireTest ValleyS051 0AZHP739780FreeholdHouse2EUV-SH8761453 Freemantle Road,HampshireTest | | | | | | | | | | | | |
| 8760637 Freemantle Road,HampshireTest ValleySO51 0AZHP739780FreeholdHouse2EUV-SH8760739 Freemantle Road,HampshireTest ValleySO51 0AZHP739780FreeholdHouse2EUV-SH8760841 Freemantle Road,HampshireTest ValleySO51 0AZHP739780FreeholdHouse2EUV-SH8760943 Freemantle Road,HampshireTest ValleySO51 0AZHP739780FreeholdHouse2MV-T8761045 Freemantle Road,HampshireTest ValleySO51 0AZHP739780FreeholdHouse2MV-T8761147 Freemantle Road,HampshireTest ValleySO51 0AZHP739780FreeholdHouse2EUV-SH8761249 Freemantle Road,HampshireTest ValleySO51 0AZHP739780FreeholdHouse2EUV-SH8761351 Freemantle Road,HampshireTest ValleySO51 0AZHP739780FreeholdHouse2EUV-SH8761453 Freemantle Road,HampshireTest ValleySO51 0AZHP739780FreeholdHouse2EUV-SH8761453 Freemantle Road,HampshireTest ValleySO51 0AZHP739780FreeholdHouse2EUV-SH8761551 Freemantle Road,HampshireTest ValleySO51 0AZHP739780FreeholdHouse2EUV-SH8761651 Freemantle Road,HampshireTest | | | | | | | | | , | | | |
| 8760739 Freemantle Road,HampshireTest ValleySO51 0AZHP739780FreeholdHouse2EUV-SH8760841 Freemantle Road,HampshireTest ValleySO51 0AZHP739780FreeholdHouse2EUV-SH8760943 Freemantle Road,HampshireTest ValleySO51 0AZHP739780FreeholdHouse2MV-T8761045 Freemantle Road,HampshireTest ValleySO51 0AZHP739780FreeholdHouse2MV-T8761147 Freemantle Road,HampshireTest ValleySO51 0AZHP739780FreeholdHouse2EUV-SH8761249 Freemantle Road,HampshireTest ValleySO51 0AZHP739780FreeholdHouse2EUV-SH8761351 Freemantle Road,HampshireTest ValleySO51 0AZHP739780FreeholdHouse2EUV-SH8761453 Freemantle Road,HampshireTest ValleySO51 0AZHP739780FreeholdHouse2EUV-SH8761453 Freemantle Road,HampshireTest ValleySO51 0AZHP739780FreeholdHouse2EUV-SH8761551 Freemantle Road,HampshireTest ValleySO51 0AZHP739780FreeholdHouse2EUV-SH8761453 Freemantle Road,HampshireTest ValleySO51 0AZHP739780FreeholdHouse2EUV-SH876163 Friers Oak, Boyneswood, MedsteadHampshir | | | | | | | | | | | | |
| 8760841 Freemantle Road,HampshireTest ValleySO51 0AZHP739780FreeholdHouse2EUV-SH8760943 Freemantle Road,HampshireTest ValleySO51 0AZHP739780FreeholdHouse2MV-T8761045 Freemantle Road,HampshireTest ValleySO51 0AZHP739780FreeholdHouse2MV-T8761147 Freemantle Road,HampshireTest ValleySO51 0AZHP739780FreeholdHouse2EUV-SH8761249 Freemantle Road,HampshireTest ValleySO51 0AZHP739780FreeholdHouse2EUV-SH8761351 Freemantle Road,HampshireTest ValleySO51 0AZHP739780FreeholdHouse2EUV-SH8761453 Freemantle Road,HampshireTest ValleySO51 0AZHP739780FreeholdHouse2EUV-SH8761551 Freemantle Road,HampshireTest ValleySO51 0AZHP739780FreeholdHouse2EUV-SH8761453 Freemantle Road,HampshireTest ValleySO51 0AZHP739780FreeholdHouse2EUV-SH8761551 FreeholdHouse2EUV-SHEast HampshireGU3 45EUSH16475FreeholdHouse2EUV-SH876174 Friars Oak, Boyneswood, MedsteadHampshireEast HampshireGU3 45EUSH16475FreeholdHouse2MV-T | | | | | | | | | | | | |
| 8760943 Freemantle Road,HampshireTest ValleySO51 0AZHP739780FreeholdHouse2MV-T8761045 Freemantle Road,HampshireTest ValleySO51 0AZHP739780FreeholdHouse2MV-T8761147 Freemantle Road,HampshireTest ValleySO51 0AZHP739780FreeholdHouse2EUV-SH8761249 Freemantle Road,HampshireTest ValleySO51 0AZHP739780FreeholdHouse2EUV-SH8761351 Freemantle Road,HampshireTest ValleySO51 0AZHP739780FreeholdHouse2EUV-SH8761453 Freemantle Road,HampshireTest ValleySO51 0AZHP739780FreeholdHouse2EUV-SH8761551 Freemantle Road,HampshireTest ValleySO51 0AZHP739780FreeholdHouse2EUV-SH8761453 Freemantle Road,HampshireTest ValleySO51 0AZHP739780FreeholdHouse2EUV-SH8761631 Friars Oak, Boyneswood, MedsteadHampshireTest ValleySO51 0AZHP739780FreeholdHouse2EUV-SH876174 Friars Oak, Boyneswood, MedsteadHampshireEast HampshireGU3 45EUSH16475FreeholdHouse2MV-T876174 Friars Oak, Boyneswood, MedsteadHampshireEast HampshireGU3 45EUSH16475FreeholdHouse2MV-T | | | | | | | | | , | | | |
| 8761045 Freemantle Road,HampshireTest ValleySO51 0AZHP739780FreeholdHouse2MV-T8761147 Freemantle Road,HampshireTest ValleySO51 0AZHP739780FreeholdHouse2EUV-SH8761249 Freemantle Road,HampshireTest ValleySO51 0AZHP739780FreeholdHouse2EUV-SH8761351 Freemantle Road,HampshireTest ValleySO51 0AZHP739780FreeholdHouse2EUV-SH8761453 Freemantle Road,HampshireTest ValleySO51 0AZHP739780FreeholdHouse2EUV-SH876163 Friemantle Road,HampshireTest ValleySO51 0AZHP739780FreeholdHouse2EUV-SH876163 Friemantle Road,HampshireTest ValleySO51 0AZHP739780FreeholdHouse2EUV-SH876163 Friemantle Road,HampshireTest ValleySO51 0AZHP739780FreeholdHouse2EUV-SH876174 Friars Oak, Boyneswood, MedsteadHampshireEast HampshireGU3 4 EUSH16475FreeholdHouse2MV-T876174 Friars Oak, Boyneswood, MedsteadHampshireEast HampshireGU3 4 EUSH16475FreeholdHouse2MV-T | | | | | | | | | | | | |
| 8761147 Freemantle Road,HampshireTest ValleySO51 0AZHP739780FreeholdHouse2EUV-SH8761249 Freemantle Road,HampshireTest ValleySO51 0AZHP739780FreeholdHouse2EUV-SH8761351 Freemantle Road,HampshireTest ValleySO51 0AZHP739780FreeholdHouse2EUV-SH8761453 Freemantle Road,HampshireTest ValleySO51 0AZHP739780FreeholdHouse2EUV-SH876163 Friera Sola, Boyneswood, MedsteadHampshireTest ValleySO51 0AZHP739780FreeholdHouse2EUV-SH876174 Friars Oak, Boyneswood, MedsteadHampshireEast HampshireGU3 4 EUSH16475FreeholdHouse2EUV-SH876174 Friars Oak, Boyneswood, MedsteadHampshireEast HampshireGU3 4 EUSH16475FreeholdHouse2MV-T | | , | | | | | | | | | | |
| 8761249 Freemantle Road,HampshireTest ValleySO51 0AZHP739780FreeholdHouse2EUV-SH8761351 Freemantle Road,HampshireTest ValleySO51 0AZHP739780FreeholdHouse2EUV-SH8761453 Freemantle Road,HampshireTest ValleySO51 0AZHP739780FreeholdHouse2EUV-SH876163 Frierar Stak, Boyneswood, MedsteadHampshireTest ValleySO51 0AZHP739780FreeholdHouse2EUV-SH876174 Friars Oak, Boyneswood, MedsteadHampshireEast HampshireGU3 4 5EUSH16475FreeholdHouse2MV-T | | , | | | | | | | | | | |
| 8761351 Freemantle Road,HampshireTest ValleySO51 0AZHP739780FreeholdHouse2EUV-SH8761453 Freemantle Road,HampshireTest ValleySO51 0AZHP739780FreeholdHouse2EUV-SH876163 Friars Oak, Boyneswood, MedsteadHampshireEast HampshireGU34 5EUSH16475FreeholdHouse3EUV-SH876174 Friars Oak, Boyneswood, MedsteadHampshireEast HampshireGU34 5EUSH16475FreeholdHouse2MV-T | | | | | | | | | , | | | |
| 8761453 Freemantle Road,HampshireTest ValleySO51 0AZHP739780FreeholdHouse2EUV-SH876163 Friars Oak, Boyneswood, MedsteadHampshireEast HampshireGU34 5EUSH16475FreeholdHouse3EUV-SHH876174 Friars Oak, Boyneswood, MedsteadHampshireEast HampshireGU34 5EUSH16475FreeholdHouse2MV-T | | | | | | | | | , | | | |
| 87616 3 Friars Oak, Boyneswood, Medstead Hampshire East Hampshire GU34 5EU SH16475 Freehold House 3 EUV-SH 4 87617 4 Friars Oak, Boyneswood, Medstead Hampshire East Hampshire GU34 5EU SH16475 Freehold House 2 MV-T | | | | | | | | | | | | |
| 87617 4 Friars Oak, Boyneswood, Medstead Hampshire East Hampshire GU34 5EU SH16475 Freehold House 2 MV-T | | | | | | | | | | | | |
| | | | | | | | | | | | | |
| 97619 E Eriar Oak Boundourad Meditaad Hamshira CU24 EEU SU1647E Eriabald Hausa 2 MV T | | | MV-T | 3 | House | Freehold | SH16475 | GU34 5EU | East Hampshire | Hampshire | 5 Friars Oak, Boyneswood, Medstead | 87618 |
| | | | | | | | | | | | | |
| | | | | | | | | | | | | |
| | | | | | | | | | | | | |
| | | | | - | | | | | | | | |
| | | | | - | | | | | | | | |
| | - / | | | - | | | | | | | | |
| | | | | | | | | | | | | |
| | | | | | | | | | | | | |
| | | | | | | | | | | | | |
| | | | | | | | | | | | | |
| 87723 45 Garstons Way, Hampshire East Hampshire GU34 4BL SH37634 Freehold House 3 EUV-SH | 51,010 | 1V-3FI E91,016 | EUV-SH | 3 | nouse | Freehold | 5113/034 | GU34 4BL | East nampsnire | nampsnire | 45 Gaistons wdy, | 0//23 |

| Valuer: | JLL |
|--------------------|---------------------------------------|
| Borrower: | Sovereign Housing Association Limited |
| Issuer: | Sovereign Housing Capital Plc |
| Date of Valuation: | 31 October 2019 |

| | | | | | | | | Bedroom | Basis of | | |
|----------------------|--|------------------------|---------------------|----------------------|--------------|------------------------|------------|---------|------------------|--------------------|----------|
| New ActiveH Asset ID | Address | County | Local Authority | Postcode | Title Number | Freehold or Leasehold? | Asset Type | Numbers | Valuation | EUV-SH | MV-T |
| 87724 | 47 Garstons Way, | Hampshire | East Hampshire | GU34 4BL | SH37634 | Freehold | House | 2 | EUV-SH | £80,433 | - |
| 87725 | 55 Garstons Way, | Hampshire | East Hampshire | GU34 4BL | SH37634 | Freehold | Flat | 2 | EUV-SH | £76,100 | |
| 87726 | 57 Garstons Way, | Hampshire | East Hampshire | GU34 4BL | SH37634 | Freehold | Flat | 2 | EUV-SH | £69,800 | |
| 87727 | 59 Garstons Way, | Hampshire | East Hampshire | GU34 4BL | SH37634 | Freehold | Flat | 2 | EUV-SH | £77,000 | |
| 87728 | 60 Garstons Way, | Hampshire | East Hampshire | GU34 4BQ | SH37634 | Freehold | House | 2 | EUV-SH | £99,800 | |
| 87729 | 61 Garstons Way, | Hampshire | East Hampshire | GU34 4BL | SH37634 | Freehold | Flat | 2 | EUV-SH | £64,100 | |
| 87730 | 62 Garstons Way, | Hampshire | East Hampshire | GU34 4BQ | SH37634 | Freehold | House | 2 | EUV-SH | £99,800 | |
| 87731 | 63 Garstons Way, | Hampshire | East Hampshire | GU34 4BL | SH37634 | Freehold | Flat | 2 | EUV-SH | £88,800 | |
| 87732 | 65 Garstons Way, | Hampshire | East Hampshire | GU34 4BL | SH37634 | Freehold | Flat | 2 | EUV-SH | £63,400 | |
| 87734 | 90 Garstons Way, | Hampshire | East Hampshire | GU34 4BQ | SH39807 | Freehold | House | 2 | EUV-SH | £96,200 | |
| 87735 | 107 Garstons Way, | Hampshire | East Hampshire | GU34 4BL | SH39807 | Freehold | Flat | 2 | EUV-SH | £77,091 | |
| 87736 | 109 Garstons Way, | Hampshire | East Hampshire | GU34 4BL | SH39807 | Freehold | Flat | 2 | EUV-SH | £77,089 | |
| 87737 | 111 Garstons Way, | Hampshire | East Hampshire | GU34 4BL | SH39807 | Freehold | Flat | 2 | EUV-SH | £77,091 | |
| 87738 | 113 Garstons Way, | Hampshire | East Hampshire | GU34 4BL | SH39807 | Freehold | Flat | 2 | EUV-SH | £77,450 | |
| 87739 | 115 Garstons Way, | Hampshire | East Hampshire | GU34 4BL | SH39807 | Freehold | Flat | 2 | EUV-SH | £77,089 | |
| 87740 | 117 Garstons Way, | Hampshire | East Hampshire | GU34 4BL | SH39807 | Freehold | Flat | 2 | EUV-SH | £77,089 | |
| 87741 | 125 Garstons Way, | Hampshire | East Hampshire | GU34 4BL | SH39807 | Freehold | House | 3 | EUV-SH | £91,231 | |
| 87742 | 127 Garstons Way, | Hampshire | East Hampshire | GU34 4BL | SH39807 | Freehold | House | 3 | EUV-SH | £91,231 | |
| 87743 | 129 Garstons Way, | Hampshire | East Hampshire | GU34 4BL | SH39807 | Freehold | Flat | 1 | EUV-SH | £68,048 | |
| 87744 | 131 Garstons Way, | Hampshire | East Hampshire | GU34 4BL | SH39807 | Freehold | Flat | 2 | EUV-SH | £87,400 | |
| 87745 | 133 Garstons Way, | Hampshire | East Hampshire | GU34 4BL | SH39807 | Freehold | House | 2 | EUV-SH | £62,400 | |
| 87746 | 135 Garstons Way, | Hampshire | East Hampshire | GU34 4BL | SH39807 | Freehold | House | 2 | EUV-SH | £91,500 | |
| 87747 | 137 Garstons Way, | Hampshire | East Hampshire | GU34 4BL | SH39807 | Freehold | House | 3 | EUV-SH | £104,000 | |
| 87757 | 30 Gershwin Road, Brighton Hill, Basingstoke | Hampshire | Basingstoke & Deane | RG22 4HH | HP406601 | Freehold | House | 2 | MV-T | £79,683 | £130,506 |
| 87918 | 44 Guernsey Close, Popley | Hampshire | Basingstoke & Deane | RG24 9PS | HP292602 | Freehold | House | 2 | MV-T | £82,873 | £150,773 |
| 87919 | 52 Guernsey Close, Popley, Basingstoke | Hampshire | Basingstoke & Deane | RG24 9PS | HP300117 | Freehold | House | 3 | MV-T | £88,861 | £161,667 |
| 88052 | 10 Hatchmore Road, Denmead, Waterlooville | Hampshire | Winchester | PO7 6TF | HP633479 | Freehold | House | 2 | EUV-SH | £76,200 | 1101,007 |
| 88053 | 36 Hatchmore Road, Denmead, Waterlooville | Hampshire | Winchester | PO7 6TF | HP633480 | Freehold | Bungalow | 2 | MV-T | £75,325 | £137,042 |
| 88053 | 37 Hatchmore Road, Denmead, Waterlooville | Hampshire | Winchester | PO7 6TE | HP641049 | Freehold | House | 2 | EUV-SH | £85,400 | 1137,042 |
| 88055 | 39 Hatchmore Road, Denmead, Waterlooville | Hampshire | Winchester | PO7 6TE | HP641048 | Freehold | House | 2 | MV-T | £73,483 | £133,690 |
| 88083 | 24 Haydn Road, Brighton Hill, Basingstoke | Hampshire | Basingstoke & Deane | RG22 4JG | HP318604 | Freehold | House | 3 | MV-T | £79,028 | £143,779 |
| 88091 | 51 Haydn Road, Brighton Hill, Basingstoke | Hampshire | Basingstoke & Deane | RG22 450 | HP324718 | Freehold | House | 3 | MV-T | £79,028 | £143,779 |
| 88097 | 70 Haydn Road, Brighton Hill, Basingstoke | Hampshire | Basingstoke & Deane | RG22 403 | HP363197 | Freehold | House | 3 | MV-T | £79,028 | £143,779 |
| 88137 | Room 1, 73 Hightown Road, | Hampshire | New Forest | BH24 1NA | HP454107 | Freehold | Flat | 1 | EUV-SH | £29,757 | 1143,775 |
| 88139 | Room 2, 73 Hightown Road, | Hampshire | New Forest | BH24 1NA BH24 1NA | HP454107 | Freehold | Flat | 1 | EUV-SH | £29,757 | |
| 88141 | Room 3, 73 Hightown Road, | Hampshire | New Forest | BH24 INA BH24 INA | HP454107 | Freehold | Flat | 1 | EUV-SH | £29,757 | |
| 88143 | Room 4, 73 Hightown Road, | Hampshire | New Forest | BH24 1NA | HP454107 | Freehold | Flat | 1 | EUV-SH | £29,757 | |
| 88145 | Room 5, 73 Hightown Road, | Hampshire | New Forest | BH24 1NA BH24 1NA | HP454107 | Freehold | Flat | 1 | EUV-SH | £29,757 | |
| 88224 | 62 Holbein Close, Black Dam, Basingstoke | Hampshire | Basingstoke & Deane | RG21 3EX | HP391098 | Freehold | House | 3 | EUV-SH | £56,400 | |
| 88250 | 33 Holly House, The Hollies, Mapledurwell | Hampshire | Basingstoke & Deane | RG24 7NJ | HP657496 | Freehold | Flat | 2 | EUV-SH | £83,300 | |
| 88250 | 34 Holly House, The Hollies, Mapledurwell | Hampshire | Basingstoke & Deane | RG24 7NJ | HP657496 | Freehold | Flat | 2 | EUV-SH | £83,300 | |
| 88252 | 35 Holly House, The Hollies, Mapledurwell | | Basingstoke & Deane | RG24 7NJ RG24 7NJ | HP657496 | Freehold | Flat | 2 | EUV-SH | £57,200 | |
| 88253 | 36 Holly House, The Hollies, Mapledurwell | Hampshire Hampshire | Basingstoke & Deane | RG24 7NJ RG24 7NJ | HP657496 | Freehold | Flat | 2 | EUV-SH | £83,300 | |
| 88254 | 37 Holly House, The Hollies, Mapledurwell | Hampshire | Basingstoke & Deane | RG24 7NJ RG24 7NJ | HP657496 | Freehold | Flat | 2 | EUV-SH | £83,300 | |
| 88255 | 38 Holly House, The Hollies, Mapledurwell | Hampshire | Basingstoke & Deane | RG24 7NJ RG24 7NJ | HP657496 | Freehold | Flat | 2 | EUV-SH | £83,300 | |
| 88256 | | - | - | RG24 7NJ RG24 7NJ | HP657496 | Freehold | Flat | 2 | EUV-SH | | |
| 88257 | 39 Holly House, The Hollies, Mapledurwell | Hampshire | Basingstoke & Deane | RG24 7NJ RG24 7NJ | HP657496 | Freehold | Flat | 2 | EUV-SH EUV-SH | £83,300 | |
| 88258 | 40 Holly House, The Hollies, Mapledurwell 41 Holly House, The Hollies, Mapledurwell | Hampshire | Basingstoke & Deane | RG24 7NJ RG24 7NJ | HP657496 | Freehold | Flat | 2 | EUV-SH EUV-SH | £83,300 £83,300 | |
| | | Hampshire | Basingstoke & Deane | | | | | - | | | |
| 88259 | 42 Holly House, The Hollies, Mapledurwell | Hampshire | Basingstoke & Deane | RG24 7NJ | HP657496 | Freehold | Flat | 2 2 | EUV-SH | £83,300 | |
| 88260 | 43 Holly House, The Hollies, Mapledurwell | Hampshire | Basingstoke & Deane | RG24 7NJ | HP657496 | Freehold | Flat | | EUV-SH | £83,300 | |
| 88261 | 44 Holly House, The Hollies, Mapledurwell | Hampshire | Basingstoke & Deane | RG24 7NJ | HP657496 | Freehold | Flat | 2 | EUV-SH | £83,300 | |
| 88262 | 45 Holly House, The Hollies, Mapledurwell | Hampshire | Basingstoke & Deane | RG24 7NJ | HP657496 | Freehold | Flat | 2 | EUV-SH | £83,300 | |
| 88263 | 46 Holly House, The Hollies, Mapledurwell | Hampshire | Basingstoke & Deane | RG24 7NJ | HP657496 | Freehold | Flat | 2 | EUV-SH | £83,300 | |
| 88264 | 47 Holly House, The Hollies, Mapledurwell | Hampshire | Basingstoke & Deane | RG24 7NJ | HP657496 | Freehold | Flat | 2 | EUV-SH | £83,300 | |
| 88265 | 48 Holly House, The Hollies, Mapledurwell | Hampshire | Basingstoke & Deane | RG24 7NJ | HP657496 | Freehold | Flat | 2 | EUV-SH | £83,300 | |
| 88277 | 37 Holst Close, Brighton Hill, Basingstoke | Hampshire | Basingstoke & Deane | RG22 4EN | HP308297 | Freehold | House | 3 | EUV-SH | £66,500 | |
| | 14 Hooper Drive, | Hampshire | Test Valley | SO51 0AU | HP739780 | Freehold | House | 3 | EUV-SH | £119,300 | |
| 88302 88303 | 16 Hooper Drive, | Hampshire | Test Valley | SO51 0AU | HP739780 | Freehold | House | 3 | MV-T | £79,765 | £145,119 |

| Valuer: | JLL |
|--------------------|---------------------------------------|
| Borrower: | Sovereign Housing Association Limited |
| Issuer: | Sovereign Housing Capital Plc |
| Date of Valuation: | 31 October 2019 |

| | | | | | | | | Bedroom | Basis of | | |
|----------------------|---|-----------|---------------------|----------------------|--------------|------------------------|------------|---------|-----------|----------|----------------------|
| New ActiveH Asset ID | Address | County | Local Authority | Postcode | Title Number | Freehold or Leasehold? | Asset Type | Numbers | Valuation | EUV-SH | MV-T |
| 88470 | 1 Kingfisher House, Shooters Way, South View | Hampshire | Basingstoke & Deane | RG21 5PN | HP538686 | Freehold | Flat | 1 | EUV-SH | £60,516 | |
| 88471 | 2 Kingfisher House, Shooters Way, South View | Hampshire | Basingstoke & Deane | RG21 5PN | HP538686 | Freehold | Flat | 1 | EUV-SH | £63,701 | |
| 88472 | 3 Kingfisher House, Shooters Way, South View | Hampshire | Basingstoke & Deane | RG21 5PN | HP538686 | Freehold | Flat | 1 | EUV-SH | £82,494 | |
| 88473 | 4 Kingfisher House, Shooters Way, South View | Hampshire | Basingstoke & Deane | RG21 5PN | HP538686 | Freehold | Flat | 1 | EUV-SH | £63,701 | |
| 88474 | 5 Kingfisher House, Shooters Way, South View | Hampshire | Basingstoke & Deane | RG21 5PN | HP538686 | Freehold | Flat | 1 | EUV-SH | £63,701 | |
| 88475 | 6 Kingfisher House, Shooters Way, South View | Hampshire | Basingstoke & Deane | RG21 5PN | HP538686 | Freehold | Flat | 1 | EUV-SH | £63,701 | |
| 88476 | 7 Kingfisher House, Shooters Way, South View | Hampshire | Basingstoke & Deane | RG21 5PN | HP538686 | Freehold | Flat | 1 | MV-T | £51,471 | £81,031 |
| 88477 | 8 Kingfisher House, Shooters Way, South View | Hampshire | Basingstoke & Deane | RG21 5PN | HP538686 | Freehold | Flat | 1 | MV-T | £51,471 | £81,031 |
| 88478 | 9 Kingfisher House, Shooters Way, South View | Hampshire | Basingstoke & Deane | RG21 5PN | HP538686 | Freehold | Flat | 1 | MV-T | £51,993 | £81,853 |
| 88480 | 136 Kingfisher Way, Poulner, Ringwood | Hampshire | New Forest | BH24 3LW | HP384566 | Freehold | House | 3 | EUV-SH | £81,000 | 101,055 |
| 88493 | 86 Kingsley Road,Cove | Hampshire | Rushmoor | GU14 8SY | HP182536 | Freehold | House | 2 | MV-T | £66,487 | £120,962 |
| 88634 | 24 Landseer Close, Black Dam, Basingstoke | Hampshire | Basingstoke & Deane | RG21 3EN | HP562687 | Freehold | House | 2 | MV-T | £76,449 | £139,086 |
| 88683 | 49 Laurel House, The Hollies, Mapledurwell | Hampshire | Basingstoke & Deane | RG21 JEN RG24 7NJ | HP657496 | Freehold | Flat | 2 | MV-T | £78,878 | £126,635 |
| | | | 0 | | | | | - | | | |
| 88684 | 50 Laurel House, The Hollies, Mapledurwell | Hampshire | Basingstoke & Deane | RG24 7NJ | HP657496 | Freehold | Flat | 2 | MV-T | £78,878 | £126,635 |
| 88685 | 51 Laurel House, The Hollies, Mapledurwell | Hampshire | Basingstoke & Deane | RG24 7NJ | HP657496 | Freehold | Flat | 2 | MV-T | £78,878 | £126,635 |
| 88686 | 52 Laurel House, The Hollies, Mapledurwell | Hampshire | Basingstoke & Deane | RG24 7NJ | HP657496 | Freehold | Flat | 2 | MV-T | £78,878 | £126,635 |
| 88687 | 53 Laurel House, The Hollies, Mapledurwell | Hampshire | Basingstoke & Deane | RG24 7NJ | HP657496 | Freehold | Flat | 2 | MV-T | £78,878 | £126,635 |
| 88688 | 54 Laurel House, The Hollies, Mapledurwell | Hampshire | Basingstoke & Deane | RG24 7NJ | HP657496 | Freehold | Flat | 2 | MV-T | £78,878 | £126,635 |
| 88754 | 6 Laverstoke Lane, Laverstoke, Whitchurch | Hampshire | Basingstoke & Deane | RG28 7NY | HP539174 | Freehold | House | 4 | MV-T | £85,802 | £181,693 |
| 88920 | Flat 10, Loyd Lindsay Square, Winchester | Hampshire | Winchester | SO22 5PA | HP659575 | Freehold | Flat | 1 | EUV-SH | £105,800 | |
| 88922 | Flat 12, Loyd Lindsay Square, Winchester | Hampshire | Winchester | SO22 5PA | HP659575 | Freehold | Flat | 2 | EUV-SH | £94,900 | |
| 88924 | Flat 15, Loyd Lindsay Square, Winchester | Hampshire | Winchester | SO22 5PA | HP659575 | Freehold | Flat | 1 | EUV-SH | £129,600 | |
| 88925 | 41 Ludlow Close, Winkelbury, Basingstoke | Hampshire | Basingstoke & Deane | RG23 8QW | HP540984 | Freehold | House | 3 | EUV-SH | £74,300 | |
| 88980 | 5 Malmesbury Gardens, Winchester | Hampshire | Winchester | SO22 5LE | HP662337 | Freehold | House | 3 | MV-T | £107,524 | £230,144 |
| 88981 | 6 Malmesbury Gardens, Winchester | Hampshire | Winchester | SO22 5LE | HP662337 | Freehold | House | 3 | MV-T | £107,524 | £230,144 |
| 88982 | 7 Malmesbury Gardens, Winchester | Hampshire | Winchester | SO22 5LE | HP662337 | Freehold | House | 2 | MV-T | £90,547 | £193,806 |
| 88983 | 8 Malmesbury Gardens, Winchester | Hampshire | Winchester | SO22 5LE | HP662337 | Freehold | House | 2 | MV-T | £90,547 | £193,806 |
| 88996 | 23 Malvern Close, Buckskin, Basingstoke | Hampshire | Basingstoke & Deane | RG22 5BH | HP237391 | Freehold | House | 4 | MV-T | £82,733 | £150,519 |
| 89080 | 15 Mccartney Walk, Brighton Hill, Basingstoke | Hampshire | Basingstoke & Deane | RG22 4NZ | HP244408 | Freehold | House | 2 | MV-T | £73,120 | £133,030 |
| 89082 | 6 Mcfauld Way, Whitchurch | Hampshire | Basingstoke & Deane | RG28 7LR | HP363425 | Freehold | House | 3 | MV-T | £81,970 | £149,130 |
| 89086 | 14 Mcfauld Way, Whitchurch | Hampshire | Basingstoke & Deane | RG28 7LR | HP516826 | Freehold | House | 3 | MV-T | £81,970 | £149,130 |
| 89109 | 5 Medway Court, Eastrop, Basingstoke | Hampshire | Basingstoke & Deane | RG21 4DN | HP69507 | Leasehold | House | 3 | EUV-SH | £55,200 | ,_, |
| 89130 | 34 Melrose Walk, Popley, Basingstoke | Hampshire | Basingstoke & Deane | RG24 9HH | HP602530 | Leasehold | Flat | 2 | EUV-SH | £52,800 | |
| 89171 | 25 Millard Close,Oakridge | Hampshire | Basingstoke & Deane | RG21 5TT | HP322697 | Freehold | House | 3 | MV-T | £74,607 | £135,734 |
| 89182 | 26 Mill Place, Micheldever, Winchester | Hampshire | Winchester | SO21 3BZ | HP681819 | Leasehold | Flat | 2 | MV-T | £102,898 | £153,955 |
| 89183 | 27 Mill Place, Micheldever, Winchester | | Winchester | SO21 3BZ | HP681819 | Leasehold | Flat | 2 | EUV-SH | £64,400 | 1155,955 |
| | | Hampshire | | | | | | 2 | | £98,960 | C148.0C2 |
| 89184 | 28 Mill Place, Micheldever, Winchester | Hampshire | Winchester | SO21 3BZ | HP681821 | Leasehold | Flat | - | MV-T | | £148,062 |
| 89185 | 29 Mill Place, Micheldever, Winchester | Hampshire | Winchester | SO21 3BZ | HP681821 | Leasehold | Flat | 1 | EUV-SH | £64,400 | |
| 89188 | 1 Millview, Greywell | Hampshire | Hart | RG29 1DQ | HP762962 | Freehold | Bungalow | 2 | MV-T | £81,217 | £157,467 |
| 89189 | 2 Millview, Greywell | Hampshire | Hart | RG29 1DQ | HP762962 | Freehold | Bungalow | 2 | MV-T | £81,217 | £157,467 |
| 89190 | 3 Millview, Greywell | Hampshire | Hart | RG29 1DQ | HP762962 | Freehold | Bungalow | 2 | MV-T | £81,217 | £157,467 |
| 89191 | 4 Millview, Greywell | Hampshire | Hart | RG29 1DQ | HP762962 | Freehold | Bungalow | 2 | MV-T | £81,208 | £157,467 |
| 89192 | 5 Millview, Greywell | Hampshire | Hart | RG29 1DQ | HP762962 | Freehold | Bungalow | 2 | MV-T | £81,208 | £157,467 |
| 89193 | 6 Millview, Greywell | Hampshire | Hart | RG29 1DQ | HP762962 | Freehold | Bungalow | 2 | MV-T | £81,217 | £157,467 |
| 89194 | 7 Millview, Greywell | Hampshire | Hart | RG29 1DQ | HP762962 | Freehold | Bungalow | 2 | MV-T | £81,217 | £157,467 |
| 89215 | 13 Montrose Close, Whitehill, Bordon | Hampshire | East Hampshire | GU35 9RG | HP303936 | Freehold | House | 3 | MV-T | £79,765 | £145,119 |
| 89216 | 21 Montrose Close, Whitehill, Bordon | Hampshire | East Hampshire | GU35 9SG | HP317694 | Freehold | House | 3 | MV-T | £79,765 | £145,119 |
| 89275 | 35 Mulberry Way, Chineham, Basingstoke | Hampshire | Basingstoke & Deane | RG24 8TZ | HP264941 | Freehold | House | 2 | MV-T | £94,320 | £148,488 |
| 89276 | 55 Mulfords Hill, Tadley, Hampshire | Hampshire | Basingstoke & Deane | RG26 3JG | HP452575 | Freehold | House | 3 | EUV-SH | £73,200 | |
| 89278 | 9 Munnings Close, Black Dam, Basingstoke | Hampshire | Basingstoke & Deane | RG21 3EH | HP511881 | Freehold | House | 3 | MV-T | £76,449 | £139,086 |
| 89293 | 7 Nash Close, Oakridge, Basingstoke | Hampshire | Basingstoke & Deane | RG21 4NH | HP605113 | Freehold | House | 2 | MV-T | £68,325 | £124,305 |
| 89294 | 1 Nelson Court, Nelson Road, | Hampshire | Winchester | SO23 0QF | HP372322 | Freehold | Flat | 1 | MV-T | £63,148 | £114,887 |
| 89295 | 2 Nelson Court, Nelson Road, | Hampshire | Winchester | SO23 0QF | HP372322 | Freehold | Flat | 1 | MV-T | £63,148 | £114,887 |
| 89296 | 3 Nelson Court, Nelson Road, | Hampshire | Winchester | SO23 0QF | HP372322 | Freehold | Flat | 1 | MV-T | £63,148 | £114,887 |
| 89297 | 4 Nelson Court, Nelson Road, | Hampshire | Winchester | SO23 0QF | HP372322 | Freehold | Flat | 1 | MV-T | £63,148 | £114,887 |
| 89298 | 5 Nelson Court, Nelson Road, | Hampshire | Winchester | SO23 0QF | HP372322 | Freehold | Flat | 1 | MV-T | £63,154 | £114,887 £114,899 |
| 89299 | 6 Nelson Court, Nelson Road, | Hampshire | Winchester | SO23 0QF | HP372322 | Freehold | Flat | 1 | MV-T | £63,154 | £114,899 |
| 89323 | 15 New Street, Ringwood | Hampshire | New Forest | BH24 3AD | HP759105 | Freehold | House | 3 | EUV-SH | £83,395 | 1114,039 |
| 05323 | TO MEM OFFECTUREMOON | nampsine | New Forest | DILA DAD | 011020102 | Fleeholu | nouse | 5 | EUV-3H | 103,393 | |
| | | | | | | | | | | | |

| Valuer: | JLL |
|--------------------|---------------------------------------|
| Borrower: | Sovereign Housing Association Limited |
| Issuer: | Sovereign Housing Capital Plc |
| Date of Valuation: | 31 October 2019 |
| | |

| | | | | | | | | Bedroom | Basis of | | |
|----------------------|--|-----------|---------------------|----------|--------------|------------------------|------------|---------|------------------|----------|----------|
| New ActiveH Asset ID | Address | County | Local Authority | Postcode | Title Number | Freehold or Leasehold? | Asset Type | Numbers | Valuation | EUV-SH | MV-T |
| 89324 | 17 New Street, Ringwood | Hampshire | New Forest | BH24 3AU | HP759105 | Freehold | House | 3 | EUV-SH | £83,395 | |
| 89325 | 19 New Street, Ringwood | Hampshire | New Forest | BH24 3AU | HP759105 | Freehold | House | 3 | EUV-SH | £83,381 | |
| 89326 | 15A New Street, Ringwood | Hampshire | New Forest | BH24 3AU | HP759105 | Freehold | House | 3 | EUV-SH | £83,383 | |
| 89327 | 17A New Street, Ringwood | Hampshire | New Forest | BH24 3AU | HP759105 | Freehold | House | 3 | EUV-SH | £82,984 | |
| 89337 | 152 Normanton Road, Oakridge, Basingstoke | Hampshire | Basingstoke & Deane | RG21 5QL | HP379957 | Freehold | House | 4 | EUV-SH | £70,200 | |
| 89338 | 184 Normanton Road, Oakridge, Basingstoke | Hampshire | Basingstoke & Deane | RG21 5QH | HP161909 | Freehold | House | 3 | EUV-SH | £67,300 | |
| 89387 | 55 Oak House, The Hollies, Mapledurwell | Hampshire | Basingstoke & Deane | RG24 7NJ | HP657496 | Freehold | Flat | 2 | MV-T | £78,878 | £126,635 |
| 89388 | 56 Oak House, The Hollies, Mapledurwell | Hampshire | Basingstoke & Deane | RG24 7NJ | HP657496 | Freehold | Flat | 2 | MV-T | £78,878 | £126,635 |
| 89389 | 57 Oak House, The Hollies, Mapledurwell | Hampshire | Basingstoke & Deane | RG24 7NJ | HP657496 | Freehold | Flat | 2 | MV-T | £78,878 | £126,635 |
| 89390 | 58 Oak House, The Hollies, Mapledurwell | Hampshire | Basingstoke & Deane | RG24 7NJ | HP657496 | Freehold | Flat | 2 | MV-T | £78,878 | £126,635 |
| 89391 | 59 Oak House, The Hollies, Mapledurwell | Hampshire | Basingstoke & Deane | RG24 7NJ | HP657496 | Freehold | Flat | 2 | MV-T | £78,878 | £126,635 |
| 89392 | 60 Oak House, The Hollies, Mapledurwell | | Basingstoke & Deane | RG24 7NJ | HP657496 | Freehold | Flat | 2 | MV-T | £78,878 | £126,635 |
| | | Hampshire | | | | | | 2 | | | £120,055 |
| 89393 | 7 Oaklands Avenue, | Hampshire | East Hampshire | P09 6BQ | SH36858 | Freehold | Flat | | EUV-SH | £74,500 | |
| 89394 | 8 Oaklands Avenue, | Hampshire | East Hampshire | PO9 6BQ | SH36858 | Freehold | House | 2 | EUV-SH | £94,100 | |
| 89396 | 12 Oaklands Avenue, | Hampshire | East Hampshire | PO9 6BQ | SH36858 | Freehold | House | 2 | EUV-SH | £107,005 | |
| 89397 | 15 Oaklands Avenue, | Hampshire | East Hampshire | P09 6BQ | SH36858 | Freehold | House | 3 | EUV-SH | £106,900 | |
| 89398 | 18 Oaklands Avenue, | Hampshire | East Hampshire | PO9 6BQ | SH36858 | Freehold | House | 3 | EUV-SH | £128,725 | |
| 89399 | 20 Oaklands Avenue, | Hampshire | East Hampshire | PO9 6BQ | SH36858 | Freehold | House | 3 | EUV-SH | £128,725 | |
| 89400 | 22 Oaklands Avenue, | Hampshire | East Hampshire | PO9 6BQ | SH36858 | Freehold | Flat | 1 | EUV-SH | £85,244 | |
| 89401 | 24 Oaklands Avenue, | Hampshire | East Hampshire | PO9 6BQ | SH36858 | Freehold | Flat | 1 | EUV-SH | £85,244 | |
| 89402 | 26 Oaklands Avenue, | Hampshire | East Hampshire | PO9 6BQ | SH36858 | Freehold | Flat | 1 | EUV-SH | £83,762 | |
| 89403 | 28 Oaklands Avenue, | Hampshire | East Hampshire | PO9 6BQ | SH36858 | Freehold | Flat | 1 | EUV-SH | £81,302 | |
| 89404 | 30 Oaklands Avenue, | Hampshire | East Hampshire | PO9 6BQ | SH36858 | Freehold | Flat | 1 | EUV-SH | £83,762 | |
| 89405 | 32 Oaklands Avenue, | Hampshire | East Hampshire | PO9 6BQ | SH36858 | Freehold | Flat | 1 | EUV-SH | £82,117 | |
| 89427 | 61 Ochil Close, Buckskin, Basingstoke | Hampshire | Basingstoke & Deane | RG22 5BY | HP340440 | Freehold | House | 3 | MV-T | £74,613 | £135,746 |
| 89437 | 1 October House, Old Down Close, Kempshott | Hampshire | Basingstoke & Deane | RG22 5LL | HP342758 | Freehold | Flat | 1 | MV-T | £49,308 | £74,755 |
| 89458 | 2 Old Acre Road, | Hampshire | East Hampshire | GU34 1NR | HP463334 | Freehold | House | 2 | MV-T | £124,676 | £160,330 |
| 89489 | 28 Overton Hill, Overton | Hampshire | Basingstoke & Deane | RG25 3PD | HP669999 | Freehold | House | 3 | EUV-SH | £87,327 | |
| 89490 | 31 Overton Hill, Overton | Hampshire | Basingstoke & Deane | RG25 3PD | HP669999 | Freehold | House | 2 | EUV-SH | £76,614 | |
| 89491 | 32 Overton Hill, Overton | Hampshire | Basingstoke & Deane | RG25 3PD | HP669999 | Freehold | House | 2 | EUV-SH | £76,614 | |
| 89492 | 33 Overton Hill, Overton | Hampshire | Basingstoke & Deane | RG25 3PD | HP669999 | Freehold | House | 2 | EUV-SH | £76,614 | |
| 89493 | 34 Overton Hill, Overton | Hampshire | Basingstoke & Deane | RG25 3PD | HP669999 | Freehold | House | 2 | EUV-SH | £76,614 | |
| 89494 | 39 Overton Hill, Overton | Hampshire | Basingstoke & Deane | RG25 3PD | HP669999 | Freehold | House | 2 | EUV-SH | £75,800 | |
| 89495 | 40 Overton Hill, Overton | Hampshire | Basingstoke & Deane | RG25 3PD | HP669999 | Freehold | House | 2 | EUV-SH | £91,000 | |
| 89497 | 42 Overton Hill, Overton | Hampshire | Basingstoke & Deane | RG25 3PD | HP669999 | Freehold | House | 3 | EUV-SH | £84,200 | |
| 89498 | 47 Overton Hill, Overton | Hampshire | Basingstoke & Deane | RG25 3PD | HP669999 | Freehold | House | 3 | EUV-SH | £87,301 | |
| 89499 | 48 Overton Hill, Overton | Hampshire | Basingstoke & Deane | RG25 3PD | HP669999 | Freehold | House | 2 | EUV-SH | £76,699 | |
| 89500 | 49 Overton Hill, Overton | Hampshire | Basingstoke & Deane | RG25 3PD | HP669999 | Freehold | House | 2 | EUV-SH | £76,614 | |
| 89501 | 50 Overton Hill, Overton | Hampshire | Basingstoke & Deane | RG25 3PD | HP669999 | Freehold | House | 2 | EUV-SH | £76,699 | |
| 89502 | 57 Overton Hill, Overton | Hampshire | Basingstoke & Deane | RG25 3PD | HP669999 | Freehold | House | 3 | EUV-SH | £87,301 | |
| 89503 | 89 Overton Hill, Overton, Basingstoke | Hampshire | Basingstoke & Deane | RG25 3PE | HP669999 | Freehold | Flat | 2 | EUV-SH | £68,856 | |
| 89504 | 90 Overton Hill, Overton, Basingstoke | Hampshire | Basingstoke & Deane | RG25 3PE | HP669999 | Freehold | Flat | 2 | EUV-SH | £68,857 | |
| 89505 | 91 Overton Hill, Overton, Basingstoke | Hampshire | Basingstoke & Deane | RG25 3PE | HP669999 | Freehold | Flat | 2 | EUV-SH | £68,857 | |
| 89506 | 92 Overton Hill, Overton, Basingstoke | | - | RG25 3PE | HP669999 | Freehold | Flat | 2 | EUV-SH | | |
| 89506 | | Hampshire | Basingstoke & Deane | | | | | 2 | EUV-SH EUV-SH | £68,856 | |
| | 93 Overton Hill, Overton, Basingstoke | Hampshire | Basingstoke & Deane | RG25 3PE | HP669999 | Freehold | Flat | - | | £53,084 | |
| 89508 | 94 Overton Hill, Overton, Basingstoke | Hampshire | Basingstoke & Deane | RG25 3PE | HP669999 | Freehold | Flat | 1 | EUV-SH | £53,084 | |
| 89509 | 95 Overton Hill, Overton, Basingstoke | Hampshire | Basingstoke & Deane | RG25 3PE | HP669999 | Freehold | Flat | 1 | EUV-SH | £53,084 | |
| 89510 | 96 Overton Hill, Overton, Basingstoke | Hampshire | Basingstoke & Deane | RG25 3PE | HP669999 | Freehold | Flat | 1 | EUV-SH | £53,084 | |
| 89511 | 97 Overton Hill, Overton, Basingstoke | Hampshire | Basingstoke & Deane | RG25 3PE | HP669999 | Freehold | Flat | 1 | EUV-SH | £53,084 | |
| 89512 | 98 Overton Hill, Overton, Basingstoke | Hampshire | Basingstoke & Deane | RG25 3PE | HP669999 | Freehold | Flat | 1 | EUV-SH | £53,084 | |
| 89513 | 99 Overton Hill, Overton, Basingstoke | Hampshire | Basingstoke & Deane | RG25 3PE | HP669999 | Freehold | Flat | 1 | EUV-SH | £53,084 | |
| 89514 | 100 Overton Hill, Overton, Basingstoke | Hampshire | Basingstoke & Deane | RG25 3PE | HP669999 | Freehold | Flat | 1 | EUV-SH | £53,084 | |
| 89519 | 6 Paddock End, Woolton Hill, | Berkshire | Basingstoke & Deane | RG20 9TJ | HP753819 | Freehold | House | 2 | MV-T | £111,173 | £161,553 |
| 89520 | 7 Paddock End, Woolton Hill, | Berkshire | Basingstoke & Deane | RG20 9TJ | HP753819 | Freehold | House | 2 | MV-T | £119,795 | £161,868 |
| 89521 | 8 Paddock End, Woolton Hill, | Berkshire | Basingstoke & Deane | RG20 9TJ | HP753819 | Freehold | House | 2 | EUV-SH | £121,900 | |
| 89522 | 9 Paddock End, Woolton Hill, | Berkshire | Basingstoke & Deane | RG20 9TJ | HP753819 | Freehold | House | 3 | EUV-SH | £109,700 | |
| 89523 | 10 Paddock End, Woolton Hill | Berkshire | Basingstoke & Deane | RG20 9TJ | HP753819 | Freehold | House | 3 | MV-T | £140,249 | £203,806 |
| 89524 | 11 Paddock End, Woolton Hill | Berkshire | Basingstoke & Deane | RG20 9TJ | HP753819 | Freehold | House | 3 | MV-T | £140,249 | £203,806 |
| | | | gettere er a dune | | | | | - | | | 0 |

| Valuer: | JLL |
|--------------------|---------------------------------------|
| Borrower: | Sovereign Housing Association Limited |
| Issuer: | Sovereign Housing Capital Plc |
| Date of Valuation: | 31 October 2019 |

| | | | | | | | | Bedroom | Basis of | | |
|----------------------|--|-----------|---------------------|----------|--------------|------------------------|------------|---------|-----------|----------|----------|
| New ActiveH Asset ID | Address | County | Local Authority | Postcode | Title Number | Freehold or Leasehold? | Asset Type | Numbers | Valuation | EUV-SH | MV-T |
| 89584 | 161 Paddock Road, South Ham, Basingstoke | Hampshire | Basingstoke & Deane | RG22 6QQ | HP601242 | Freehold | House | 2 | MV-T | £73,121 | £133,031 |
| 89717 | 10 Pavilion Gardens, | Hampshire | New Forest | SO45 1FE | HP703291 | Freehold | House | 3 | EUV-SH | £123,800 | |
| 89718 | 11 Pavilion Gardens, | Hampshire | New Forest | SO45 1FE | HP703323 | Freehold | House | 3 | EUV-SH | £123,800 | |
| 89719 | 12 Pavilion Gardens, | Hampshire | New Forest | SO45 1FE | HP703311 | Freehold | House | 3 | EUV-SH | £144,400 | |
| 89720 | 14 Pavilion Gardens, | Hampshire | New Forest | SO45 1FE | HP703305 | Freehold | House | 3 | EUV-SH | £123,800 | |
| 89721 | 15 Pavilion Gardens, | Hampshire | New Forest | SO45 1FE | HP703298 | Freehold | House | 3 | EUV-SH | £123,800 | |
| 89722 | 16 Pavilion Gardens, | Hampshire | New Forest | SO45 1FE | HP703326 | Freehold | House | 3 | EUV-SH | £123,800 | |
| 89723 | 17 Pavilion Gardens, | Hampshire | New Forest | SO45 1FE | HP703329 | Freehold | House | 3 | EUV-SH | £138,484 | |
| 89724 | 18 Pavilion Gardens, | Hampshire | New Forest | SO45 1FE | HP703333 | Freehold | House | 3 | EUV-SH | £123,800 | |
| 89725 | 19 Pavilion Gardens, | Hampshire | New Forest | SO45 1FE | HP703334 | Freehold | House | 3 | EUV-SH | £138,484 | |
| 89727 | 21 Pavilion Gardens, | Hampshire | New Forest | SO45 1FE | HP706508 | Freehold | House | 3 | EUV-SH | £138,484 | |
| 89728 | 22 Pavilion Gardens, | Hampshire | New Forest | SO45 1FE | HP706511 | Freehold | House | 3 | EUV-SH | £138,484 | |
| 89729 | 23 Pavilion Gardens, | Hampshire | New Forest | SO45 1FE | HP706515 | Freehold | House | 3 | Nil Value | | |
| 89730 | 24 Pavilion Gardens, | Hampshire | New Forest | SO45 1FE | HP706518 | Freehold | House | 3 | EUV-SH | £138,484 | |
| 89731 | 25 Pavilion Gardens, | Hampshire | New Forest | SO45 1FE | HP706520 | Freehold | House | 3 | EUV-SH | £89,092 | |
| 89732 | 26 Pavilion Gardens, | Hampshire | New Forest | SO45 1FE | HP706524 | Freehold | House | 3 | EUV-SH | £88,326 | |
| 89733 | 27 Pavilion Gardens, | Hampshire | New Forest | SO45 1FE | HP706527 | Freehold | House | 3 | EUV-SH | £89,219 | |
| 89734 | 28 Pavilion Gardens, | Hampshire | New Forest | SO45 1FE | HP706532 | Freehold | House | 3 | EUV-SH | £89,219 | |
| 89735 | 29 Pavilion Gardens, | Hampshire | New Forest | SO45 1FE | HP706533 | Freehold | House | 3 | EUV-SH | £88,326 | |
| 89736 | 30 Pavilion Gardens, | Hampshire | New Forest | SO45 1FE | HP706535 | Freehold | House | 3 | EUV-SH | £89,991 | |
| 89737 | 42 Pavilion Gardens, | Hampshire | New Forest | SO45 1FE | HP706722 | Freehold | House | 3 | EUV-SH | £123,800 | |
| 89738 | 43 Pavilion Gardens, | Hampshire | New Forest | SO45 1FE | HP706721 | Freehold | House | 1 | EUV-SH | £55,600 | |
| 89739 | Flat 2 Pavilion Gardens, | Hampshire | New Forest | SO45 1FE | HP703346 | Leasehold | Flat | 2 | EUV-SH | £65,500 | |
| 89740 | Flat 3 Pavilion Gardens, | Hampshire | New Forest | SO45 1FE | HP703346 | Leasehold | Flat | 2 | EUV-SH | £101,440 | |
| 89742 | Flat 6 Pavilion Gardens, | Hampshire | New Forest | SO45 1FE | HP703346 | Leasehold | Flat | 2 | EUV-SH | £97,051 | |
| 89791 | 6 Pennywell Gardens, Ashley | Hampshire | New Forest | BH25 5YB | HP407545 | Leasehold | Flat | 2 | MV-T | £91,669 | £147,171 |
| 89814 | 34 Pentons Close, Holybourne | Hampshire | East Hampshire | GU34 4BE | SH32767 | Freehold | House | 2 | EUV-SH | £106,400 | |
| 89815 | 35 Pentons Close, Holybourne | Hampshire | East Hampshire | GU34 4BE | SH32767 | Freehold | House | 3 | MV-T | £85,661 | £157,467 |
| 89816 | 36 Pentons Close, Holybourne | Hampshire | East Hampshire | GU34 4BE | SH32767 | Freehold | House | 3 | MV-T | £85,661 | £157,467 |
| 89817 | 37 Pentons Close, Holybourne | Hampshire | East Hampshire | GU34 4BE | SH32767 | Freehold | House | 2 | EUV-SH | £106,800 | |
| 89867 | 100 Peveral Way, South Ham, Basingstoke | Hampshire | Basingstoke & Deane | RG22 6QN | HP346079 | Freehold | House | 2 | MV-T | £73,121 | £133,031 |
| 89919 | 85 Pinkerton Road, South Ham, Basingstoke | Hampshire | Basingstoke & Deane | RG22 6RN | HP340149 | Freehold | House | 3 | MV-T | £79,028 | £143,779 |
| 89934 | 122 Pinkerton Road, South Ham, Basingstoke | Hampshire | Basingstoke & Deane | RG22 6RN | HP618047 | Freehold | House | 3 | MV-T | £79,028 | £143,779 |
| 90023 | 30 Portsmouth Crescent, South Ham, Basingstoke | Hampshire | Basingstoke & Deane | RG22 6HJ | HP473871 | Freehold | House | 2 | MV-T | £69,628 | £126,675 |
| 90173 | 56 Queensway, | Surrey | Waverley | GU6 7JH | SY535437 | Freehold | House | 3 | EUV-SH | £98,100 | |
| 90202 | 3 Quilter Road, Brighton Hill, Basingstoke | Hampshire | Basingstoke & Deane | RG22 4HB | HP335414 | Freehold | House | 3 | MV-T | £79,028 | £143,779 |
| 90306 | 283 Quilter Road, Brighton Hill, Basingstoke | Hampshire | Basingstoke & Deane | RG22 4HF | HP352533 | Freehold | House | 3 | MV-T | £78,755 | £143,281 |
| 90307 | 285 Quilter Road, Brighton Hill, Basingstoke | Hampshire | Basingstoke & Deane | RG22 4HB | HP335773 | Freehold | House | 3 | MV-T | £79,028 | £143,779 |
| 90320 | 343 Quilter Road, Brighton Hill, Basingstoke | Hampshire | Basingstoke & Deane | RG22 4HG | HP496233 | Freehold | House | 3 | MV-T | £79,028 | £143,779 |
| 90328 | 389 Quilter Road, Brighton Hill, Basingstoke | Hampshire | Basingstoke & Deane | RG22 4HB | HP511512 | Freehold | House | 3 | MV-T | £79,028 | £143,779 |
| 90457 | 58 Rossini Close, Brighton Hill, Basingstoke | Hampshire | Basingstoke & Deane | RG22 4JB | HP328997 | Freehold | House | 3 | EUV-SH | £64,800 | |
| 90477 | 19 Rowner Crescent, Sherfield On Loddon, Hook | Hampshire | Basingstoke & Deane | RG27 OSR | HP708090 | Freehold | House | 3 | EUV-SH | £90,440 | |
| 90482 | 31 Royal Drive,Bordon | Hampshire | East Hampshire | GU35 0QF | SH15261 | Freehold | House | 2 | EUV-SH | £75,914 | |
| 90483 | 32 Royal Drive,Bordon | Hampshire | East Hampshire | GU35 0QF | SH15261 | Freehold | House | 2 | EUV-SH | £75,920 | |
| 90484 | 33 Royal Drive,Bordon | Hampshire | East Hampshire | GU35 0QF | SH15261 | Freehold | House | 2 | EUV-SH | £75,920 | |
| 90485 | 34 Royal Drive, | Hampshire | East Hampshire | GU35 0QF | SH15261 | Freehold | House | 2 | EUV-SH | £75,914 | |
| 90486 | 35 Royal Drive,Bordon | Hampshire | East Hampshire | GU35 0QF | SH15261 | Freehold | House | 2 | EUV-SH | £75,914 | |
| 90487 | 65 Royal Drive,Bordon | Hampshire | East Hampshire | GU35 0QF | SH15261 | Freehold | Flat | 2 | EUV-SH | £107,172 | |
| 90488 | 66 Royal Drive,Bordon | Hampshire | East Hampshire | GU35 0QF | SH15261 | Freehold | Flat | 2 | EUV-SH | £103,502 | |
| 90489 | 67 Royal Drive,Bordon | Hampshire | East Hampshire | GU35 0QF | SH15261 | Freehold | Flat | 2 | EUV-SH | £103,502 | |
| 90490 | 68 Royal Drive,Bordon | Hampshire | East Hampshire | GU35 0QF | SH15261 | Freehold | Flat | 2 | EUV-SH | £56,800 | |
| 90491 | 69 Royal Drive,Bordon | Hampshire | East Hampshire | GU35 0QF | SH15261 | Freehold | Flat | 2 | EUV-SH | £48,200 | |
| 90492 | 70 Royal Drive,Bordon | Hampshire | East Hampshire | GU35 0QF | SH15261 | Freehold | Flat | 2 | EUV-SH | £101,445 | |
| 90493 | 71 Royal Drive,Bordon | Hampshire | East Hampshire | GU35 0QF | SH15261 | Freehold | Flat | 2 | EUV-SH | £66,600 | |
| 90494 | 72 Royal Drive,Bordon | Hampshire | East Hampshire | GU35 0QF | SH15261 | Freehold | Flat | 2 | EUV-SH | £63,200 | |
| 90495 | 73 Royal Drive,Bordon | Hampshire | East Hampshire | GU35 0QF | SH15261 | Freehold | Flat | 2 | EUV-SH | £107,172 | |
| 90496 | 74 Royal Drive,Bordon | Hampshire | East Hampshire | GU35 0QF | SH15261 | Freehold | Flat | 2 | EUV-SH | £104,793 | |
| 90497 | 75 Royal Drive,Bordon | Hampshire | East Hampshire | GU35 0QF | SH15261 | Freehold | Flat | 2 | EUV-SH | £106,895 | |

| Valuer: | JLL |
|--------------------|---------------------------------------|
| Borrower: | Sovereign Housing Association Limited |
| Issuer: | Sovereign Housing Capital Plc |
| Date of Valuation: | 31 October 2019 |

| Net Automic Market Advire Cooley Cooley Cooley Freedod Trendod Cooley ADV 0000 Prings Documents Freedod | | | | | | | | | Bedroom | Basis of | | |
|--|----------------------|--|-----------|---------------------|----------|--------------|------------------------|------------|---------|-----------|----------|----------|
| 989897 Kayo MasabadaPrice97 Kayo Masabada97 Kayo Masaba | New ActiveH Asset ID | Address | County | Local Authority | Postcode | Title Number | Freehold or Leasehold? | Asset Type | Numbers | Valuation | EUV-SH | MV-T |
| BED3Part 2.0 kunninger Stern, TrainsnephorNor Age 2001020-340Part 240Part 240Pa | 90498 | 76 Royal Drive,Bordon | Hampshire | East Hampshire | GU35 0QF | SH15261 | Freehold | Flat | 2 | Nil Value | | |
| Dial J. Durancigo Start, TarianBangalovNar JostavGlob LParbolicParbolicParbolicLM.F.LM.F. <td>90499</td> <td>77 Royal Drive,Bordon</td> <td>Hampshire</td> <td>East Hampshire</td> <td>GU35 0QF</td> <td>SH15261</td> <td>Freehold</td> <td>Flat</td> <td>1</td> <td>EUV-SH</td> <td>£60,100</td> <td></td> | 90499 | 77 Royal Drive,Bordon | Hampshire | East Hampshire | GU35 0QF | SH15261 | Freehold | Flat | 1 | EUV-SH | £60,100 | |
| SD31Pri2 2. Demoking South TurineHangkingNor FactorSD494.1Pri2MedFrankedFileIMorMorSD494.1Pri2MedFileIMorMorSD494.1Pri2MedFileIMorMorSD494.1Pri2MedFileIMorMorSD494.1Pri2MedFileIMorMorSD494.1Pri2MedFileIMorMorSD494.1Pri2MedPri2MedFileIMorMorSD494.1Pri2MedPri2MedFileIMorMorSD494.1Pri2MedPri2MedFileIMorMorSD494.1Pri2MedPri2MedFileIMorMorSD494.1Pri2MedPri2MedFileIMor </td <td>90530</td> <td>Flat 1, 20 Rumbridge Street, Totton</td> <td>Hampshire</td> <td>New Forest</td> <td>SO40 9LJ</td> <td>HP234616</td> <td>Freehold</td> <td>Flat</td> <td>1</td> <td>MV-T</td> <td>£51,164</td> <td>£82,142</td> | 90530 | Flat 1, 20 Rumbridge Street, Totton | Hampshire | New Forest | SO40 9LJ | HP234616 | Freehold | Flat | 1 | MV-T | £51,164 | £82,142 |
| B333Int.1 20 American Street. TealsHendpiteNormalG. 204.0(PE32)< | 90531 | Flat 2, 20 Rumbridge Street, Totton | | New Forest | SO40 9LJ | HP234616 | Freehold | Flat | 1 | MV-T | £51,164 | £82,142 |
| Bits /Inter /NormalNor | | | | New Forest | | HP234616 | | Flat | 1 | MV-T | | £82,142 |
| B355Init.5 Junkning-Spect. TakingHamphareNar JunkS00.91WP2M55FredodIntel1NATUS1.01(51.04)< | 90533 | Flat 4, 20 Rumbridge Street, Totton | Hampshire | New Forest | SO40 9LJ | HP234616 | Freehold | Flat | 1 | MV-T | £51,164 | £82,142 |
| B355Init.5 Junkning-Spect. TakingHamphareNar JunkS00.91WP2M55FredodIntel1NATUS1.01(51.04)< | 90534 | | | | | HP234616 | | Flat | 1 | MV-T | | |
| 9353Int. 2. Out. Marging Sterm, TattomHumphenNov Force50.90197.2404FreedoFile1N/V51.3.1682.3.2493553. and Dive, bundingMingolas1. Solas1. Sola | | | | | | | | | 1 | | | |
| IBMSParka (Summony Stand), Standard, Sta | | | | | | | | | 1 | | | |
| 15553 basel low, luming:1 maybe1 m | | | | | | | | | 1 | | | |
| 95553811 | | | | | | | | | | | | |
| 95554 hustl Dive, JunicingHungkingHungkingFurt Valley9551 000His P18755FurekingHungkingEU-38 <th< td=""><td></td><td></td><td></td><td>,</td><td></td><td></td><td></td><td></td><td></td><td></td><td></td><td></td></th<> | | | | , | | | | | | | | |
| 9555Alaxali or, During'sManghesTar ValleyS0130AH9375PredidNacasIU.V.964,949564Shaxali or, During'sNacas <td< td=""><td></td><td></td><td></td><td></td><td></td><td></td><td></td><td></td><td></td><td></td><td></td><td></td></td<> | | | | | | | | | | | | |
| 95805 kursil ive, DurkingFin. Valler, Kursil ive, DurkingFin. V | | | | | | | | | | | | |
| 96%9 | | | | | | | | | | | | |
| 9852981aud low, burbeigeNempireTet Villey503 0%982973PrecholNumber80.000.00080.0000.00080.0000.00080.00 | | | | , | | | | | - | | | |
| 95549 Read Dro, DunbridgeHampherHampherChr VillerSD31 (MPP3878PreholdDunglow2U.M.94C7.6529056410 Rusci Droe, DurbridgeHampherErd VillerSD31 (MPP3878PreholdBunglow2U.M.94C7.6529056410 Sauci Droe, DurbridgeHampherErd VillerSD31 (MPP3878PreholdBunglow2U.M.94C7.6529056410 Sauci Droe, DurbridgeHampherRubridgeGU.M.94PP3827PreholdHouse3U.M.94C7.852907542 Storent Vero, King Worth, WincheterHampherWincheterSD37U.P.6382PreholdHouse3U.M.94C8.87907543 Storent Vero, King Worth, WincheterHampherWincheterSD37U.P.6382PreholdHouse3U.M.94C8.87907544 Storent Vero, King Worth, WincheterHampherMincheterSD37U.P.6382PreholdHouse3U.M.94C8.87907545 Storent Vero, King Worth, WincheterHampherHampherSD37U.P.6382PreholdHouse3U.M.94C8.87907545 Storent Vero, King Worth, WincheterHampherHampherSD37U.P.6382PreholdHouse3U.M.94C8.87907545 Storent Vero, King Worth, WincheterHampherHampherSD37U.P.6382PreholdHouse3U.M.94U.M.94907645 Storent Vero, King Wor | | | | | | | | | | | | |
| 950494.mal hrin, hunning'HampherHampherChr ValleyS010 AA94.993%FreeholdMampher2U.V.34(7.82)950510 Ausdi Foxeni LbordonHamphireEast Hamphire0.015 0E511315FreeholdMoas3M/TC7.82115.13901612 Savier Casceni LbordonHampherMathematire0.015 0E511315FreeholdMoas3M/TC7.82115.13901712 Savier Casceni LbordonHampherMathematire0.014 MM122277FreeholdMoas3M/TC7.82112.44901713 Shorer Yene, Mary MincheterHampherMincheter503710HF03052FreeholdMoas3U.V.4U.S.93 <td< td=""><td></td><td></td><td></td><td></td><td></td><td></td><td></td><td></td><td></td><td></td><td></td><td></td></td<> | | | | | | | | | | | | |
| 95% 16 stanil Drive, Dunbright Hampiphe Text Marphi Stanil Criscent Bordon Hampiphe Ext Hampine Store Freehold House 3 HUX-R PERADO 90561 25 solid monocor Mon | | | | , | | | | 0 | | | | |
| 9950 2A sive Creater, Bordom Hamphire East Hamphire 00/3 0E S13315 Prechol House 3 MVT P.79.76 PL5.13 9074 25 solger most, Cave Hampahire Ruthmenhire 00/14 HP32217 Prechol Hause 3 MVT P.79.76 PL5.24 PL5.24 9074 3 Shoren Yuev, King Workherter Hampahire Wrichester 0.03.70 HP60303 Prechol Hause 3 PL7.44 PL5.24 PL5.24 </td <td></td> <td></td> <td></td> <td>,</td> <td></td> <td></td> <td></td> <td>0</td> <td></td> <td></td> <td></td> <td></td> | | | | , | | | | 0 | | | | |
| 9851Banker CreacendiarionHamphire Banker MuchanorGU35 0E91/281PrecisionPrecisionNumeNumeP15,213 | | · | | | | | | - | | | | |
| 9071421 synore View, Kings Worth, WinchestreHamphireRuthombireGU14 SMHP82827FreeholdHouse3M-VTF78,208H14,446907543 Stroner View, Kings Worth, WinchestreHamphireWinchestreS023 7JHF83082FreeholdHouse3LU-9468,077907564 Stroner View, Kings Worth, WinchestreHamphireWinchestreS023 7JHF83082FreeholdHouse3LU-9468,077907975 Stroner View, Kings Worth, WinchestreHamphireWinchestreS023 7JHF83082FreeholdHouse3LU-9468,077907985 Stroner View, Kings Worth, WinchestreHamphireWinchestreS03 7JHF83082FreeholdHouse3LU-9468,077907985 Stroner View, Kings Worth, WinchestreHamphireBasingtote A BaneS03 7JHF830764LeasholdBaneLU-94Kings907985 Stroner View, Kings Worth, MinchestreHamphireBasingtote A BaneS03 7JHF830764LeasholdBateLU-94KingsLU-94 | | | | | | | | | | | | |
| 9075 2 Stroner View, Kings Vorth, Winchester Hamphire Winchester S023 Hes0852 Freehold House S EUX-94 E08,970 90756 4 Stroner View, Kings Vorth, Winchester Hamphire Winchester S0237 He60852 Freehold House S EUX-94 E08,970 90756 5 Stroner View, Kings Vorth, Winchester Hamphire Winchester S0237 He60852 Freehold House S EUX-94 E08,970 90756 5 Stroner View, Kings Vorth, Winchester Hamphire Winchester S0237 He60852 Freehold House S EUX-94 E08,970 90260 1 Styline Fraz, Alecon Inic, Hamphire Balagitable & Deen RG17.81 He60874 Leasehold Fait O EUX-94 E67,700 91027 3 Styline Fraz, Alecon Inic, Hamphire Balagitable & Deen RG17.81 He60874 Leasehold Fait O EUX-94 E67,700 91038 5 Styline Fraz, Alecon Inic, Hamphire Balagitable & Deen | | | | | | | | | | | | |
| 977535 Index Iver, Kings Worth, WinchesterHamphireWinchester52.37.01Hé30852FreeholdHouse3UV.54(98.87)977555 Shoner Ver, Kings Worth, WinchesterHamphireWinchester52.37.01Hé50852FreeholdHouse3UV.54(98.97)977865 Shoner Ver, Kings Worth, WinchesterHamphireWinchester52.37.01Hé50852FreeholdHouse3UV.54(98.97)977885 Shoner Ver, Kings Worth, WinchesterHamphireWinchester52.37.01Hé50852FreeholdHouse3UV.54(98.97)970885 Shoner Ver, Kings Worth, WinchesterHamphireWinchester52.37.01Hé50852FreeholdHouse3UV.54(97.97)970885 Shoner Ver, Kings Worth, WinchesterHamphireBasingteke & BeaneK02.7.81Hé80764LesschildFait0UV.54(85.97)970825 Shyline Plaza, Alerccon Link,HamphireBasingteke & BeaneK02.7.81Hé80764LesschildFait0UV.54(85.90)970315 Shyline Plaza, Alerccon Link,HamphireBasingteke & BeaneK02.7.81Hé80764LesschildFait0UV.54(85.90)970315 Shyline Plaza, Alercon Link,HamphireBasingteke & BeaneK02.7.81Hé80764LesschildFait0UV.54(85.90)970315 Shyline Plaza, Alercon Link,HamphireBasingteke & BeaneK02.7.81Hé80764Lessc | | | | | | | | | | | | £142,446 |
| 9075915/more View, King Worth, WinchesterHamphireWinchester9232 //PresbadPresbadHouse3EUVSHP83879075755/more View, King Worth, WinchesterHamphireWinchester9233 //P630852FreeholdHouse3EUVSHP83879076975/more View, King Worth, WinchesterHamphireWinchester9237 //P630852FreeholdHouse3EUVSHP8387908085/more View, King Worth, WinchesterHamphireBasingtole & DoanP6207 //P680852PreeholdBunglow2EUVSHP63037902313/slyine Plaz, Aleccon Link,HamphireBasingtole & DoanP6217 //P680764LeaseholdFlat0EUVSHP63037912335/slyine Plaz, Aleccon Link,HamphireBasingtole & DoanR0217 //P680764LeaseholdFlat0EUVSHP63037912355/slyine Plaz, Aleccon Link,HamphireBasingtole & DoanR0217 //P680764LeaseholdFlat0EUVSHP53067912355/slyine Plaz, Aleccon Link,HamphireBasingtole & DoanR0217 //P680764LeaseholdFlat0EUVSHP63076913415 Syline Plaz, Aleccon Link,HamphireBasingtole & DoanR0217 //P680764LeaseholdFlat0EUVSHF63076913415 Syline Plaz, Aleccon Link,HamphireBasingtole & DoanR0217 //P680764LeaseholdFlat0EU | | | | | | | | | | | | |
| 9077895780mcr View, Kings Worthy, WinchesterHampshireWinchester5023 7UMP63052FreeholdHouse3EUX-91658879077865780mcr View, Kings Worthy, WinchesterHampshireWinchester5023 7UMP63052FreeholdHouse3EUX-91E83879078085780mcr View, Kings Worthy, WinchesterHampshireWinchester5023 7UMP63052FreeholdHouse3EUX-91E83879102085780mcr View, Kings Worthy, WinchesterHampshireBasingstole & BoanRC21 7RMP680764LasscholdFild0EUX-91E65709103225891mc Pitza, Alencon Link,HampshireBasingstole & BoanRC21 7RMP680764LasscholdFild0EUX-91E558009103255891mc Pitza, Alencon Link,HampshireBasingstole & BoanRC21 7RMP680764LasscholdFild2EUX-91E558009103415891mc Pitza, Alencon Link,HampshireBasingstole & BoanRC21 7RMP680764LasscholdFild2EUX-91E568009103415891mc Pitza, Alencon Link,HampshireBasingstole & BoanRC21 7RMP680764LasscholdFild2EUX-91E68,0009103415891mc Pitza, Alencon Link,HampshireBasingstole & BoanRC21 7RMP680764LasscholdFild2EUX-91E68,0009103415891mc Pitza, Alencon Link,HampshireBasingstole & BoanRC21 7RMP680764Lassc | | | | | | | | | | | | |
| 9079895700095700009570000957000095700009570000957000095700009570000957000095700009570000957000095700009570000957000095700009570000095700000957000000000957000000000000000000000000000000000000 | | | | | | | | | - | | | |
| 907997 Stroner View, Kings Worth, WincheterHangphireWinchesterS023 7/JHP63082FreeholdHouse3EV34E83485910806 Stroner View, Kings Worth, WincheterHangphireBasingtole & DenneR621 7/BLHP630754LeaseholdFilt0EUV34676333910902 Syline Plaza, Alerono Link,HamgphireBasingtole & DenneR621 7/BLHP680774LeaseholdFilt0EUV34676333910303 Syline Plaza, Alerono Link,HamgphireBasingtole & DenneR621 7/BLHP680774LeaseholdFilt0EUV34675902910315 Syline Plaza, Alerono Link,HamgphireBasingtole & DenneR621 7/BLHP680774LeaseholdFilt2EUV34658,0009103210 Syline Plaza, Alerono Link,HamgphireBasingtole & DenneR621 7/BLHP680774LeaseholdFilt2EUV34658,0009103410 Syline Plaza, Alerono Link,HamgphireBasingtole & DenneR621 7/BLHP680764LeaseholdFilt1EUV34658,0009103413 Syline Plaza, Alerono Link,HamgphireBasingtole & DenneR621 7/BLHP680764LeaseholdFilt1EUV34658,0009103413 Syline Plaza, Alerono Link,HamgphireBasingtole & DenneR621 7/BLHP680764LeaseholdFilt1EUV34658,0009103410 Syline Plaza, Alerono Link,HamgphireBasingtole & DenneR621 7/AL <t< td=""><td></td><td></td><td>'</td><td></td><td></td><td></td><td></td><td></td><td>-</td><td></td><td></td><td></td></t<> | | | ' | | | | | | - | | | |
| 98000987000* View, King's Worthy, WinchesterMinghybiterWinchester9522 7UWHR50764LeageNoldFiredIndBungalow2EUX95667,7009102625 Syline Plaza, Akeroon Link,HangphytiteBasingtoke & DeaneRG2 7RWHR50764LeaseNoldFilt0EUX9567,5029103035 Syline Plaza, Akeroon Link,HangphytiteBasingtoke & DeaneRG2 7RWHR50764LeaseNoldFilt0EUX9567,5029103165 Syline Plaza, Akeroon Link,HangphytiteBasingtoke & DeaneRG2 7RWHR50764LeaseNoldFilt1EUX9565,6009103465 Syline Plaza, Akeroon Link,HangphytiteBasingtoke & DeaneRG2 7RWHR50764LeaseNoldFilt1EUX95665,8009103710 Syline Plaza, Akeroon Link,HangphytiteBasingtoke & DeaneRG2 7RWHR50764LeaseNoldFilt1EUX95665,8009103413 Syline Plaza, Akeroon Link,HangphytiteBasingtoke & DeaneRG2 7RWHR50764LeaseNoldFilt1EUX95665,7009104114 Syline Plaza, Akeroon Link,HangphytiteBasingtoke & DeaneRG2 7RWHR50764LeaseNoldFilt1EUX95665,7009104410 Syline Plaza, Akeroon Link,HangphytiteBasingtoke & DeaneRG2 7RWH850764LeaseNoldFilt1EUX95675,7309104410 Syline Plaza, Akeroon Link,HangphytiteBasingtoke & DeaneR | | | | | | | | | - | | | |
| 91030 1 Styline Plaza, Alencon Link, Hampshre Basingstoke & Deane RG21 7R. HP680764 Leachhold Fat 2 EUV-SH E77.00 91030 3 Styline Plaza, Alencon Link, Hampshre Basingstoke & Deane RG21 7R. HP680764 Leachhold Hat 0 EUV-SH E75.00 91032 5 Styline Plaza, Alencon Link, Hampshre Basingstoke & Deane RG21 7R. HP680764 Leachhold Hat 0 EUV-SH E75.00 91034 5 Styline Plaza, Alencon Link, Hampshre Basingstoke & Deane RG21 7R. HP680764 Leachhold Hat 2 EUV-SH E55.00 91034 15 Styline Plaza, Alencon Link, Hampshre Basingstoke & Deane RG21 7R. HP680764 Leasehold Hat 1 EUV-SH E55.00 91034 15 Styline Plaza, Alencon Link, Hampshre Basingstoke & Deane RG21 7R. HP680764 Leasehold Hat 1 EUV-SH E55.00 91044 16 Styline Plaza, Alencon Link, Hampshre Bas | | 7 Shroner View, Kings Worthy, Winchester | Hampshire | Winchester | | | | | | | | |
| 910902 Skyline Plaza, Alencon Link,HamgshireBasingtoke DonenR021 7R.HP680764LeaseholdFlat0EUX-SHE69339910303 Skyline Plaza, Alencon Link,HamgshireBasingtoke DonenR021 7R.HP680764LeaseholdFlat0EUX-SH67502910335 Skyline Plaza, Alencon Link,HamgshireBasingtoke DonenR021 7R.HP680764LeaseholdFlat1EUX-SH656,9009103415 Skyline Plaza, Alencon Link,HamgshireBasingtoke DonenR021 7R.HP680764LeaseholdFlat2EUX-SH656,9009103415 Skyline Plaza, Alencon Link,HamgshireBasingtoke DonenR021 7R.HP680764LeaseholdFlat2EUX-SH656,9009103415 Skyline Plaza, Alencon Link,HamgshireBasingtoke DonenR021 7R.HP680764LeaseholdFlat2EUX-SH656,9009104316 Skyline Plaza, Alencon Link,HamgshireBasingtoke DonenR021 7R.HP680764LeaseholdFlat2EUX-SH654,9009104415 Skyline Plaza, Alencon Link,HamgshireBasingtoke DonenR021 7R.HP680764LeaseholdFlat0EUX-SH654,9009104510 Skyline Plaza, Alencon Link,HamgshireBasingtoke DonenR021 7R.HP680764LeaseholdFlat0EUX-SH673,7209104610 Skyline Plaza, Alencon Link,HamgshireBasingtoke DonenR021 7R.HP680764< | | | Hampshire | | | | | | | | | |
| 913013 Shyline Plaza, Alencon Link,HamphireBasingstoke & DeanePG2 17 LHP60764LeaseholdFlat0LUV-SHP75,000913326 Skyline Plaza, Alencon Link,HampbireBasingstoke & DeaneRG2 17 LHP60764LeaseholdFlat2LUV-SHE55,000910347 Skyline Plaza, Alencon Link,HampbireBasingstoke & DeaneRG2 17 LHP60764LeaseholdFlat2LUV-SHE56,0009103710 Skyline Plaza, Alencon Link,HampbireBasingstoke & DeaneRG2 17 LHP60764LeaseholdFlat2LUV-SHE56,0009103813 Skyline Plaza, Alencon Link,HampbireBasingstoke & DeaneRG2 17 LHP60764LeaseholdFlat2LUV-SHE56,0009104113 Skyline Plaza, Alencon Link,HampbireBasingstoke & DeaneRG2 17 LHP60764LeaseholdFlat2LUV-SHE56,9009104410 Skyline Plaza, Alencon Link,HampbireBasingstoke & DeaneRG2 17 LHP60764LeaseholdFlat2LUV-SHE36,9009104410 Skyline Plaza, Alencon Link,HampbireBasingstoke & DeaneRG2 17 LHP60764LeaseholdFlat0LUV-SHE36,9009104410 Skyline Plaza, Alencon Link,HampbireBasingstoke & DeaneRG2 17 LHP60764LeaseholdFlat0LUV-SHE36,9009104510 Skyline Plaza, Alencon Link,HampbireBasingstoke & DeaneRG2 17 L | | 1 Skyline Plaza, Alencon Link, | Hampshire | Basingstoke & Deane | | | Leasehold | | | | | |
| 910325 Skyline Plaza, Alercon Link,HampshireBasingstoke & DeaneRG21 7R.HP807764LeaseholdFit0EUV-SHE55.000910337 Skyline Plaza, Alercon Link,HampshireBasingstoke & DeaneRG21 7R.HP807764LeaseholdFit1EUV-SHE55.0009103715 Skyline Plaza, Alercon Link,HampshireBasingstoke & DeaneRG21 7R.HP807764LeaseholdFit2EUV-SHE55.0009103811 Skyline Plaza, Alercon Link,HampshireBasingstoke & DeaneRG21 7R.HP807764LeaseholdFit2EUV-SHE55.0009104114 Skyline Plaza, Alercon Link,HampshireBasingstoke & DeaneRG21 7R.HP807764LeaseholdFit2EUV-SHE55.0009104315 Skyline Plaza, Alercon Link,HampshireBasingstoke & DeaneRG21 7A.HP807764LeaseholdFit0EUV-SHE73.6209104510 Skyline Plaza, Alercon Link,HampshireBasingstoke & DeaneRG21 7A.HP807764LeaseholdFit0EUV-SHE73.6209104710 Skyline Plaza, Alercon Link,HampshireBasingstoke & DeaneRG21 7A.HP80764LeaseholdFit0EUV-SHE73.6309104710 Skyline Plaza, Alercon Link,HampshireBasingstoke & DeaneRG21 7A.0HP80764LeaseholdFit0EUV-SHE73.6309104710 Skyline Plaza, Alercon Link,HampshireBasingstoke & DeaneRG21 7A | | 2 Skyline Plaza, Alencon Link, | Hampshire | Basingstoke & Deane | | | | | | | | |
| 910336 Skyline Plaza, Alencon Link,HampshireBasingtoke & DeaneRG21 7BLHP680764LeaseholdFlat2EUV-SH656,9009103410 Skyline Plaza, Alencon Link,HampshireBasingtoke & DeaneRG21 7BLHP680764LeaseholdFlat1EUV-SH656,8009103611 Skyline Plaza, Alencon Link,HampshireBasingtoke & DeaneRG21 7BLHP680764LeaseholdFlat1EUV-SH667,9009104114 Skyline Plaza, Alencon Link,HampshireBasingtoke & DeaneRG21 7BLHP680764LeaseholdFlat1EUV-SH667,9009104416 Skyline Plaza, Alencon Link,HampshireBasingtoke & DeaneRG21 7ACHP680764LeaseholdFlat1EUV-SH673,6299104410 Skyline Plaza, Alencon Link,HampshireBasingtoke & DeaneRG21 7ACHP680764LeaseholdFlat0EUV-SH673,62991046102 Skyline Plaza, Alencon Link,HampshireBasingtoke & DeaneRG21 7ACHP680764LeaseholdFlat0EUV-SH673,62991047103 Skyline Plaza, Alencon Link,HampshireBasingtoke & DeaneRG21 7ACHP680764LeaseholdFlat0EUV-SH673,62991048103 Skyline Plaza, Alencon Link,HampshireBasingtoke & DeaneRG21 7ACHP680764LeaseholdFlat0EUV-SH673,62991054105 Skyline Plaza, Alencon Link,HampshireBasingtoke & DeaneRG | 91030 | 3 Skyline Plaza, Alencon Link, | Hampshire | Basingstoke & Deane | RG21 7BL | HP680764 | Leasehold | Flat | 0 | EUV-SH | £76,902 | |
| 91347 Skyline Plaza, Alencon Link,HampshireBasingstoke & DeaneRG21 7BLHP680764LeaseholdFait1LUV-SH658,0009103811 Skyline Plaza, Alencon Link,HampshireBasingstoke & DeaneRG21 7BLHP680764LeaseholdFlat1LUV-SH665,0009104114 Skyline Plaza, Alencon Link,HampshireBasingstoke & DeaneRG21 7BLHP680764LeaseholdFlat2LUV-SH665,0009104315 Skyline Plaza, Alencon Link,HampshireBasingstoke & DeaneRG21 7BLHP680764LeaseholdFlat1LUV-SH640,00191044101 Skyline Plaza, Alencon Link,HampshireBasingstoke & DeaneRG21 7ACHP680764LeaseholdFlat0LUV-SH673,62291045103 Skyline Plaza, Alencon Link,HampshireBasingstoke & DeaneRG21 7ACHP680764LeaseholdFlat0LUV-SH675,63291046103 Skyline Plaza, Alencon Link,HampshireBasingstoke & DeaneRG21 7ACHP680764LeaseholdFlat0LUV-SH675,63291047104 Skyline Plaza, Alencon Link,HampshireBasingstoke & DeaneRG21 7ACHP680764LeaseholdFlat0LUV-SH675,63291048105 Skyline Plaza, Alencon Link,HampshireBasingstoke & DeaneRG21 7ACHP680764LeaseholdFlat0LUV-SH77,70591054105 Skyline Plaza, Alencon Link,HampshireBasingstoke & Deane< | 91032 | 5 Skyline Plaza, Alencon Link, | Hampshire | Basingstoke & Deane | RG21 7BL | HP680764 | Leasehold | Flat | 0 | EUV-SH | £37,900 | |
| 9103710 Skyline Plaza, Alencon Link,HampshireBasingstoke & DeaneRG21 7BLHP680764LeaseholdFlat2EUV-SH£68,8009103811 Skyline Plaza, Alencon Link,HampshireBasingstoke & DeaneRG21 7BLHP680764LeaseholdFlat1EUV-SH£61,5009104115 Skyline Plaza, Alencon Link,HampshireBasingstoke & DeaneRG21 7BLHP680764LeaseholdFlat1EUV-SH£04,7179104310 Skyline Plaza, Alencon Link,HampshireBasingstoke & DeaneRG21 7ACHP680764LeaseholdFlat1EUV-SH£73,62991045102 Skyline Plaza, Alencon Link,HampshireBasingstoke & DeaneRG21 7ACHP680764LeaseholdFlat0EUV-SH£73,62991046103 Skyline Plaza, Alencon Link,HampshireBasingstoke & DeaneRG21 7ACHP680764LeaseholdFlat0EUV-SH£73,62991047104 Skyline Plaza, Alencon Link,HampshireBasingstoke & DeaneRG21 7ACHP680764LeaseholdFlat0EUV-SH£75,53891049105 Skyline Plaza, Alencon Link,HampshireBasingstoke & DeaneRG21 7ACHP680764LeaseholdFlat0EUV-SH£75,26691051105 Skyline Plaza, Alencon Link,HampshireBasingstoke & DeaneRG21 7ACHP680764LeaseholdFlat0EUV-SH£71,93391054105 Skyline Plaza, Alencon Link,HampshireBasingstoke & Dea | 91033 | 6 Skyline Plaza, Alencon Link, | Hampshire | Basingstoke & Deane | RG21 7BL | HP680764 | Leasehold | Flat | 2 | EUV-SH | £56,900 | |
| 9103811 Skyline Plaza, Alencon Link,HampshireBasingstoke & DeaneRG21 7BLHP680764LeaseholdFlat1EUV-SHÉ61,5009104114 Skyline Plaza, Alencon Link,HampshireBasingstoke & DeaneRG21 7BLHP680764LeaseholdFlat2EUV-SHÉ69,7009104310 Skyline Plaza, Alencon Link,HampshireBasingstoke & DeaneRG21 7ACHP680764LeaseholdFlat1EUV-SHÉ94,9009104510 Skyline Plaza, Alencon Link,HampshireBasingstoke & DeaneRG21 7ACHP680764LeaseholdFlat0EUV-SHÉ73,62391046103 Skyline Plaza, Alencon Link,HampshireBasingstoke & DeaneRG21 7ACHP680764LeaseholdFlat0EUV-SH€78,53891047104 Skyline Plaza, Alencon Link,HampshireBasingstoke & DeaneRG21 7ACHP680764LeaseholdFlat0EUV-SH€78,53891048105 Skyline Plaza, Alencon Link,HampshireBasingstoke & DeaneRG21 7ACHP680764LeaseholdFlat0EUV-SH€78,53891049106 Skyline Plaza, Alencon Link,HampshireBasingstoke & DeaneRG21 7ACHP680764LeaseholdFlat0EUV-SH€78,53891051105 Skyline Plaza, Alencon Link,HampshireBasingstoke & DeaneRG21 7ACHP680764LeaseholdFlat0EUV-SH€78,53891052105 Skyline Plaza, Alencon Link,HampshireBasingstoke & Dea | 91034 | 7 Skyline Plaza, Alencon Link, | Hampshire | Basingstoke & Deane | RG21 7BL | HP680764 | Leasehold | Flat | 1 | EUV-SH | £58,400 | |
| 9104114 Skyline Plaza, Alencon Link,HampshireBasingstoke & DeaneRG21 7BLHP680764LeaseholdFlat2EUV-SH£69,7009104316 Skyline Plaza, Alencon Link,HampshireBasingstoke & DeaneRG21 7RLHP680764LeaseholdFlat1EUV-SH£104,71791044102 Skyline Plaza, Alencon Link,HampshireBasingstoke & DeaneRG21 7AQHP680764LeaseholdFlat0EUV-SH£73,62991045102 Skyline Plaza, Alencon Link,HampshireBasingstoke & DeaneRG21 7AQHP680764LeaseholdFlat0EUV-SH£78,53891047103 Skyline Plaza, Alencon Link,HampshireBasingstoke & DeaneRG21 7AQHP680764LeaseholdFlat0EUV-SH£78,53891048105 Skyline Plaza, Alencon Link,HampshireBasingstoke & DeaneRG21 7AQHP680764LeaseholdFlat0EUV-SH£78,53891049105 Skyline Plaza, Alencon Link,HampshireBasingstoke & DeaneRG21 7AQHP680764LeaseholdFlat0EUV-SH£78,53891051109 Skyline Plaza, Alencon Link,HampshireBasingstoke & DeaneRG21 7AQHP680764LeaseholdFlat0EUV-SH£78,53891052109 Skyline Plaza, Alencon Link,HampshireBasingstoke & DeaneRG21 7AQHP680764LeaseholdFlat0EUV-SH£78,53691053113 Skyline Plaza, Alencon Link,HampshireBasingstoke & | 91037 | 10 Skyline Plaza, Alencon Link, | Hampshire | Basingstoke & Deane | RG21 7BL | HP680764 | Leasehold | Flat | 2 | EUV-SH | £68,800 | |
| 9104316 Skyline Plaza, Alencon Link,HampshireBasingstoke & DeaneRG21 7RLHP680764LeaseholdFlat1EUV-SHF104,71791044101 Skyline Plaza, Alencon Link,HampshireBasingstoke & DeaneRG21 7AQHP680764LeaseholdFlat1EUV-SHF73,G2991045103 Skyline Plaza, Alencon Link,HampshireBasingstoke & DeaneRG21 7AQHP680764LeaseholdFlat0EUV-SHF73,G2991046103 Skyline Plaza, Alencon Link,HampshireBasingstoke & DeaneRG21 7AQHP680764LeaseholdFlat0EUV-SHF78,53891047104 Skyline Plaza, Alencon Link,HampshireBasingstoke & DeaneRG21 7AQHP680764LeaseholdFlat0EUV-SHF78,53891049106 Skyline Plaza, Alencon Link,HampshireBasingstoke & DeaneRG21 7AQHP680764LeaseholdFlat0EUV-SHF77,70091051108 Skyline Plaza, Alencon Link,HampshireBasingstoke & DeaneRG21 7AQHP680764LeaseholdFlat0EUV-SHF71,99391053110 Skyline Plaza, Alencon Link,HampshireBasingstoke & DeaneRG21 7AQHP680764LeaseholdFlat0EUV-SHF71,99391054111 Skyline Plaza, Alencon Link,HampshireBasingstoke & DeaneRG21 7AQHP680764LeaseholdFlat0EUV-SHF71,69391055112 Skyline Plaza, Alencon Link,HampshireBasingstoke & | 91038 | 11 Skyline Plaza, Alencon Link, | Hampshire | Basingstoke & Deane | RG21 7BL | HP680764 | Leasehold | Flat | 1 | EUV-SH | £61,500 | |
| 91044101 Skyline Plaza, Alencon Link,Ham shireBasingstoke & DeaneRG21 7AQHP680764LeaseholdFlat1EUV-SHF94.90091045102 Skyline Plaza, Alencon Link,Ham pshireBasingstoke & DeaneRG21 7AQHP680764LeaseholdFlat0EUV-SHF73.62991046103 Skyline Plaza, Alencon Link,Ham pshireBasingstoke & DeaneRG21 7AQHP680764LeaseholdFlat0EUV-SHF73.62991047104 Skyline Plaza, Alencon Link,Ham pshireBasingstoke & DeaneRG21 7AQHP680764LeaseholdFlat0EUV-SHF73.62991048105 Skyline Plaza, Alencon Link,Ham pshireBasingstoke & DeaneRG21 7AQHP680764LeaseholdFlat0EUV-SHF73.50691049106 Skyline Plaza, Alencon Link,Ham pshireBasingstoke & DeaneRG21 7AQHP680764LeaseholdFlat0EUV-SHF73.50691052109 Skyline Plaza, Alencon Link,Ham pshireBasingstoke & DeaneRG21 7AQHP680764LeaseholdFlat0EUV-SHF73.50691053110 Skyline Plaza, Alencon Link,Ham pshireBasingstoke & DeaneRG21 7AQHP680764LeaseholdFlat0EUV-SHF73.50691054111 Skyline Plaza, Alencon Link,Ham pshireBasingstoke & DeaneRG21 7AQHP680764LeaseholdFlat0EUV-SHF73.69391055112 Skyline Plaza, Alencon Link,Ham pshireBasi | 91041 | 14 Skyline Plaza, Alencon Link, | Hampshire | Basingstoke & Deane | RG21 7BL | HP680764 | Leasehold | Flat | 2 | EUV-SH | £69,700 | |
| 91045102 Skyline Plaza, Alencon Link,HampshireBasingstoke & DeaneRG21 7AQHP680764LeaseholdFlat0EUV-SH£73,62991046103 Skyline Plaza, Alencon Link,HampshireBasingstoke & DeaneRG21 7AQHP680764LeaseholdFlat0EUV-SH£78,53891047104 Skyline Plaza, Alencon Link,HampshireBasingstoke & DeaneRG21 7AQHP680764LeaseholdFlat0EUV-SH£78,53891048105 Skyline Plaza, Alencon Link,HampshireBasingstoke & DeaneRG21 7AQHP680764LeaseholdFlat2EUV-SH£77,50691051106 Skyline Plaza, Alencon Link,HampshireBasingstoke & DeaneRG21 7AQHP680764LeaseholdFlat0EUV-SH£77,50691052109 Skyline Plaza, Alencon Link,HampshireBasingstoke & DeaneRG21 7AQHP680764LeaseholdFlat0EUV-SH£71,99391053110 Skyline Plaza, Alencon Link,HampshireBasingstoke & DeaneRG21 7AQHP680764LeaseholdFlat0EUV-SH£71,99391054111 Skyline Plaza, Alencon Link,HampshireBasingstoke & DeaneRG21 7AQHP680764LeaseholdFlat0EUV-SH£71,99391055112 Skyline Plaza, Alencon Link,HampshireBasingstoke & DeaneRG21 7AQHP680764LeaseholdFlat0EUV-SH£71,99391056113 Skyline Plaza, Alencon Link,HampshireBasingstoke & | 91043 | 16 Skyline Plaza, Alencon Link, | Hampshire | Basingstoke & Deane | RG21 7BL | HP680764 | Leasehold | Flat | 1 | EUV-SH | £104,717 | |
| 91046103 Skyline Plaza, Alencon Link,HampshireBasingstoke & DeaneRG21 7AQHP680764LeaseholdFlat0EUV-SH678,53891047104 Skyline Plaza, Alencon Link,HampshireBasingstoke & DeaneRG21 7AQHP680764LeaseholdFlat0EUV-SH678,53891048105 Skyline Plaza, Alencon Link,HampshireBasingstoke & DeaneRG21 7AQHP680764LeaseholdFlat2EUV-SH678,53891049106 Skyline Plaza, Alencon Link,HampshireBasingstoke & DeaneRG21 7AQHP680764LeaseholdFlat0EUV-SH675,26691051108 Skyline Plaza, Alencon Link,HampshireBasingstoke & DeaneRG21 7AQHP680764LeaseholdFlat0EUV-SH675,26691052109 Skyline Plaza, Alencon Link,HampshireBasingstoke & DeaneRG21 7AQHP680764LeaseholdFlat0EUV-SH673,63491054110 Skyline Plaza, Alencon Link,HampshireBasingstoke & DeaneRG21 7AQHP680764LeaseholdFlat0EUV-SH673,63491055112 Skyline Plaza, Alencon Link,HampshireBasingstoke & DeaneRG21 7AQHP680764LeaseholdFlat0EUV-SH673,63491055112 Skyline Plaza, Alencon Link,HampshireBasingstoke & DeaneRG21 7AQHP680764LeaseholdFlat0EUV-SH673,62991056112 Skyline Plaza, Alencon Link,HampshireBasingstoke & | 91044 | 101 Skyline Plaza, Alencon Link, | Hampshire | Basingstoke & Deane | RG21 7AQ | HP680764 | Leasehold | Flat | 1 | EUV-SH | £94,900 | |
| 91047104 Skyline Plaza, Alencon Link,HampshireBasingstoke & DeaneRG21 7AQHP680764LeaseholdFlat0EUV-SH£81,81091048105 Skyline Plaza, Alencon Link,HampshireBasingstoke & DeaneRG21 7AQHP680764LeaseholdFlat0EUV-SH£78,53891049106 Skyline Plaza, Alencon Link,HampshireBasingstoke & DeaneRG21 7AQHP680764LeaseholdFlat2EUV-SH£77,70091051108 Skyline Plaza, Alencon Link,HampshireBasingstoke & DeaneRG21 7AQHP680764LeaseholdFlat0EUV-SH£77,90391052109 Skyline Plaza, Alencon Link,HampshireBasingstoke & DeaneRG21 7AQHP680764LeaseholdFlat0EUV-SH£71,99391053110 Skyline Plaza, Alencon Link,HampshireBasingstoke & DeaneRG21 7AQHP680764LeaseholdFlat0EUV-SH£71,99391054111 Skyline Plaza, Alencon Link,HampshireBasingstoke & DeaneRG21 7AQHP680764LeaseholdFlat0EUV-SH£71,99391055112 Skyline Plaza, Alencon Link,HampshireBasingstoke & DeaneRG21 7AQHP680764LeaseholdFlat0EUV-SH£71,99391055112 Skyline Plaza, Alencon Link,HampshireBasingstoke & DeaneRG21 7AQHP680764LeaseholdFlat0EUV-SH£74,69391056113 Skyline Plaza, Alencon Link,HampshireBasingstoke & | 91045 | 102 Skyline Plaza, Alencon Link, | Hampshire | Basingstoke & Deane | RG21 7AQ | HP680764 | Leasehold | Flat | 0 | EUV-SH | £73,629 | |
| 91048105 Skyline Plaza, Alencon Link,HampshireBasingstoke & DeaneRG21 7AQHP680764LeaseholdFlat0EUV-SH£78,53891049106 Skyline Plaza, Alencon Link,HampshireBasingstoke & DeaneRG21 7AQHP680764LeaseholdFlat2EUV-SH£77,70091051108 Skyline Plaza, Alencon Link,HampshireBasingstoke & DeaneRG21 7AQHP680764LeaseholdFlat0EUV-SH£72,26691052109 Skyline Plaza, Alencon Link,HampshireBasingstoke & DeaneRG21 7AQHP680764LeaseholdFlat0EUV-SH£73,93391053110 Skyline Plaza, Alencon Link,HampshireBasingstoke & DeaneRG21 7AQHP680764LeaseholdFlat0EUV-SH£83,44791054111 Skyline Plaza, Alencon Link,HampshireBasingstoke & DeaneRG21 7AQHP680764LeaseholdFlat0EUV-SH£73,93391055112 Skyline Plaza, Alencon Link,HampshireBasingstoke & DeaneRG21 7AQHP680764LeaseholdFlat0EUV-SH£73,62991056113 Skyline Plaza, Alencon Link,HampshireBasingstoke & DeaneRG21 7AQHP680764LeaseholdFlat0EUV-SH£73,62991057114 Skyline Plaza, Alencon Link,HampshireBasingstoke & DeaneRG21 7AQHP680764LeaseholdFlat0EUV-SH£73,62991058115 Skyline Plaza, Alencon Link,HampshireBasingstoke & | 91046 | | | - | | HP680764 | | Flat | 0 | EUV-SH | | |
| 91048105 Skyline Plaza, Alencon Link,HampshireBasingstoke & DeaneRG21 7AQHP680764LeaseholdFlat0EUV-SH£78,53891049106 Skyline Plaza, Alencon Link,HampshireBasingstoke & DeaneRG21 7AQHP680764LeaseholdFlat2EUV-SH£77,0091051108 Skyline Plaza, Alencon Link,HampshireBasingstoke & DeaneRG21 7AQHP680764LeaseholdFlat0EUV-SH£77,20691052109 Skyline Plaza, Alencon Link,HampshireBasingstoke & DeaneRG21 7AQHP680764LeaseholdFlat0EUV-SH£73,93391053110 Skyline Plaza, Alencon Link,HampshireBasingstoke & DeaneRG21 7AQHP680764LeaseholdFlat0EUV-SH£83,44791054111 Skyline Plaza, Alencon Link,HampshireBasingstoke & DeaneRG21 7AQHP680764LeaseholdFlat0EUV-SH£73,93391055112 Skyline Plaza, Alencon Link,HampshireBasingstoke & DeaneRG21 7AQHP680764LeaseholdFlat0EUV-SH£73,62991057113 Skyline Plaza, Alencon Link,HampshireBasingstoke & DeaneRG21 7AQHP680764LeaseholdFlat0EUV-SH£73,62991057114 Skyline Plaza, Alencon Link,HampshireBasingstoke & DeaneRG21 7AQHP680764LeaseholdFlat0EUV-SH£73,62691058115 Skyline Plaza, Alencon Link,HampshireBasingstoke & | 91047 | 104 Skyline Plaza, Alencon Link, | Hampshire | Basingstoke & Deane | RG21 7AQ | HP680764 | Leasehold | Flat | 0 | EUV-SH | £81,810 | |
| 91049106 Skyline Plaza, Alencon Link,HampshireBasingstoke & DeaneRG21 7AQHP680764LeaseholdFlat2EUV-SH£77,70091051108 Skyline Plaza, Alencon Link,HampshireBasingstoke & DeaneRG21 7AQHP680764LeaseholdFlat0EUV-SH£75,26691052109 Skyline Plaza, Alencon Link,HampshireBasingstoke & DeaneRG21 7AQHP680764LeaseholdFlat0EUV-SH£71,99391053110 Skyline Plaza, Alencon Link,HampshireBasingstoke & DeaneRG21 7AQHP680764LeaseholdFlat0EUV-SH£83,44791054111 Skyline Plaza, Alencon Link,HampshireBasingstoke & DeaneRG21 7AQHP680764LeaseholdFlat0EUV-SH£71,99391055112 Skyline Plaza, Alencon Link,HampshireBasingstoke & DeaneRG21 7AQHP680764LeaseholdFlat1EUV-SH£10,53491056113 Skyline Plaza, Alencon Link,HampshireBasingstoke & DeaneRG21 7AQHP680764LeaseholdFlat0EUV-SH£73,62991057114 Skyline Plaza, Alencon Link,HampshireBasingstoke & DeaneRG21 7AQHP680764LeaseholdFlat0EUV-SH£73,62991058115 Skyline Plaza, Alencon Link,HampshireBasingstoke & DeaneRG21 7AQHP680764LeaseholdFlat0EUV-SH£75,26691059114 Skyline Plaza, Alencon Link,HampshireBasingstoke & | 91048 | | | - | RG21 7AQ | HP680764 | Leasehold | Flat | 0 | EUV-SH | | |
| 91051108 Skyline Plaza, Alencon Link,HampshireBasingstoke & DeaneR621 7AQHP680764LeaseholdFlat0EUV-SH£75,26691052109 Skyline Plaza, Alencon Link,HampshireBasingstoke & DeaneR621 7AQHP680764LeaseholdFlat0EUV-SH£71,93391053110 Skyline Plaza, Alencon Link,HampshireBasingstoke & DeaneR621 7AQHP680764LeaseholdFlat0EUV-SH£71,99391054111 Skyline Plaza, Alencon Link,HampshireBasingstoke & DeaneR621 7AQHP680764LeaseholdFlat0EUV-SH£71,99391055112 Skyline Plaza, Alencon Link,HampshireBasingstoke & DeaneR621 7AQHP680764LeaseholdFlat1EUV-SH£10,63491056113 Skyline Plaza, Alencon Link,HampshireBasingstoke & DeaneR621 7AQHP680764LeaseholdFlat0EUV-SH£73,62991057114 Skyline Plaza, Alencon Link,HampshireBasingstoke & DeaneR621 7AQHP680764LeaseholdFlat0EUV-SH£38,14091058115 Skyline Plaza, Alencon Link,HampshireBasingstoke & DeaneR621 7AQHP680764LeaseholdFlat0EUV-SH£38,16091059114 Skyline Plaza, Alencon Link,HampshireBasingstoke & DeaneR621 7AQHP680764LeaseholdFlat0EUV-SH£3,26691059115 Skyline Plaza, Alencon Link,HampshireBasingstoke & | | | | | | | | | | | | |
| 91052109 Skyline Plaza, Alencon Link,HampshireBasingstoke & DeaneRG21 7AQHP680764LeaseholdFlat0EUV-SH£71,99391053110 Skyline Plaza, Alencon Link,HampshireBasingstoke & DeaneRG21 7AQHP680764LeaseholdFlat0EUV-SH£83,44791054111 Skyline Plaza, Alencon Link,HampshireBasingstoke & DeaneRG21 7AQHP680764LeaseholdFlat0EUV-SH£71,99391055112 Skyline Plaza, Alencon Link,HampshireBasingstoke & DeaneRG21 7AQHP680764LeaseholdFlat0EUV-SH£71,99391056113 Skyline Plaza, Alencon Link,HampshireBasingstoke & DeaneRG21 7AQHP680764LeaseholdFlat0EUV-SH£73,62991057114 Skyline Plaza, Alencon Link,HampshireBasingstoke & DeaneRG21 7AQHP680764LeaseholdFlat0EUV-SH£75,26691058115 Skyline Plaza, Alencon Link,HampshireBasingstoke & DeaneRG21 7AQHP680764LeaseholdFlat0EUV-SH£75,26691059116 Skyline Plaza, Alencon Link,HampshireBasingstoke & DeaneRG21 7AQHP680764LeaseholdFlat0EUV-SH£75,26691059116 Skyline Plaza, Alencon Link,HampshireBasingstoke & DeaneRG21 7AQHP680764LeaseholdFlat0EUV-SH£75,26691059116 Skyline Plaza, Alencon Link,HampshireBasingstoke & | | | | | | | | | | | | |
| 91053110 Skyline Plaza, Alencon Link,HampshireBasingstoke & DeaneRG21 7AQHP680764LeaseholdFlat0EUV-SH£83,44791054111 Skyline Plaza, Alencon Link,HampshireBasingstoke & DeaneRG21 7AQHP680764LeaseholdFlat0EUV-SH£71,99391055112 Skyline Plaza, Alencon Link,HampshireBasingstoke & DeaneRG21 7AQHP680764LeaseholdFlat1EUV-SH£10,99391056113 Skyline Plaza, Alencon Link,HampshireBasingstoke & DeaneRG21 7AQHP680764LeaseholdFlat0EUV-SH£16,73,62991057114 Skyline Plaza, Alencon Link,HampshireBasingstoke & DeaneRG21 7AQHP680764LeaseholdFlat0EUV-SH£81,81091058115 Skyline Plaza, Alencon Link,HampshireBasingstoke & DeaneRG21 7AQHP680764LeaseholdFlat0EUV-SH£75,26691059116 Skyline Plaza, Alencon Link,HampshireBasingstoke & DeaneRG21 7AQHP680764LeaseholdFlat0EUV-SH£75,26691059117 Skyline Plaza, Alencon Link,HampshireBasingstoke & DeaneRG21 7AQHP680764LeaseholdFlat0EUV-SH£75,26691050117 Skyline Plaza, Alencon Link,HampshireBasingstoke & DeaneRG21 7AQHP680764LeaseholdFlat0EUV-SH£75,26691061118 Skyline Plaza, Alencon Link,HampshireBasingstok | | | | - | | | | | 0 | | | |
| 91054111 Skyline Plaza, Alencon Link,Ham shireBasingstoke & DeaneRG21 7AQHP680764LeaseholdFlat0EUV-SH£71,99391055112 Skyline Plaza, Alencon Link,Ham pshireBasingstoke & DeaneRG21 7AQHP680764LeaseholdFlat1EUV-SH£106,53491056113 Skyline Plaza, Alencon Link,Ham pshireBasingstoke & DeaneRG21 7AQHP680764LeaseholdFlat0EUV-SH£73,62991057114 Skyline Plaza, Alencon Link,Ham pshireBasingstoke & DeaneRG21 7AQHP680764LeaseholdFlat0EUV-SH£81,81091058115 Skyline Plaza, Alencon Link,Ham pshireBasingstoke & DeaneRG21 7AQHP680764LeaseholdFlat0EUV-SH£75,26691059116 Skyline Plaza, Alencon Link,Ham pshireBasingstoke & DeaneRG21 7AQHP680764LeaseholdFlat0EUV-SH£75,26691060117 Skyline Plaza, Alencon Link,Ham pshireBasingstoke & DeaneRG21 7AQHP680764LeaseholdFlat0EUV-SH£75,26691061118 Skyline Plaza, Alencon Link,Ham pshireBasingstoke & DeaneRG21 7AQHP680764LeaseholdFlat0EUV-SH£75,26691061117 Skyline Plaza, Alencon Link,Ham pshireBasingstoke & DeaneRG21 7AQHP680764LeaseholdFlat0EUV-SH£75,26691061118 Skyline Plaza, Alencon Link,Ham pshireBas | | | | - | | | | | 0 | | | |
| 91055112 Skyline Plaza, Alencon Link,HampshireBasingstoke & DeaneRG21 7AQHP680764LeaseholdFlat1EUV-SH£106,35491056113 Skyline Plaza, Alencon Link,HampshireBasingstoke & DeaneRG21 7AQHP680764LeaseholdFlat0EUV-SH£73,62991057114 Skyline Plaza, Alencon Link,HampshireBasingstoke & DeaneRG21 7AQHP680764LeaseholdFlat0EUV-SH£81,81091058115 Skyline Plaza, Alencon Link,HampshireBasingstoke & DeaneRG21 7AQHP680764LeaseholdFlat0EUV-SH£75,26691059116 Skyline Plaza, Alencon Link,HampshireBasingstoke & DeaneRG21 7AQHP680764LeaseholdFlat0EUV-SH£75,26691059117 Skyline Plaza, Alencon Link,HampshireBasingstoke & DeaneRG21 7AQHP680764LeaseholdFlat0EUV-SH£75,26691060117 Skyline Plaza, Alencon Link,HampshireBasingstoke & DeaneRG21 7AQHP680764LeaseholdFlat0EUV-SH£75,26691061118 Skyline Plaza, Alencon Link,HampshireBasingstoke & DeaneRG21 7AQHP680764LeaseholdFlat0EUV-SH£75,26691061117 Skyline Plaza, Alencon Link,HampshireBasingstoke & DeaneRG21 7AQHP680764LeaseholdFlat0EUV-SH£75,26691061118 Skyline Plaza, Alencon Link,HampshireBasingstoke | | | | 0 | | | | | - | | | |
| 91056113 Skyline Plaza, Alencon Link,HampshireBasingstoke & DeaneRG21 7AQHP680764LeaseholdFlat0EUV-SH£73,62991057114 Skyline Plaza, Alencon Link,HampshireBasingstoke & DeaneRG21 7AQHP680764LeaseholdFlat0EUV-SH£81,81091058115 Skyline Plaza, Alencon Link,HampshireBasingstoke & DeaneRG21 7AQHP680764LeaseholdFlat0EUV-SH£75,26691059116 Skyline Plaza, Alencon Link,HampshireBasingstoke & DeaneRG21 7AQHP680764LeaseholdFlat0EUV-SH£75,26691050117 Skyline Plaza, Alencon Link,HampshireBasingstoke & DeaneRG21 7AQHP680764LeaseholdFlat0EUV-SH£75,26691060117 Skyline Plaza, Alencon Link,HampshireBasingstoke & DeaneRG21 7AQHP680764LeaseholdFlat0EUV-SH£75,26691061118 Skyline Plaza, Alencon Link,HampshireBasingstoke & DeaneRG21 7AQHP680764LeaseholdFlat0EUV-SH£78,53891061118 Skyline Plaza, Alencon Link,HampshireBasingstoke & DeaneRG21 7AQHP680764LeaseholdFlat2EUV-SH£74,400 | | | | U U | | | | | - | | | |
| 91057114 Skyline Plaza, Alencon Link,HampshireBasingstoke & DeaneRG21 7AQHP680764LeaseholdFlat0EUV-SH£81,81091058115 Skyline Plaza, Alencon Link,HampshireBasingstoke & DeaneRG21 7AQHP680764LeaseholdFlat0EUV-SH£75,26691059116 Skyline Plaza, Alencon Link,HampshireBasingstoke & DeaneRG21 7AQHP680764LeaseholdFlat0EUV-SH£75,26691060117 Skyline Plaza, Alencon Link,HampshireBasingstoke & DeaneRG21 7AQHP680764LeaseholdFlat0EUV-SH£78,53891061118 Skyline Plaza, Alencon Link,HampshireBasingstoke & DeaneRG21 7AQHP680764LeaseholdFlat2EUV-SH£74,400 | | | | - | | | | | | | | |
| 91058115 Skyline Plaza, Alencon Link,HampshireBasingstoke & DeaneRG21 7AQHP680764LeaseholdFlat0EUV-SH£75,26691059116 Skyline Plaza, Alencon Link,HampshireBasingstoke & DeaneRG21 7AQHP680764LeaseholdFlat0EUV-SH£75,26691060117 Skyline Plaza, Alencon Link,HampshireBasingstoke & DeaneRG21 7AQHP680764LeaseholdFlat0EUV-SH£75,26691061118 Skyline Plaza, Alencon Link,HampshireBasingstoke & DeaneRG21 7AQHP680764LeaseholdFlat0EUV-SH£78,53891061118 Skyline Plaza, Alencon Link,HampshireBasingstoke & DeaneRG21 7AQHP680764LeaseholdFlat2EUV-SH£74,400 | | | | - | | | | | | | | |
| 91059 116 Skyline Plaza, Alencon Link, Hampshire Basingstoke & Deane RG21 7AQ HP680764 Leasehold Flat 0 EUV-SH £75,266 91060 117 Skyline Plaza, Alencon Link, Hampshire Basingstoke & Deane RG21 7AQ HP680764 Leasehold Flat 0 EUV-SH £75,266 91061 118 Skyline Plaza, Alencon Link, Hampshire Basingstoke & Deane RG21 7AQ HP680764 Leasehold Flat 0 EUV-SH £78,538 91061 118 Skyline Plaza, Alencon Link, Hampshire Basingstoke & Deane RG21 7AQ HP680764 Leasehold Flat 2 EUV-SH £74,400 | | | | • | | | | | - | | | |
| 91060 117 Skyline Plaza, Alencon Link, Hampshire Basingstoke & Deane RG21 7AQ HP680764 Leasehold Flat 0 EUV-SH £78,538 91061 118 Skyline Plaza, Alencon Link, Hampshire Basingstoke & Deane RG21 7AQ HP680764 Leasehold Flat 0 EUV-SH £74,400 | | | | • | | | | | | | | |
| 91061 118 Skyline Plaza, Alencon Link, Hampshire Basingstoke & Deane RG21 7AQ HP680764 Leasehold Flat 2 EUV-SH £74,400 | | | | | | | | | | | | |
| | | | | - | | | | | | | | |
| 91052 119 skyline Maza, Alencon Link, Hampshire Basingstoke & Deane KG21 /AQ HP680/64 Leasehold Flat 0 EUV-SH £78,538 | | | | - | | | | | - | | | |
| | 91062 | 119 Skyline Plaza, Alencon Link, | Hampshire | Basingstoke & Deane | RG21 /AQ | HP680764 | Leasehold | Flat | U | EUV-SH | £78,538 | |

| JLL |
|---------------------------------------|
| Sovereign Housing Association Limited |
| Sovereign Housing Capital Plc |
| 31 October 2019 |
| |

| | | | | | | | | Bedroom | Basis of | | |
|----------------------|----------------------------------|-----------|---------------------|----------|--------------|------------------------|------------|---------|-----------|----------|------|
| New ActiveH Asset ID | Address | County | Local Authority | Postcode | Title Number | Freehold or Leasehold? | Asset Type | Numbers | Valuation | EUV-SH | MV-T |
| 91063 | 120 Skyline Plaza, Alencon Link, | Hampshire | Basingstoke & Deane | RG21 7AQ | HP680764 | Leasehold | Flat | 0 | EUV-SH | £78,538 | |
| 91064 | 121 Skyline Plaza, Alencon Link, | Hampshire | Basingstoke & Deane | RG21 7AQ | HP680764 | Leasehold | Flat | 0 | EUV-SH | £81,810 | |
| 91065 | 122 Skyline Plaza, Alencon Link, | Hampshire | Basingstoke & Deane | RG21 7AQ | HP680764 | Leasehold | Flat | 0 | EUV-SH | £78,538 | |
| 91066 | 123 Skyline Plaza, Alencon Link, | Hampshire | Basingstoke & Deane | RG21 7AQ | HP680764 | Leasehold | Flat | 0 | EUV-SH | £81,810 | |
| 91067 | 124 Skyline Plaza, Alencon Link, | Hampshire | Basingstoke & Deane | RG21 7AQ | HP680764 | Leasehold | Flat | 0 | EUV-SH | £78,538 | |
| 91068 | 125 Skyline Plaza, Alencon Link, | Hampshire | Basingstoke & Deane | RG21 7AQ | HP680764 | Leasehold | Flat | 0 | EUV-SH | £78,538 | |
| 91070 | 127 Skyline Plaza, Alencon Link, | Hampshire | Basingstoke & Deane | RG21 7AQ | HP680764 | Leasehold | Flat | 1 | EUV-SH | £57,400 | |
| 91071 | 128 Skyline Plaza, Alencon Link, | Hampshire | Basingstoke & Deane | RG21 7AQ | HP680764 | Leasehold | Flat | 2 | EUV-SH | £60,200 | |
| 91074 | 131 Skyline Plaza, Alencon Link, | Hampshire | Basingstoke & Deane | RG21 7AQ | HP680764 | Leasehold | Flat | 2 | EUV-SH | £71,800 | |
| 91076 | 133 Skyline Plaza, Alencon Link, | Hampshire | Basingstoke & Deane | RG21 7AQ | HP680764 | Leasehold | Flat | 1 | EUV-SH | £108,173 | |
| 91077 | 134 Skyline Plaza, Alencon Link, | Hampshire | Basingstoke & Deane | RG21 7AQ | HP680764 | Leasehold | Flat | 1 | EUV-SH | £48,600 | |
| 91079 | 136 Skyline Plaza, Alencon Link, | Hampshire | Basingstoke & Deane | RG21 7AQ | HP680764 | Leasehold | Flat | 0 | EUV-SH | £29,100 | |
| 91080 | 137 Skyline Plaza, Alencon Link, | Hampshire | Basingstoke & Deane | RG21 7AQ | HP680764 | Leasehold | Flat | 0 | EUV-SH | £65,448 | |
| 91081 | 138 Skyline Plaza, Alencon Link, | Hampshire | Basingstoke & Deane | RG21 7AQ | HP680764 | Leasehold | Flat | 0 | EUV-SH | £76,902 | |
| 91082 | 139 Skyline Plaza, Alencon Link, | Hampshire | Basingstoke & Deane | RG21 7AQ | HP680764 | Leasehold | Flat | 0 | EUV-SH | £76,902 | |
| 91083 | 140 Skyline Plaza, Alencon Link, | Hampshire | Basingstoke & Deane | RG21 7AQ | HP680764 | Leasehold | Flat | 1 | EUV-SH | £104,717 | |
| 91084 | 141 Skyline Plaza, Alencon Link, | Hampshire | Basingstoke & Deane | RG21 7AQ | HP680764 | Leasehold | Flat | 0 | EUV-SH | £75,266 | |
| 91085 | 142 Skyline Plaza, Alencon Link, | Hampshire | Basingstoke & Deane | RG21 7AQ | HP680764 | Leasehold | Flat | 0 | EUV-SH | £83,447 | |
| 91086 | 143 Skyline Plaza, Alencon Link, | Hampshire | Basingstoke & Deane | RG21 7AQ | HP680764 | Leasehold | Flat | 0 | EUV-SH | £67,903 | |
| 91087 | 144 Skyline Plaza, Alencon Link, | Hampshire | Basingstoke & Deane | RG21 7AQ | HP680764 | Leasehold | Flat | 0 | EUV-SH | £71,993 | |
| 91088 | 145 Skyline Plaza, Alencon Link, | Hampshire | Basingstoke & Deane | RG21 7AQ | HP680764 | Leasehold | Flat | 2 | EUV-SH | £56,900 | |
| 91089 | 146 Skyline Plaza, Alencon Link, | Hampshire | Basingstoke & Deane | RG21 7AQ | HP680764 | Leasehold | Flat | 2 | EUV-SH | £58,900 | |
| 91090 | 201 Skyline Plaza, Alencon Link, | Hampshire | Basingstoke & Deane | RG21 7AQ | HP680764 | Leasehold | Flat | 1 | EUV-SH | £101,445 | |
| 91091 | 202 Skyline Plaza, Alencon Link, | Hampshire | Basingstoke & Deane | RG21 7AQ | HP680764 | Leasehold | Flat | 0 | EUV-SH | £78,538 | |
| 91092 | 203 Skyline Plaza, Alencon Link, | Hampshire | Basingstoke & Deane | RG21 7AQ | HP680764 | Leasehold | Flat | 0 | EUV-SH | £78,538 | |
| 91093 | 204 Skyline Plaza, Alencon Link, | Hampshire | Basingstoke & Deane | RG21 7AQ | HP680764 | Leasehold | Flat | 0 | EUV-SH | £75,266 | |
| 91094 | 205 Skyline Plaza, Alencon Link, | Hampshire | Basingstoke & Deane | RG21 7AQ | HP680764 | Leasehold | Flat | 0 | EUV-SH | £76,902 | |
| 91097 | 208 Skyline Plaza, Alencon Link, | Hampshire | Basingstoke & Deane | RG21 7AQ | HP680764 | Leasehold | Flat | 1 | EUV-SH | £83,090 | |
| 91098 | 209 Skyline Plaza, Alencon Link, | Hampshire | Basingstoke & Deane | RG21 7AQ | HP680764 | Leasehold | Flat | 0 | EUV-SH | £65,448 | |
| 91100 | 211 Skyline Plaza, Alencon Link, | Hampshire | Basingstoke & Deane | RG21 7AQ | HP680764 | Leasehold | Flat | 0 | EUV-SH | £76,902 | |
| 91101 | 212 Skyline Plaza, Alencon Link, | Hampshire | Basingstoke & Deane | RG21 7AQ | HP680764 | Leasehold | Flat | 1 | EUV-SH | £50,400 | |
| 91102 | 213 Skyline Plaza, Alencon Link, | Hampshire | Basingstoke & Deane | RG21 7AQ | HP680764 | Leasehold | Flat | 0 | EUV-SH | £71,993 | |
| 91103 | 214 Skyline Plaza, Alencon Link, | Hampshire | Basingstoke & Deane | RG21 7AQ | HP680764 | Leasehold | Flat | 0 | EUV-SH | £78,538 | |
| 91104 | 215 Skyline Plaza, Alencon Link, | Hampshire | Basingstoke & Deane | RG21 7AQ | HP680764 | Leasehold | Flat | 0 | EUV-SH | £78,538 | |
| 91105 | 216 Skyline Plaza, Alencon Link, | Hampshire | Basingstoke & Deane | RG21 7AQ | HP680764 | Leasehold | Flat | 0 | EUV-SH | £75,266 | |
| 91106 | 217 Skyline Plaza, Alencon Link, | Hampshire | Basingstoke & Deane | RG21 7AQ | HP680764 | Leasehold | Flat | 0 | EUV-SH | £76,902 | |
| 91107 | 218 Skyline Plaza, Alencon Link, | Hampshire | Basingstoke & Deane | RG21 7AQ | HP680764 | Leasehold | Flat | 0 | EUV-SH | £78,538 | |
| 91109 | 220 Skyline Plaza, Alencon Link, | Hampshire | Basingstoke & Deane | RG21 7AQ | HP680764 | Leasehold | Flat | 0 | EUV-SH | £28,800 | |
| 91110 | 221 Skyline Plaza, Alencon Link, | Hampshire | Basingstoke & Deane | RG21 7AQ | HP680764 | Leasehold | Flat | 0 | EUV-SH | £81,810 | |
| 91111 | 222 Skyline Plaza, Alencon Link, | Hampshire | Basingstoke & Deane | RG21 7AQ | HP680764 | Leasehold | Flat | 0 | EUV-SH | £78,538 | |
| 91112 | 223 Skyline Plaza, Alencon Link, | Hampshire | Basingstoke & Deane | RG21 7AQ | HP680764 | Leasehold | Flat | 0 | EUV-SH | £78,538 | |
| 91113 | 224 Skyline Plaza, Alencon Link, | Hampshire | Basingstoke & Deane | RG21 7AQ | HP680764 | Leasehold | Flat | 0 | EUV-SH | £78,538 | |
| 91114 | 225 Skyline Plaza, Alencon Link, | Hampshire | Basingstoke & Deane | RG21 7AQ | HP680764 | Leasehold | Flat | 0 | EUV-SH | £81,810 | |
| 91115 | 226 Skyline Plaza, Alencon Link, | Hampshire | Basingstoke & Deane | RG21 7AQ | HP680764 | Leasehold | Flat | 0 | EUV-SH | £78,538 | |
| 91117 | 228 Skyline Plaza, Alencon Link, | Hampshire | Basingstoke & Deane | RG21 7AQ | HP680764 | Leasehold | Flat | 1 | EUV-SH | £53,000 | |
| 91118 | 229 Skyline Plaza, Alencon Link, | Hampshire | Basingstoke & Deane | RG21 7AQ | HP680764 | Leasehold | Flat | 2 | EUV-SH | £71,800 | |
| 91120 | 231 Skyline Plaza, Alencon Link, | Hampshire | Basingstoke & Deane | RG21 7AQ | HP680764 | Leasehold | Flat | 1 | EUV-SH | £49,100 | |
| 91124 | 235 Skyline Plaza, Alencon Link, | Hampshire | Basingstoke & Deane | RG21 7AQ | HP680764 | Leasehold | Flat | 1 | EUV-SH | £104,717 | |
| 91125 | 236 Skyline Plaza, Alencon Link, | Hampshire | Basingstoke & Deane | RG21 7AQ | HP680764 | Leasehold | Flat | 1 | EUV-SH | £101,445 | |
| 91126 | 237 Skyline Plaza, Alencon Link, | Hampshire | Basingstoke & Deane | RG21 7AQ | HP680764 | Leasehold | Flat | 0 | EUV-SH | £41,000 | |
| 91128 | 239 Skyline Plaza, Alencon Link, | Hampshire | Basingstoke & Deane | RG21 7AQ | HP680764 | Leasehold | Flat | 0 | EUV-SH | £83,447 | |
| 91130 | 241 Skyline Plaza, Alencon Link, | Hampshire | Basingstoke & Deane | RG21 7AQ | HP680764 | Leasehold | Flat | 0 | EUV-SH | £81,810 | |
| 91131 | 242 Skyline Plaza, Alencon Link, | Hampshire | Basingstoke & Deane | RG21 7AQ | HP680764 | Leasehold | Flat | 0 | EUV-SH | £75,266 | |
| 91132 | 243 Skyline Plaza, Alencon Link, | Hampshire | Basingstoke & Deane | RG21 7AQ | HP680764 | Leasehold | Flat | 0 | EUV-SH | £76,902 | |
| 91135 | 246 Skyline Plaza, Alencon Link, | Hampshire | Basingstoke & Deane | RG21 7AQ | HP680764 | Leasehold | Flat | 2 | EUV-SH | £58,100 | |
| 91136 | 301 Skyline Plaza, Alencon Link, | Hampshire | Basingstoke & Deane | RG21 7AU | HP680764 | Leasehold | Flat | 1 | EUV-SH | £107,990 | |
| 91137 | 304 Skyline Plaza, Alencon Link, | Hampshire | Basingstoke & Deane | RG21 7AU | HP680764 | Leasehold | Flat | 0 | EUV-SH | £78,538 | |
| 91138 | 309 Skyline Plaza, Alencon Link, | Hampshire | Basingstoke & Deane | RG21 7AU | HP680764 | Leasehold | Flat | 1 | EUV-SH | £54,100 | |
| | | | | | | | | | | | |

| JLL |
|---------------------------------------|
| Sovereign Housing Association Limited |
| Sovereign Housing Capital Plc |
| 31 October 2019 |
| |

| 101101 Super Part, all controlsHengelineRengelineRel 72 NUHENGRONLandbridPart N0HENGRONHENGRON101412 Super Part, all controlsHengelineKannerK.D. XUHENGRONLandbridPart A1K.D. MUHENGRON101412 Super Part, all controlsHengelineKannerK.D. XUHENGRONLandbridFast A1K.D. MUHENGRON101412 Super Part, all controlsHengelineKannerK.D. XUHENGRONLandbridFast A1K.D. MUHENGRON101412 Super Part, all controlsHengelineKannerK.D. XUHENGRONLandbridFast A1K.D. MUHENGRON101512 Super Part, All controlsHengelineKanner KannerK.D. XUHENGRONLandbridK.D. MUK.D. MUK.D. MU101512 Super Part, All controlsHengelineKanner KannerK.D. XUHENGRONLandbridK.D. MUK.D. MUK.D. MU101512 Super Part, All contr | | | | | | | | | Bedroom | Basis of | | |
|--|----------------------|----------------------------------|-----------|---------------------|----------|--------------|------------------------|------------|---------|-----------|---------|----------|
| Bills <th< th=""><th>New ActiveH Asset ID</th><th>Address</th><th>County</th><th>Local Authority</th><th>Postcode</th><th>Title Number</th><th>Freehold or Leasehold?</th><th>Asset Type</th><th>Numbers</th><th>Valuation</th><th>EUV-SH</th><th>MV-T</th></th<> | New ActiveH Asset ID | Address | County | Local Authority | Postcode | Title Number | Freehold or Leasehold? | Asset Type | Numbers | Valuation | EUV-SH | MV-T |
| 91159 | 91139 | 310 Skyline Plaza, Alencon Link, | Hampshire | Basingstoke & Deane | RG21 7AU | HP680764 | Leasehold | Flat | 0 | EUV-SH | £67,903 | |
| B114B12 share bar, bar, bar, bar, bar, bar, bar, bar, | | | | | | | | | | | | |
| 91.44312 Sulva Bas, Autox Lub, Bargharo Bas, | 91143 | 321 Skyline Plaza, Alencon Link, | | | RG21 7AU | HP680764 | Leasehold | Flat | 1 | EUV-SH | £56,900 | |
| 91.44143 Synter Ra, Alexel Ma, Margare Margare M | | | | - | | | | | 2 | EUV-SH | | |
| 91.1492.5 display 22, display 24, displa | 91146 | | | - | RG21 7AU | HP680764 | | Flat | 1 | EUV-SH | | |
| B141B25 synther bax. Account inc.Hemphre Hangharts & Deve Hangharts & D | | | | - | | | | | 1 | | | |
| 9135313 Shaper Kar, Accord Inf.Hanghor ABanghor A | | | | - | | | | | | | | |
| Bits Bits give Pars, Ancon Ink, Humphr Base give S Pison Pars, Ancon Ink, Humphr Bits give Pars, Ancon Ink, Humphr <td></td> <td></td> <td></td> <td>0</td> <td></td> <td></td> <td></td> <td></td> <td></td> <td></td> <td>. , .</td> <td></td> | | | | 0 | | | | | | | . , . | |
| 913533 Super Ray, Alexon Link,HempelveBaing table & BoosPRE074LensholdFirst0UUU | | | | • | | | | | 1 | | | |
| 9135 9135 (9) 9136 (9) 9140 (9) <th< td=""><td></td><td></td><td></td><td></td><td></td><td></td><td></td><td></td><td></td><td></td><td></td><td></td></th<> | | | | | | | | | | | | |
| 9152407 Synike Pairs, Accord Ins,HangprineBangstake ShareRol7 XuHerbSTMLearnedicFit1LUX-96CUX-979153415 Synike Pairs, Accord Ins,Bangstake ShareROl7 XuHerbSTMLearnedicFit1LUX-96C55.009154425 Synike Pairs, Accord Ins,Bangstake ShareROl7 XuHerbSTMLearnedicFit1LUX-96C52.709155425 Synike Pairs, Accord Ins,Bangstake ShareROl7 XuHerbSTMLearnedicFit1LUX-96C52.709156425 Synike Pairs, Accord Ins,Bangstake ShareROl7 XuHerbSTMLearnedicFit1LUX-96C52.709157425 Synike Pairs, Accord Ins,Bangstake ShareROl7 XuHerbSTMLearnedicFit1LUX-96C52.709157425 Synike Pairs, Accord Ins,Bangstake ShareROl7 XuHerbSTMLearnedicFit1LUX-96C52.709157425 Synike Pairs, Accord Ins,Bangstake ShareROl7 XuHerbSTMHerbSTMLearnedicFit1LUX-96C52.709157425 Synike Pairs, Accord Ins,Bangstake ShareROl7 XuHerbSTMHerbSTMLearnedicFit1LUX-96C52.709157425 Synike Pairs, Accord Ins,Bangstake ShareROl7 XuHerbSTMHerbSTMLearnedicFit1LUX-96C52.709157425 Synike Pairs, Accord Ins,Bangstake ShareROl7 XuHerbSTM | | | | | | | | | | | | |
| 9115415 spine Pair, Alexan Inik,HangpineBaingubé BorneRoll 7, MUPRB07MLancholdFit1UU-96E53.7091134415 Spine Pair, Alexan Inik,HangpineBaingubé BorneRoll 7, MUPRB07MLancholdFit2UD-36E53.7091146415 Spine Pair, Alexan Inik,HangpineBaingtabé BorneRoll 7, MUPRB07MLancholdFit1UL-00E53.7091146415 Spine Pair, Alexan Inik,HangpineBaingtabé BorneRoll 7, MUPRB07MLancholdFit1UL-00E53.7091147515 Spine Pair, Alexan Inik,HangpineBaingtabé BorneRoll 7, MUPRB07MLancholdFit1UL-00E53.7091147515 Spine Pair, Alexan Inik,HangpineBaingtabé BorneRoll 7, MUPRB07MLancholdFit1UL-00E53.7091147525 Spine Pair, Alexan Inik,HangpineBaingtabé BorneRoll 7, MUPRB07MLancholdFit1UL-00UL-00UL-0091148525 Spine Pair, Alexan Inik,HangpineTat VIAP520.207PRB07MLancholdFit1UL-00UL-0 | | | | - | | | | | | | | |
| 911242.5 spine Pice, Alexon Iniv,Image be Image be Bargators & Dave Be Bargators & Dave Bo Bargators & Dave Bo Bargator | | | | | | | | | - | | | |
| 9116091.53 (a) Pitza, Alexano Lind,ImagabiasBalangatos & baces80.22 YaU19480764LeastholdFirst9.110.703Elityas91.16442 Salyner Pizza, Alexano Lind,ImagabiasBalangatos & baces80.21 YaU19480764LeastholdFirst110.703 | | | | • | | | | | | | | |
| 9116042.5 givine Flazz, Alexena Indi, 45.5 signification, 51.5 signification, Alexena Indi, 51.5 significati | | | | - | | | | | | | | |
| 91164453 synter haz, Advecort uik, 153 Synte | | | | | | | | | | | | |
| 91161 513 Synker Raz, Ankonz Ink, Hamphire Bain grobe Raz, Manno Ink, Hamphire Hamphire Hamphire Kar, Kar, Kar, Kar, Kar, Kar, Kar, Kar, | | | | - | | | | | | | | |
| 91171 525 Synler Pizz, Alecco Link, Hanghler Baingstoke & Daen R021 HP68074 Leasehol Filt 1 EU-94 65.500 91172 623 Synler Pizz, Alecco Link, Hanghler Baingstoke & Daen R021 Kesshold Filt 1 EU-94 65.73.00 91174 63 Synler Pizz, Alecco Link, Hanghler Baingstoke & Daen R021 Kesshold Filt 1 EU-94 65.73.00 91174 63 Synler Pizz, Alecco Link, Hanghler Baingstoke & Daen R021 Kesshold Filt 1 EU-94 65.73.00 91174 63 Synler Pizz, Alecco Link, Sing Sombarner Hanghler Tet Valley 5020 GV H42223 Freebid House 3 M-7 61.32.00 124.74.12.00 91194 505 Synler Dass, Ring Sombarne Hanghler Tet Valley 5020 GV H42223 Freebid House 3 M-7 61.32.00 124.74.12.00 91194 505 Synler Dass, Ring Sombarne Hanghler Tet Valley 5020 GV H42223 Freebid House 3 M-7 61.32.00 124.14.14.13.00 <td></td> <td></td> <td></td> <td></td> <td></td> <td></td> <td></td> <td></td> <td>-</td> <td></td> <td></td> <td></td> | | | | | | | | | - | | | |
| 9171 95 Symle Planz, Aleenon Ink, Hampehne Baingstole & Dense 80.1 7.40 HP680764 Leasehold Filt 1 EU/S 4 65.800 9172 624 Symle Plaza, Aleenon Ink, Humpehne Baingstole & Dense 80.2 7.7K HP680764 Leasehold Filt 2 EU/S 4 67.800 9118 3 Soymit Close, King Somborne Hampehne Tel Valle S0.200 fr/ HP42235 Freebald Filt 1 MVT E0.200 a E0.200 a 9118 3 Soymit Close, King Somborne Hampehne Tel Valle S0.200 fr/ HP42235 Freebald Hold 1 MVT E0.200 a E0.200 a 9119 Sogwit Close, King Somborne Hampehne Tel Valle S0.200 fr/ HP42325 Freebald House 3 MVT E0.200 a | | | | | | | | | - | | , | |
| 917595.3 min Pitz, Accord Luk, C 42 Sayine Pitz, Accord Luk, Pitz, Pitz, P | | | | - | | | | | | | | |
| 917562.5 spine fazz, Alexon Link, 62.5 spine | | | | | | | | | | | | |
| 9178 625 solue faza, Alexon Luís, Carso Sonome Hamphre Text Valley S020 F/Y He42823 Freebol Fit 1 UN-V 652,725 9138 3 Soputh Cose, King Somborne Hamphre Text Valley S020 F/Y HP428235 Freebol Fit 1 MV-V 652,725 C1024 9139 3 Soputh Cose, King Somborne Hamphre Text Valley S020 F/Y HP428235 Freebol House 3 MV-V C12,205 C14,244 9138 5 Soputh Cose, King Somborne Hamphre Text Valley S020 F/Y HP428235 Freebol House 3 MV-V C12,205 C14,244 H333 9138 S Soputh Cose, King Somborne Hamphre Text Valley S020 F/Y HP428235 Freebol House 3 MV-V C12,205 C14,244 H333 9139 Soputh Cose, King Somborne Hamphre Text Valley S0200 F/Y HP428235 Freebol House 3 MV-V C12,205 L14,244 L13,244 L | | | | 0 | | | | | - | | | |
| 91181 Soynth Cox, King SomborneHamgshireText ValleySO20 GirHP42225FreeholdFlat1M.VTE.2.79102.00911802 Soynth Cox, King SomborneHamgshireText ValleySO20 GirHP42225FreeholdHouse3M.VTE.2.79102.00911914 Soynth Cox, King SomborneHamgshireText ValleySO20 GirHP42225FreeholdHouse3M.VTE.2.79102.00911306 Soynth Cox, King SomborneHamgshireText ValleySO20 GirHP42225FreeholdHouse3M.VTE.2.42102.00911306 Soynth Cox, King SomborneHamgshireText ValleySO20 GirHP42225FreeholdHouse3M.VTE.2.42102.00911306 Soynth Cox, King SomborneHamgshireText ValleySO20 GirHP42225FreeholdHouse3M.VTE.2.42102.00911308 Soynth Cox, King SomborneHamgshireText ValleySO20 GirHP42225FreeholdHouse3M.VTE.2.42102.00911309 Soynth Cox, King SomborneHamgshireText ValleySO20 GirHP42225FreeholdHouse3M.VTE.2.42102.00912309 Soynth Cox, King SomborneHamgshireText ValleySO20 GirHP42225FreeholdHouse3M.VTE.2.42102.00912309 Soynth Cox, King SomborneHamgshireText ValleySO20 Gir | | | | | | | | | - | | | |
| 911909.3 Soyurih Cosx, King SomborneHampshireHampshireFree ValleySO20 GirPH24225FreeholdFat.1M.V.T.E62, 49C152, 59911303.5 Soyurih Cosx, King SomborneHampshireTet ValleySO20 GirPH242255FreeholdHouse3M.V.T.E32, 49C152, 5991132Sosyurih Cosx, King SomborneHampshireTet ValleySO20 GirPH242255FreeholdHouse3M.V.T.E32, 59C154, 5991134Sosyurih Cosx, King SomborneHampshireTet ValleySO20 GirPH222255FreeholdHouse3M.V.T.E32, 59C154, 5991134Sosyurih Cosx, King SomborneHampshireTet ValleySO20 GirPH22235FreeholdHouse3M.V.T.E32, 49C154, 5991205Sosyurih Cosx, King SomborneHampshireTet ValleySO20 GirPH22235FreeholdHouse3EUV-SE32, 4991204Sosyurih Cosx, King SomborneHampshireTet ValleySO20 GirPH22235FreeholdHouse3EUV-SE33, 4991205Sosyurih Cosx, King SomborneHampshireNew ForestB124 30PPH79305FreeholdHouse3EUV-SE33, 4991206Sosyurih Gaves, King XomborneHampshireNew ForestB124 30PPH79305FreeholdHouse3EUV-SE33, 4991207Sosyurih Gaves, King XomborneHampshireNew ForestB124 30P | | | | | | | | | - | | | C102 C77 |
| 911913 Sopwith Close, Kings SomborneHampphireText ValleySO20 & MMP4/223FreeholdHouse3MVE39,345E173,34911914 Sopwith Close, Kings SomborneHampphireText ValleySO20 & MHP4/2235FreeholdHouse3MVE121,957E123,957E | | | | | | | | | | | | |
| 91191 4 Sopwith Coze, Kngs Somborne Hamphire Tet Valley SO20 6/Y H492325 Freehold Houze 3 M-7 6124,00 6174,00 91193 6 Sopwith Coze, Kngs Somborne Hamphire Tet Valley SO20 6/Y H492325 Freehold Houze 3 M-7 6224,24 6153,3 91194 7 Sopwith Coze, Kngs Somborne Hamphire Tet Valley SO20 6/Y H492325 Freehold Houze 2 M-7 6724,44 6153,3 91196 9 Sopwith Coze, Kngs Somborne Hamphire Tet Valley SO20 6/Y H492325 Freehold Houze 3 LUV-SH 653,381 91202 2 Southfield Mews,Rngwood Hamphire New Forest B124 30P H795105 Freehold Houze 3 LUV-SH 653,381 - 91204 4 Southfield Mews,Rngwood Hamphire New Forest B124 30P H795105 Freehold Houze 3 LUV-SH 653,381 91204 4 Southfield Mews,Rngwood Hamphire New Forest B124 30P H795105 Freehold Houze 3 | | | | | | | | | | | | |
| 911935 Sporth Cloge, King SomborneHamphireTet Valley5020 6/VHP42233FreeholHouse3M-V1612,637616,64911345 Sporth Cloge, King SomborneHamphireTet Valley5020 6/VHP42233FreeholHouse2M-V1F7.758F1.414911358 Sporth Cloge, King SomborneHamphireTet Valley5020 6/VHP42233FreeholHouse3M-V1F2.84F1.414911369 Sporth Cloge, King SomborneHamphireTet Valley5020 6/VHP42233FreeholdHouse3M-V1F2.84F1.414912011 Southfield Mews, NagwoodHamphireNew ForestB1/24 3/PHP759105FreeholdHouse3UV-V8F2.83F1.414912033 Southfield Mews, NagwoodHamphireNew ForestB1/24 3/PHP759105FreeholdHouse3UV-V8F2.83F1.414912044 Southfield Mews, NagwoodHamphireNew ForestB1/24 3/PHP759105FreeholdHouse3UV-V8F2.83F1.414912055 Southfield Mews, NagwoodHamphireNew ForestB1/24 3/PHP759105FreeholdHouse3UV-V8E3.83F1.414912041 Southfield Mews, NagwoodHamphireNew ForestB1/24 3/PHP759105FreeholdHouse3UV-V8E3.83F1.414912051 Southfield Mews, NagwoodHamphireNew ForestB1/24 3/PHP759105< | | | | | | | | | | | | |
| 91134 5 sporth Core, King Somborne Hamphire Test Valley 500 K HP42233 Freehold House 2 M-V 67.32 61.33.2 91134 5 sporth Core, King Somborne Hamphire Test Valley 500 K HP42233 Freehold House 2 M-V 67.36 61.34.2 91136 9 sporth Core, King Somborne Hamphire Test Valley 500 K HP42233 Freehold House 3 LUX-SH 63.33.4 91202 2 subfield Mees, King wood Hamphire New Forest B144 20P HP759105 Freehold House 3 LUX-SH 63.33.8 - 91202 2 subfield Mees, King wood Hamphire New Forest B144 20P HP759105 Freehold House 3 LUX-SH 63.33.8 - 91204 4 Subfield Mees, King wood Hamphire New Forest B144 20P HP759105 Freehold House 3 LUX-SH 63.33.8 - 91204 6 Subfield Mees, King wood Hamphire New Forest B124 30P HP759105 Freehold House 3 </td <td></td> <td></td> <td></td> <td>,</td> <td></td> <td></td> <td></td> <td></td> <td>-</td> <td></td> <td></td> <td></td> | | | | , | | | | | - | | | |
| 11147 Sayuth Close, Kings SomborneHam, ghireTest ValleySO20 6/VHP42225FreeholdHouse2MV-T77.75511.1111169 South Close, Kings SomborneHam, ghireTest ValleySO20 6/VHP422255FreeholdHouse3EUV-S653.34111201 Southfield Mews, Kings SomborneHam, ghireNew ForestB124 2DHP753105FreeholdHouse3EUV-S653.34112022 Southfield Mews, Kings condHam, ghireNew ForestB124 2DHP753105FreeholdHouse3EUV-S653.341120244 Southfield Mews, Kings condHam, ghireNew ForestB124 2DHP753105FreeholdHouse3EUV-S653.34112025Southfield Mews, Kings condHam, ghireNew ForestB124 2DHP759105FreeholdHouse3EUV-S653.34112026Southfield Mews, Kings condHam, ghireNew ForestB124 2DHP759105FreeholdHouse3EUV-S853.341120279 Southfield Mews, Kings condHam, ghireNew ForestB124 2DHP759105FreeholdHouse3EUV-S853.341120288 Southfield Mews, Kings condHam, ghireNew ForestB124 2DHP759105FreeholdHouse3EUV-S853.341120209 Southfield Mews, Rings condHam, ghireNew ForestB124 2DHP759105FreeholdHouse3EUV-S853.341 | | | | , | | | | | | | | |
| 91196 9 Soywith Closk, King Somborne Hamphire Text Valley 9020 6/7 HP42223 Freehold House 2 M-VT 677,358 61414 91196 9 Soywith Closk, King Somborne Hamphire New Forest BH24 30P HP759105 Freehold House 3 EUV-SH 683,341 91202 2 Somthield Mess, Ringwood Hamphire New Forest BH24 30P HP759105 Freehold House 3 EUV-SH 683,381 91204 4 Somthield Mess, Ringwood Hamphire New Forest BH24 30P HP759105 Freehold House 3 EUV-SH 683,381 91205 5 Somthield Mess, Ringwood Hamphire New Forest BH24 30P HP759105 Freehold House 3 EUV-SH 683,381 91205 6 Somthield Mess, Ringwood Hamphire New Forest BH24 30P HP759105 Freehold House 3 EUV-SH 683,381 91205 9 Somthield Mess, Ringwood Hamphire New Forest BH24 30P HP759105 Freehold House 3 EUV-SH 683,381 <td></td> | | | | | | | | | | | | |
| 9190 9 Sopwith Clock, King's Somborne Hamphire Test Valley SOU SOF W14223 Freehold House 3 MV-T 684,244 153.2 91201 1 Southfield Mexe, Singwood Hamphire New Forest BH24 3DP H7753105 Freehold House 3 EUV-SH 683.381 91204 4 Southfield Mexe, Singwood Hamphire New Forest BH24 3DP H7753105 Freehold House 3 EUV-SH 683.381 91204 4 Southfield Mexe, Singwood Hamphire New Forest BH24 3DP H7753105 Freehold House 3 EUV-SH 683.381 - 91206 6 Southfield Mexe, Singwood Hamphire New Forest BH24 3DP H7753105 Freehold House 3 EUV-SH 683.381 - 91206 6 Southfield Mexe, Singwood Hamphire New Forest BH24 3DP H7753105 Freehold House 3 EUV-SH 683.381 - 91204 15 Southfield Mexe, Singwood Hamphire New Forest BH24 3DP H7753105 Freehold House 3 EUV-S | | | | | | | | | | | | |
| 12011 1 Southfield Mews, Ringwood Hampshire New Forest BH24 3DP HP73105 Freehold House 3 EUV-SH E83.381 91202 2 Southfield Mews, Ringwood Hampshire New Forest BH24 3DP HP75105 Freehold House 3 EUV-SH E83.381 91204 4 Southfield Mews, Ringwood Hampshire New Forest BH24 3DP HP75105 Freehold House 3 EUV-SH E83.381 91204 4 Southfield Mews, Ringwood Hampshire New Forest BH24 3DP HP75105 Freehold House 3 EUV-SH E83.381 91205 Southfield Mews, Ringwood Hampshire New Forest BH24 3DP HP75105 Freehold House 3 EUV-SH E83.381 91207 Southfield Mews, Ringwood Hampshire New Forest BH24 3DP HP75105 Freehold House 3 EUV-SH E83.381 91204 10 Southfield Mews, Ringwood Hampshire New Forest BH24 3DP HP75105 Freehold House 3 EUV-SH E83.381 91 | | | | , | | | | | | | | |
| 1202 2 southield wex, Ringwood Hamgshire New Forest BH2 4 30P HP759105 Freehold House 3 EUV-SH 633.381 12104 4 southield Mexx, Ringwood Hamgshire New Forest BH2 4 30P HP759105 Freehold House 3 EUV-SH 633.381 12105 6 southield Mexx, Ringwood Hamgshire New Forest BH2 4 30P HP759105 Freehold House 3 EUV-SH £83.381 12105 6 southield Mexx, Ringwood Hamgshire New Forest BH2 4 30P HP759105 Freehold House 3 EUV-SH £83.381 12107 7 southield Mexx, Ringwood Hamgshire New Forest BH2 4 30P HP759105 Freehold House 3 EUV-SH £83.381 12104 1 Southield Mexx, Ringwood Hamgshire New Forest BH2 4 30P HP759105 Freehold House 3 EUV-SH £83.381 12110 1 Southield Mexx, Ringwood Hamgshire New Forest BH2 4 30P HP759105 Freehold House 3 EUV-SH £83.381 | | | | , | | | | | - | | | £153,267 |
| 12021 3 Southfield week, Ringwood Hampshire New Forest BH24 30P HP759105 Freehold House 3 EUV-SH E83,381 91204 4 Southfield week, Ringwood Hampshire New Forest BH24 30P HP759105 Freehold House 3 EUV-SH E83,367 91206 6 Southfield Meek, Ringwood Hampshire New Forest BH24 30P HP759105 Freehold House 3 EUV-SH E83,324 91207 7 Southfield Meek, Ringwood Hampshire New Forest BH24 30P HP759105 Freehold House 3 EUV-SH E83,324 91208 8 Southfield Meek, Ringwood Hampshire New Forest BH24 30P HP759105 Freehold House 3 EUV-SH E83,324 91210 10 Southfield Meek, Ringwood Hampshire New Forest BH24 30P HP759105 Freehold House 3 EUV-SH E83,324 91214 15 Southfield Meek, Ringwood Hampshire New Forest BH24 30P HP759105 Freehold House 3 EUV-SH E83,324 EUV-SH <td></td> | | | | | | | | | | | | |
| 12104 4 Southfield Mews,Ringwood Hampshire New Forest BH24 30P HP759105 Freehold House 3 EUV-SH E83.381 91205 5 Southfield Mews,Ringwood Hampshire New Forest BH24 30P HP759105 Freehold House 3 EUV-SH E83.381 91205 Southfield Mews,Ringwood Hampshire New Forest BH24 30P HP759105 Freehold House 3 EUV-SH E83.321 91208 Southfield Mews,Ringwood Hampshire New Forest BH24 30P HP759105 Freehold House 3 EUV-SH E83.324 91208 Southfield Mews,Ringwood Hampshire New Forest BH24 30P HP759105 Freehold House 3 EUV-SH E83.324 91210 1 Southfield Mews,Ringwood Hampshire New Forest BH24 30P HP759105 Freehold House 3 EUV-SH E83.324 91211 1 Southfield Mews,Ringwood Hampshire New Forest BH24 30P HP759105 Freehold House 3 EUV-SH E83.324 91211 | | | | | | | | | | | | |
| 91205 5 Southfield Mews, Ringwood Hampshire New Forest B124 3DP H779105 Freehold House 3 EUV-SH E83.361 91206 6 Southfield Mews, Ringwood Hampshire New Forest B124 3DP H779105 Freehold House 3 EUV-SH E83.31 91207 Southfield Mews, Ringwood Hampshire New Forest B124 3DP H779105 Freehold House 3 EUV-SH E83.324 91209 Southfield Mews, Ringwood Hampshire New Forest B124 3DP H779105 Freehold House 3 EUV-SH E83.324 91210 10 Southfield Mews, Ringwood Hampshire New Forest B124 3DP H779105 Freehold House 3 EUV-SH E83.381 91210 15 Southfield Mews, Ringwood Hampshire New Forest B124 3DP H779105 Freehold House 3 EUV-SH E83.381 91212 15 Southfield Mews, Ringwood Hampshire New Forest B124 3DP H779105 Freehold House 3 EUV-SH E83.381 EUV-SH <t< td=""><td></td><td></td><td></td><td></td><td></td><td></td><td></td><td></td><td></td><td></td><td></td><td></td></t<> | | | | | | | | | | | | |
| 191066 Southfield Mews, RingwoodHamphriceNew ForestBH24 3DPHP759105FreeholdHouse3EUV-SH683,381912077 Southfield Mews, RingwoodHamphireNew ForestBH24 3DPHP759105FreeholdHouse3EUV-SH683,381912089 Southfield Mews, RingwoodHamphireNew ForestBH24 3DPHP759105FreeholdHouse3EUV-SH683,3819121010 Southfield Mews, RingwoodHamphireNew ForestBH24 3DPHP759105FreeholdHouse3EUV-SH683,3819121011 Southfield Mews, RingwoodHamphireNew ForestBH24 3DPHP759105FreeholdHouse3EUV-SH683,3819121212 Southfield Mews, RingwoodHamphireNew ForestBH24 3DPHP759105FreeholdHouse3EUV-SH683,3819121212 Southfield Mews, RingwoodHamphireNew ForestBH24 3DPHP759105FreeholdHouse3EUV-SH683,3819121314 Southfield Mews, RingwoodHamphireNew ForestBH24 3DPHP759105FreeholdHouse3EUV-SH683,3819121415 Southfield Mews, RingwoodHamphireNew ForestBH24 3DPHP759105FreeholdHouse3EUV-SH683,8819121415 Southfield Mews, RingwoodHamphireBasingstoke & DeaneRG22 GFHP759105FreeholdHouse3EUV-SH683,8819133 | | | | | | | | | | | | |
| 912077 Southfield Mews, RingwoodHampshireNew ForestBH24 3DPHP759105FreeholdHouse3EUV-SH679,413912088 Southfield Mews, RingwoodHampshireNew ForestBH24 3DPHP759105FreeholdHouse3EUV-SH683,334912099 Southfield Mews, RingwoodHampshireNew ForestBH24 3DPHP759105FreeholdHouse3EUV-SH683,3349121010 Southfield Mews, RingwoodHampshireNew ForestBH24 3DPHP759105FreeholdHouse3EUV-SH683,4349121111 Southfield Mews, RingwoodHampshireNew ForestBH24 3DPHP759105FreeholdHouse3EUV-SH683,4319121212 Southfield Mews, RingwoodHampshireNew ForestBH24 3DPHP759105FreeholdHouse3EUV-SH683,4319121415 Southfield Mews, RingwoodHampshireSaligstoke DeaneRG2 6UH920875FreeholdHouse3MV-TF3,436F143,331 <td></td> | | | | | | | | | | | | |
| 912088 Southfield Mews, RingwoodHampshireNew ForestBH24 3DPH775105FreeholdHouse3EUV-SH£83,324912009 Southfield Mews, RingwoodHampshireNew ForestBH24 3DPH775105FreeholdHouse3EUV-SH£83,3849121011 Southfield Mews, RingwoodHampshireNew ForestBH24 3DPH775105FreeholdHouse3EUV-SH£83,3849121111 Southfield Mews, RingwoodHampshireNew ForestBH24 3DPH775105FreeholdHouse3EUV-SH£83,3819121212 Southfield Mews, RingwoodHampshireNew ForestBH24 3DPH775105FreeholdHouse3EUV-SH£83,3819121314 Southfield Mews, RingwoodHampshireNew ForestBH24 3DPH775105FreeholdHouse3EUV-SH£83,3819121415 Southfield Mews, RingwoodHampshireNew ForestBH24 3DPH775105FreeholdHouse3EUV-SH£83,381913771 Stag Hill, South Ham, BasingstokeHampshireNew ForestBH24 3DPH775105FreeholdHouse3MV-T£79,028£143,79134771 Stag Hill, South Ham, BasingstokeHampshireBasingstoke & DeaneRG2 616H75564FreeholdHouse3MV-T£73,858£143,79153115 Stalle Drive,HampshireTest ValleySP10 2QYH750566FreeholdHouse2MV-T£5 | | | | | | | | | | | | |
| 9 Southfield Mews, Ringwood Hampshire New Forest BH24 3DP HP759105 Freehold House 3 EUV-SH E83,383 91210 10 Southfield Mews, Ringwood Hampshire New Forest BH24 3DP HP759105 Freehold House 3 EUV-SH E83,483 91211 11 Southfield Mews, Ringwood Hampshire New Forest BH24 3DP HP759105 Freehold House 3 EUV-SH E83,481 91212 12 Southfield Mews, Ringwood Hampshire New Forest BH24 3DP HP759105 Freehold House 3 EUV-SH E83,481 91214 15 Southfield Mews, Ringwood Hampshire New Forest BH24 3DP HP759105 Freehold House 3 EUV-SH E83,381 91214 15 Southfield Mews, Ringwood Hampshire New Forest BH24 3DP HP759105 Freehold House 3 MV-T F70,028 E143,37 91214 15 Southfield Mews, Ringwood Hampshire Basingstoke & Deane RG2 5UZ HP36986 Freehold House 3 MV-T F70,208 | | | | | | | | | | | | |
| 9121010 Southfield Mews, RingwoodHampshireNew ForestBH24 3DPHP759105FreeholdHouse3EUV-SH£83,3249121111 Southfield Mews, RingwoodHampshireNew ForestBH24 3DPHP759105FreeholdHouse3EUV-SH£83,4459121212 Southfield Mews, RingwoodHampshireNew ForestBH24 3DPHP759105FreeholdHouse3EUV-SH£83,3819121314 Southfield Mews, RingwoodHampshireNew ForestBH24 3DPHP759105FreeholdHouse3EUV-SH£83,3819121415 Southfield Mews, RingwoodHampshireNew ForestBH24 3DPHP759105FreeholdHouse3EUV-SH£83,3819133748 Stag HII, South Ham, BasingstokeHampshireBasingstoke & DeaneRG2 6GFHP556344FreeholdHouse3MV-T£73,858£143,7913479158Stiles Drive,HampshireBasingstoke & DeaneRG2 6GFHP556344FreeholdHouse2MV-T£73,858£143,79153295 Is Brahara Close, Branley, TadleyHampshireTest ValleySP10 2QYHP50586FreeholdHouse2MV-T£63,104£82,12915333 Stiles Drive,HampshireTest ValleySP10 2QYHP50586FreeholdHouse2MV-T£63,104£82,12915344 Stiles Drive,HampshireTest ValleySP10 2QYHP50586FreeholdHouse <td></td> | | | | | | | | | | | | |
| 9121111 Southfield Mews, RingwoodHampshireNew ForestBH24 3DPHP759105FreeholdHouse3EUV-SH£83,4459121212 Southfield Mews, RingwoodHampshireNew ForestBH24 3DPHP759105FreeholdHouse3EUV-SH£83,3819121314 Southfield Mews, RingwoodHampshireNew ForestBH24 3DPHP759105FreeholdHouse3EUV-SH£83,3819121415 Southfield Mews, RingwoodHampshireNew ForestBH24 3DPHP759105FreeholdHouse3EUV-SH£83,3819133748 Stag Hill, South Ham, BasingstokeHampshireBasingstoke & DeaneRG22 6IGH9308775FreeholdHouse3MV-T£79,028£143,719144771 Stag Hill, South Ham, BasingstokeHampshireBasingstoke & DeaneRG22 6IGH9308775FreeholdHouse3MV-T£79,028£143,729145095 Barbaras Close, Bramley, TadleyHampshireBasingstoke & DeaneRG22 6IFHP56344FreeholdHouse3MV-T£79,028£143,729145095 Barbaras Close, Bramley, TadleyHampshireTest ValleySP10 2QYHP500586FreeholdHouse2MV-T£68,104£82,14915311 Stiles Drive,HampshireTest ValleySP10 2QYHP500586FreeholdHouse2MV-T£69,154£82,14915322 Stiles Drive,HampshireTest ValleySP10 2QY <td< td=""><td></td><td></td><td></td><td></td><td></td><td></td><td></td><td></td><td></td><td></td><td></td><td></td></td<> | | | | | | | | | | | | |
| 9121212 Southfield Mews, RingwoodHampshireNew ForestBH24 3DPHP759105FreeholdHouse3EUV-SH£83,3819121314 Southfield Mews, RingwoodHampshireNew ForestBH24 3DPHP759105FreeholdHouse3EUV-SH£83,3819121415 Southfield Mews, RingwoodHampshireNew ForestBH24 3DPHP759105FreeholdHouse3EUV-SH£83,3819133748 Stag Hill, South Ham, BasingstokeHampshireBasingstoke & DeaneRG22 6GH9308775FreeholdHouse3MV-T£79,028£143,79143771 Stag Hill, South Ham, BasingstokeHampshireBasingstoke & DeaneRG22 6GH956344FreeholdHouse3MV-T£79,028£143,7914509 St Barbaras Close, Bramley, TadleyHampshireBasingstoke & DeaneRG22 6GH9505366FreeholdHouse3MV-T£79,028£143,7915311 Stiles Drive,HampshireTest ValleySP10 2QYH950586FreeholdHouse2MV-T£68,104£122,8915322 Stiles Drive,HampshireTest ValleySP10 2QYH950586FreeholdHouse2MV-T£67,104£122,8915333 Stiles Drive,HampshireTest ValleySP10 2QYH950586FreeholdHouse2MV-T£51,164£82,1191535S Stiles Drive,HampshireTest ValleySP10 2QYH950586Freehold | | | | | | | | | | | | |
| 9121314 Southfield Mews, RingwoodHampshireNew ForestBH24 3DPHP759105FreeholdHouse3EUV-SHE83,3819121415 Southfield Mews, RingwoodHampshireNew ForestBH24 3DPHP759105FreeholdHouse3EUV-SHE83,3819133748 Stag Hill, South Ham, BasingstokeHampshireBasingstoke & DeaneRG22 6JGHP35634FreeholdHouse3MV-TF79,028F143,79134771 Stag Hill, South Ham, BasingstokeHampshireBasingstoke & DeaneRG2 6JFHP55634FreeholdHouse3MV-TF79,028F143,7914509 St Barbaras Close, Bramley, TadleyHampshireBasingstoke & DeaneRG2 6JCHP35634FreeholdHouse2MV-TF73,858F134,32915311 Stiles Drive,HampshireTest ValleySP10 2QYHP50586FreeholdFlat1MV-TF51,164F82,14915322 Stiles Drive,HampshireTest ValleySP10 2QYHP50586FreeholdHouse2MV-TF51,164F82,14915344 Stiles Drive,HampshireTest ValleySP10 2QYHP50586FreeholdHouse2MV-TF51,164F82,14915355 Stiles Drive,HampshireTest ValleySP10 2QYHP50586FreeholdHouse2MV-TF51,164F82,14915365 Stiles Drive,HampshireTest ValleySP10 2QYHP50586Freehold< | | | | | | | | | - | | | |
| 9121415 Southfield Mews, RingwoodHangshireNew ForestBH24 3DPHP759105FreeholdHouse3EUV-SHf83,3819133748 Stag Hill, South Ham, BasingstokeHampshireBasingstoke & DeaneRG22 616HP308775FreeholdHouse3MV-Tf79,028f143,79134771 Stag Hill, South Ham, BasingstokeHampshireBasingstoke & DeaneRG22 61FHP556344FreeholdHouse3MV-Tf79,028f143,79145095 t8 abraras Close, Bramley, TadleyHampshireBasingstoke & DeaneRG2 61ZHP356344FreeholdHouse2MV-Tf79,028f143,79145095 t8 abraras Close, Bramley, TadleyHampshireBasingstoke & DeaneRG2 65UZHP350866FreeholdHouse2MV-Tf51,164f82,14915311 Stiles Drive,HampshireTest ValleySP10 2QYHP500586FreeholdHouse2MV-Tf51,164f82,14915322 Stiles Drive,HampshireTest ValleySP10 2QYHP500586FreeholdHouse2MV-Tf51,164f82,14915333 Stiles Drive,HampshireTest ValleySP10 2QYHP500586FreeholdHouse2MV-Tf51,164f82,14915344 Stiles Drive,HampshireTest ValleySP10 2QYHP500586FreeholdHouse2MV-Tf51,164f82,14915355 Stiles Drive,HampshireTest ValleySP10 | | | | | | | | | | | | |
| 9133748 Stag Hill, South Ham, BasingstokeHampshireBasingstoke & DeaneRG22 6JGHP308775FreeholdHouse3MV-T£79,028£143,79134771 Stag Hill, South Ham, BasingstokeHampshireBasingstoke & DeaneRG22 6JFHP556344FreeholdHouse3MV-T£79,028£143,79145095 tB arbaras Close, Bramley, TadleyHampshireBasingstoke & DeaneRG26 5UZHP34996FreeholdHouse2MV-T£73,858£134,2915311 Stiles Drive,HampshireTest ValleySP10 2QYHP500586FreeholdHouse2MV-T£68,164£82,14915333 Stiles Drive,HampshireTest ValleySP10 2QYHP500586FreeholdHouse2MV-T£51,164£82,14915333 Stiles Drive,HampshireTest ValleySP10 2QYHP500586FreeholdHouse2MV-T£51,164£82,14915344 Stiles Drive,HampshireTest ValleySP10 2QYHP500586FreeholdHouse2MV-T£51,164£82,14915355 Stiles Drive,HampshireTest ValleySP10 2QYHP500586FreeholdHouse2MV-T£51,164£82,14915365 Stiles Drive,HampshireTest ValleySP10 2QYHP500586FreeholdHouse2MV-T£51,164£82,14915365 Stiles Drive,HampshireTest ValleySP10 2QYHP500586 <t< td=""><td></td><td></td><td></td><td></td><td></td><td></td><td></td><td></td><td></td><td></td><td></td><td></td></t<> | | | | | | | | | | | | |
| 9134771 Stag Hill, South Ham, BasingstokeHampshireBasingstoke & DeaneRG22 6JFHP556344FreeholdHouse3MV-T£79,028£143,7914509 St Barbaras Close, Bramley, TadleyHampshireBasingstoke & DeaneRG26 5UZHP354996FreeholdHouse2MV-T£73,858£134,2915311 Stiles Drive,HampshireTest ValleySP10 2QYHP500586FreeholdFlat1MV-T£68,104£82,1915322 Stiles Drive,HampshireTest ValleySP10 2QYHP500586FreeholdHouse2MV-T£68,104£123,6915333 Stiles Drive,HampshireTest ValleySP10 2QYHP500586FreeholdHouse2MV-T£65,1164£82,1915344 Stiles Drive,HampshireTest ValleySP10 2QYHP500586FreeholdHouse2MV-T£65,154£82,1915355 Stiles Drive,HampshireTest ValleySP10 2QYHP500586FreeholdHouse2MV-T£67,519£122,6915365 Stiles Drive,HampshireTest ValleySP10 2QYHP500586FreeholdFlat1MV-T£51,164£82,1915377 Stiles Drive,HampshireTest ValleySP10 2QYHP500586FreeholdFlat1MV-T£51,164£82,1915366 Stiles Drive,HampshireTest ValleySP10 2QYHP500586FreeholdHouse2< | | | | | | | | | | | | |
| 914509 St Barbaras Close, Bramley, TadleyHampshireBasingstoke & DeaneRG26 5UZHP354996FreeholdHouse2MV-T£73,858£134,2915311 Stiles Drive,HampshireTest ValleySP10 2QYHP500586FreeholdFlat1MV-T£51,164£82,1915322 Stiles Drive,HampshireTest ValleySP10 2QYHP500586FreeholdHouse2MV-T£68,104£123,6915333 Stiles Drive,HampshireTest ValleySP10 2QYHP500586FreeholdHouse2MV-T£65,1164£82,1915344 Stiles Drive,HampshireTest ValleySP10 2QYHP500586FreeholdHouse2MV-T£67,519£122,6915355 Stiles Drive,HampshireTest ValleySP10 2QYHP500586FreeholdFlat1MV-T£51,164£82,1915366 Stiles Drive,HampshireTest ValleySP10 2QYHP500586FreeholdFlat1MV-T£51,164£82,1915377 Stiles Drive,HampshireTest ValleySP10 2QYHP500586FreeholdHouse2MV-T£51,164£82,1915377 Stiles Drive,HampshireTest ValleySP10 2QYHP500586FreeholdHouse2MV-T£51,164£82,1915377 Stiles Drive,HampshireTest ValleySP10 2QYHP500586FreeholdHouse2MV-T£51,164 </td <td></td> <td>£143,779</td> | | | | | | | | | | | | £143,779 |
| 915311 Stiles Drive,HampshireTest ValleySP10 2QYHP500586FreeholdFlat1MV-Tf51,164f62,1915322 Stiles Drive,Stiles Drive,HampshireTest ValleySP10 2QYHP500586FreeholdHouse2MV-Tf68,104f123,5915333 Stiles Drive,HampshireTest ValleySP10 2QYHP500586FreeholdHouse2MV-Tf68,104f123,5915344 Stiles Drive,HampshireTest ValleySP10 2QYHP500586FreeholdHouse2MV-Tf68,104f123,2915355 Stiles Drive,HampshireTest ValleySP10 2QYHP500586FreeholdFlat1MV-Tf51,164f82,1915366 Stiles Drive,HampshireTest ValleySP10 2QYHP500586FreeholdHouse2MV-Tf51,164f82,1915377 Stiles Drive,HampshireTest ValleySP10 2QYHP500586FreeholdHouse2MV-Tf51,164f83,2915377 Stiles Drive,HampshireTest ValleySP10 2QYHP500586FreeholdHouse2MV-Tf51,164f83,2915388 Stiles Drive,HampshireTest ValleySP10 2QYHP500586FreeholdHouse2MV-Tf51,164f83,2915388 Stiles Drive,HampshireTest ValleySP10 2QYHP500586FreeholdHouse2MV-Tf67,372 | | | | 0 | | | | | | | | £143,779 |
| 915322 Stiles Drive,HampshireTest ValleySP10 2QYHP500586FreeholdHouse2MV-T£68,04£123,6915333 Stiles Drive,HampshireTest ValleySP10 2QYHP500586FreeholdFlat1MV-T£51,164£82,1915344 Stiles Drive,HampshireTest ValleySP10 2QYHP500586FreeholdHouse2MV-T£67,519£122,5915355 Stiles Drive,HampshireTest ValleySP10 2QYHP500586FreeholdFlat1MV-T£51,164£82,1915366 Stiles Drive,HampshireTest ValleySP10 2QYHP500586FreeholdHouse2MV-T£91,04£82,1915377 Stiles Drive,HampshireTest ValleySP10 2QYHP500586FreeholdHouse2MV-T£91,164£82,1915388 Stiles Drive,HampshireTest ValleySP10 2QYHP500586FreeholdHouse2MV-T£91,164£82,1915377 Stiles Drive,HampshireTest ValleySP10 2QYHP500586FreeholdHouse2MV-T£91,164£82,164915388 Stiles Drive,HampshireTest ValleySP10 2QYHP500586FreeholdHouse2MV-T£91,164£82,164915388 Stiles Drive,HampshireTest ValleySP10 2QYHP500586FreeholdHouse2MV-T£91,164£82,164 <trr< td=""><td></td><td></td><td></td><td></td><td></td><td></td><td></td><td></td><td></td><td></td><td></td><td>£134,371</td></trr<> | | | | | | | | | | | | £134,371 |
| 915333 Stiles Drive,HampshireTest ValleySP10 2QYHP500586FreeholdFlat1MV-T£51,164£82,1915344 Stiles Drive,HampshireTest ValleySP10 2QYHP500586FreeholdHouse2MV-T£67,519£122,6915355 Stiles Drive,HampshireTest ValleySP10 2QYHP500586FreeholdFlat1MV-T£51,164£82,1915366 Stiles Drive,HampshireTest ValleySP10 2QYHP500586FreeholdHau1MV-T£91,164£82,1915367 Stiles Drive,HampshireTest ValleySP10 2QYHP500586FreeholdFlat1MV-T£91,164£82,1915377 Stiles Drive,HampshireTest ValleySP10 2QYHP500586FreeholdFlat1MV-T£91,164£82,1915388 Stiles Drive,HampshireTest ValleySP10 2QYHP500586FreeholdFlat1MV-T£91,164£82,1915388 Stiles Drive,HampshireTest ValleySP10 2QYHP500586FreeholdHouse2MV-T£67,372£122,5 | | | | | | | | | | | | £82,142 |
| 91534 4 Stiles Drive, Hampshire Test Valley SP10 2QY HP500586 Freehold House 2 MV-T £67,519 £12,2 91535 5 Stiles Drive, Hampshire Test Valley SP10 2QY HP500586 Freehold Flat 1 MV-T £51,164 £82,1 91536 6 Stiles Drive, Hampshire Test Valley SP10 2QY HP500586 Freehold House 2 MV-T £91,164 £82,1 91537 7 Stiles Drive, Hampshire Test Valley SP10 2QY HP500586 Freehold House 2 MV-T £91,164 £82,1 91537 7 Stiles Drive, Hampshire Test Valley SP10 2QY HP500586 Freehold House 2 MV-T £91,164 £82,1 91538 8 Stiles Drive, Hampshire Test Valley SP10 2QY HP500586 Freehold House 2 MV-T £67,372 £122,5 91538 8 Stiles Drive, Hampshire Test Valley SP10 2QY HP500586 Freehold House 2 MV-T <td< td=""><td></td><td></td><td></td><td></td><td></td><td></td><td></td><td></td><td></td><td></td><td></td><td>£123,904</td></td<> | | | | | | | | | | | | £123,904 |
| 915355 Stiles Drive,HampshireTest ValleySP10 2QYHP500586FreeholdFlat1MV-Tf51,164f82,1915366 Stiles Drive,HampshireTest ValleySP10 2QYHP500586FreeholdHouse2MV-Tf99,104f133,6915377 Stiles Drive,HampshireTest ValleySP10 2QYHP500586FreeholdFlat1MV-Tf51,164f82,1915388 Stiles Drive,HampshireTest ValleySP10 2QYHP500586FreeholdHouse2MV-Tf51,164f82,1915388 Stiles Drive,HampshireTest ValleySP10 2QYHP500586FreeholdHouse2MV-Tf67,372f122,5 | | | | , | | | | | | | | £82,142 |
| 91536 6 Stiles Drive, Hampshire Test Valley SP10 2QY HP500586 Freehold House 2 MV-T £99,104 £133,5 91537 7 Stiles Drive, Hampshire Test Valley SP10 2QY HP500586 Freehold Flat 1 MV-T £51,164 £82,1 91538 8 Stiles Drive, Hampshire Test Valley SP10 2QY HP500586 Freehold Flat 1 MV-T £51,164 £82,1 91538 8 Stiles Drive, Hampshire Test Valley SP10 2QY HP500586 Freehold House 2 MV-T £67,372 £122,5 | | | | , | | | | | - | | - , | £122,839 |
| 91537 7 Stiles Drive, Hampshire Test Valley SP10 2QY HP500586 Freehold Flat 1 MV-T £51,164 £82,1 91538 8 Stiles Drive, Hampshire Test Valley SP10 2QY HP500586 Freehold House 2 MV-T £67,372 £122,5 | | | | Test Valley | | | | Flat | 1 | | | £82,142 |
| 91538 8 Stiles Drive, Hampshire Test Valley SP10 2QY HP500586 Freehold House 2 MV-T £67,372 £122,5 | | | | , | | | | | | | | £133,911 |
| | | | | | | | | | | | | £82,142 |
| 91540 10 Stiles Drive, Hampshire Test Valley SP10 2QY HP500586 Freehold House 3 MV-T £75,469 £137,3 | | | | , | | | | | | | | £122,572 |
| | 91540 | 10 Stiles Drive, | Hampshire | Test Valley | SP10 2QY | HP500586 | Freehold | House | 3 | MV-T | £75,469 | £137,302 |

| Valuer: | JLL |
|--------------------|---------------------------------------|
| Borrower: | Sovereign Housing Association Limited |
| Issuer: | Sovereign Housing Capital Plc |
| Date of Valuation: | 31 October 2019 |

| | | | | | | | | Bedroom | Basis of | | |
|----------------------|--|-----------|--|----------------------|----------------------|------------------------|------------|---------|------------------|--------------------|----------------------|
| New ActiveH Asset ID | Address | County | Local Authority | Postcode | Title Number | Freehold or Leasehold? | Asset Type | Numbers | Valuation | EUV-SH | MV-T |
| 91542 | 12 Stiles Drive, | Hampshire | Test Valley | SP10 2QY | HP500586 | Freehold | House | 3 | MV-T | £76,818 | £139,756 |
| 91543 | 14 Stiles Drive, | Hampshire | Test Valley | SP10 2QY | HP500586 | Freehold | House | 2 | MV-T | £68,204 | £124,085 |
| 91545 | 16 Stiles Drive, | Hampshire | Test Valley | SP10 2QY | HP500586 | Freehold | House | 2 | MV-T | £67,379 | £122,584 |
| 91547 | 18 Stiles Drive, | Hampshire | Test Valley | SP10 2QY | HP500586 | Freehold | House | 2 | MV-T | £68,325 | £124,305 |
| 91549 | 20 Stiles Drive, | Hampshire | Test Valley | SP10 2QY | HP500586 | Freehold | House | 2 | MV-T | £67,572 | £122,935 |
| 91551 | 22 Stiles Drive, | Hampshire | Test Valley | SP10 2QY | HP500586 | Freehold | House | 2 | MV-T | £67,519 | £122,839 |
| 91588 | 1 St Lucia Lodge, Royal Drive, | Hampshire | East Hampshire | GU35 0PZ | SH15261 | Freehold | Flat | 2 | EUV-SH | £75,000 | |
| 91589 | 2 St Lucia Lodge, Royal Drive, | Hampshire | East Hampshire | GU35 0PZ | SH15261 | Freehold | Flat | 2 | EUV-SH | £75,000 | |
| 91590 | 3 St Lucia Lodge, Royal Drive, | Hampshire | East Hampshire | GU35 0PZ | SH15261 | Freehold | Flat | 2 | EUV-SH | £75,000 | |
| 91591 | 4 St Lucia Lodge, Royal Drive, | Hampshire | East Hampshire | GU35 0PZ | SH15261 | Freehold | Flat | 2 | EUV-SH | £67,000 | |
| 91592 | 5 St Lucia Lodge, Royal Drive, | Hampshire | East Hampshire | GU35 0PZ | SH15261 | Freehold | Flat | 2 | EUV-SH | £48,200 | |
| 91594 | 7 St Lucia Lodge, Royal Drive, | Hampshire | East Hampshire | GU35 0PZ | SH15261 | Freehold | Flat | 2 | EUV-SH | £75,000 | |
| 91595 | 8 St Lucia Lodge, Royal Drive, | Hampshire | East Hampshire | GU35 0PZ | SH15261 | Freehold | Flat | 1 | EUV-SH | £51,900 | |
| 91596 | 9 St Lucia Lodge, Royal Drive, | Hampshire | East Hampshire | GU35 0PZ | SH15261 | Freehold | Flat | 2 | EUV-SH | £76,900 | |
| 91597 | 10 St Lucia Lodge, Royal Drive, | Hampshire | East Hampshire | GU35 0PZ | SH15261 | Freehold | Flat | 2 | EUV-SH | £75,500 | |
| 91598 | 11 St Lucia Lodge, Royal Drive, | Hampshire | East Hampshire | GU35 0PZ | SH15261 | Freehold | Flat | 3 | EUV-SH | £96,700 | |
| 91601 | 15 St Lucia Lodge, Royal Drive, | Hampshire | East Hampshire | GU35 0PZ | SH15261 | Freehold | Flat | 2 | EUV-SH | £90,000 | |
| 91603 | 17 St Lucia Lodge, Royal Drive, | Hampshire | East Hampshire | GU35 0PZ | SH15261 | Freehold | Flat | 2 | EUV-SH | £75,000 | |
| 91604 | 18 St Lucia Lodge, Royal Drive, | Hampshire | East Hampshire | GU35 0PZ | SH15261 | Freehold | Flat | 2 | EUV-SH | £75,000 | |
| 91605 | 19 St Lucia Lodge, Royal Drive, | Hampshire | East Hampshire | GU35 0PZ | SH15261 | Freehold | Flat | 2 | EUV-SH | £90,000 | |
| 91654 | 54 St Michaels Road, South Ham, Basingstoke | Hampshire | Basingstoke & Deane | RG22 6TN | HP569945 | Freehold | Bungalow | 2 | MV-T | £104,951 | £153,484 |
| 91724 | 11 Stonechat Close, Petersfield | Hampshire | East Hampshire | GU31 4RE | HP316855 | Freehold | House | 3 | MV-T | £80,729 | £146,873 |
| 91811 | 113 St Peters Road, South Ham, Basingstoke | Hampshire | Basingstoke & Deane | RG22 6TG | HP536876 | Freehold | House | 3 | MV-T | £79,028 | £143,779 |
| 91831 | 143 St Peters Road, South Ham, Basingstoke | Hampshire | Basingstoke & Deane | RG22 6TU | HP470337 | Freehold | House | 3 | MV-T | £100,718 | £150,692 |
| 91895 | 50 Sunbury Close,Bordon | Hampshire | East Hampshire | GU35 0BW | HP294313 | Freehold | House | 2 | MV-T | £110,931 | £149,891 |
| 91905 | 17 Sutherland Close,Bordon | Hampshire | East Hampshire | GU35 9RE | HP333452 | Freehold | House | 3 | MV-T | £79,765 | £145,119 |
| 91937 | 2 Tate Close, | Hampshire | Test Valley | SO51 OBE | HP739780 | Freehold | Flat | 1 | MV-T | £68,450 | £116,367 |
| 91938 | 4 Tate Close, | Hampshire | Test Valley | SO51 OBE | HP739780 | Freehold | Flat | 1 | MV-T | £67,575 | £116,367 |
| 91939 | 6 Tate Close, | Hampshire | Test Valley | SO51 0BE | HP739780 | Freehold | Flat | 2 | MV-T | £78,456 | £136,903 |
| 91940 | 8 Tate Close, | Hampshire | Test Valley | SO51 OBE | HP739780 | Freehold | Flat | 2 | MV-T | £78,457 | £136,903 |
| 91941 | 10 Tate Close, | Hampshire | Test Valley | SO51 OBE | HP739780 | Freehold | Flat | 2 | MV-T | £78,457 | £136,903 |
| 91942 | 12 Tate Close, | Hampshire | Test Valley | SO51 OBE | HP739780 | Freehold | Flat | 2 | MV-T | £78,457 | £136,903 |
| 91998 | 2 The Cedars, Shroner View, Kings Worthy | Hampshire | Winchester | SO23 7JU | HP630852 | Freehold | Flat | 2 | EUV-SH | £78,200 | 2100,000 |
| 92074 | 1 The Liberties, Heath Road, Soberton Heath | Hampshire | Winchester | SO32 3LS | HP468521 | Freehold | Flat | 2 | EUV-SH | £76,083 | |
| 92075 | 2 The Liberties, Heath Road, Soberton Heath | Hampshire | Winchester | SO32 3LS | HP468521 | Freehold | Flat | 2 | EUV-SH | £100,292 | |
| 92076 | 3 The Liberties, Heath Road, Soberton Heath | Hampshire | Winchester | SO32 3LS | HP468521 | Freehold | House | 3 | EUV-SH | £87,724 | |
| 92077 | 4 The Liberties, Heath Road, Soberton Heath | Hampshire | Winchester | SO32 3LS | HP468521 | Freehold | House | 2 | EUV-SH | £108,198 | |
| 92078 | 5 The Liberties, Heath Road, Soberton Heath | Hampshire | Winchester | SO32 3LS | HP468521 | Freehold | House | 2 | EUV-SH | £79,916 | |
| 92079 | 6 The Liberties, Heath Road, Soberton Heath | Hampshire | Winchester | SO32 3LS | HP468521 | Freehold | House | 3 | EUV-SH | £87,724 | |
| 92080 | 7 The Liberties, Heath Road, Soberton Heath | Hampshire | Winchester | SO32 3LS | HP468521 | Freehold | Flat | 2 | EUV-SH | £75,580 | |
| 92081 | 8 The Liberties, Heath Road, Soberton Heath | Hampshire | Winchester | SO32 3LS | HP468521 | Freehold | Flat | 2 | EUV-SH | £75,580 | |
| 92116 | 1 The Paddock, Sway | Hampshire | New Forest | SO41 6AF | HP652587 | Freehold | House | 2 | MV-T | £84,888 | £181,693 |
| 92117 | 2 The Paddock, Sway | Hampshire | New Forest | SO41 6AF | HP652587 | Freehold | House | 2 | MV-T | £84,888 | £181,693 |
| 92118 | 3 The Paddock, Sway | Hampshire | New Forest | SO41 6AF | HP652587 | Freehold | House | 2 | EUV-SH | £90,000 | 2101,055 |
| 92129 | 3 The Pines, Shroner View, Kings Worthy | Hampshire | Winchester | SO23 7JU | HP630852 | Freehold | Flat | 1 | EUV-SH | £60,300 | |
| 92130 | 4 The Pines, Shroner View, Kings Workhy | Hampshire | Winchester | SO23 7JU | HP630852 | Freehold | Flat | 2 | EUV-SH | £103,500 | |
| 92180 | 18 Tintern Close, Popley, Basingstoke | Hampshire | Basingstoke & Deane | RG24 9HE | HP120802 | Freehold | House | 3 | EUV-SH | £67,600 | |
| 92253 | 32 Trinidad Close, Popley, Basingstoke | Hampshire | Basingstoke & Deane | RG24 9PY | HP142105 | Freehold | House | 3 | MV-T | £74,613 | £135,746 |
| 92283 | 26 Tweedsmuir Close, Buckskin, Basingstoke | Hampshire | Basingstoke & Deane | RG22 5DP | HP340141 | Freehold | House | 2 | MV-T | £68,325 | £124,305 |
| 92283 | 29 Tweedsmuir Close, Buckskin, Basingstoke 29 Tweedsmuir Close, Buckskin, Basingstoke | Hampshire | Basingstoke & Deane Basingstoke & Deane | RG22 5DP | HP340141 HP319526 | Freehold | House | 2 | MV-T | £68,325 | £124,305 £124,305 |
| 92290 | 37 Tweedsmuir Close, Buckskin, Basingstoke | Hampshire | Basingstoke & Deane | RG22 5DP | HP366740 | Freehold | House | 2 | MV-T | £74,613 | £124,505 £135,746 |
| 92290 | 2 Twitchens Road, | Hampshire | East Hampshire | GU34 4DE | SH36901 | Freehold | House | 3 | EUV-SH | £78,079 | L133,/40 |
| 92294 92295 | 4 Twitchens Road, | - | East Hampshire | GU34 4DE | SH36901 SH36901 | Freehold | House | 2 | EUV-SH EUV-SH | £88,360 | |
| 92295 92296 | | Hampshire | | GU34 4DE GU34 4DE | SH36901 SH36901 | Freehold | House | 3 | EUV-SH EUV-SH | £88,360 £78,079 | |
| | 6 Twitchens Road, | Hampshire | East Hampshire | | | | | _ | | | |
| 92297 92298 | 8 Twitchens Road, | Hampshire | East Hampshire | GU34 4DE | SH36901 | Freehold | Flat | 2 | EUV-SH | £84,200 | |
| 92298 92300 | 10 Twitchens Road, | Hampshire | East Hampshire | GU34 4DE GU35 0JN | SH36901 | Freehold | House | 3 | EUV-SH MV-T | £88,360 | £120 C70 |
| 92300 | 8 Ullswater,Bordon | Hampshire | East Hampshire | G032 01M | HP497828 | Freehold | House | 2 | | £71,278 | £129,679 |
| 92353 | 13 Vivaldi Close, Brighton Hill, Basingstoke | Hampshire | Basingstoke & Deane | RG22 4YP | HP409438 | Freehold | House | 1 | MV-T | | £124,784 |

| Valuer: | JLL |
|--------------------|---------------------------------------|
| Borrower: | Sovereign Housing Association Limited |
| Issuer: | Sovereign Housing Capital Plc |
| Date of Valuation: | 31 October 2019 |
| | |

| 92370 30 Wagner Close, B 92644 96 Western Way, S 92668 151 Western Way, S 92682 14 West Ham Close 92694 Room 1, 3 West Ha 92695 Room 2, 3 West Ha 92696 Room 3, 3 West Ha 92697 77 Weston Road, 92708 1A Weydon Lane, 92709 141 Weyhill Road, 92710 143 Weyhill Road, 92711 145 Weyhill Road, 92712 147 Weyhill Road, 92713 149 Weyhill Road, 92714 151 Weyhill Road, | n Close, South Ham Hampshire n Close, South Ham Hampshire Surrey Surrey | Basingstoke & Deane Basingstoke & Deane Basingstoke & Deane Basingstoke & Deane Basingstoke & Deane Basingstoke & Deane | Postcode RG22 4JD RG22 4JD RG22 6QE RG22 6QE RG22 6PF RG22 6PF RG22 6PF RG22 6PF | Title Number HP366116 HP358581 HP569792 HP28874 HP530378 HP540986 HP540986 | Freehold or Leasehold? Freehold Freehold Freehold Freehold Freehold Freehold Freehold | Asset Type House House House House | Numbers 3 2 3 | Valuation MV-T EUV-SH MV-T EUV-SH | EUV-SH £79,028 £64,300 £111,509 | MV-T £143,779 £166,838 |
|---|---|--|--|---|--|--|------------------------|---|--|------------------------------|
| 92370 30 Wagner Close, B 92644 96 Western Way, S 92668 151 Western Way, S 92668 151 Western Way, S 92694 Room 1, 3 West Han 92695 Room 2, 3 West Ha 92696 Room 3, 3 West Ha 92696 Room 3, 3 West Ha 92707 77 Weston Road, 92708 1A Weydon Lane, 92709 141 Weyhill Road, A 92711 145 Weyhill Road, A 92712 147 Weyhill Road, A 92713 149 Weyhill Road, A 92714 151 Weyhill Road, A | ghton Hill, Basingstoke Hampshire uth Ham, Basingstoke Hampshire outh Ham, Basingstoke Hampshire South Ham, Basingstoke Hampshire n Close, South Ham Hampshire n Close, South Ham Hampshire n Close, South Ham Surrey Surrey | Basingstoke & Deane Basingstoke & Deane Basingstoke & Deane Basingstoke & Deane Basingstoke & Deane Basingstoke & Deane Basingstoke & Deane Guildford | RG22 4JD RG22 6QE RG22 6EX RG22 6PF RG22 6PF RG22 6PF | HP358581 HP569792 HP28874 HP530378 HP540986 | Freehold Freehold Freehold Freehold Freehold | House House House House | 3 2 3 | EUV-SH MV-T | £64,300 £111,509 | - |
| 92644 96 Western Way, S 92668 151 West Ham Close 92682 14 West Ham Close 92694 Room 1, 3 West Ha 92695 Room 2, 3 West Ha 92696 Room 3, 3 West Ha 92696 Room 3, 3 West Ha 92707 77 Weston Road, 92708 1A Weydon Lane, 92709 141 Weyhill Road, 92710 143 Weyhill Road, 92711 145 Weyhill Road, 92712 147 Weyhill Road, 92713 149 Weyhill Road, 92714 151 Weyhill Road, | th Ham, Basingstoke Hampshire outh Ham, Basingstoke Hampshire South Ham, Basingstoke Hampshire I Close, South Ham Hampshire n Close, South Ham Hampshire n Close, South Ham Hampshire Surrey Surrey Surrey | Basingstoke & Deane Basingstoke & Deane Basingstoke & Deane Basingstoke & Deane Basingstoke & Deane Basingstoke & Deane Guildford | RG22 6QE RG22 6EX RG22 6PF RG22 6PF RG22 6PF | HP569792 HP28874 HP530378 HP540986 | Freehold Freehold Freehold Freehold | House House House | 2 3 | MV-T | £111,509 | £166,838 |
| 92668 151 Western Way, 92668 151 West Ham Close 92694 Room 1, 3 West Ha 92695 Room 2, 3 West Ha 92696 Room 3, 3 West Ha 92696 Room 3, 3 West Ha 92707 77 Weston Road, 92708 1A Weydon Lane, 92710 143 Weyhill Road, 92711 145 Weyhill Road, 92712 147 Weyhill Road, 92713 149 Weyhill Road, 92714 151 Weyhill Road, | outh Ham, Basingstoke Hampshire South Ham, Basingstoke Hampshire Close, South Ham Hampshire n Close, South Ham Hampshire n Close, South Ham Hampshire Surrey Surrey | Basingstoke & Deane Basingstoke & Deane Basingstoke & Deane Basingstoke & Deane Basingstoke & Deane Guildford | RG22 6EX RG22 6PF RG22 6PF RG22 6PF | HP28874 HP530378 HP540986 | Freehold Freehold Freehold | House House | 3 | | | £166,838 |
| 92682 14 West Ham Close 92694 Room 1, 3 West Ha 92695 Room 2, 3 West Ha 92696 Room 3, 3 West Ha 92707 77 Weston Road, 92708 1A Weydon Lane, 92710 143 Weyhill Road, 92711 145 Weyhill Road, 92712 147 Weyhill Road, 92713 149 Weyhill Road, 92714 151 Weyhill Road, | South Ham, Basingstoke Hampshire n Close, South Ham Hampshire n Close, South Ham Hampshire n Close, South Ham Hampshire Surrey Surrey | Basingstoke & Deane Basingstoke & Deane Basingstoke & Deane Basingstoke & Deane Guildford | RG22 6PF RG22 6PF RG22 6PF | HP530378 HP540986 | Freehold Freehold | House | | EUV-SH | | |
| 92682 14 West Ham Close 92694 Room 1, 3 West Ha 92695 Room 2, 3 West Ha 92696 Room 3, 3 West Ha 92707 77 Weston Road, 92708 1A Weydon Lane, 927010 143 Weyhill Road, 92711 145 Weyhill Road, 92712 147 Weyhill Road, 92714 151 Weyhill Road, | South Ham, Basingstoke Hampshire n Close, South Ham Hampshire n Close, South Ham Hampshire n Close, South Ham Hampshire Surrey Surrey | Basingstoke & Deane Basingstoke & Deane Basingstoke & Deane Basingstoke & Deane Guildford | RG22 6PF RG22 6PF RG22 6PF | HP530378 HP540986 | Freehold Freehold | House | 2 | | £68,000 | |
| 92694 Room 1, 3 West Ha 92695 Room 2, 3 West Ha 92696 Room 3, 3 West Ha 92707 77 Weston Road, 92708 1A Weydon Lane, 92709 141 Weyhill Road, 92710 143 Weyhill Road, 92711 145 Weyhill Road, 92712 147 Weyhill Road, 92714 151 Weyhill Road, | n Close, South Ham Hampshire Close, South Ham Hampshire n Close, South Ham Hampshire Surrey Surrey | e Basingstoke & Deane Basingstoke & Deane Basingstoke & Deane Guildford | RG22 6PF RG22 6PF | HP540986 | Freehold | | 3 | MV-T | £79,028 | £143,779 |
| 92695 Room 2, 3 West Ha 92696 Room 3, 3 West Ha 92707 77 Weston Road, 92708 1A Weydon Lane, 92709 141 Weyhill Road, 92710 143 Weyhill Road, 92711 145 Weyhill Road, 92712 147 Weyhill Road, 92713 149 Weyhill Road, 92714 151 Weyhill Road, | n Close, South Ham Hampshire n Close, South Ham Hampshire Surrey Surrey | e Basingstoke & Deane Basingstoke & Deane Guildford | RG22 6PF | | | Room | 0 | MV-T | £26,675 | £41,994 |
| 92696 Room 3, 3 West Ha 92707 77 Weston Road, 92708 1A Weydon Lane, 92709 141 Weyhill Road, 92710 143 Weyhill Road, 92711 145 Weyhill Road, 92712 147 Weyhill Road, 92713 149 Weyhill Road, 92714 151 Weyhill Road, | n Close, South Ham Hampshire Surrey Surrey | Basingstoke & Deane Guildford | | | Freehold | Room | 0 | MV-T | £26,675 | £41,994 |
| 92707 77 Weston Road, 92708 1A Weydon Lane, 92709 141 Weyhill Road, 92710 143 Weyhill Road, 92711 145 Weyhill Road, 92712 147 Weyhill Road, 92713 149 Weyhill Road, 92714 151 Weyhill Road, | Surrey Surrey | Guildford | | HP540986 | Freehold | Room | 0 | MV-T | £26,675 | £41,994 |
| 92708 1A Weydon Lane, 92709 141 Weyhill Road, 92710 143 Weyhill Road, 92711 145 Weyhill Road, 92712 147 Weyhill Road, 92713 149 Weyhill Road, 92714 151 Weyhill Road, | Surrey | | GU2 8AS | SY503701 | Freehold | House | 3 | EUV-SH | £111,000 | 212,000 |
| 92709 141 Weyhill Road, 4 92710 143 Weyhill Road, 4 92711 145 Weyhill Road, 4 92712 147 Weyhill Road, 4 92713 147 Weyhill Road, 4 92714 151 Weyhill Road, 4 | | | GU9 8QQ | SY470812 | Freehold | House | 3 | EUV-SH | £80,000 | |
| 92710 143 Weyhill Road, / 92711 145 Weyhill Road, / 92712 147 Weyhill Road, / 92713 149 Weyhill Road, / 92714 151 Weyhill Road, / | naver nampsing | - | SP10 3BH | HP581393 | Freehold | Flat | 2 | MV-T | £65,756 | £109,522 |
| 92711 145 Weyhill Road, f 92712 147 Weyhill Road, f 92713 149 Weyhill Road, f 92714 151 Weyhill Road, f | ndover Hampshire | - | SP10 3BH | HP581393 | Freehold | Flat | 2 | MV-T | £65,764 | £109,522 |
| 92712 147 Weyhill Road, f 92713 149 Weyhill Road, f 92714 151 Weyhill Road, f | | - | SP10 3BH | HP581393 | Freehold | Flat | 2 | MV-T | £65,536 | £109,522 |
| 92713 149 Weyhill Road, A 92714 151 Weyhill Road, A | | ' | SP10 3BH | HP581393 | Freehold | Flat | 2 | MV-T | £65,764 | £109,522 |
| 92714 151 Weyhill Road, A | | | SP10 3BH SP10 3BH | HP581393 HP581393 | Freehold | Flat | 2 | MV-T | £65,764 £65,764 | £109,522 £109,522 |
| | | - | | | Freehold | Flat | 2 | MV-T | | |
| | | - | SP10 3BH | HP581393 | | | 2 | MV-T | £86,731 | £111,534 |
| | uckskin, Basingstoke Hampshire | - | RG22 5BE | HP87358 | Freehold | House | - | | £82,738 | £150,527 |
| 92785 18 Wildfield Close, | · · · · · · · · · · · · · · · · · · · | Guildford | GU3 3EQ | SY579991 | Freehold | House | 3 | EUV-SH | £88,500 | |
| 92942 1 Withers Road, | Hampshire | - | SO51 0AY | HP739780 | Freehold | House | 2 | MV-T | £86,738 | £157,806 |
| 92943 3 Withers Road, | Hampshire | ' | SO51 0AY | HP739780 | Freehold | House | 3 | MV-T | £97,622 | £177,607 |
| 92944 7 Withers Road, | Hampshire | | SO51 0AY | HP739780 | Freehold | House | 2 | MV-T | £86,625 | £157,599 |
| 92945 9 Withers Road, | Hampshire | - | SO51 0AY | HP739780 | Freehold | House | 2 | MV-T | £86,625 | £157,599 |
| 92946 11 Withers Road, | Hampshire | - | SO51 0AY | HP739780 | Freehold | House | 2 | MV-T | £88,461 | £160,939 |
| 92947 15 Withers Road, | Hampshire | - | SO51 0AY | HP739780 | Freehold | House | 2 | MV-T | £86,738 | £157,806 |
| 92948 17 Withers Road, | Hampshire | | SO51 0AY | HP739780 | Freehold | House | 2 | MV-T | £88,461 | £160,939 |
| 92949 18 Withers Road, | Hampshire | e Test Valley | SO51 0AY | HP739780 | Freehold | House | 2 | MV-T | £88,461 | £160,939 |
| 92950 20 Withers Road, | Hampshire | e Test Valley | SO51 0AY | HP739780 | Freehold | House | 2 | MV-T | £86,625 | £157,599 |
| 92951 22 Withers Road, | Hampshire | e Test Valley | SO51 0AY | HP739780 | Freehold | House | 2 | EUV-SH | £101,100 | |
| 92952 24 Withers Road, | Hampshire | e Test Valley | SO51 0AY | HP739780 | Freehold | House | 2 | EUV-SH | £103,500 | |
| 92965 23 Woburn Garden | , South Ham, Basingstoke Hampshire | e Basingstoke & Deane | RG22 6UH | HP324684 | Freehold | Bungalow | 2 | EUV-SH | £75,500 | |
| 93051 89 Wrekin Close, B | ckskin, Basingstoke Hampshire | Basingstoke & Deane | RG22 5BZ | HP120122 | Freehold | House | 3 | MV-T | £74,613 | £135,746 |
| 93053 91 Wrekin Close, B | ckskin, Basingstoke Hampshire | Basingstoke & Deane | RG22 5BZ | HP162495 | Freehold | House | 3 | MV-T | £74,610 | £135,741 |
| 93054 93 Wrekin Close, B | ckskin, Basingstoke Hampshire | Basingstoke & Deane | RG22 5BZ | HP149959 | Freehold | House | 3 | MV-T | £74,613 | £135,746 |
| 93059 105 Wrekin Close, I | uckskin, Basingstoke Hampshire | Basingstoke & Deane | RG22 5BZ | HP321406 | Freehold | House | 3 | MV-T | £74,613 | £135,746 |
| 93677 5A, Wardle Avenue | Tilehurst Berkshire | Reading | RG31 6JR | BK467580 | Freehold | House | 3 | MV-T | £96,199 | £181,693 |
| 93678 5B, Wardle Avenue | Tilehurst Berkshire | Reading | RG31 6JR | BK467580 | Freehold | House | 3 | MV-T | £96,199 | £181,693 |
| 93679 5C, Wardle Avenue | Tilehurst Berkshire | Reading | RG31 6JR | BK467580 | Freehold | House | 4 | MV-T | £101,865 | £218,032 |
| 93898 33, Little Grebe Roa | d, Bishops Cleeve Gloucestersh | ire Tewkesbury | GL52 8HR | GR395754 | Freehold | Bungalow | 3 | EUV-SH | £95,149 | |
| 93899 35, Little Grebe Roa | d, Bishops Cleeve Gloucestersh | | GL52 8HR | GR395754 | Freehold | House | 3 | EUV-SH | £71,200 | |
| 93900 36, Little Grebe Roa | d, Bishops Cleeve Gloucestersh | | GL52 8HR | GR395754 | Freehold | House | 3 | EUV-SH | £84,233 | |
| 93901 37, Little Grebe Roa | | | GL52 8HR | GR395754 | Freehold | House | 2 | EUV-SH | £56,100 | |
| 93902 38, Little Grebe Roa | | | GL52 8HR | GR395754 | Freehold | House | 2 | EUV-SH | £71,604 | |
| 93903 39, Little Grebe Roa | | | GL52 8HR | GR395754 | Freehold | House | 2 | EUV-SH | £56,800 | |
| 93904 40, Little Grebe Roa | | | GL52 8HR | GR395754 | Freehold | House | 2 | EUV-SH | £71,604 | |
| 93905 41, Little Grebe Roa | | | GL52 8HR | GR395754 | Freehold | House | 3 | EUV-SH | £71,400 | |
| 93906 42, Little Grebe Roa | | | GL52 8HR | GR395754 | Freehold | House | 3 | EUV-SH | £82,461 | |
| 93907 43, Little Grebe Roa | | | GL52 8HR | GR395754 | Freehold | House | 2 | EUV-SH | £38,300 | |
| 93908 45, Little Grebe Roa | | | GL52 8HR | GR395754 | Freehold | House | 2 | EUV-SH | £57,500 | |
| 93909 47, Little Grebe Roa | | | GL52 8HR | GR395754 | Freehold | Bungalow | 2 | EUV-SH | £95,149 | |
| 93909 47, Little Grebe Roa 93910 57, Little Grebe Roa | | | GL52 8HR | GR395754 GR395754 | Freehold | Flat | د 1 | EUV-SH | £24,800 | |
| 93911 59, Little Grebe Roa | | | GL52 8HR | GR395754 | Freehold | Flat | 1 | EUV-SH | £33,100 | |
| | | | | | | | 1 | | | |
| | | | GL52 8HR | GR395754 | Freehold | Flat | 1 | EUV-SH | £29,400 | |
| | | | GL52 8HR | GR395754 | Freehold | Flat | - | EUV-SH | £33,100 | |
| 93914 65, Little Grebe Roa | | | GL52 8HR | GR395754 | Freehold | House | 3 | EUV-SH | £67,600 | |
| 93915 1, Fairfields Close, I | | West Berkshire | RG17 0DJ | BK282943 | Freehold | Flat | 1 | MV-T | £89,952 | £121,544 |
| 93916 2, Fairfields Close, I | - | West Berkshire | RG17 0DJ | BK282943 | Freehold | Flat | 1 | MV-T | £89,952 | £121,544 |
| 93917 3, Fairfields Close, I | | West Berkshire | RG17 0DJ | BK282943 | Freehold | Flat | 1 | MV-T | £89,952 | £121,544 |
| 93918 4, Fairfields Close, I | ungerford Berkshire | West Berkshire | RG17 0DJ | BK282943 | Freehold | Flat | 1 | MV-T | £89,952 | £121,544 |

| JLL |
|---------------------------------------|
| Sovereign Housing Association Limited |
| Sovereign Housing Capital Plc |
| 31 October 2019 |
| |

| | | | | | | | | Bedroom | Basis of | | |
|----------------------|--|-----------------|---------------------|----------|----------------------|------------------------|------------|---------|------------------|----------|----------------------|
| New ActiveH Asset ID | Address | County | Local Authority | Postcode | Title Number | Freehold or Leasehold? | Asset Type | Numbers | Valuation | EUV-SH | MV-T |
| 93919 | 5, Fairfields Close, Hungerford | Berkshire | West Berkshire | RG17 0DJ | BK282943 | Freehold | House | 2 | MV-T | £126,144 | £170,447 |
| 93920 | 6, Fairfields Close, Hungerford | Berkshire | West Berkshire | RG17 0DJ | BK282943 | Freehold | House | 2 | MV-T | £116,304 | £169,010 |
| 93921 | 7, Fairfields Close, Hungerford | Berkshire | West Berkshire | RG17 0DJ | BK282943 | Freehold | House | 2 | MV-T | £116,304 | £169,010 |
| 93922 | 8, Fairfields Close, Hungerford | Berkshire | West Berkshire | RG17 0DJ | BK282943 | Freehold | House | 2 | MV-T | £116,304 | £169,010 |
| 93923 | 9, Fairfields Close, Hungerford | Berkshire | West Berkshire | RG17 0DJ | BK282943 | Freehold | House | 2 | MV-T | £116,304 | £169,010 |
| 93924 | 10, Fairfields Close, Hungerford | Berkshire | West Berkshire | RG17 0DJ | BK282943 | Freehold | Maisonette | 2 | MV-T | £107,499 | £145,253 |
| 93925 | 11, Fairfields Close, Hungerford | Berkshire | West Berkshire | RG17 0DJ | BK282943 | Freehold | Maisonette | 2 | MV-T | £107,500 | £145,255 |
| 93926 | 12, Fairfields Close, Hungerford | Berkshire | West Berkshire | RG17 0DJ | BK282943 | Freehold | House | 2 | EUV-SH | £112,400 | 143,235 |
| 93927 | 14, Fairfields Close, Hungerford | Berkshire | West Berkshire | RG17 0DJ | BK282943 | Freehold | House | 2 | EUV-SH | £112,400 | |
| 93928 | 15, Fairfields Close, Hungerford | Berkshire | West Berkshire | RG17 0DJ | BK282943 | Freehold | House | 3 | EUV-SH | £131,400 | |
| 93929 | 16, Fairfields Close, Hungerford | Berkshire | West Berkshire | RG17 0DJ | BK282943 | Freehold | House | 3 | EUV-SH | £131,100 | |
| 94001 | 12, Curlew Close, Bishops Cleeve | Gloucestershire | Tewkesbury | GL52 8HN | GR395754 | Freehold | House | 3 | EUV-SH | £84,233 | |
| 94002 | 13, Curlew Close, Bishops Cleeve | Gloucestershire | Tewkesbury | GL52 8HN | GR395754 | Freehold | House | 2 | EUV-SH | £71,604 | |
| 94002 | 14, Curlew Close, Bishops Cleeve | Gloucestershire | Tewkesbury | GL52 8HN | GR395754 | Freehold | House | 2 | EUV-SH | £71,604 | |
| 94003 | | Gloucestershire | , | | | | Flat | 2 | EUV-SH EUV-SH | | |
| | 15, Curlew Close, Bishops Cleeve | | Tewkesbury | GL52 8HN | GR395754 | Freehold | | | | £45,700 | |
| 94005 | 16, Curlew Close, Bishops Cleeve | Gloucestershire | Tewkesbury | GL52 8HN | GR395754 | Freehold | Flat | 1 | EUV-SH | £33,100 | |
| 94006 | 17, Curlew Close, Bishops Cleeve | Gloucestershire | Tewkesbury | GL52 8HN | GR395754 | Freehold | Flat | 1 | EUV-SH | £35,200 | |
| 94143 | 1, Book Close, Paulton | Bristol | Bath & Ne Somerset | BS39 7AR | ST325749 | Freehold | Flat | 2 | EUV-SH | £61,578 | |
| 94144 | 2, Book Close, Paulton | Bristol | Bath & Ne Somerset | BS39 7AR | ST325749 | Freehold | House | 3 | EUV-SH | £59,200 | |
| 94145 | 3, Book Close, Paulton | Bristol | Bath & Ne Somerset | BS39 7AR | ST325749 | Freehold | House | 3 | EUV-SH | £57,600 | |
| 94164 | 4, Abbots Grange, Marcham | Oxfordshire | Vale Of White Horse | OX13 6PF | ON325302 | Freehold | House | 2 | EUV-SH | £104,700 | |
| 94165 | 6, Abbots Grange, Marcham | Oxfordshire | Vale Of White Horse | OX13 6PF | ON325302 | Freehold | House | 2 | EUV-SH | £87,300 | |
| 94166 | 12, Abbots Grange, Marcham | Oxfordshire | Vale Of White Horse | OX13 6PF | ON325302 | Freehold | House | 3 | EUV-SH | £147,161 | |
| 94167 | 14, Abbots Grange, Marcham | Oxfordshire | Vale Of White Horse | OX13 6PF | ON325302 | Freehold | House | 3 | EUV-SH | £145,687 | |
| 94168 | 16, Abbots Grange, Marcham | Oxfordshire | Vale Of White Horse | OX13 6PF | ON325302 | Freehold | House | 4 | EUV-SH | £164,069 | |
| 94169 | 18, Abbots Grange, Marcham | Oxfordshire | Vale Of White Horse | OX13 6PF | ON325302 | Freehold | House | 2 | EUV-SH | £123,215 | |
| 94170 | 20, Abbots Grange, Marcham | Oxfordshire | Vale Of White Horse | OX13 6PF | ON325302 | Freehold | House | 2 | EUV-SH | £121,409 | |
| 94290 | 1, Access House, Strawberry Hill | Berkshire | West Berkshire | RG14 1GE | BK472835 | Freehold | Flat | 1 | MV-T | | £134,029 |
| 94291 | 2, Access House, Strawberry Hill | Berkshire | West Berkshire | RG14 1GE | BK472835 | Freehold | Flat | 2 | MV-T | | £184,203 |
| 94292 | 3, Access House, Strawberry Hill | Berkshire | West Berkshire | RG14 1GE | BK472835 | Freehold | Flat | 1 | MV-T | | £131,516 |
| 94293 | 4, Access House, Strawberry Hill | Berkshire | West Berkshire | RG14 1GE | BK472835 | Freehold | Flat | 2 | MV-T | | £163,348 |
| 94294 | 5, Access House, Strawberry Hill | Berkshire | West Berkshire | RG14 1GE | BK472835 | Freehold | Flat | 2 | MV-T | | £166,698 |
| 94295 | 6, Access House, Strawberry Hill | Berkshire | West Berkshire | RG14 1GE | BK472835 | Freehold | Flat | 2 | MV-T | | £166,698 |
| 94296 | 7, Access House, Strawberry Hill | Berkshire | West Berkshire | RG14 1GE | BK472835 | Freehold | Flat | 1 | MV-T | | £134,029 |
| 94297 | 8, Access House, Strawberry Hill | Berkshire | West Berkshire | RG14 1GE | BK472835 | Freehold | Flat | 1 | MV-T | | £134,029 |
| 94298 | 9, Access House, Strawberry Hill | Berkshire | West Berkshire | RG14 1GE | BK472835 | Freehold | Flat | 1 | MV-T | | £130,678 |
| 94299 | 10, Access House, Strawberry Hill | Berkshire | West Berkshire | RG14 1GE | BK472835 | Freehold | Flat | 1 | MV-T | | £131,516 |
| 94300 | 11, Access House, Strawberry Hill | Berkshire | West Berkshire | RG14 1GE | BK472835 | Freehold | Flat | 2 | MV-T | | £165,023 |
| 94301 | 12, Access House, Strawberry Hill | Berkshire | West Berkshire | RG14 1GE | BK472835 | Freehold | Flat | 1 | MV-T | | £127,327 |
| 94302 | 14, Access House, Strawberry Hill | Berkshire | West Berkshire | RG14 1GE | BK472835 | Freehold | Flat | 2 | MV-T | | £154,971 |
| 94303 | 15, Access House, Strawberry Hill | Berkshire | West Berkshire | RG14 1GE | BK472835 | Freehold | Flat | 2 | MV-T | | £154,971 |
| 94304 | 16, Access House, Strawberry Hill | Berkshire | West Berkshire | RG14 1GE | BK472835 | Freehold | Flat | 2 | MV-T | | £163,348 |
| 94305 | 17, Access House, Strawberry Hill | Berkshire | West Berkshire | RG14 1GE | BK472835 | Freehold | Flat | 1 | MV-T | | £133,191 |
| 94306 | 18, Access House, Strawberry Hill | Berkshire | West Berkshire | RG14 1GE | BK472835 | Freehold | Flat | 1 | MV-T | | £125,652 |
| 94307 | 19, Access House, Strawberry Hill | Berkshire | West Berkshire | RG14 1GE | BK472835 | Freehold | Flat | 1 | MV-T | | £138,217 |
| 94308 | 20, Access House, Strawberry Hill | Berkshire | West Berkshire | RG14 1GE | BK472835 BK472835 | Freehold | Flat | 1 | MV-T | | £138,217 £131,516 |
| 94309 | 20, Access House, Strawberry Hill | Berkshire | West Berkshire | RG14 1GE | BK472835 BK472835 | Freehold | Flat | 2 | MV-T | | £166,698 |
| 94309 | | Berkshire | | RG14 1GE | BK472835 BK472835 | Freehold | Flat | 2 | MV-T | | £100,098 £129,003 |
| | 22, Access House, Strawberry Hill | | West Berkshire | | | | | | | | |
| 94311 | 23, Access House, Strawberry Hill | Berkshire | West Berkshire | RG14 1GE | BK472835 | Freehold | Flat | 2 | MV-T MV-T | | £154,971 |
| 94312 | 24, Access House, Strawberry Hill | Berkshire | West Berkshire | RG14 1GE | BK472835 | Freehold | Flat | 1 | | | £129,840 |
| 94313 | 25, Access House, Strawberry Hill | Berkshire | West Berkshire | RG14 1GE | BK472835 | Freehold | Flat | 2 | MV-T | | £167,536 |
| 94314 | 26, Access House, Strawberry Hill | Berkshire | West Berkshire | RG14 1GE | BK472835 | Freehold | Flat | 2 | MV-T | | £171,724 |
| 94315 | 27, Access House, Strawberry Hill | Berkshire | West Berkshire | RG14 1GE | BK472835 | Freehold | Flat | 2 | MV-T | | £166,698 |
| 94407 | 22, Woolner Road, Tadpole Garden Village | Wiltshire | Swindon | SN25 2QU | WT422554 | Freehold | House | 3 | EUV-SH | £90,400 | |
| 94408 | 23, Woolner Road, Tadpole Garden Village | Wiltshire | Swindon | SN25 2QU | WT422554 | Freehold | House | 2 | EUV-SH | £76,000 | |
| 94409 | 24, Woolner Road, Tadpole Garden Village | Wiltshire | Swindon | SN25 2QU | WT422554 | Freehold | House | 3 | EUV-SH | £90,400 | |
| 94410 | 25, Woolner Road, Tadpole Garden Village | Wiltshire | Swindon | SN25 2QU | WT422554 | Freehold | House | 3 | EUV-SH | £92,400 | |
| 94411 | 26, Woolner Road, Tadpole Garden Village | Wiltshire | Swindon | SN25 2QU | WT422554 | Freehold | House | 3 | EUV-SH | £92,400 | |

| JLL |
|---------------------------------------|
| Sovereign Housing Association Limited |
| Sovereign Housing Capital Plc |
| 31 October 2019 |
| |

| Inter-Kentand D Animal Mathema Market Condy Mathema Market Proceed Market Proceed Market Animal Market Discrete Discrete <thdiscrete< th=""> Discre D</thdiscrete<> | | | | | | | | | Bedroom | Basis of | | |
|---|----------------------|---|-----------------|---------------------|----------|--------------|------------------------|------------|---------|-----------|----------|----------|
| 94137. Alkaic.con. "paise Gales NikgeWitcheNameNameName1.NameNameNameNameName | New ActiveH Asset ID | Address | County | Local Authority | Postcode | Title Number | Freehold or Leasehold? | Asset Type | Numbers | Valuation | EUV-SH | MV-T |
| BALLSB. Milles Cons. Tables Concer MillerWilley and Milley and M | 94412 | 6, Millais Close, Tadpole Garden Village | Wiltshire | Swindon | SN25 2QW | WT422205 | Freehold | House | 4 | EUV-SH | £139,229 | |
| 9415 2, Main Conc, Tupbe Contex Migner Webber Source War2200 W127054 Freehald Hanse 2 FUXed Filter 9445 0, Main Conc, Tupber Contex Migner Wibber Source W12204 Freedal Hanse 2 EUX do Contex 9443 0, Main Conc, Tupber Contex Migner Wibber Source W12204 Freedal Hanse 2 EUX do E | 94413 | 7, Millais Close, Tadpole Garden Village | Wiltshire | Swindon | SN25 2QW | WT422205 | Freehold | House | 3 | EUV-SH | £109,385 | |
| 9415 27, Marka Coore, Tapalye Grinder Wilgher Wilsher Samedor 9322 SV WT2255 Freebod Name 2 PU/VA PREADD 9444 10, Marka Coore, Tapalye Grinder Wilgher Wilsher Samedor 312, SZV WT22554 Freebod Hass 3 PU/VA FREADD 9444 31, Marka Coore, Tapalye Grinder Wilgher Wilsher Samedor 312, SZV WT22554 Freebod Hass 3 PU/VA FREADD 9441 31, Marka Coore, Tapalye Grinder Wilgher Wilsher Samedor 912, SZV WT22554 Freebod Hass 3 PU/VA FREADD 9442 10, Marka Coore, Tapalye Grinder Wilgher Wilsher GS12, ZV WT22554 Freebod Hass 3 PU/VA FREADD 9450 11, Line Doore, Free Hampher Hart GS12, ZV WT3254 Freebod Hass 3 PU/VA FREADD 9450 11, Line Doore, Free Hampher Hart GS12, ZV WT3254 Freebod Hart | 94414 | 8, Millais Close, Tadpole Garden Village | Wiltshire | Swindon | SN25 2QW | WT422205 | Freehold | House | 4 | EUV-SH | £139,229 | |
| BALMBA, Matha (Low, Tapbe Garder Millige)Within (Low, Source)Source)SourceSource)Within (Low, Source)Source)PertudeNone2None17, 200MALMA (Low, Tapbe Garder Millige)Within (Low, Source)Source)NoneSource)None1 | 94415 | 28, Millais Close, Tadpole Garden Village | Wiltshire | Swindon | SN25 2QW | WT422554 | Freehold | House | 2 | EUV-SH | £78,000 | |
| Bit Al Strate of a price barler Migne Witthis Monder No.22 Witthis Period Honder 2 U/V Period 8443 A. Mallas Coox. Fragio Earler Migne Witthis Social One Social One Ferded Honder 6 Book | 94416 | 29, Millais Close, Tadpole Garden Village | Wiltshire | Swindon | SN25 2QW | WT422554 | Freehold | House | 2 | EUV-SH | £78,000 | |
| B410 D. Millackon, Tagles Gader Milging Mither Sworden SU2 300 V142254 Frendred Hooze 3 BU/3 B0320 SU2 300 J. Millackon, Tagles Gader Milging Millar Sworden SU2 300 Frendred Hooze 3 BU/3 BU/3 SU2 300 J. Landow, Gater Tagles Gader Milging Millar GU13 Frendred Hooze 3 BU/3 GU33 SU3 00 J. Landow, Reic Hampshre Hart GU13 Frendred Hooze 3 BU/3 GU33 SU3 00 J. Ling Dore, Reic Hampshre Hart GU13 Frendred Hooze 3 BU/3 EUX3 SU3 00 SU (Ling Dore, Reic Hampshre Hart GU13 Frendred Hooze 3 BU/3 BU/3 <td< td=""><td>94417</td><td>30, Millais Close, Tadpole Garden Village</td><td>Wiltshire</td><td>Swindon</td><td>SN25 2QW</td><td>WT422554</td><td>Freehold</td><td>House</td><td>2</td><td>EUV-SH</td><td>£78,000</td><td></td></td<> | 94417 | 30, Millais Close, Tadpole Garden Village | Wiltshire | Swindon | SN25 2QW | WT422554 | Freehold | House | 2 | EUV-SH | £78,000 | |
| 9443 31, Maila too, Targing Gadar Munga Within's Swords SU2 SU2 Precise Hoaze 3 BUX H58, SU2 8020 12, Oknowlands Hangkin's Tar Yally SU2 SU2 Frecise Hoaze 3 EUX EUX EUX EUX 8021 12, Inco fore, Submarro Hangkin's Hang Gu12 HP3186 Frecise Hoaze 2 EUX | 94418 | 31, Millais Close, Tadpole Garden Village | Wiltshire | Swindon | | WT422554 | Freehold | House | 2 | EUV-SH | £78,000 | |
| 94-2094-3094-3094-10094-70 <t< td=""><td>94419</td><td>32, Millais Close, Tadpole Garden Village</td><td>Wiltshire</td><td>Swindon</td><td>SN25 2QW</td><td>WT422554</td><td>Freehold</td><td>House</td><td>3</td><td>EUV-SH</td><td>£90,400</td><td></td></t<> | 94419 | 32, Millais Close, Tadpole Garden Village | Wiltshire | Swindon | SN25 2QW | WT422554 | Freehold | House | 3 | EUV-SH | £90,400 | |
| 9H70 12. Oktowa Cuios. Southangura Hampshire Test Value 9H70 HP4703 Predod House 3 EUX-95 658,200 9H70 1, Line Dine, Fract Hampshire Hart GUS 22 HP53306 Predod House 1 EUX-95 F55,458 9H70 1, Line Dine, Fract Hampshire Hart GUS 22 HP53306 Freehold House 2 EUX-95 F75,458 9H70 1, Line Dine, Fract Hampshire Hart GUS 22 HP53306 Freehold House 2 EUX-95 F78,327 9H70 Hart Hampshire Hart GUS 22 HP53306 Freehold House 3 EUX-95 F78,327 9H70 Hampshire Hart GUS 225 GUS 2455 | 94420 | 33, Millais Close, Tadpole Garden Village | Wiltshire | Swindon | SN25 2QW | WT422554 | Freehold | House | 3 | EUV-SH | £89,300 | |
| BABO Function Function Hund Columb Date Precision Precisio | 94421 | 34, Millais Close, Tadpole Garden Village | Wiltshire | Swindon | SN25 2QW | WT422554 | Freehold | House | 3 | EUV-SH | £90,400 | |
| B482 7, Lunc Diver, Flect. Hampbrin Hat GL 32 Hirs 2004 Freehold Nouse 1 LUN-39 Eds 20 B482 4, Lunc Diver, Flect. Hampbrin Hat GL 32 HIR33004 Freehold Hat C U.N.S Freehold Hat Hat GL 32 HIR33004 Freehold Hat Hat< | | | Hampshire | 1 | | | | House | | | | |
| 94828, Lunc Dive, FrechHumphireHurOut012, 22Hind StableFreeholdHonce2U.V.93P78, 25948411, Line Dive, FreiHang DiveHang DiveHurGUS 120HP33846HreeholdHonce2U.V.94(11, 11, 11, 11, 11, 11, 11, 11, 11, 11, | | | - | | | | | House | | | | |
| 948009, line rhow, fiert9, hor9, hor9, horse2, line rhow, fiert9, horse2, line rhow, fiert1, horse2, line rhow, fiert1, horse2, line rhow, fiert1, horse1, horse2, line rhow, fiert1, horse1, horse1, horse2, line rhow, fiert1, horse1, horse <td>94801</td> <td>7, Lime Drive, Fleet</td> <td>Hampshire</td> <td>Hart</td> <td>GU51 2XJ</td> <td>HP533046</td> <td>Freehold</td> <td>House</td> <td>1</td> <td>EUV-SH</td> <td>£64,898</td> <td></td> | 94801 | 7, Lime Drive, Fleet | Hampshire | Hart | GU51 2XJ | HP533046 | Freehold | House | 1 | EUV-SH | £64,898 | |
| 948611, lune Dws, PierlMampleMartC033 20MF3306FreeholdMoze2U, UR DWsF123, J73940710, June Dws, Pierl10, June Dws, Pierl10, June Dws, Pierl10, UR DWsFreeholdHause1UR J83, J73940710, June Dws, Det Comparison10, June Dws, Pierl10, UR DWsFreeholdHause1UR J83, J73940810, June Dws, Det Comparison10, UR DWs10, UR DWsFreeholdHause1UR J83, J73942810, June Tws, Det Comparison10, UR DWs10, UR DWs1UR J83, UR DWSIF HAU1UR J83, UR | 94802 | 8, Lime Drive, Fleet | Hampshire | Hart | | | | House | | EUV-SH | £78,875 | |
| 9405011, inc hue, fuertHampitrieHartGul3 20PH93040PrechedHouze2U, U, SPPH2450952382, Torgis Rost, FlectHampitrieHartGUS 12PH53020PrecholdHouze1GUS 40FlectHouze1GUS 40FlectHouzeHouze1GUS 40FlectHouzeHouzeHouzeHouzeHouze <td></td> <td>9, Lime Drive, Fleet</td> <td>Hampshire</td> <td>Hart</td> <td>GU51 2XJ</td> <td>HP533046</td> <td>Freehold</td> <td>House</td> <td>2</td> <td>EUV-SH</td> <td>£78,875</td> <td></td> | | 9, Lime Drive, Fleet | Hampshire | Hart | GU51 2XJ | HP533046 | Freehold | House | 2 | EUV-SH | £78,875 | |
| Bit Drag kask Fleet Humphrie Hat GUS1 HI MPG0220 Freehold Mass A EUV341 EUX340 9252 21, Juges Kout, Bot Z2, Storges Rue Gloucetershire Cheltenham GLS332 GR15332 Freehold Fitt 1 MV-T 9258 F1, Inner Hous, D2 25 Gregs Rue Gloucetershire Cheltenham GLS332 GR15332 Freehold Fitt 1 MV-T 9258 F1, Inner Hous, D2 25 Gregs Rue Gloucetershire Cheltenham GLS332 Freehold Fitt 1 MV-T 9259 F1, Inner Hous, D2 25 Gregs Rue Gloucetershire Cheltenham GLS332 GR15382 Freehold Fitt 1 MV-T 9259 F1, Inner Hous, D2 25 Gregs Rue Gloucetershire Cheltenham GLS332 GR15382 Freehold Fitt 1 MV-T 9250 F1, Inner Hous, D2 25 Gregs Rue Gloucetershire Cheltenham GLS332 GR15382 Freehold Hat 1 MV-T 9250 F1, Innexinoum, Sunthamar </td <td></td> <td>10, Lime Drive, Fleet</td> <td>Hampshire</td> <td>Hart</td> <td></td> <td>HP533046</td> <td></td> <td>House</td> <td>2</td> <td>EUV-SH</td> <td>£123,171</td> <td></td> | | 10, Lime Drive, Fleet | Hampshire | Hart | | HP533046 | | House | 2 | EUV-SH | £123,171 | |
| B2020 B2. Twens Roads. Fleet Hum pathie Hum C GLU 11 J IPERDB20 Freehold Hanner House. 70-25 Kenerges Pice Glucextentwins Cheltenham GLU 32 L GRU 32 L Greehold Freehold Field Field< | | 11, Lime Drive, Fleet | Hampshire | Hart | | | Freehold | House | | | | |
| 9258 F1, Joner Hous, 20-22 Storgers Prace Glocetershire Chelenham GLO 32 GR15892 Prechold Filt 1 MV-T 9328 F2, Joner Hous, 20-22 Storgers Prace Glocetershire Chelenham GLO 32 GR15892 Freehold Filt 1 MV-T 9328 F3, Jener Hous, 20-22 Storgers Prace Glocetershire Chelenham GLO 32 GR15892 Freehold Filt 1 MV-T 9328 F3, Jener Hous, 20-23 Storgers Prace Glocetershire Chelenham GLO 32 GR15892 Freehold Filt 1 MV-T 9329 F3, Jener Hous, 20-23 Storgers Prace Glocetershire Chelenham GLO 32 GR15892 Freehold Filt 1 MV-T 9329 J1, Javakberd Way, Suthmoor Glocetershire Chelenham GLO 32 GR159 NR13077 Freehold House 4 EU/S 4 E18, Storgers Filt 9330 J1, Javakberd Way, Suthmoor Glocetershire Vale O'White Hones OX13 SFP ON31077 Freehold House 4 EU/S 4 E18, Storgers Filt | 95028 | 80, Turgis Road, Fleet | Hampshire | Hart | GU51 1EJ | HP630820 | Freehold | House | 3 | EUV-SH | £112,500 | |
| 92387P1, Juner House, 20-22 Georges PlaceGlouc estenshineChellenhamGLSD 3ZGRLSB32PrecholdFilt1MVT92387F1, Juner House, 20-22 Georges PlaceGlouc estenshineChellenhamGLSD 3ZGRLSB32FreeholdFilt1MVT92380F5, Juner House, 20-22 Georges PlaceGlouc estenshineChellenhamGLSD 3ZGRLSB32FreeholdFilt1MVT92391F7, Juner House, 20-22 Georges PlaceGlouc estenshineChellenhamGLSD 3ZGRLSB32FreeholdFilt1MVT92392F7, Juner House, 20-22 Georges PlaceGlouc estenshineChellenhamGLSD 3ZGRLSB32FreeholdFilt1MVT92393F7, Juner House, 20-22 Georges PlaceGlouc estenshineChellenhamGLSD 3ZGRLSB32FreeholdFilt1MVT92394F1, Juner House, 20-22 Georges PlaceGlouc estenshineChellenhamGLSD 3ZGRLSB32FreeholdFilt1MUT92395F1, Juner House, 20-22 Georges PlaceGlouc estenshineChellenhamGLSD 3ZGRLSB32FreeholdHouse4ELVSHELSS93304F1, Avakbeard Way, SouthmoorGlodrothineVale O'White HouseOLSS FPORJD 7ZFreeholdHouse3ELVSHELVSHELSS93304F1, Avakbeard Way, SouthmoorGlodrothineVale O'White HouseOLSS FPORJD 7ZFreeholdHouse4ELVSHELVSHELVSHELVSH< | 95029 | 82, Turgis Road, Fleet | Hampshire | Hart | GU51 1EJ | HP630820 | Freehold | House | 1 | EUV-SH | £56,700 | |
| 95.28Freehold< | 95285 | F1, Jenner House, 20-22 St Georges Place | Gloucestershire | Cheltenham | GL50 3JZ | GR163892 | Freehold | Flat | 1 | MV-T | | £113,087 |
| 9528Finder Mouz, 20.23 Gam, PlaceGloucetershipe CheenshamGL03 JZGR16382FreeholFildFildIMYT9529Fi, Jener Houz, 20.23 Gam, PlaceGloucetershipe GloucetershipeChelenhamGL03 JZGR16382FreeholFildIMYT9529Fi, Jener Houz, 20.23 Gam, PlaceGloucetershipe GloucetershipeChelenhamGL03 JZGR16382FreeholFildIMYT9529Fi, Jener Houz, 20.23 Gam, PlaceGloucetershipe GloucetershipeChelenhamGL03 JZGR16382FreeholHouzIMYT9529Fi, Hawkbeard Wa, SuthmorOdordshimValo V White HonsOL33 FPON31077FreeholHouzIEUV3E18,059530Fi, Hawkbeard Wa, SuthmorOdordshimValo V White HonsOL33 FPON31077FreeholHouzIEUV3E18,0595304Fi, Hawkbeard Wa, SuthmorOdordshimValo V White HonsOL33 FPON31077FreeholHouzIEUV3E13,4595305Fi, Hawkbeard Wa, SuthmorOdordshimValo V White HonsOL33 FPON31077FreeholHouzIEUV3E13,4595306Fi, Hawkbeard Wa, SuthmorOdordshimValo V White HonsOL33 FPON31077FreeholHouzIEUV3E13,4595307Fi, Hawkbeard Wa, SuthmorOdordshimValo V White HonsOL33 FPON31077FreeholHouzIEUV3E13,4595308Fi, Haw | | F2, Jenner House, 20-22 St Georges Place | Gloucestershire | Cheltenham | | GR163892 | Freehold | Flat | 2 | MV-T | | £142,406 |
| 95290 Figure Houx, 2023 George Nace Gloucettrehine Choltenham GL0 237 GR12892 Field Fild 1 MVT 95291 Fi, Jenner Houx, 2023 George Nace Gloucettrehine CH0 130 GR12892 Freehold Fild 1 MVT 95292 Fi, Jenner Houx, 2023 George Nace Gloucettrehine CH0 133 GR12892 Freehold Fild 40 EU-S1 T1283 95292 I, Hawkbeard Way, Southmoor Odrodxhine Vial Of White Hone OX33 JP ON810787 Freehold House 4 EU-S1 E168,051 95301 A, Hawkbeard Way, Southmoor Odrodxhine Vial Of White Hone OX33 JP ON810787 Freehold House 3 EU-S1 E168,051 95302 A, Hawkbeard Way, Southmoor Odrodxhine Vial Of White Hone OX33 JP ON810787 Freehold House 3 EU-S1 E168,051 95304 6, Hawkbeard Way, Southmoor Odrodxhine Vial Of White Hone OX33 JP ON81077 Freehold House 3 EU-S1 E168,051 95304 6, Hawkbeard Way, Southmoor </td <td></td> <td>F3, Jenner House, 20-22 St Georges Place</td> <td>Gloucestershire</td> <td>Cheltenham</td> <td></td> <td></td> <td>Freehold</td> <td></td> <td>1</td> <td></td> <td></td> <td>£106,385</td> | | F3, Jenner House, 20-22 St Georges Place | Gloucestershire | Cheltenham | | | Freehold | | 1 | | | £106,385 |
| 9520Fixeder House, 2023 Clearges PikeGloucestervine CheltenhamGL9312GR13832FreeholdFixeder FreeholdFixed FreeholdFixeder FreeholdFixeder FreeholdFixeder FreeholdFixeder FreeholdFixeder FreeholdFixeder FreeholdFixeder FreeholdFixeder FreeholdFixeder FreeholdFixeder FreeholdFixeder FreeholdFixeder FreeholdFixeder FreeholdFixeder FreeholdFixeder FreeholdFixeder FreeholdFixeder FreeholdFixeder Fixeder FreeholdFixeder Fixeder FixederFixeder Fixeder FixederFixeder Fixeder FixederFixeder Fi | 95288 | F4, Jenner House, 20-22 St Georges Place | Gloucestershire | Cheltenham | GL50 3JZ | GR163892 | Freehold | Flat | 1 | MV-T | | £113,087 |
| 9521Pickner House, 2023 Scaeges Pice GlocestervilleGlocesterville ChelenhamGLO 312GR16382PrecholdFick Fick FickMitMit9523Fickender Mouse, 2023 Scaeges Pice GlocestervilleOdrdsthireValle Ollwhite HorseOX3 SFOX30787FreeholdHouse4USV8Ta3283953012, Hawkbeard Way, SouthmoorOdrdsthireValle Ollwhite HorseOX3 SFOX30787FreeholdHouse4USV8Ta3283953024, Hawkbeard Way, SouthmoorOdrdsthireValle Ollwhite HorseOX3 SFOX30787FreeholdHouse3USV8Ta3383953046, Hawkbeard Way, SouthmoorOdrdsthireValle Ollwhite HorseOX3 SFOX30787FreeholdHouse3USV8Ta3383953057, Hawkbeard Way, SouthmoorOdrdsthireValle Ollwhite HorseOX3 SFOX30787FreeholdHouse3USV8Ta3383953068, Hawkbeard Way, SouthmoorOdrdsthireValle Ollwhite HorseOX3 SFOX30787FreeholdHouse3USV8Ta3383953079, Hawkbeard Way, SouthmoorOdrdsthireValle Ollwhite HorseOX3 SFOX30787FreeholdHouse3USV8Ta33839530811, Hawkbeard Way, SouthmoorOdrdsthireValle Ollwhite HorseOX3 SFOX30787FreeholdHouse2USV8Ta33839531411, Hawkbeard Way, SouthmoorOdrdsthireValle Ollwhite HorseOX3 SFOX30787 <td>95289</td> <td>F5, Jenner House, 20-22 St Georges Place</td> <td>Gloucestershire</td> <td>Cheltenham</td> <td>GL50 3JZ</td> <td>GR163892</td> <td>Freehold</td> <td>Flat</td> <td>1</td> <td>MV-T</td> <td></td> <td>£115,662</td> | 95289 | F5, Jenner House, 20-22 St Georges Place | Gloucestershire | Cheltenham | GL50 3JZ | GR163892 | Freehold | Flat | 1 | MV-T | | £115,662 |
| 9522 1, Hawkbeard Way, Southmoor Gluce extending GLG 302 GRG 3827 Prechol Fat 2 ML** 95299 1, Hawkbeard Way, Southmoor Oxfordshine Vale Of White Hone 0X3 5FP ON310727 Freehold House 4 EUVS4 EL60,51 95301 3, Hawkbeard Way, Southmoor Oxfordshine Vale Of White Hone 0X3 5FP ON310727 Freehold House 4 EUVS4 EL60,51 95302 4, Hawkbeard Way, Southmoor Oxfordshine Vale Of White Hone 0X3 5FP ON310727 Freehold House 4 EUVS4 EL82,84 95305 5, Hawkbeard Way, Southmoor Oxfordshine Vale Of White Hone 0X3 5FP ON310787 Freehold House 4 EUVS4 EL43,857 95305 7, Hawkbeard Way, Southmoor Oxfordshine Vale Of White Hone 0X3 5FP ON310787 Freehold House 4 EUVS4 EL32,847 95306 1, Hawkbeard Way, Southmoor Oxfordshine Vale Of White Hone 0X3 5FP ON310787 Freehold House 4 EUVS4 EL32,847 | 95290 | F6, Jenner House, 20-22 St Georges Place | Gloucestershire | Cheltenham | GL50 3JZ | GR163892 | Freehold | Flat | 1 | MV-T | | £113,087 |
| 952901, lawikbeard Way, SouthmorOrd offshineVale Of White HorseOX13 SFPON310787FreeholdHouse4EUX-94E178.051953013, lawikbeard Way, SouthmorOrd offshineVale Of White HorseOX13 SFPON310787FreeholdHouse4EUX-94E189.051953024, lawikbeard Way, SouthmorOrd offshineVale Of White HorseOX13 SFPON310787FreeholdHouse3EUX-94E18.283953046, lawikbeard Way, SouthmorOrd offshineVale Of White HorseOX13 SFPON310787FreeholdHouse3EUX-94E14.383953057, Hawikbeard Way, SouthmorOrd offshineVale Of White HorseOX13 SFPON310787FreeholdHouse2EUX-94E14.383953068, lawikbeard Way, SouthmorOrd offshineVale Of White HorseOX13 SFPON310787FreeholdHouse2EUX-94E12.947953079, Hawikbeard Way, SouthmorOrd offshineVale Of White HorseOX13 SFPON310787FreeholdHouse2EUX-94E12.9479530810, Hawikbeard Way, SouthmorOrd offshineVale Of White HorseOX13 SFPON310787FreeholdHouse2EUX-94E12.9479530411, Hawikbeard Way, SouthmorOffordshineVale Of White HorseOX13 SFPON310787FreeholdHouse2EUX-94E12.9479531412, Hawikbeard Way, SouthmorOffordshineVale Of White HorseOX | 95291 | F7, Jenner House, 20-22 St Georges Place | Gloucestershire | Cheltenham | GL50 3JZ | GR163892 | Freehold | Flat | 1 | MV-T | | £106,385 |
| 95301 2, Hawkbeard Way, Southmoor Oxfordshire Vale Of White Horse OX13 5FP | 95292 | F8, Jenner House, 20-22 St Georges Place | Gloucestershire | Cheltenham | GL50 3JZ | GR163892 | Freehold | Flat | 2 | MV-T | | £139,893 |
| 9301 3, Hawkberd Way, Southmoor Orderdshire Vale Of White Horse 0X13 5FP 0X131077 Freehold House 4 EUV-5H E132.81 95302 4, Hawkbeard Way, Southmoor Orderdshire Vale Of White Horse 0X13 5FP 0X131077 Freehold House 3 EUV-5H E132.857 95305 7, Hawkbeard Way, Southmoor Orderdshire Vale Of White Horse 0X13 5FP 0X131077 Freehold House 3 EUV-5H E143.857 95305 7, Hawkbeard Way, Southmoor Orderdshire Vale Of White Horse 0X13 5FP 0X131077 Freehold House 3 EUV-5H E143.857 95305 8, Hawkbeard Way, Southmoor Orderdshire Vale Of White Horse 0X13 5FP 0X13077 Freehold House 2 EUV-5H E143.857 95307 19, Hawkbeard Way, Southmoor Orderdshire Vale Of White Horse 0X13 5FP 0X13077 Freehold House 2 EUV-5H E123.967 95309 11, Hawkbeard Way, Southmoor Orderdshire Vale Of White Horse 0X13 5FP 0X13077 Freehold House | 95299 | 1, Hawksbeard Way, Southmoor | Oxfordshire | Vale Of White Horse | OX13 5FP | ON310787 | Freehold | House | 4 | EUV-SH | £178,328 | |
| 95302 4, Hawkbeard Way, Southmoor Oxfordshire Vale Of White Horse 0X13 5PP 0N310787 Freehold House 4 EUV-SH E182,844 95304 6, Hawkbeard Way, Southmoor Oxfordshire Vale Of White Horse 0X13 5PP 0N310787 Freehold House 3 EUV-SH E143,857 95305 7, Hawkbeard Way, Southmoor Oxfordshire Vale Of White Horse 0X13 5PP 0N310787 Freehold House 3 EUV-SH E143,857 95305 8, Hawkbeard Way, Southmoor Oxfordshire Vale Of White Horse 0X13 5PP 0N310787 Freehold House 2 EUV-SH E122,347 95305 11, Awkbeard Way, Southmoor Oxfordshire Vale Of White Horse 0X13 5PP 0N310787 Freehold House 2 EUV-SH E122,347 95305 11, Awkbeard Way, Southmoor Oxfordshire Vale Of White Horse 0X13 5PP 0N310787 Freehold House 2 EUV-SH E122,347 95314 15, Hawkbeard Way, Southmoor Oxfordshire Vale Of White Horse 0X13 5PP 0N310787 Freehold House | 95300 | 2, Hawksbeard Way, Southmoor | Oxfordshire | Vale Of White Horse | OX13 5FP | ON310787 | Freehold | House | 4 | EUV-SH | £169,051 | |
| 95304 5, Hawkbeard Way, Southmoor Oxfordshire Vale Of White Horse OX13 SPP ON130787 Freehold House 3 EUV-SH E143,857 95305 7, Hawkbeard Way, Southmoor Oxfordshire Vale Of White Horse OX13 SPP ON110787 Freehold House 3 EUV-SH E143,857 95305 8, Hawkbeard Way, Southmoor Oxfordshire Vale Of White Horse OX13 SPP ON110787 Freehold House 3 EUV-SH E143,857 95305 9, Hawkbeard Way, Southmoor Oxfordshire Vale Of White Horse OX13 SPP ON110787 Freehold House 2 EUV-SH E127,947 95309 11, Hawkbeard Way, Southmoor Oxfordshire Vale Of White Horse OX13 SPP ON110787 Freehold House 2 EUV-SH E127,947 95309 11, Hawkbeard Way, Southmoor Oxfordshire Vale Of White Horse OX13 SPP ON310787 Freehold House 2 EUV-SH E127,947 95313 13, Hawkbeard Way, Southmoor Oxfordshire Vale Of White Horse OX13 SPP ON310787 Freehold House <td>95301</td> <td>3, Hawksbeard Way, Southmoor</td> <td>Oxfordshire</td> <td>Vale Of White Horse</td> <td>OX13 5FP</td> <td>ON310787</td> <td>Freehold</td> <td>House</td> <td>4</td> <td>EUV-SH</td> <td>£169,051</td> <td></td> | 95301 | 3, Hawksbeard Way, Southmoor | Oxfordshire | Vale Of White Horse | OX13 5FP | ON310787 | Freehold | House | 4 | EUV-SH | £169,051 | |
| 95304 6, Hawkabeard Way, Southmoor Odrodshire Vale Of White Horse 0X13 SFP 0N310787 Freehold House 3 EUV-SH £143,857 95305 7, Hawkabeard Way, Southmoor Odrodshire Vale Of White Horse 0X13 SFP ON310787 Freehold House 3 EUV-SH £143,857 95305 9, Hawkabeard Way, Southmoor Odrodshire Vale Of White Horse 0X13 SFP ON310787 Freehold House 2 EUV-SH £124,857 95305 10, Hawkabeard Way, Southmoor Odrodshire Vale Of White Horse 0X13 SFP ON310787 Freehold Flat 1 EUV-SH £127,947 95305 11, Hawkabeard Way, Southmoor Odrodshire Vale Of White Horse 0X13 SFP ON310787 Freehold Flat 1 EUV-SH £123,947 95310 11, Hawkabeard Way, Southmoor Odrodshire Vale Of White Horse 0X13 SFP ON310787 Freehold House 2 EUV-SH £123,947 95312 18, Hawkabeard Way, Southmoor Odrodshire Vale Of White Horse 0X13 SFP ON310787 Freehold House <td>95302</td> <td>4, Hawksbeard Way, Southmoor</td> <td>Oxfordshire</td> <td>Vale Of White Horse</td> <td>OX13 5FP</td> <td>ON310787</td> <td>Freehold</td> <td>House</td> <td>4</td> <td>EUV-SH</td> <td>£182,814</td> <td></td> | 95302 | 4, Hawksbeard Way, Southmoor | Oxfordshire | Vale Of White Horse | OX13 5FP | ON310787 | Freehold | House | 4 | EUV-SH | £182,814 | |
| 933057, Hawksbeard Way, SouthmoorOxfordshireVale Of White Horse0X13 SFP0N310787FreeholdHouse3EUV-SH£143,857933068, Hawksbeard Way, SouthmoorOxfordshireVale Of White Horse0X13 SFP0N310787FreeholdHouse2EUV-SH£127,9479530810, Hawksbeard Way, SouthmoorOxfordshireVale Of White Horse0X13 SFP0N310787FreeholdHouse2EUV-SH£127,9479530911, Hawksbeard Way, SouthmoorOxfordshireVale Of White Horse0X13 SFP0N310787FreeholdHouse2EUV-SH£127,9479530911, Hawksbeard Way, SouthmoorOxfordshireVale Of White Horse0X13 SFP0N310787FreeholdHouse2EUV-SH£113,0009531117, Hawksbeard Way, SouthmoorOxfordshireVale Of White Horse0X13 SFP0N310787FreeholdHouse2EUV-SH£125,9649531218, Hawksbeard Way, SouthmoorOxfordshireVale Of White Horse0X13 SFP0N310787FreeholdHouse2EUV-SH£125,9649531420, Hawksbeard Way, SouthmoorOxfordshireVale Of White Horse0X13 SFP0N310787FreeholdHouse2EUV-SH£125,9649531421, Hawksbeard Way, SouthmoorOxfordshireVale Of White Horse0X13 SFP0N310787FreeholdHouse2EUV-SH£125,9649531421, Hawksbeard Way, SouthmoorOxfordshireVale Of White Ho | 95303 | 5, Hawksbeard Way, Southmoor | Oxfordshire | Vale Of White Horse | OX13 5FP | ON310787 | Freehold | House | 3 | EUV-SH | £143,857 | |
| B35008, Hawkbeard Way, SouthmoorOxford ShireVale Of White HorseOX13 SFPOX13 SFPOX13 OP7FreeholdHouse3EUV-SHE143, B57953071, Hawkbeard Way, SouthmoorOxford ShireVale Of White HorseOX13 SFPOX13 SFPOX13 OP7FreeholdHouse2EUV-SHE127, 9479530811, Hawkbeard Way, SouthmoorOxford ShireVale Of White HorseOX13 SFPOX13 SFPOX13 OP7FreeholdHouse2EUV-SHE127, 9479531011, Hawkbeard Way, SouthmoorOxford ShireVale Of White HorseOX13 SFPOX13 OP7FreeholdHouse2EUV-SHE137, 9939531213, Hawkbeard Way, SouthmoorOxford ShireVale Of White HorseOX13 SFPOX310787FreeholdHouse2EUV-SHE125, 9649531420, Hawkbeard Way, SouthmoorOxford ShireVale Of White HorseOX13 SFPOX310787FreeholdHouse2EUV-SHE125, 9649531420, Hawkbeard Way, SouthmoorOxford ShireVale Of White HorseOX13 SFPOX310787FreeholdHouse2EUV-SHE125, 9649531421, Hawkbeard Way, SouthmoorOxford ShireVale Of White HorseOX13 SFPOX310787FreeholdHouse2EUV-SHE125, 9649531421, Hawkbeard Way, SouthmoorOxford ShireVale Of White HorseOX13 SFPOX310787FreeholdHouse2EUV-SHE125, 9649531521, Hawkbeard | 95304 | 6, Hawksbeard Way, Southmoor | Oxfordshire | Vale Of White Horse | OX13 5FP | ON310787 | Freehold | House | 3 | EUV-SH | £143,857 | |
| 999Hawkbeard Way, SouthmoorOxfordshireVale Of White HorseOX13 SFPON310787FreeholdHouse2EUV-SHE127.9479530810, Hawkbeard Way, SouthmoorOxfordshireVale Of White HorseOX13 SFPON310787FreeholdHouse2EUV-SHE87.9939531016, Hawkbeard Way, SouthmoorOxfordshireVale Of White HorseOX13 SFPON310787FreeholdHouse2EUV-SHE87.9939531117, Hawkbeard Way, SouthmoorOxfordshireVale Of White HorseOX13 SFPON310787FreeholdHouse2EUV-SHE125.9629531319, Hawkbeard Way, SouthmoorOxfordshireVale Of White HorseOX13 SFPON310787FreeholdHouse2EUV-SHE125.9629531420, Hawkbeard Way, SouthmoorOxfordshireVale Of White HorseOX13 SFPON310787FreeholdHouse2EUV-SHE125.9629531420, Hawkbeard Way, SouthmoorOxfordshireVale Of White HorseOX13 SFPON310787FreeholdHouse3EUV-SHE125.9629531421, Hawkbeard Way, SouthmoorOxfordshireVale Of White HorseOX13 SFPON310787FreeholdHouse3EUV-SHE125.9629531521, Hawkbeard Way, SouthmoorOxfordshireVale Of White HorseOX13 SFPON310787FreeholdHouse3EUV-SHE125.9629531621, Hawkbeard Way, SouthmoorOxfordshireVale Of White | 95305 | 7, Hawksbeard Way, Southmoor | Oxfordshire | Vale Of White Horse | OX13 5FP | ON310787 | Freehold | House | 3 | EUV-SH | £143,863 | |
| 9530810, Hawksbeard Way, SouthmoorOxfordshireVale Of White HorseOX13 SFPON310787FreeholdHouse2EUV-SH6727,9479530911, Hawksbard Way, SouthmoorOxfordshireVale Of White HorseOX13 SFPON310787FreeholdHouse2EUV-SH6737,9339531016, Hawksbard Way, SouthmoorOxfordshireVale Of White HorseOX13 SFPON310787FreeholdHouse2EUV-SH6131,0009531217, Hawksbard Way, SouthmoorOxfordshireVale Of White HorseOX13 SFPON310787FreeholdHouse2EUV-SH6125,9629531319, Hawksbard Way, SouthmoorOxfordshireVale Of White HorseOX13 SFPON310787FreeholdHouse2EUV-SH6125,9629531420, Hawksbeard Way, SouthmoorOxfordshireVale Of White HorseOX13 SFPON310787FreeholdHouse2EUV-SH6125,9629531521, Hawksbeard Way, SouthmoorOxfordshireVale Of White HorseOX13 SFPON310787FreeholdHouse2EUV-SH6125,9629531622, Hawksbeard Way, SouthmoorOxfordshireVale Of White HorseOX13 SFPON310787FreeholdHouse2EUV-SH6125,96295608F12 Millais CloseWay, SouthmoorOxfordshireVale Of White HorseOX13 SFPON310787FreeholdHat1EUV-SH674,25395609F2 Millais CloseWay, SouthmoorOxfordshire | 95306 | 8, Hawksbeard Way, Southmoor | Oxfordshire | Vale Of White Horse | OX13 5FP | ON310787 | Freehold | House | 3 | EUV-SH | £143,857 | |
| 953011, Hawkbeard Way, SouthmoorOxfordshireVale Of White HorseOX13 5FPON310787FreeholdFlat1EUV-SHE87,9939531016, Hawkbeard Way, SouthmoorOxfordshireVale Of White HorseOX13 5FPON310787FreeholdHouse2EUV-SHE113,0009531117, Hawkbeard Way, SouthmoorOxfordshireVale Of White HorseOX13 5FPON310787FreeholdHouse2EUV-SHE125,9939531319, Hawkbeard Way, SouthmoorOxfordshireVale Of White HorseOX13 5FPON310787FreeholdHouse2EUV-SHE125,9639531420, Hawkbeard Way, SouthmoorOxfordshireVale Of White HorseOX13 5FPON310787FreeholdHouse3EUV-SHE125,9649531521, Hawkbeard Way, SouthmoorOxfordshireVale Of White HorseOX13 5FPON310787FreeholdHouse3EUV-SHE125,9649531621, Hawkbeard Way, SouthmoorOxfordshireVale Of White HorseOX13 5FPON310787FreeholdHouse3EUV-SHE125,9649531621, Hawkbeard Way, SouthmoorOxfordshireVale Of White HorseOX13 5FPON310787FreeholdHouse4EUV-SHE125,9649531621, Hawkbeard Way, SouthmoorOxfordshireVale Of White HorseOX13 5FPON310787FreeholdHauEUV-SHE74,5739561022, Pillialis CloseWillialis CloseWillishireSwindonSN25 20W </td <td>95307</td> <td>9, Hawksbeard Way, Southmoor</td> <td>Oxfordshire</td> <td>Vale Of White Horse</td> <td>OX13 5FP</td> <td>ON310787</td> <td>Freehold</td> <td>House</td> <td>2</td> <td>EUV-SH</td> <td>£127,947</td> <td></td> | 95307 | 9, Hawksbeard Way, Southmoor | Oxfordshire | Vale Of White Horse | OX13 5FP | ON310787 | Freehold | House | 2 | EUV-SH | £127,947 | |
| 9531016, Hawksbeard Way, SouthmoorOxfordshireVale Of White Horse0X13 5FP0N310787FreeholdHouse2EUV-SHf113,0009531117, Hawksbeard Way, SouthmoorOxfordshireVale Of White Horse0X13 5FP0N310787FreeholdHouse2EUV-SHf13,0009531319, Hawksbeard Way, SouthmoorOxfordshireVale Of White Horse0X13 5FP0N310787FreeholdHouse2EUV-SHf127,9629531420, Hawksbeard Way, SouthmoorOxfordshireVale Of White Horse0X13 5FP0N310787FreeholdHouse2EUV-SHf125,9629531521, Hawksbeard Way, SouthmoorOxfordshireVale Of White Horse0X13 5FP0N310787FreeholdHouse3EUV-SHf125,9629531622, Hawksbeard Way, SouthmoorOxfordshireVale Of White Horse0X13 5FP0N310787FreeholdHouse3EUV-SHf145,86295508F19 Millais CloseWitshireSwindonSN25 20WW142205FreeholdFlat1EUV-SHf74,25395610F39 Millais CloseWitshireSwindonSN25 20WW142205FreeholdFlat1EUV-SHf74,25395611F49 Millais CloseFlatIEUV-SHEX,453EX,453F74,253F74,25395612F59 Millais CloseFreeholdFlatIEUV-SHF74,253F74,25395614F79 Millais Close Tadpole Garden Village SwindonSN25 20 | 95308 | 10, Hawksbeard Way, Southmoor | Oxfordshire | | OX13 5FP | ON310787 | Freehold | House | 2 | EUV-SH | £127,947 | |
| 9531117, Hawksbeard Way, SouthmoorOxfordshireVale Of White HorseOX13 SFPON310787FreeholdHouse2EUV-SH£113,0009531319, Hawksbeard Way, SouthmoorOxfordshireVale Of White HorseOX13 SFPON310787FreeholdFlat1EUV-SH£87,9939531319, Hawksbeard Way, SouthmoorOxfordshireVale Of White HorseOX13 SFPON310787FreeholdHouse2EUV-SH£125,9629531420, Hawksbeard Way, SouthmoorOxfordshireVale Of White HorseOX13 SFPON310787FreeholdHouse3EUV-SH£125,9629531521, Hawksbeard Way, SouthmoorOxfordshireVale Of White HorseOX13 SFPON310787FreeholdHouse3EUV-SH£145,9629531621, Hawksbeard Way, SouthmoorOxfordshireVale Of White HorseOX13 SFPON310787FreeholdHouse3EUV-SH£145,9629531621, Hawksbeard Way, SouthmoorOxfordshireVale Of White HorseOX13 SFPON310787FreeholdHouse3EUV-SH£145,96295610F19 Millaic CloseMay, SouthmoorOxfordshireSwindonSN25 2QWW142205FreeholdFlat1EUV-SH£74,53395611F49 Millaic CloseMiltshireSwindonSN25 2QWW142205FreeholdFlat1EUV-SH£74,53395612F59 Millaic CloseMillaic GloseWiltshireSwindonSN25 2QWW142205< | 95309 | 11, Hawksbeard Way, Southmoor | Oxfordshire | Vale Of White Horse | OX13 5FP | ON310787 | Freehold | Flat | 1 | EUV-SH | £87,993 | |
| 9531218, Hawksbeard Way, Southmoor0xfordshireVale Of White Horse0X13 5FP0N310787FreeholdFlat1EUV-SH£87,9939531319, Hawksbeard Way, Southmoor0xfordshireVale Of White Horse0X13 5FP0N310787FreeholdHouse2EUV-SH£125,9629531420, Hawksbeard Way, Southmoor0xfordshireVale Of White Horse0X13 5FP0N310787FreeholdHouse3EUV-SH£125,9629531521, Hawksbeard Way, Southmoor0xfordshireVale Of White Horse0X13 5FP0N310787FreeholdHouse4EUV-SH£125,9629561622, Hawksbeard Way, Southmoor0xfordshireVale Of White Horse0X13 5FP0N310787FreeholdHouse4EUV-SH£145,86295608F19 Millais CloseMiltshireSwindonSN25 2QWWT42205FreeholdFlat1EUV-SH£74,25395610F39 Millais CloseMiltshireSwindonSN25 2QWWT42205FreeholdFlat1EUV-SH£74,25395613F69 Millais CloseWiltshireSwindonSN25 2QWWT42205FreeholdFlat1EUV-SH£74,25395614F79 Millais CloseMiltshireSwindonSN25 2QWWT42205FreeholdFlat1EUV-SH£74,25395615F89 Millais CloseMiltshireSwindonSN25 2QWWT42205FreeholdFlat1EUV-SH£74,25395614F79 | 95310 | 16, Hawksbeard Way, Southmoor | Oxfordshire | Vale Of White Horse | OX13 5FP | ON310787 | Freehold | House | 2 | EUV-SH | £113,000 | |
| 9531319, Hawksbeard Way, SouthmoorOxfordshireVale Of White HorseOX13 SFPON310787FreeholdHouse2EUV-SH£125,9629531420, Hawksbeard Way, SouthmoorOxfordshireVale Of White HorseOX13 SFPON310787FreeholdHouse2EUV-SH£125,9629531521, Hawksbeard Way, SouthmoorOxfordshireVale Of White HorseOX13 SFPON310787FreeholdHouse4EUV-SH£169,0519531622, Hawksbeard Way, SouthmoorOxfordshireVale Of White HorseOX13 SFPON310787FreeholdHouse4EUV-SH£169,05195608F1 9 Millais CloseWiltshireSwindonSN25 2QWWT42205FreeholdFlat1EUV-SH£74,25395610F3 9 Millais CloseWiltshireSwindonSN25 2QWWT42205FreeholdFlat1EUV-SH£74,25395611F4 9 Millais CloseWiltshireSwindonSN25 2QWWT42205FreeholdFlat1EUV-SH£74,25395613F6 9 Millais CloseWiltshireSwindonSN25 2QWWT42205FreeholdFlat1EUV-SH£74,25395614F7 9 Millais CloseWiltshireSwindonSN25 2QWWT42205FreeholdFlat1EUV-SH£74,25395615F8 9 Millais CloseAlgo IG acden Village SwindonSN25 2QWWT42205FreeholdFlat1EUV-SH£74,25395616F9 9 Millais Close T | 95311 | 17, Hawksbeard Way, Southmoor | Oxfordshire | Vale Of White Horse | OX13 5FP | ON310787 | Freehold | House | 2 | EUV-SH | £113,000 | |
| 9531420, Hawksbeard Way, SouthmoorOxfordshireVale Of White HorseOX13 SFPON310787FreeholdHouse2EUV-SHÉ125,9649531521, Hawksbeard Way, SouthmoorOxfordshireVale Of White HorseOX13 SFPON310787FreeholdHouse3EUV-SHÉ145,8629531622, Hawksbeard Way, SouthmoorOxfordshireVale Of White HorseOX13 SFPON310787FreeholdHouse3EUV-SHÉ145,86295608F19 Millais CloseWitshireSwindonSN25 2QWWT422205FreeholdFlat1EUV-SHÉ74,25395610F3 9 Millais CloseWitshireSwindonSN25 2QWWT422205FreeholdFlat1EUV-SHÉ74,25395611F49 Millais CloseWitshireSwindonSN25 2QWWT42205FreeholdFlat1EUV-SHÉ74,25395612F59 Millais CloseWitshireSwindonSN25 2QWWT42205FreeholdFlat1EUV-SHÉ74,25395613F69 Millais CloseWitshireSwindonSN25 2QWWT42205FreeholdFlat1EUV-SHÉ74,25395614F79 Millais CloseWitshireSwindonSN25 2QWWT42205FreeholdFlat1EUV-SHÉ74,25395615F89 Millais CloseWitshireSwindonSN25 2QWWT42205FreeholdFlat1EUV-SHÉ74,25395616F99 Millais CloseFlat1EUV-SH <td< td=""><td>95312</td><td>18, Hawksbeard Way, Southmoor</td><td>Oxfordshire</td><td>Vale Of White Horse</td><td>OX13 5FP</td><td>ON310787</td><td>Freehold</td><td>Flat</td><td>1</td><td>EUV-SH</td><td>£87,993</td><td></td></td<> | 95312 | 18, Hawksbeard Way, Southmoor | Oxfordshire | Vale Of White Horse | OX13 5FP | ON310787 | Freehold | Flat | 1 | EUV-SH | £87,993 | |
| 9531521, Hawksbeard Way, SouthmoorOxfordshireVale Of White HorseOX13 5FPON310787FreeholdHouse3EUV-SHÉ145,8629531622, Hawksbeard Way, SouthmoorOxfordshireVale Of White HorseOX13 5FPON310787FreeholdHouse4EUV-SHÉ169,05195608F1 9 Millais CloseWiltshireSwindonSN25 2QWWT422205FreeholdFlat1EUV-SHÉ75,03395609F3 9 Millais CloseWiltshireSwindonSN25 2QWWT422205FreeholdFlat1EUV-SHÉ74,25395610F3 9 Millais CloseWiltshireSwindonSN25 2QWWT422205FreeholdFlat1EUV-SHÉ74,25395611F4 9 Millais CloseWiltshireSwindonSN25 2QWWT422205FreeholdFlat1EUV-SHÉ74,25395612F5 9 Millais CloseWiltshireSwindonSN25 2QWWT422205FreeholdFlat1EUV-SHÉ74,25395613F6 9 Millais CloseWiltshireSwindonSN25 2QWWT422205FreeholdFlat1EUV-SHÉ74,25395614F7 9 Millais CloseWiltshireSwindonSN25 2QWWT422205FreeholdFlat1EUV-SHÉ74,25395615F8 9 Millais Close Tadpole Garden Village SwindonSN25 2QWWT42205FreeholdFlat1EUV-SHÉ74,25395616F9 9 Millais Close, Tadpole Garden Village SwindonSN25 2QW | 95313 | 19, Hawksbeard Way, Southmoor | Oxfordshire | Vale Of White Horse | OX13 5FP | ON310787 | Freehold | House | 2 | EUV-SH | £125,962 | |
| 9531622, Hawksbeard Way, SouthmoorOxfordshireVale Of White Horse0X13 5FP0N310787FreeholdHouse4EUV-SHf169,05195608F1 9 Millais CloseMilts CloseWiltshireSwindonSN25 2QWWT42205FreeholdFlat1EUV-SH£75,00395609F2 9 Millais CloseWiltshireSwindonSN25 2QWWT42205FreeholdFlat1EUV-SH£74,25395610F3 9 Millais CloseWiltshireSwindonSN25 2QWWT42205FreeholdFlat1EUV-SH£74,25395611F4 9 Millais CloseWiltshireSwindonSN25 2QWWT42205FreeholdFlat1EUV-SH£74,25395612F5 9 Millais CloseWiltshireSwindonSN25 2QWWT42205FreeholdFlat1EUV-SH£74,25395613F6 9 Millais CloseMiltshireSwindonSN25 2QWWT42205FreeholdFlat1EUV-SH£74,25395614F7 9 Millais CloseWiltshireSwindonSN25 2QWWT42205FreeholdFlat1EUV-SH£74,25395615F8 9 Millais Close Tadpole Garden Village SwindonWiltshireSwindonSN25 2QWWT42205FreeholdFlat1EUV-SH£74,25395616F9 9 Millais Close Tadpole Garden Village SwindonSN25 2QWWT42205FreeholdFlat1EUV-SH£74,2539561710, Millais Close, Tadpole Garden VillageWiltshire< | | 20, Hawksbeard Way, Southmoor | Oxfordshire | Vale Of White Horse | OX13 5FP | ON310787 | Freehold | House | | EUV-SH | £125,964 | |
| 95608F1 9 Millais CloseF1 9 Millais CloseF1 9 Millais CloseF1 9 Millais CloseF1 0 Millais Close | 95315 | 21, Hawksbeard Way, Southmoor | Oxfordshire | | OX13 5FP | ON310787 | Freehold | House | 3 | EUV-SH | £145,862 | |
| 95609F2 9 Millais CloseWiltshireSwindonSN25 2QWWT42205FreeholdFlat1EUV-SHF7423395610F3 9 Millais CloseMiltshireSwindonSN25 2QWWT42205FreeholdFlat1EUV-SHE7425395611F3 9 Millais CloseMiltshireSwindonSN25 2QWWT42205FreeholdFlat1EUV-SHE7425395612F5 9 Millais CloseWiltshireSwindonSN25 2QWWT42205FreeholdFlat1EUV-SHE7425395613F6 9 Millais CloseWiltshireSwindonSN25 2QWWT42205FreeholdFlat1EUV-SHE7425395614F7 9 Millais CloseWiltshireSwindonSN25 2QWWT42205FreeholdFlat1EUV-SHE7425395615F8 9 Millais CloseMiltshireSwindonSN25 2QWWT42205FreeholdFlat1EUV-SHE7425395616F9 9 Millais CloseTadpole Garden Village SwindonWiltshireSwindonSN25 2QWWT42205FreeholdFlat1EUV-SHE7425395615F8 9 Millais Close, Tadpole Garden Village SwindonWiltshireSwindonSN25 2QWWT42205FreeholdFlat1EUV-SHE7425395616F9 9 Millais Close, Tadpole Garden Village SwindonWiltshireSwindonSN25 2QWWT42205FreeholdFlat1EUV-SHE742539561710, Millais Close, Tadpole Garden Village </td <td>95316</td> <td>22, Hawksbeard Way, Southmoor</td> <td>Oxfordshire</td> <td>Vale Of White Horse</td> <td>OX13 5FP</td> <td>ON310787</td> <td>Freehold</td> <td>House</td> <td>4</td> <td>EUV-SH</td> <td>£169,051</td> <td></td> | 95316 | 22, Hawksbeard Way, Southmoor | Oxfordshire | Vale Of White Horse | OX13 5FP | ON310787 | Freehold | House | 4 | EUV-SH | £169,051 | |
| 95610F3 9 Millais CloseMiltshireSwindonSN25 2QWWT42205FreeholdFlat1EUV-SHF74,53395611F4 9 Millais CloseF5 9 Millais CloseWiltshireSwindonSN25 2QWWT42205FreeholdFlat1EUV-SH£76,99495612F5 9 Millais CloseWiltshireSwindonSN25 2QWWT42205FreeholdFlat1EUV-SH£74,25395613F6 9 Millais CloseWiltshireSwindonSN25 2QWWT42205FreeholdFlat1EUV-SH£74,25395614F7 9 Millais CloseWiltshireSwindonSN25 2QWWT42205FreeholdFlat1EUV-SH£74,25395615F8 9 Millais CloseMiltshireSwindonSN25 2QWWT42205FreeholdFlat1EUV-SH£74,25395616F9 9 Millais CloseTadpole Garden Village SwindonWiltshireSwindonSN25 2QWWT42205FreeholdFlat1EUV-SH£74,2539561710, Millais Close, Tadpole Garden VillageWiltshireSwindonSN25 2QWWT42205FreeholdFlat1EUV-SH£74,2539561911, Millais Close, Tadpole Garden VillageWiltshireSwindonSN25 2QWWT42205FreeholdFlat1EUV-SH£74,2539561912, Millais Close, Tadpole Garden VillageWiltshireSwindonSN25 2QWWT42205FreeholdHouse2EUV-SH£82,00095619 | 95608 | F1 9 Millais Close | Wiltshire | Swindon | SN25 2QW | WT422205 | Freehold | Flat | 1 | EUV-SH | £75,003 | |
| 95611F4 9 Millais CloseF4 0 Millais Close | 95609 | F2 9 Millais Close | Wiltshire | Swindon | SN25 2QW | WT422205 | Freehold | Flat | 1 | EUV-SH | £74,253 | |
| 95612F5 9 Millais CloseMilts IreSwindonSN25 2QWWT42205FreeholdFlat1EUV-SH£74,25395613F5 9 Millais CloseF7 9 Millais CloseMilts IreSwindonSN25 2QWWT42205FreeholdFlat1EUV-SH£74,25395614F7 9 Millais CloseMilts IreSwindonSN25 2QWWT42205FreeholdFlat1EUV-SH£74,25395615F8 9 Millais Close Tadpole Garden Village SwindonWilts IreSwindonSN25 2QWWT42205FreeholdFlat1EUV-SH£74,25395616F9 9 Millais Close Tadpole Garden Village SwindonWilts IreSwindonSN25 2QWWT42205FreeholdFlat1EUV-SH£74,2539561710, Millais Close, Tadpole Garden VillageWilts IreSwindonSN25 2QWWT42205FreeholdHouse2EUV-SH£82,0009561911, Millais Close, Tadpole Garden VillageWilts IreSwindonSN25 2QWWT42205FreeholdHouse2EUV-SH£82,0009561912, Millais Close, Tadpole Garden VillageWilts IreSwindonSN25 2QWWT42205FreeholdHouse2EUV-SH£82,0009561912, Millais Close, Tadpole Garden VillageWilts IreSwindonSN25 2QWWT42205FreeholdHouse2EUV-SH£82,0009561912, Millais Close, Tadpole Garden VillageWilts IreSwindonSN25 2QWWT42205FreeholdHouse | 95610 | F3 9 Millais Close | Wiltshire | Swindon | SN25 2QW | WT422205 | Freehold | Flat | 1 | EUV-SH | £74,253 | |
| 95613F6 9 Millais CloseMiltshireSwindonSN25 2QWWT42205FreeholdFlat1EUV-SH£74,25395614F7 9 Millais CloseMiltshireSwindonSN25 2QWWT42205FreeholdFlat1EUV-SH£74,25395615F8 9 Millais Close Tadpole Garden Village SwindonWitshireSwindonSN25 2QWWT42205FreeholdFlat1EUV-SH£76,99495616F9 9 Millais Close Tadpole Garden Village SwindonWitshireSwindonSN25 2QWWT42205FreeholdFlat1EUV-SH£74,2539561710, Millais Close, Tadpole Garden VillageWitshireSwindonSN25 2QWWT42205FreeholdHouse2EUV-SH£82,0009561811, Millais Close, Tadpole Garden VillageWitshireSwindonSN25 2QWWT42205FreeholdHouse2EUV-SH£82,0009561912, Millais Close, Tadpole Garden VillageWitshireSwindonSN25 2QWWT42205FreeholdHouse2< | 95611 | F4 9 Millais Close | Wiltshire | Swindon | SN25 2QW | WT422205 | Freehold | Flat | 1 | EUV-SH | £76,994 | |
| 95614F7 9 Millais CloseWiltshireSwindonSN25 2QWWT42205FreeholdFlat1EUV-SHE74,25395615F8 9 Millais CloseF9 Millais CloseMiltshireSwindonSN25 2QWWT42205FreeholdFlat1EUV-SH£76,99495616F9 9 Millais Close, Tadpole Garden VillageWiltshireSwindonSN25 2QWWT42205FreeholdFlat1EUV-SH£72,5339561710, Millais Close, Tadpole Garden VillageWiltshireSwindonSN25 2QWWT42205FreeholdHouse2EUV-SH£82,2009561811, Millais Close, Tadpole Garden VillageWiltshireSwindonSN25 2QWWT42205FreeholdHouse2EUV-SH£82,2009561912, Millais Close, Tadpole Garden VillageWiltshireSwindonSN25 2QWWT42205FreeholdHouse2EUV-SH£94,6009561912, Millais Close, Tadpole Garden VillageWiltshireSwindonSN25 2QWWT42205FreeholdHouse2EUV-SH£94,600 | 95612 | F5 9 Millais Close | Wiltshire | Swindon | SN25 2QW | WT422205 | Freehold | Flat | 1 | EUV-SH | £74,253 | |
| 95615 F8 9 Millais Close F8 9 Millais Close Freehold Flat 1 EUV-SH E76,994 95616 F9 9 Millais Close Tadpole Garden Village Swindon Witshire Swindon SN25 2QW WT42205 Freehold Flat 1 EUV-SH E74,253 95617 10, Millais Close, Tadpole Garden Village Witshire Swindon SN25 2QW WT42205 Freehold House 2 EUV-SH E82,000 95618 11, Millais Close, Tadpole Garden Village Witshire Swindon SN25 2QW WT42205 Freehold House 2 EUV-SH E82,000 95619 12, Millais Close, Tadpole Garden Village Witshire Swindon SN25 2QW WT42205 Freehold House 2 EUV-SH E82,000 95619 12, Millais Close, Tadpole Garden Village Witshire Swindon SN25 2QW WT42205 Freehold House 2 EUV-SH E82,000 95619 12, Millais Close, Tadpole Garden Village Witshire Swindon SN25 2QW WT42205 Fr | | F6 9 Millais Close | Wiltshire | Swindon | | | Freehold | Flat | 1 | EUV-SH | £74,253 | |
| 95616 F9 9 Millais Close Tadpole Garden Village Swindon Wiltshire Swindon SN25 2QW WT42205 Freehold Flat 1 EUV-SH £74,253 95617 10, Millais Close, Tadpole Garden Village Wiltshire Swindon SN25 2QW WT42205 Freehold House 2 EUV-SH £82,200 95618 11, Millais Close, Tadpole Garden Village Wiltshire Swindon SN25 2QW WT42205 Freehold House 2 EUV-SH £82,200 95618 11, Millais Close, Tadpole Garden Village Wiltshire Swindon SN25 2QW WT42205 Freehold House 2 EUV-SH £82,200 95619 12, Millais Close, Tadpole Garden Village Wiltshire Swindon SN25 2QW WT42205 Freehold House 2 EUV-SH £94,600 | | F7 9 Millais Close | Wiltshire | Swindon | | | Freehold | | 1 | EUV-SH | £74,253 | |
| 95617 10, Millais Close, Tadpole Garden Village Wiltshire Swindon SN25 2QW WT42205 Freehold House 2 EUV-SH £82,200 95618 11, Millais Close, Tadpole Garden Village Wiltshire Swindon SN25 2QW WT42205 Freehold House 2 EUV-SH £82,200 95619 12, Millais Close, Tadpole Garden Village Wiltshire Swindon SN25 2QW WT42205 Freehold House 2 EUV-SH £82,200 95619 12, Millais Close, Tadpole Garden Village Wiltshire Swindon SN25 2QW WT42205 Freehold House 2 EUV-SH £94,600 | 95615 | F8 9 Millais Close | Wiltshire | Swindon | SN25 2QW | WT422205 | Freehold | Flat | 1 | EUV-SH | £76,994 | |
| 95618 11, Millais Close, Tadpole Garden Village Wiltshire Swindon SN25 2QW WT42205 Freehold House 2 EUV-SH £82,200 95619 12, Millais Close, Tadpole Garden Village Wiltshire Swindon SN25 2QW WT422055 Freehold House 2 EUV-SH £94,600 | 95616 | F9 9 Millais Close Tadpole Garden Village Swindon | Wiltshire | Swindon | SN25 2QW | WT422205 | Freehold | Flat | 1 | EUV-SH | £74,253 | |
| 95619 12, Millais Close, Tadpole Garden Village Wiltshire Swindon SN25 2QW WT422205 Freehold House 2 EUV-SH £94,600 | 95617 | 10, Millais Close, Tadpole Garden Village | Wiltshire | Swindon | SN25 2QW | WT422205 | Freehold | House | 2 | EUV-SH | £82,200 | |
| | 95618 | 11, Millais Close, Tadpole Garden Village | Wiltshire | Swindon | SN25 2QW | WT422205 | Freehold | House | 2 | EUV-SH | £82,200 | |
| | 95619 | 12, Millais Close, Tadpole Garden Village | Wiltshire | Swindon | SN25 2QW | WT422205 | Freehold | House | 2 | EUV-SH | £94,600 | |
| 95620 14, Millais Close, Tadpole Garden Village Wiltshire Swindon SN25 2QW WT422205 Freehold House 2 EUV-SH £78,100 | 95620 | 14, Millais Close, Tadpole Garden Village | Wiltshire | Swindon | SN25 2QW | WT422205 | Freehold | House | 2 | EUV-SH | £78,100 | |

| Valuer: | JLL |
|--------------------|---------------------------------------|
| Borrower: | Sovereign Housing Association Limited |
| Issuer: | Sovereign Housing Capital Plc |
| Date of Valuation: | 31 October 2019 |

| Net Addres Addres Corp. Local AllerYM Periode Net Note: Ne | | | | | | | | | Bedroom | Basis of | | |
|---|----------------------|---|-----------------|--------------------|----------|--------------|------------------------|------------|---------|-----------|---------|----------|
| 552222. Mills fors, "pace denorm "ageWinkingSeriesBiologyPickage | New ActiveH Asset ID | Address | County | Local Authority | Postcode | Title Number | Freehold or Leasehold? | Asset Type | Numbers | Valuation | EUV-SH | MV-T |
| 93.323. Micro. https:// conterning.WithowSaming93.5 %0Wit2320FreededMicro.1Un241(M242)(M242)FreededMicro.1UD441(M24) | 95621 | 15, Millais Close, Tadpole Garden Village | Wiltshire | Swindon | SN25 2QW | WT422205 | Freehold | House | 2 | EUV-SH | £81,100 | |
| 92.4 Match Andrey Grander MillageMillageService92.5 NPVPD235PreuzePreuze1DUP4PLD4 <th< td=""><td>95622</td><td>22, Millais Close, Tadpole Garden Village</td><td>Wiltshire</td><td>Swindon</td><td>SN25 2QW</td><td>WT422552</td><td>Freehold</td><td>House</td><td>3</td><td>EUV-SH</td><td>£96,500</td><td></td></th<> | 95622 | 22, Millais Close, Tadpole Garden Village | Wiltshire | Swindon | SN25 2QW | WT422552 | Freehold | House | 3 | EUV-SH | £96,500 | |
| 90505. Matcher Lange Leake MillageMillar March Lange Millar March M | 95623 | 23, Millais Close, Tadpole Garden Village | Wiltshire | Swindon | SN25 2QW | WT422552 | Freehold | House | 3 | EUV-SH | £94,500 | |
| 925022, Millar Ger, Tassoe Battern WitzerWitzerSunda O91/2 300'VT 2232FreededHuss2U-V34UT 200937411, Millar Ger, Tassoe Battern WitzerSunda O103 20, 20VT 20010.00010.00011.00011.00011.00093741, A Gauncald, IsakanWitzerSunda102 73WT 20010.000010.00010 | 95624 | 24, Millais Close, Tadpole Garden Village | Wiltshire | Swindon | SN25 2QW | WT422552 | Freehold | House | 3 | EUV-SH | £96,500 | |
| 942727, Mills Cos, Taple diration lineWithin sorring942. 200W142232PrecodeHuss2.M.V.34PT.3.095471. A chernelid, SurvinoWithin sorringSorring947.57W17.50LeaselotHit3M.V.34K11.5095491. A chernelid, SurvinoWithin sorringSorring942.75W17.60LeaselotHI3M.V.76.00095731. A chernelid, SurvinoWithin sorringSorring942.75W17.60LeaselotFat.4M.V.76.00095731. A chernelid, SurvinoWithin sorringSorring942.75W17.60LeaselotFat.4M.V.76.00095731. A chernelid, SurvinoWithin sorringSorring942.75W17.60LeaselotFat.4M.V.76.00095741. A chernelid, SurvinoWithin sorringSorring942.75W17.60LeaselotHat6.0001.00095741. A chernelid, SurvinoWithin sorringSorring93.76OLRONLeaselotHat6.0001.00095741. A chernelid, SurvinoSorringSorring93.76OLRONHat1.000 <td< td=""><td>95625</td><td>25, Millais Close, Tadpole Garden Village</td><td>Wiltshire</td><td>Swindon</td><td>SN25 2QW</td><td>WT422552</td><td>Freehold</td><td>House</td><td>2</td><td>EUV-SH</td><td>£54,800</td><td></td></td<> | 95625 | 25, Millais Close, Tadpole Garden Village | Wiltshire | Swindon | SN25 2QW | WT422552 | Freehold | House | 2 | EUV-SH | £54,800 | |
| 97-20 Constraints, shrokan Withole Survice NUT Nutskie Survice Precode Nutskie Survice Nutskie Survice | 95626 | 26, Millais Close, Tadpole Garden Village | Wiltshire | Swindon | SN25 2QW | WT422552 | Freehold | House | 2 | EUV-SH | £78,100 | |
| BYA2Pi, 4 Generaled, SundarWithin'SwediaSW2 55W7730LearendsFile1M/1K5/89R3,60BYA3C 4 Generaled, SundarWithin'SwediaBYA 55W7370LearendsFile1M/1K5/89R3,60BYA3C 4 Generaled, SwediaWithin'SwediaBYA 50W7370LearendsFile1M/1K5/89R3,60BYA3Fi, 4 Generaled, SwediaWithin'SwediaBYA 50W7370LearendsFile1M/1K5/89R3,60BYA3Fi, 4 Generaled, SwediaWithin'SwediaBYA 50W7370LearendsFile1M/1K5/89R3,60BYA3FileFileSwediaSwediaBYA 50W7370LearendsFile1M/1K5/89R3,60BYA3FileFileSwediaSwediaBYA 50W7370LearendsFile1M/1K5/89R3,60BYA3FileFileSwediaSwediaSwediaFileSwediaFile1M/1K5/89R3,60BYA3C Aubulf Green, FileSwediaSwediaSwediaSwediaFileFileSwediaFileSwediaFileSwediaFileSwediaFileSwediaFileSwediaFileSwediaFileSwediaFileSwediaFileSwediaFileSwediaFileSwediaFileSwediaFileSwedia <t< td=""><td>95627</td><td>27, Millais Close, Tadpole Garden Village</td><td>Wiltshire</td><td>Swindon</td><td>SN25 2QW</td><td>WT422552</td><td>Freehold</td><td>House</td><td>2</td><td>EUV-SH</td><td>£79,100</td><td></td></t<> | 95627 | 27, Millais Close, Tadpole Garden Village | Wiltshire | Swindon | SN25 2QW | WT422552 | Freehold | House | 2 | EUV-SH | £79,100 | |
| BitAP. A. Guennick, SandonWithinSwindonSW1750LearbodoFileI.N. F. S. S. B. | 95746 | 2, Queensfield, Swindon | Wiltshire | Swindon | SN2 75X | WT5760 | Freehold | House | 2 | MV-T | £94,862 | £121,990 |
| 95741, A. Juerschlei, SandarMillerSindarM.73M.7570LaseNdarN.74M.74M.74K.50, B.53, S.53, S.54, S.5 | 95747 | F1, 4 Queensfield, Swindon | Wiltshire | Swindon | SN2 7SX | WT5760 | Leasehold | Flat | 1 | MV-T | £65,049 | £83,650 |
| 95741, A. Juerschlei, SandarMillerSindarM.73M.7570LaseNdarN.74M.74M.74K.50, B.53, S.53, S.54, S.5 | 95748 | F2. 4 Queensfield, Swindon | Wiltshire | Swindon | SN2 7SX | WT5760 | Leasehold | Flat | 1 | MV-T | £65.049 | £83.650 |
| 9757114.1M.V.1F.M.9M.S.30 | | | | | | | | | 1 | | | |
| 9575 15,4 duesnifed, Swinoin With Ive Swinoin W1750 Usate M0 Fit 1 M-71 0505 053,5 9573 17,4 duesnifed, Swinoin With Ive Swinoin 9273 W1750 Usate M0 Fit 1 M-71 0505 053,5 9573 17,4 duesnifed, Swinoin With Ive Swinoin 9273 W1750 Usate M0 Fit 1 M-71 0505 053,5 9574 4, Somerifed, Swinoin Sotul Giocentrive Sotul Gi | | | | | | | | | 1 | | | |
| 975216, devended, sendorWildiveSendorNUMSendorWIDLearend W16, Learend W16, Lea | | | | | | | | | | | | |
| 975317.4MetherSmiderSmiderM27.2W1570InternedField1M-TE5.08E3.0897556. Lonestidel, SwinonWtbineSout Gouscater, SurW157.0FreidelHoos2M/TC12.3997566. Lonestidel, SwinonSout Gouscater, SurSout Gouscater, | | | | | | | | | | | | |
| 97546. Jouentiol. SymbolMulbineSweinSW 278WT9700FreeholdHause2MWT102.300102.300978512. Abcardificationes, YateSouth GlouesterioneSouth GlouesterioneSS37 780GlouB271FreeholdHause4EUX-8EXX-8978612. Abcardificationes, YateSouth GlouesterioneSS37 780GlouB271FreeholdHause4EUX-8EXX-8978613. Chardificationes, YateSouth GlouesterioneSS37 780GlouB271FreeholdHause4EUX-8EXX-8978713. Chardificationes, YateBritidSouth GlouesterioneSS77 80GlouB271FreeholdHause3EUX-9EXX-8988713. Chardificationes, YateBritidSouth GlouesterioneSS77 80GlouesterioneFreeholdHause3EUX-9EXX-8989713. Chardificationes, YateBritidTewkehoyCl 34GlouB271FreeholdHause3EUX-9EXX-8997714. Japeer WayGlouesterioneTewkehoyCl 34 GlouBGlouB271FreeholdHause1EUX-9EXX-8997813. Chardificationes, YateGlouesterioneTewkehoyCl 34 GlouBGlouB28FreeholdHause1EUX-9EXX-8997913. Chardificationes, YateGlouesterioneTewkehoyCl 34 GlouBGlouB28FreeholdHause1EUX-9EXX-8997113. Chardificationes, YateG | | | | | | | | | | | | |
| 93751. Curvill Gradenting, YangWalkerSouth GuosteningSouth Guostenin | | | | | | | | | | | | |
| 98861. Curchil Green, YateSund GoocetarineSund GoocetarineSUN GOOCETAFreeholdName4Unity(FX, 3)98871. Curchil Green, YateSund GoocetarineSund GoocetarineSUN GOOCETASUN GOOCETAFreeholdNone4UNITY(FX, 3)98881. Sunchil Green, YateSund GoocetarineSUN GOOCETASUN GOOCETA <td></td> | | | | | | | | | | | | |
| 9188 1, Curchil Green, Yate South Glocesterhine South Glocester, Glocester, South Glocester, Glocester | | | | | | | | | | | | 1121,550 |
| 9588 1. Churdhi Garden, Yare Souch Glocesterine Souch Glocesteri | | | | | | | | | | | | |
| 95891, Churchill Garden, YareSpand GaucestenhurSpand Gauces | | | | | | | | | - | | | |
| 98801, Churchill cardens, YateBittabilSbuth Glucerer6837765GR408271FreeholdHones3UV/94(67.20)988213, Churchill Gardens, YateBittabilSbuth Glucerer837765GR408271FreeholdHones3UV/94G2.2098974 Junjer VayGluceterstniteTereksburyG1.4 GGR401037FreeholdHones2UV/94C7.2099716 Janjer VayGluceterstniteTereksburyG1.4 GGR401037FreeholdHones2UV/94C7.2099736 Janjer VayGluceterstniteTereksburyG1.4 GGR401037FreeholdHones4UV/94C7.20997473 Cheston FaorGluceterstniteTereksburyG1.4 GGR401037FreeholdHones4UV/94C5.04997573 Cheston FaorGluceterstniteTereksburyG1.4 GGR401037FreeholdFat1UV/94C5.04997473 Cheston FaorGluceterstniteTereksburyG1.4 GGR401037FreeholdFat1UV/94C5.04997573 Cheston FaorGluceterstniteTereksburyG1.4 GGR401037FreeholdFat1UV/94C5.04997674 Cheston FaorGluceterstniteTereksburyG1.4 GGR401037FreeholdFat1UV/94C5.04997775 Cheston FaorGluceterstniteTereksburyG1.4 GGR401037FreeholdFat <td></td> <td>-,,</td> <td></td> <td></td> <td></td> <td></td> <td></td> <td></td> <td></td> <td></td> <td>1</td> <td></td> | | -,, | | | | | | | | | 1 | |
| 938216, Churchill cardens, YateBittolSbuth Gloucert837 786GR40827FreeholdNouse1.3UV38167.20937410, Japer WayGloucettestrikeTexkebuyGL3 42GR4037FreeholdNouse2UV38C7.309374Solngier WayGloucettestrikeTexkebuyGL3 42GR4037FreeholdNouse2UV38C7.309374Jalongier WayGloucettestrikeTexkebuyGL3 42GR4037FreeholdNouse2UV38C7.309375Jalongier WayGloucettestrikeTexkebuyGL3 42GR4037FreeholdNouse2UV38C7.309374Jalongier WayGloucettestrikeTexkebuyGL3 42GR4037FreeholdNouse1UV38C7.309375Jalongier WayGloucettestrikeTexkebuyGL3 42GR4037FreeholdNouse1UV38C7.309376Jalongier MarkGloucettestrikeTexkebuyGL3 42GR4037FreeholdNouse1UV38C7.309377Jalongier MarkGloucettestrikeTexkebuyGL3 42GR4037FreeholdNouse1UV38L7.309378Jalongier MarkGloucettestrikeTexkebuyGL3 44GR4037FreeholdNouse2UV38L7.309378Jalongier MarkGloucettestrikeTexkebuyGL3 44GR4037FreeholdNouse2UV38L7.30< | | | | | | | | | | | | |
| 98979.5.0mc/sli Garden, 'hrehButsof9.5.0mc <th< td=""><td></td><td></td><td></td><td></td><td></td><td></td><td></td><td></td><td></td><td></td><td></td><td></td></th<> | | | | | | | | | | | | |
| 9570Alunger WayGlacesterhineTwekesbaryGl.4PQGR40027FreeholdHouse2EUV38FreeholdFreehold9571Salunger WayGlacesterhineTwekesbaryGl.4PQGR40037FreeholdHouse2EUV38Freehold9573Dalunger WayGlacesterhineTwekesbaryGl.4PQGR40037FreeholdHouse2EUV38Freehold957473 Chestrut RadGlacesterhineTwekesbaryGl.4PQGR40037FreeholdFit1EUV38Freehold957773 Chestrut RadGlacesterhineTwekesbaryGl.4PQGR40037FreeholdFit1EUV38Freehold957873 Chestrut RadGlacesterhineTwekesbaryGl.4PQGR40037FreeholdFit1EUV38FreeholdFit< | | | | | | | | | | | | |
| 99716 Janger WarGloaceterhieTewkesbarGl 2470FreeholdFreeholdHouse2FU/341F720095728 Janger WarGloaceterhieTewkesbarGl 3470GR 410037FreeholdNouse3FU/34F5233957373 A Cestrut RoadGloaceterhieTewkesbarGl 3400GR 410037FreeholdNouse3FU/34F5233957573 A Cestrut RoadGloaceterhieTewkesbarGl 3400GR 410037FreeholdFit1FU/34F5233957773 C Cestrut RoadGloaceterhieTewkesbarGl 3400GR 410037FreeholdFit1F134F5333F53333957773 C Cestrut RoadGloaceterhieTewkesbarGl 3400GR 410037FreeholdFit1F5333F53333F53333F533333F533333F533333F533333F533333F533333F533333F533333F533333F533333F5333333F533333F533333F5333333F5333333F5333333F5333333F5333333F5333333F5333333F5333333F5333333F53333333F5333333F53333333F53333333F53333333F5333333F53333333F53333333F53333333F53333333F53333333F5333333333333333333333333333333333333 | | | | | | | | | | | | |
| 997781.uinger WarpGlouce densitierFreekedFreekedHouse2U.V.94(72.83)9978773.A Chextur RoadGlouce densitierTervekesturyG13.4 GV644.0037FreekeldF | | | | , | | | | | | | | |
| 9973Jounger WayGloudsetteriliteTewkeburGl 4400GR 40037FreehodHouse3EUX 3EX3 49975A3 Chextu RoadGloudsetteriliteTewkeburGL 400GR 40037FreehodFait1EUX 3ES3 49977A3 Chextu RoadGloudsetteriliteTewkeburGL 400GR 40037FreehodFait1EUX 3ES3 49978A3 Chextu RoadGloudsetteriliteTewkeburGL 400GR 40037FreehodFait1EUX 3ES3 49979A3 Chextu Road focuscherititeGloudsetteriliteTewkeburGL 400GR 40037FreehodFait1EUX 3ES3 49980A3 Chextu Road focuscherititeGloudsetteriliteTewkeburGL 400GR 40037FreehodBunglow2MV< | | 6 Juniper Way | | Tewkesbury | | | | House | | | | |
| 99757A Chetrut RoadGlocatershipTewksburyGl-14 GWGR41007FreeholdFile1EUX-95EUX-9599767A Chestrut RoadGlocatershipTewksburyGl-34 GWGR41007FreeholdFile1EUX-95EX-9599777A Chestrut RoadGlocatershipTewksburyGl-34 GWGR41037FreeholdFile1EUX-95EX-9599787A Chestrut Road Grockworth GlocaterGlocatershipTewksburyGl-34 GWGR41037FreeholdFile1EUX-95EX-9599897A Chestrut Road Grockworth GlocaterGlocatershipTewksburyGl-34 GWGR41008FreeholdBurglow2MVT7.03.9123.067998914 Parall Case Brockworth GlocaterGlocatershipTewksburyGl-34 GWGR41008FreeholdBurglow2MVT7.03.9123.067998974 Pregrine Road Grockworth GlocaterGlocatershipTewksburyGl-34 GZGR410100FreeholdBurglow2EUX-9Cl-35.7998974 Pregrine Road Grockworth GlocaterGlocatershipTewksburyGl-34 GZGR410100FreeholdBurglow2EUX-9Cl-35.7998914 Pregrine Road Grockworth GlocaterGlocatershipTewksburyGl-34 GZGR410100FreeholdBurglow2EUX-9Cl-35.7998914 Pregrine Road Grockworth GlocaterGlocatershipTewksburyGl-34 GZGR410100FreeholdBurglow2< | | | | | | | | House | | | | |
| 9370732 Chetrut RoadGuide tershipGuide tershi | | | | | | | | | | | | |
| 959772 Chestru RadGloucesterhireTewksburGl.3 40%GR40037FreeholdFat1EUV.8ESD.9619597873 Chestru RadGloucesterhireTewksburGl.3 40%GR40037FreeholdFat1EUV.8ESD.9619598073 Chestru Rad Rockworth GloucesterGloucesterhireTewksburGl.3 40%GR40037FreeholdRatg0EUV.8ESD.9619588153 Parall Case drockworth GloucesterGloucesterhireTewksburGl.3 40%GR40038FreeholdBunglow2M.V.C70.338f.128.0679588474 Parall Case drockworth GloucesterGloucesterhireTewksburGl.3 42%GR401008FreeholdBunglow2EUV.8C75.779588574 Pergrine Rad Brockworth GloucesterGloucesterhireTewksburGl.3 42%GR40100FreeholdBunglow2EUV.8C75.779588633 Pergrine Rad Brockworth GloucesterGloucesterhireTewksburGl.3 42%GR40100Freehold <td></td> <td></td> <td></td> <td></td> <td></td> <td></td> <td></td> <td></td> <td>-</td> <td></td> <td></td> <td></td> | | | | | | | | | - | | | |
| 9597972 Orhestruk RoadGloucestervineTewkesburyGL3 4GWGR410037FreeholdFlat1EUV-SHES0,SE9597972 Orhestruk Road Brockworth GloucesterGloucestershineTewkesburyGL3 4GWGR410037FreeholdFlat1EUV-SHELV-SHES0,SE958823 Parmall Close Brockworth GloucesterGloucestershineTewkesburyGL3 4GWGR410088FreeholdBungalow2M-TFD1,38£122,607959847 Parmall Close Brockworth GloucesterGloucestershineTewkesburyGL3 4GWGR410088FreeholdBungalow2M-TFD7,338£122,6079598547 Peregrine Road Brockworth GloucesterGloucestershineTewkesburyGL3 4ZGR410100FreeholdBungalow2EUV-SHFZ7,579598649 Peregrine Road Brockworth GloucesterGloucestershineTewkesburyGL3 4ZGR410100FreeholdBungalow2EUV-SHFZ7,579598751 Peregrine Road Brockworth GloucesterGloucestershineTewkesburyGL3 4ZGR410100FreeholdBungalow2EUV-SHFZ7,579598962 Peregrine Road Brockworth GloucesterGloucestershineTewkesburyGL3 4ZGR410100FreeholdBungalow2EUV-SHE32,6679598962 Peregrine Road Brockworth GloucesterGloucestershineTewkesburyGL3 4ZGR410100FreeholdBungalow2EUV-SHE32,6679599910 Napier Prekordow G | | | | , | | | | | - | | | |
| 957974 Chestruk RoadGlaucestershireTeweksburyGla 4GWGR41037FreeholdFate1EUV-SHEXD-SH95803 Fannal Lose Brockworth GloucesterGloucestershireTeweksburyGla 4WHGR41008FreeholdBunglow2MV-TE71,84E129,50895833 Fannal Lose Brockworth GloucesterGloucestershireTeweksburyGla 4WHGR41008FreeholdBunglow2MV-TE72,878E128,677958447 Peregrine Road Brockworth GloucesterGloucestershireTeweksburyGla 4ZEGR41010FreeholdBunglow2EUV-SHE72,7759587647 Peregrine Road Brockworth GloucesterGloucestershireTeweksburyGla 4ZEGR41010FreeholdBunglow2EUV-SHE72,7759587635 Peregrine Road Brockworth GloucesterGloucestershireTeweksburyGla 4ZEGR41010FreeholdBunglow2EUV-SHE72,7759587635 Peregrine Road Brockworth GloucesterGloucestershireTeweksburyGla 4ZEGR41010FreeholdBunglow2EUV-SHE32,6679588635 Peregrine Road Brockworth GloucesterGloucestershireTeweksburyGla 4ZEGR41010FreeholdBunglow2EUV-SHE32,6679589645 Peregrine Road Brockworth GloucesterGloucestershireTeweksburyGla 4ZEGR41010FreeholdHouse3EUV-SHE32,6679589645 Peregrine Road Brockworth Gloucester | 95977 | 73C Chestnut Road | Gloucestershire | Tewkesbury | GL3 4GW | GR410037 | Freehold | Flat | 1 | EUV-SH | £50,961 | |
| 958074° Chestrut Road Brockworth GloucesterGloucestershireTewkeburyGl3 4WGR41003?FreeholdFrie1UU <td>95978</td> <td>73D Chestnut Road</td> <td>Gloucestershire</td> <td>Tewkesbury</td> <td>GL3 4GW</td> <td>GR410037</td> <td>Freehold</td> <td>Flat</td> <td>1</td> <td>EUV-SH</td> <td>£50,961</td> <td></td> | 95978 | 73D Chestnut Road | Gloucestershire | Tewkesbury | GL3 4GW | GR410037 | Freehold | Flat | 1 | EUV-SH | £50,961 | |
| 95823 Parnall Close Brockworth GloucesterGloucesterTewkesburyGl3 4WHGR4 10088FreeholdBungalow2M-VT77,184122,058958845 Parnall Close Brockworth GloucesterGloucestershireTewkesburyGl3 4WHGR4 10088FreeholdBungalow2M-VT70,3331228,0679598447 Pergrine Road Brockworth GloucesterGloucestershireTewkesburyGl3 4ZEGR4 1000FreeholdBungalow2EUV-SHF7,7779598751 Pergrine Road Brockworth GloucesterGloucestershireTewkesburyGl3 4ZEGR4 1000FreeholdBungalow2EUV-SHF7,7779598751 Pergrine Road Brockworth GloucesterGloucestershireTewkesburyGl3 4ZEGR4 1000FreeholdBungalow2EUV-SHF7,7779598862 Pergrine Road Brockworth GloucesterGloucestershireTewkesburyGl3 4ZEGR4 1000FreeholdBungalow2EUV-SHF7,7779598964 Pergrine Road Brockworth GloucesterGloucestershireTewkesburyGl3 4ZEGR4 1000FreeholdHouse3EUV-SHF2,7779598964 Pergrine Road Brockworth GloucesterGloucestershireTewkesburyGl3 4ZEGR4 10008FreeholdHouse2EUV-SHF2,7579598964 Pergrine Road Brockworth GloucesterGloucestershireTewkesburyGl3 4ZEGR4 10008FreeholdHouse3EUV-SHF2,7579598064 Pergrine Road Bro | 95979 | 73E Chestnut Road | Gloucestershire | Tewkesbury | GL3 4GW | GR410037 | Freehold | Flat | 1 | EUV-SH | £50,961 | |
| 959315 Pamall Close Brockworth GloucesterGloucestershireTewkesburyGL3 4WHGR410098FreeholdBurgalow2MV-T67.036128.0679598547 Peregrine Road Brockworth GloucesterGloucestershireTewkesburyGL3 4ZEGR410100FreeholdBurgalow2EUV-SH67.67.76128.0679598649 Peregrine Road Brockworth GloucesterGloucestershireTewkesburyGL3 4ZEGR410100FreeholdBurgalow2EUV-SH67.57.79598653 Peregrine Road Brockworth GloucesterGloucestershireTewkesburyGL3 4ZEGR410100FreeholdBurgalow2EUV-SH67.779598653 Peregrine Road Brockworth GloucesterGloucestershireTewkesburyGL3 4ZEGR410100FreeholdBurgalow2EUV-SH67.779598764 Peregrine Road Brockworth GloucesterGloucestershireTewkesburyGL3 4ZEGR410100FreeholdBurgalow2EUV-SH67.779598064 Peregrine Road Brockworth GloucesterGloucestershireTewkesburyGL3 4ZEGR410100FreeholdHouse3EUV-SH67.779598012 Napier Orive Brockworth GloucesterGloucestershireTewkesburyGL3 4ZEGR41008FreeholdHouse4EUV-SH67.779598012 Napier Orive Brockworth GloucesterGloucestershireTewkesburyGL3 4ZEGR410108FreeholdHouse4EUV-SH67.759598012 Napier Orive B | 95980 | 73F Chestnut Road Brockworth Gloucester | Gloucestershire | Tewkesbury | GL3 4FW | GR410037 | Freehold | Flat | 1 | EUV-SH | £50,961 | |
| 95847 Parall Close Brockworth GloucesterGloucestershireTewkesburyGl 34 WHGR 40098FreeholdBunglow2MVT£70,393£128,0679598647 Peregrine Road Brockworth GloucesterGloucestershireTewkesburyGl 34 ZEGR410100FreeholdBunglow2EUV-SH£75,7709598751 Peregrine Road Brockworth GloucesterGloucestershireTewkesburyGl 34 ZEGR410100FreeholdBunglow2EUV-SH£75,7709598762 Peregrine Road Brockworth GloucesterGloucestershireTewkesburyGl 34 ZEGR410100FreeholdBunglow2EUV-SH£75,7709598062 Peregrine Road Brockworth GloucesterGloucestershireTewkesburyGl 34 ZEGR410100FreeholdBunglow2EUV-SH£25,7709599164 Peregrine Road Brockworth GloucesterGloucestershireTewkesburyGl 34 ZEGR41000FreeholdHouse3EUV-SH£32,8449599110 Napier Drive Brockworth GloucesterGloucestershireTewkesburyGl 34 ZEGR41008FreeholdHouse4EUV-SH£32,8449599112 Napier Drive Brockworth GloucesterGloucestershireTewkesburyGl 34 ZEGR41008FreeholdHouse4EUV-SH£32,8449599112 Napier Drive Brockworth GloucesterGloucestershireTewkesburyGl 34 ZEGR41008FreeholdHouse2EUV-SH£32,8449599112 Napier Drive Brockworth | 95982 | 3 Parnall Close Brockworth Gloucester | Gloucestershire | Tewkesbury | GL3 4WH | GR410098 | Freehold | Bungalow | 2 | MV-T | £71,184 | £129,508 |
| 959847 Pergrine Road Brockworth GloucesterGloucestershineTewksburyG13 42EGR410100FreeholdBunglow2EUV-SH675,7709598643 Pergrine Road Brockworth GloucesterGloucestershineTewksburyG13 42EGR410100FreeholdBunglow2EUV-SH675,7509598753 Peregrine Road Brockworth GloucesterGloucestershineTewksburyG13 42EGR410100FreeholdBunglow2EUV-SH676,7779599064 Peregrine Road Brockworth GloucesterGloucestershineTewksburyG13 42EGR410100FreeholdHouse3EUV-SH£82,8649599164 Peregrine Road Brockworth GloucesterGloucestershineTewksburyG13 42EGR41009FreeholdHouse3EUV-SH£82,8649599110 Napier Drive Brockworth GloucesterGloucestershineTewksburyG13 42EGR41009FreeholdHouse4EUV-SH£82,8649599112 Napier Drive Brockworth GloucesterGloucestershineTewksburyG13 42EGR41009FreeholdHouse4EUV-SH£82,8649599112 Napier Drive Brockworth GloucesterGloucestershineTewksburyG13 42EGR41009FreeholdHouse4EUV-SH£82,8649599412 Napier Drive Brockworth GloucesterBirstolBath & No SomerstB33 7ANS7337C5FreeholdHouse2EUV-SH£34,8049594557 Shoe Lane Paulton BristolBirstolBath & No S | 95983 | 5 Parnall Close Brockworth Gloucester | Gloucestershire | Tewkesbury | GL3 4WH | GR410098 | Freehold | Bungalow | 2 | MV-T | £70,393 | £128,067 |
| 959649 Peregrine Road Brockworth GloucesterGloucesters in ForekoldTewkesburyGL3 4ZEGR41010FreeholdBungalow2EUV-SH67,770959853 Peregrine Road Brockworth GloucesterGloucesters in Gloucesters in ForekoldGR41010FreeholdBungalow2EUV-SH67,770959862 Peregrine Road Brockworth GloucesterGloucesters in Gloucesters in ForekoldGR410100FreeholdBungalow2EUV-SH67,777959964 Peregrine Road Brockworth GloucesterGloucesters in Gloucesters in ForekoldGR410100FreeholdHouse3EUV-SHE82,864959910 Napier Orive Brockworth GloucesterGloucesters in Gloucesters in ForekoldGR41008FreeholdHouse4EUV-SHE82,864959910 Napier Orive Brockworth GloucesterGloucesters in ForekoldGR41008FreeholdHouse4EUV-SHE83,864959912 Napier Orive Brockworth GloucesterGloucesters in ForekoldBratk A Ne SomerstB539 7ANST337625FreeholdHouse2EUV-SHE71,456949455 Shoe Lane Paulton BristolBristolBath & Ne SomerstB539 7ANST337625FreeholdHouse2EUV-SHE73,450949461 Shoe Lane Paulton BristolBristolBath & Ne SomerstB539 7ANST337625FreeholdFlat2EUV-SHE34,800949461 Shoe Lane Paulton BristolBristolBath & Ne SomerstB539 7AN< | 95984 | 7 Parnall Close Brockworth Gloucester | Gloucestershire | Tewkesbury | GL3 4WH | GR410098 | Freehold | Bungalow | 2 | MV-T | £70,393 | £128,067 |
| 9598751 Pregrine Road Brockworth GloucesterGloucestershireTewkesburyGL3 4ZEGR410100FreeholdBungalow2EUV-SHE75,7509598863 Pregrine Road Brockworth GloucesterGloucestershireTewkesburyGL3 4ZEGR410100FreeholdBungalow2EUV-SHE76,7779599064 Pregrine Road Brockworth GloucesterGloucestershireTewkesburyGL3 4ZEGR410100FreeholdHouse3EUV-SHE82,8649599166 Pregrine Road Brockworth GloucesterGloucestershireTewkesburyGL3 4UEGR41008FreeholdHouse3EUV-SHE82,8649599310 Napier Drive Brockworth GloucesterGloucestershireTewkesburyGL3 4UEGR41008FreeholdHouse4EUV-SHE88,8549599412 Napier Drive Brockworth GloucesterGloucestershireTewkesburyGL3 4UEGR41008FreeholdHouse2EUV-SHE88,8549599512 Napier Drive Brockworth GloucesterGloucestershireTewkesburyGL3 4UEGR41008FreeholdHouse2EUV-SHE88,8549599512 Napier Drive Brockworth GloucesterGloucestershireTewkesburyGL3 4UEGR41008FreeholdHouse2EUV-SHE88,8549949555 Shoe Lane Paulton BristolBristolBath & Ne SomersetBS3 7ANST337625FreeholdHouse2EUV-SHE34,8009949665 Shoe Lane Paulton BristolBristolBath & Ne Some | 95985 | 47 Peregrine Road Brockworth Gloucester | Gloucestershire | Tewkesbury | GL3 4ZE | GR410100 | Freehold | Bungalow | 2 | EUV-SH | £76,777 | |
| 9598853 Peregrine Road Brockworth GloucesterGloucestershireTewkesburyGL3 4ZEGR410100FreeholdBungalow2EUV-SHE76,7779598064 Peregrine Road Brockworth GloucesterGloucestershireTewkesburyGL3 4ZEGR410100FreeholdBungalow2EUV-SHE76,7779599064 Peregrine Road Brockworth GloucesterGloucestershireTewkesburyGL3 4ZEGR410100FreeholdHouse3EUV-SHE82,8649599110 Napier Drive Brockworth GloucesterGloucestershireTewkesburyGL3 4UEGR410098FreeholdHouse4EUV-SHE88,4549599012 Napier Drive Brockworth GloucesterGloucestershireTewkesburyGL3 4UEGR410098FreeholdHouse2EUV-SHE88,4549599455 Shoe Lane Paulton BristolBristolBath & Ne SomersetBS39 7ANST337625FreeholdHouse2EUV-SHE71,4569949555 Shoe Lane Paulton BristolBristolBath & Ne SomersetBS39 7ANST337625FreeholdHouse2EUV-SHE34,8009949665 Shoe Lane Paulton BristolBristolBath & Ne SomersetBS39 7ANST337625FreeholdHouse2EUV-SHE34,8009949965 Shoe Lane Paulton BristolBristolBath & Ne SomersetBS39 7ANST337625FreeholdFlat2EUV-SHE34,8009949965 Shoe Lane Paulton BristolBristolBath & Ne SomersetBS39 | 95986 | 49 Peregrine Road Brockworth Gloucester | Gloucestershire | Tewkesbury | GL3 4ZE | GR410100 | Freehold | Bungalow | 2 | EUV-SH | £75,750 | |
| 9598962 Peregrine Road Brockworth GloucesterGloucestershireTewkesburyGL3 4ZEGR4 10100FreeholdBungalow2EUV-SHÉ76,7779599066 Peregrine Road Brockworth GloucesterGloucestershireTewkesburyGL3 4ZEGR4 10100FreeholdHouse3EUV-SHÉ82,8649599110 Napier Drive Brockworth GloucesterGloucestershireTewkesburyGL3 4UEGR4 10098FreeholdHouse4EUV-SHÉ88,454959912 Napier Drive Brockworth GloucesterGloucestershireTewkesburyGL3 4UEGR4 10098FreeholdHouse4EUV-SHÉ88,4549949455 Shoe Laen Paulton BristolBristolBath & Ne SomersetB539 7ANST337625FreeholdHouse2EUV-SHÉ71,4569949557 Shoe Laen Paulton BristolBristolBath & Ne SomersetB539 7ANST337625FreeholdHouse2EUV-SHÉ71,4569949659 Shoe Lane Paulton BristolBristolBath & Ne SomersetB539 7ANST337625FreeholdHouse2EUV-SHÉ34,8009949965 Shoe Lane Paulton BristolBristolBath & Ne SomersetB539 7ANST337625FreeholdFlat2EUV-SHÉ34,8009950067 Shoe Lane Paulton BristolBristolBath & Ne SomersetB539 7ANST337625FreeholdFlat2EUV-SHÉ34,8009950169 Shoe Lane Paulton BristolBristolBath & Ne SomersetB539 7AN <t< td=""><td>95987</td><td>51 Peregrine Road Brockworth Gloucester</td><td>Gloucestershire</td><td>Tewkesbury</td><td>GL3 4ZE</td><td>GR410100</td><td>Freehold</td><td>Bungalow</td><td>2</td><td>EUV-SH</td><td>£75,750</td><td></td></t<> | 95987 | 51 Peregrine Road Brockworth Gloucester | Gloucestershire | Tewkesbury | GL3 4ZE | GR410100 | Freehold | Bungalow | 2 | EUV-SH | £75,750 | |
| 9599064 Peregrine Road Brockworth GloucesterGloucestershireTewkesburyGL3 4ZEGR410100FreeholdHouse3EUV-SH£82,8649599110 Napier Drive Brockworth GloucesterGloucestershireTewkesburyGL3 4UEGR410098FreeholdHouse3EUV-SH£82,8649599912 Napier Drive Brockworth GloucesterGloucestershireTewkesburyGL3 4UEGR410098FreeholdHouse4EUV-SH£88,4549599912 Napier Drive Brockworth GloucesterGloucestershireTewkesburyGL3 4UEGR410098FreeholdHouse2EUV-SH£88,4549949455 Shoe Lane Paulton BristolBristolBath & Ne SomersetBS39 7ANST337625FreeholdHouse2EUV-SH£71,4569949557 Shoe Lane Paulton BristolBristolBath & Ne SomersetBS39 7ANST337625FreeholdHouse2EUV-SH£34,8009949661 Shoe Lane Paulton BristolBristolBath & Ne SomersetBS39 7ANST337625FreeholdHouse2EUV-SH£34,8009949761 Shoe Lane Paulton BristolBristolBath & Ne SomersetBS39 7ANST337625FreeholdFlat2EUV-SH£34,8009949965 Shoe Lane Paulton BristolBristolBath & Ne SomersetBS39 7ANST337625FreeholdFlat2EUV-SH£34,8009950067 Shoe Lane Paulton BristolBristolBath & Ne SomersetBS39 7ANST3376 | 95988 | 53 Peregrine Road Brockworth Gloucester | Gloucestershire | Tewkesbury | GL3 4ZE | GR410100 | Freehold | Bungalow | 2 | EUV-SH | £76,777 | |
| 9599166 Peregrine Road Brockworth GloucesterGloucestershireTewkesburyGL3 4ZEGR410008FreeholdHouse3EUV-SH£82,8649599810 Napier Drive Brockworth GloucesterGloucestershireTewkesburyGL3 4UEGR410098FreeholdHouse4EUV-SH£88,4549599912 Napier Drive Brockworth GloucesterGloucestershireTewkesburyGL3 4UEGR410098FreeholdHouse4EUV-SH£88,4549949455 Shoe Lane Paulton BristolBristolBath & Ne SomersetBS39 7ANST337625FreeholdHouse2EUV-SH£71,4569949659 Shoe Lane Paulton BristolBristolBath & Ne SomersetBS39 7ANST337625FreeholdHouse2EUV-SH£71,45699497G1 Shoe Lane Paulton BristolBristolBath & Ne SomersetBS39 7ANST337625FreeholdFlat2EUV-SH£34,8009949965 Shoe Lane Paulton BristolBristolBath & Ne SomersetBS39 7ANST337625FreeholdFlat2EUV-SH£34,8009949965 Shoe Lane Paulton BristolBristolBath & Ne SomersetBS39 7ANST337625FreeholdFlat2EUV-SH£34,8009950167 Shoe Lane Paulton BristolBristolBath & Ne SomersetBS39 7ANST337625FreeholdFlat2EUV-SH£34,8009950271 Shoe Lane Paulton BristolBristolBath & Ne SomersetBS39 7ANST337625 <td< td=""><td>95989</td><td>62 Peregrine Road Brockworth Gloucester</td><td>Gloucestershire</td><td>Tewkesbury</td><td>GL3 4ZE</td><td>GR410100</td><td>Freehold</td><td>Bungalow</td><td>2</td><td>EUV-SH</td><td>£76,777</td><td></td></td<> | 95989 | 62 Peregrine Road Brockworth Gloucester | Gloucestershire | Tewkesbury | GL3 4ZE | GR410100 | Freehold | Bungalow | 2 | EUV-SH | £76,777 | |
| 9599810 Napier Drive Brockworth GloucesterGloucestershireTewkesburyGL3 4UEGR410098FreeholdHouse4EUV-SH£88,454959912 Napier Drive Brockworth GloucesterGloucestershireTewkesburyGL3 4UEGR410098FreeholdHouse4EUV-SH£88,4549949455 Shoe Lane Paulton BristolBristolBath & Ne SomerstB53 97ANST337625FreeholdHouse2EUV-SH£71,4569949559 Shoe Lane Paulton BristolBristolBath & Ne SomerstB53 97ANST337625FreeholdHouse2EUV-SH£71,4569949669 Shoe Lane Paulton BristolBristolBath & Ne SomerstB53 97ANST337625FreeholdFlat2EUV-SH£34,8009949761 Shoe Lane Paulton BristolBristolBath & Ne SomerstB53 97ANST337625FreeholdFlat2EUV-SH£34,8009950067 Shoe Lane Paulton BristolBristolBath & Ne SomerstB53 97ANST337625FreeholdFlat2EUV-SH£34,8009950169 Shoe Lane Paulton BristolBristolBath & Ne SomerstB53 97ANST337625FreeholdFlat2EUV-SH£34,8009950271 Shoe Lane Paulton BristolBristolBath & Ne SomerstB53 97ANST337625FreeholdFlat2EUV-SH£34,8009950169 Shoe Lane Paulton BristolBristolBath & Ne SomerstB53 97ANST337625FreeholdFl | 95990 | 64 Peregrine Road Brockworth Gloucester | Gloucestershire | Tewkesbury | GL3 4ZE | GR410100 | Freehold | House | 3 | EUV-SH | £82,864 | |
| 9599810 Napier Drive Brockworth GloucesterGloucestershireTewkesburyGL3 4UEGR410098FreeholdHouse4EUV-SH£88,454959912 Napier Drive Brockworth GloucesterGloucestershireTewkesburyGL3 4UEGR410098FreeholdHouse4EUV-SH£88,4549949455 Shoe Lane Paulton BristolBristolBath & Ne SomerstB53 97ANST337625FreeholdHouse2EUV-SH£71,4569949559 Shoe Lane Paulton BristolBristolBath & Ne SomerstB53 97ANST337625FreeholdHouse2EUV-SH£71,4569949669 Shoe Lane Paulton BristolBristolBath & Ne SomerstB53 97ANST337625FreeholdFlat2EUV-SH£34,8009949761 Shoe Lane Paulton BristolBristolBath & Ne SomerstB53 97ANST337625FreeholdFlat2EUV-SH£34,8009950067 Shoe Lane Paulton BristolBristolBath & Ne SomerstB53 97ANST337625FreeholdFlat2EUV-SH£34,8009950169 Shoe Lane Paulton BristolBristolBath & Ne SomerstB53 97ANST337625FreeholdFlat2EUV-SH£34,8009950271 Shoe Lane Paulton BristolBristolBath & Ne SomerstB53 97ANST337625FreeholdFlat2EUV-SH£34,8009950169 Shoe Lane Paulton BristolBristolBath & Ne SomerstB53 97ANST337625FreeholdFl | 95991 | 66 Peregrine Road Brockworth Gloucester | Gloucestershire | Tewkesbury | GL3 4ZE | GR410100 | Freehold | House | 3 | EUV-SH | £82,864 | |
| 9949455 Shoe Lane Paulton BristolBristolBath & Ne SomersetBS39 7ANST337625FreeholdHouse2EUV-SHF71,4569949557 Shoe Lane Paulton BristolBristolBath & Ne SomersetBS39 7ANST337625FreeholdHouse2EUV-SHF71,4569949659 Shoe Lane Paulton BristolBristolBath & Ne SomersetBS39 7ANST337625FreeholdHouse2EUV-SHF71,4569949761 Shoe Lane Paulton BristolBristolBath & Ne SomersetBS39 7ANST337625FreeholdFlat2EUV-SHF34,8009949965 Shoe Lane Paulton BristolBristolBath & Ne SomersetBS39 7ANST337625FreeholdFlat2EUV-SHF34,8009950067 Shoe Lane Paulton BristolBristolBath & Ne SomersetBS39 7ANST337625FreeholdFlat2EUV-SHF34,8009950169 Shoe Lane Paulton BristolBristolBath & Ne SomersetBS39 7ANST337625FreeholdFlat2EUV-SHF34,8009950271 Shoe Lane Paulton BristolBristolBath & Ne SomersetBS39 7ANST337625FreeholdFlat2EUV-SHF34,8009950271 Shoe Lane Paulton BristolBristolBath & Ne SomersetBS39 7ANST337625FreeholdFlat2EUV-SHF34,8009950373 Shoe Lane Paulton BristolBristolBath & Ne SomersetBS39 7ANST337625FreeholdFlat< | 95998 | 10 Napier Drive Brockworth Gloucester | Gloucestershire | | GL3 4UE | GR410098 | Freehold | House | 4 | EUV-SH | £88,454 | |
| 9949455 Shoe Lane Paulton BristolBristolBath & Ne SomersetBS39 7ANST337625FreeholdHouse2EUV-SHF71,4569949557 Shoe Lane Paulton BristolBristolBath & Ne SomersetBS39 7ANST337625FreeholdHouse2EUV-SHF71,4569949659 Shoe Lane Paulton BristolBristolBath & Ne SomersetBS39 7ANST337625FreeholdHouse2EUV-SHF71,4569949761 Shoe Lane Paulton BristolBristolBath & Ne SomersetBS39 7ANST337625FreeholdFlat2EUV-SHF34,8009949965 Shoe Lane Paulton BristolBristolBath & Ne SomersetBS39 7ANST337625FreeholdFlat2EUV-SHF34,8009950067 Shoe Lane Paulton BristolBristolBath & Ne SomersetBS39 7ANST337625FreeholdFlat2EUV-SHF34,8009950169 Shoe Lane Paulton BristolBristolBath & Ne SomersetBS39 7ANST337625FreeholdFlat2EUV-SHF34,8009950271 Shoe Lane Paulton BristolBristolBath & Ne SomersetBS39 7ANST337625FreeholdFlat2EUV-SHF34,8009950271 Shoe Lane Paulton BristolBristolBath & Ne SomersetBS39 7ANST337625FreeholdFlat2EUV-SHF34,8009950373 Shoe Lane Paulton BristolBristolBath & Ne SomersetBS39 7ANST337625FreeholdFlat< | 95999 | 12 Napier Drive Brockworth Gloucester | Gloucestershire | Tewkesbury | GL3 4UE | GR410098 | Freehold | House | 4 | EUV-SH | £88,454 | |
| 9949557 Shoe Lane Paulton BristolBristolBristolBath & Ne SomersetBS39 7ANST337625FreeholdHouse2EUV-SH£71,4569949659 Shoe Lane Paulton BristolBristolBath & Ne SomersetBS39 7ANST337625FreeholdHouse2EUV-SH£71,4569949761 Shoe Lane Paulton BristolBristolBristolBath & Ne SomersetBS39 7ANST337625FreeholdFlat2EUV-SH£34,8009949965 Shoe Lane Paulton BristolBristolBath & Ne SomersetBS39 7ANST337625FreeholdFlat2EUV-SH£34,8009950067 Shoe Lane Paulton BristolBristolBath & Ne SomersetBS39 7ANST337625FreeholdFlat2EUV-SH£34,8009950169 Shoe Lane Paulton BristolBristolBath & Ne SomersetBS39 7ANST337625FreeholdFlat2EUV-SH£34,8009950271 Shoe Lane Paulton BristolBristolBath & Ne SomersetBS39 7ANST337625FreeholdFlat2EUV-SH£34,8009950271 Shoe Lane Paulton BristolBristolBath & Ne SomersetBS39 7ANST337625FreeholdFlat2EUV-SH£34,8009950473 Shoe Lane Paulton BristolBristolBath & Ne SomersetBS39 7ANST337625FreeholdFlat2EUV-SH£34,8009950473 Shoe Lane Paulton BristolBristolBath & Ne SomersetBS39 7ANST337625 | 99494 | 55 Shoe Lane Paulton Bristol | Bristol | Bath & Ne Somerset | BS39 7AN | ST337625 | Freehold | House | 2 | EUV-SH | £71.456 | |
| 9949659 Shoe Lane Paulton BristolBristolBath & Ne SomersetBS39 7ANST337625FreeholdHouse2EUV-SH£71,4569949761 Shoe Lane Paulton BristolBristolBath & Ne SomersetBS39 7ANST337625FreeholdFlat2EUV-SH£34,8009949965 Shoe Lane Paulton BristolBristolBristolBath & Ne SomersetBS39 7ANST337625FreeholdFlat2EUV-SH£34,8009950067 Shoe Lane Paulton BristolBristolBath & Ne SomersetBS39 7ANST337625FreeholdFlat2EUV-SH£34,8009950169 Shoe Lane Paulton BristolBristolBath & Ne SomersetBS39 7ANST337625FreeholdFlat2EUV-SH£34,8009950271 Shoe Lane Paulton BristolBristolBath & Ne SomersetBS39 7ANST337625FreeholdFlat2EUV-SH£34,8009950373 Shoe Lane Paulton BristolBristolBath & Ne SomersetBS39 7ANST337625FreeholdFlat2EUV-SH£34,8009950473 Shoe Lane Paulton BristolBristolBath & Ne SomersetBS39 7ANST337625FreeholdFlat2EUV-SH£34,8009950473 Shoe Lane Paulton BristolBristolBath & Ne SomersetBS39 7ANST337625FreeholdFlat2EUV-SH£34,8009950473 Shoe Lane Paulton BristolBristolBath & Ne SomersetBS39 7ANST337625Freehold | | | | | | | | | 2 | | | |
| 9949761 Shoe Lane Paulton BristolBristolBristolBath & Ne SomersteBS39 7ANST337625FreeholdFlat2EUV-SH£34,8009949065 Shoe Lane Paulton BristolBristolBristolBath & Ne SomersteBS39 7ANST337625FreeholdFlat2EUV-SH£34,8009950067 Shoe Lane Paulton BristolBristolBath & Ne SomersteBS39 7ANST337625FreeholdFlat2EUV-SH£34,8009950169 Shoe Lane Paulton BristolBristolBath & Ne SomersteBS39 7ANST337625FreeholdFlat2EUV-SH£34,8009950271 Shoe Lane Paulton BristolBristolBath & Ne SomersteBS39 7ANST337625FreeholdFlat2EUV-SH£34,8009950373 Shoe Lane Paulton BristolBristolBath & Ne SomersteBS39 7ANST337625FreeholdFlat2EUV-SH£34,8009950475 Shoe Lane Paulton BristolBristolBath & Ne SomersteBS39 7ANST337625FreeholdFlat2EUV-SH£34,8009950475 Shoe Lane Paulton BristolBristolBath & Ne SomersteBS39 7ANST337625FreeholdFlat2EUV-SH£34,8009950475 Shoe Lane Paulton BristolBristolBath & Ne SomersteBS39 7ANST337625FreeholdFlat2EUV-SH£34,8009950575 Shoe Lane Paulton BristolBristolBath & Ne SomersteBS39 7ANST337625 <t< td=""><td></td><td></td><td></td><td></td><td></td><td></td><td></td><td></td><td></td><td></td><td></td><td></td></t<> | | | | | | | | | | | | |
| 9949965 Shoe Lane Paulton BristolBristolBath & Ne SomersetBS39 7ANST337625FreeholdFlat2EUV-SH£34,8009950067 Shoe Lane Paulton BristolBristolBath & Ne SomersetBS39 7ANST337625FreeholdFlat2EUV-SH£34,8009950169 Shoe Lane Paulton BristolBristolBath & Ne SomersetBS39 7ANST337625FreeholdFlat2EUV-SH£34,8009950169 Shoe Lane Paulton BristolBristolBath & Ne SomersetBS39 7ANST337625FreeholdFlat2EUV-SH£34,8009950271 Shoe Lane Paulton BristolBristolBath & Ne SomersetBS39 7ANST337625FreeholdFlat2EUV-SH£34,8009950373 Shoe Lane Paulton BristolBristolBath & Ne SomersetBS39 7ANST337625FreeholdFlat2EUV-SH£34,8009950475 Shoe Lane Paulton BristolBristolBath & Ne SomersetBS39 7ANST337625FreeholdFlat2EUV-SH£34,8009950475 Shoe Lane Paulton BristolBristolBath & Ne SomersetBS39 7ANST337625FreeholdFlat2EUV-SH£34,8009950475 Shoe Lane Paulton BristolBristolBath & Ne SomersetBS39 7ANST337625FreeholdFlat2EUV-SH£34,8009950575 Noe Lane Paulton BristolBristolBath & Ne SomersetBS39 7ANST337625FreeholdFlat2 | | | | | | | | | | | | |
| 9950067 Shoe Lane Paulton BristolBristolBath & Ne SomersetBS39 7ANST337625FreeholdFlat2EUV-SH£34,8009950169 Shoe Lane Paulton BristolBristolBath & Ne SomersetBS39 7ANST337625FreeholdFlat2EUV-SH£34,8009950271 Shoe Lane Paulton BristolBristolBristolBath & Ne SomersetBS39 7ANST337625FreeholdFlat2EUV-SH£34,8009950373 Shoe Lane Paulton BristolBristolBath & Ne SomersetBS39 7ANST337625FreeholdFlat2EUV-SH£34,8009950475 Shoe Lane Paulton BristolBristolBath & Ne SomersetBS39 7ANST337625FreeholdFlat2EUV-SH£34,8009950475 Shoe Lane Paulton BristolBristolBath & Ne SomersetBS39 7ANST337625FreeholdFlat2EUV-SH£34,8009950577 Shoe Lane Paulton BristolBristolBath & Ne SomersetBS39 7ANST337625Freehold< | | | | | | | | | | | | |
| 9950169 Shoe Lane Paulton BristolBristolBristolBath & Ne SomersteBS39 7ANST337625FreeholdFlat2EUV-SH£34,8009950271 Shoe Lane Paulton BristolBristolBath & Ne SomersteBS39 7ANST337625FreeholdFlat2EUV-SH£34,8009950373 Shoe Lane Paulton BristolBristolBristolBath & Ne SomersteBS39 7ANST337625FreeholdFlat2EUV-SH£34,8009950475 Shoe Lane Paulton BristolBristolBath & Ne SomersteBS39 7ANST337625FreeholdFlat2EUV-SH£34,8009950475 Shoe Lane Paulton BristolBristolBath & Ne SomersteBS39 7ANST337625FreeholdFlat2EUV-SH£34,8009950577 Shoe Lane Paulton BristolBristolBath & Ne SomersteBS39 7ANST337625FreeholdFlat2EUV-SH£34,900 | | | | | | | | | | | | |
| 99502 71 Shoe Lane Paulton Bristol Bristol Bath & Ne Somerset BS39 7AN ST337625 Freehold Flat 2 EUV-SH £34,800 99503 73 Shoe Lane Paulton Bristol Bristol Bath & Ne Somerset BS39 7AN ST337625 Freehold Flat 2 EUV-SH £29,000 99504 75 Shoe Lane Paulton Bristol Bristol Bath & Ne Somerset BS39 7AN ST337625 Freehold Flat 2 EUV-SH £29,000 99504 75 Shoe Lane Paulton Bristol Bristol Bath & Ne Somerset BS39 7AN ST337625 Freehold Flat 2 EUV-SH £34,800 99505 77 Shoe Lane Paulton Bristol Bristol Bath & Ne Somerset BS39 7AN ST337625 Freehold Flat 2 EUV-SH £34,900 | | | | | | | | | | | | |
| 99503 73 Shoe Lane Paulton Bristol Bristol Bath & Ne Somerset BS39 7AN ST337625 Freehold Flat 2 EUV-SH £29,000 99504 75 Shoe Lane Paulton Bristol Bristol Bath & Ne Somerset BS39 7AN ST337625 Freehold Flat 2 EUV-SH £34,800 99505 77 Shoe Lane Paulton Bristol Bristol Bath & Ne Somerset BS39 7AN ST337625 Freehold Flat 2 EUV-SH £34,800 99505 77 Shoe Lane Paulton Bristol Bristol Bath & Ne Somerset BS39 7AN ST337625 Freehold Flat 2 EUV-SH £34,900 | | | | | | | | | | | | |
| 99504 75 Shoe Lane Paulton Bristol Bristol Bath & Ne Somerset BS39 7AN ST337625 Freehold Flat 2 EUV-SH £34,800 99505 77 Shoe Lane Paulton Bristol Bristol Bath & Ne Somerset BS39 7AN ST337625 Freehold Flat 2 EUV-SH £34,900 | | | | | | | | | | | | |
| 99505 77 Shoe Lane Paulton Bristol Bristol Bristol Bristol Bath & Ne Somerset BS39 7AN ST337625 Freehold Flat 2 EUV-SH £34,900 | | | | | | | | | | | | |
| | | | | | | | | | | | | |
| 100251 52,3010EILANTOW Way,BIOCKWOITH GIOUCESTEISIIIRE LEWKESDUIY GL3 4F2 GK415974 FREEDOID HOUSE Z EUV-5H ±73,700 | | | | | | | | | | | | |
| | 100237 | 32,GOIGEN ATTOW WAY,DIUCKWUTT | Gioucestersnire | rewicespury | GL3 4FZ | GN419974 | rieenoid | nouse | 2 | EUV-SH | £/3,/00 | |

| JLL |
|---------------------------------------|
| Sovereign Housing Association Limited |
| Sovereign Housing Capital Plc |
| 31 October 2019 |
| |

| | | | | | | | | Bedroom | Basis of | | |
|----------------------|--|----------------------|-------------------|----------------------|----------------------|------------------------|------------|---------|------------------------|---------|------|
| New ActiveH Asset ID | Address | County | Local Authority | Postcode | Title Number | Freehold or Leasehold? | Asset Type | Numbers | Valuation | EUV-SH | MV-T |
| 100238 | 66,Sapphire Way,Brockworth | Gloucestershire | Tewkesbury | GL3 4FB | GR419974 | Freehold | House | 2 | EUV-SH | £73,700 | |
| 100268 | 22,Golden Arrow Way,Brockworth | Gloucestershire | Tewkesbury | GL3 4FZ | GR419974 | Freehold | House | 4 | EUV-SH | £88,454 | |
| 100269 | 24,Golden Arrow Way,Brockworth | Gloucestershire | Tewkesbury | GL3 4FZ | GR419974 | Freehold | House | 4 | EUV-SH | £88,454 | |
| 100270 | 26,Golden Arrow Way,Brockworth | Gloucestershire | Tewkesbury | GL3 4FZ | GR419974 | Freehold | House | 4 | EUV-SH | £88,454 | |
| 100271 | 28,Golden Arrow Way,Brockworth | Gloucestershire | Tewkesbury | GL3 4FZ | GR419974 | Freehold | House | 4 | EUV-SH | £88,454 | |
| 100272 | 30,Golden Arrow Way,Brockworth | Gloucestershire | Tewkesbury | GL3 4FZ | GR419974 | Freehold | House | 4 | EUV-SH | £88,454 | |
| 100279 | 36, Juniper Way, Brockworth | Gloucestershire | Tewkesbury | GL3 4FQ | GR420046 | Freehold | House | 2 | EUV-SH | £72,108 | |
| 100280 | 38, Juniper Way, Brockworth | Gloucestershire | Tewkesbury | GL3 4FQ | GR420046 | Freehold | House | 2 | EUV-SH | £72,108 | |
| 100281 | 40, Juniper Way, Brockworth | Gloucestershire | Tewkesbury | GL3 4FQ | GR420046 | Freehold | House | 2 | EUV-SH | £80,873 | |
| 100282 | 42, Juniper Way, Brockworth | Gloucestershire | Tewkesbury | GL3 4FQ | GR420046 | Freehold | House | 2 | EUV-SH | £80,873 | |
| 100471 | 8,Hawthorne Close,Brockworth | Gloucestershire | Tewkesbury | GL3 4GX | GR420045 | Freehold | House | 2 | EUV-SH | £82,100 | |
| 100472 | 9,Hawthorne Close,Brockworth | Gloucestershire | Tewkesbury | GL3 4GX | GR420045 | Freehold | House | 2 | EUV-SH | £73,500 | |
| 100473 | 10, Hawthorne Close, Brockworth | Gloucestershire | Tewkesbury | GL3 4GX | GR420045 | Freehold | House | 2 | EUV-SH | £72,108 | |
| 100474 | 11,Hawthorne Close,Brockworth | Gloucestershire | Tewkesbury | GL3 4GX | GR420045 | Freehold | House | 2 | EUV-SH | £72,108 | |
| 155050 | 12,Hawthorne Close,Brockworth | Gloucestershire | Tewkesbury | GL3 4GX | GR420045 | Freehold | House | 3 | EUV-SH | £80,873 | |
| 155051 | 13,Hawthorne Close,Brockworth | Gloucestershire | Tewkesbury | GL3 4GX | GR420045 | Freehold | House | 3 | EUV-SH | £80,873 | |
| 155052 | 46, Juniper Way, Brockworth | Gloucestershire | Tewkesbury | GL3 4FQ | GR420046 | Freehold | House | 2 | EUV-SH | £72,108 | |
| 155053 | 44, Juniper Way, Brockworth | Gloucestershire | Tewkesbury | GL3 4FQ | GR420046 | Freehold | House | 2 | EUV-SH | £72,108 | |
| N/A | 37, Barley Close, Wallingford | Oxfordshire | South Oxfordshire | OX10 9BX | ON261580 | Freehold | Flat | | Nil Value | | |
| Unknown | 6 Church Court, Church Road | Bristol | North Somerset | BS40 5SG | AV222449 | Freehold | | | Nil Value | | |
| Unknown | 1 Gordons Place, Heavitree | Devon | | EX1 2RF | DN381410 | | | | Nil Value | | |
| Unknown | 2 Gordons Place, Heavitree | Devon | | EX1 2RF | DN381410 | | | | Nil Value | | |
| Unknown | 3 Gordons Place, Heavitree | Devon | | EX1 2RF | DN381410 | | | | Nil Value | | |
| Unknown | 4 Gordons Place, Heavitree | Devon | | EX1 2RF | DN381410 | | | | Nil Value | | |
| Unknown | 5 Gordons Place, Heavitree | Devon | | EX1 2RF | DN381410 | | | | Nil Value | | |
| Unknown | 6 Gordons Place, Heavitree | Devon | | EX1 2RF | DN381410 | | | | Nil Value | | |
| Unknown | 7 Gordons Place, Heavitree | Devon | | EX1 2RF | DN381410 | | | | Nil Value | | |
| Unknown | 11 Gordons Place, Heavitree | Devon | | EX1 2RF | DN381410 | | | | Nil Value | | |
| Unknown | 12 Gordons Place, Heavitree | Devon | | EX1 2RF | DN381410 | | | | Nil Value | | |
| Unknown | 14 Gordons Place, Heavitree | Devon | | EX1 2RF | DN381410 | | | | Nil Value | | |
| Unknown Unknown | 15 Gordons Place, Heavitree | Devon | | EX1 2RF EX1 2RF | DN381410 DN381410 | | | | Nil Value Nil Value | | |
| | 2 GF Shops Gordons Place, Heavitree | Devon | | | | | | | | | |
| Unknown Unknown | 42 Silver Birch Road, Little Stoke 2 Aldbury Court, Grove Road, | Bristol Hampshire | New Forest | BS34 6RN BH25 7DJ | GR249421 HP614199 | | | | Nil Value Nil Value | | |
| Unknown | 6 Aldbury Court, Grove Road, | Hampshire | New Forest | BH25 7DJ | HP614199 | | | | Nil Value | | |
| Unknown | 8 Aldbury Court, Grove Road, | Hampshire | New Forest | BH25 7DJ BH25 7DJ | HP614199 | | | | Nil Value | | |
| Unknown | 15 Aldbury Court, Grove Road, | Hampshire | New Forest | BH25 7DJ | HP614199 | | | | Nil Value | | |
| Unknown | 18 Aldbury Court, Grove Road, | Hampshire | New Forest | BH25 7DJ | HP614199 | | | | Nil Value | | |
| Unknown | 20 Aldbury Court, Grove Road, | Hampshire | New Forest | BH25 7DJ | HP614199 | | | | Nil Value | | |
| Unknown | Flat 80 Euston Grove, Ringwood | Hampshire | New Forest | BH24 1FB | HP435474 | | | | Nil Value | | |
| Unknown | Flat 85 Euston Grove, Ringwood | Hampshire | | BH24 1FB | HP435474 | | | | Nil Value | | |
| Unknown | 8 Loyd Lindsay Square, Winchester | Hampshire | | SO22 5PA | HP659575 | | | | Nil Value | | |
| Unknown | 14 Loyd Lindsay Square, Winchester | Hampshire | | SO22 5PA | HP659575 | | | | Nil Value | | |
| Unknown | 11 Loyd Lindsay Square, Winchester | Hampshire | | SO22 5PA | HP659575 | | | | Nil Value | | |
| Unknown | 2 Friars Oak, Boyneswood, Medstead | Hampshire | East Hampshire | GU34 5EU | SH16475 | Freehold | | | Nil Value | | |
| Unknown | 32 Maritime Avenue, Marchwood, Southampton | Hampshire | New Forest | SO40 4AS | HP568336 | Treenold | | | Nil Value | | |
| 5341 | Flat 1 Culross House, 18 Wellington Road, Bournemouth | Dorset | Bournemouth | BH8 8JN | DT49225 | Freehold | Flat | 2 | Nil Value | | |
| 5342 | Flat 2 Culross House, 18 Wellington Road, Bournemouth | Dorset | Bournemouth | BH8 8JN | DT49225 | Freehold | Flat | 2 | Nil Value | | |
| 5349 | 9 Culross House, 18 Wellington Road, Bournemouth | Dorset | Bournemouth | BH8 8JN | DT49225 | Freehold | Flat | 2 | Nil Value | | |
| 5598 | 2 Lundy Court, 5 Wellington Road, Bournemouth | Dorset | Bournemouth | BH8 8JD | DT250496 | Leasehold | Flat | 2 | Nil Value | | |
| 5601 | 5 Lundy Court, 5 Wellington Road, Bournemouth | Dorset | Bournemouth | BH8 8JD | DT250496 | Leasehold | Flat | 2 | Nil Value | | |
| 5602 | 6 Lundy Court, 5 Wellington Road, Bournemouth | Dorset | Bournemouth | BH8 8JD | DT250496 | Leasehold | Flat | 2 | Nil Value | | |
| 5604 | 8 Lundy Court, 5 Wellington Road, Bournemouth | Dorset | Bournemouth | BH8 8JD | DT250496 | Leasehold | Flat | 2 | Nil Value | | |
| 5606 | 10 Lundy Court, 5 Wellington Road, Bournemouth | Dorset | Bournemouth | BH8 8JD | DT250496 | Leasehold | Flat | 2 | Nil Value | | |
| 10171 | 1 Acorn Avenue, Seldown Park, Poole | Dorset | Poole | BH15 1RG | DT318842 | Freehold | Flat | 2 | Nil Value | | |
| 10212 | 22 Walking Field Lane, Seldown Park, Poole | Dorset | Poole | BH15 1RE | DT318842 | Freehold | Flat | 2 | Nil Value | | |
| 10214 | 26 Walking Field Lane, Seldown Park, Poole | Dorset | Poole | BH15 1RE | DT318842 | Freehold | Flat | 2 | EUV-SH | 39000 | |
| 10230 | 8 Acorn Avenue, Seldown Park, Poole | Dorset | Poole | BH15 1RG | DT318842 | Freehold | Flat | | Nil Value | | |
| | | | | | | | | | | | |

| JLL |
|---------------------------------------|
| Sovereign Housing Association Limited |
| Sovereign Housing Capital Plc |
| 31 October 2019 |
| |

| | | | | | | | | Bedroom | Basis of | | |
|----------------------|--|-----------------|---------------------|----------|--------------|------------------------|-----------------|---------|-----------|--------|------|
| New ActiveH Asset ID | Address | County | Local Authority | Postcode | Title Number | Freehold or Leasehold? | Asset Type | Numbers | Valuation | EUV-SH | MV-T |
| 10231 | 6 Acorn Avenue, Seldown Park, Poole | Dorset | Poole | BH15 1RG | DT318842 | Freehold | Flat | 2 | Nil Value | | |
| 10242 | 4 Acorn Avenue, Seldown Park, Poole | Dorset | Poole | BH15 1RG | DT318842 | Freehold | Flat | 2 | Nil Value | | |
| 10243 | 12 Oak Drive, Seldown Park, Poole | Dorset | Poole | BH15 1RF | DT318842 | Freehold | House | 3 | Nil Value | | |
| 11349 | 10 Walking Field Lane, Seldown Park Poole (Community Centre) | Dorset | Poole | BH15 1RE | DT318842 | Freehold | Community Centr | 0 | Nil Value | | |
| 25373 | 74 Porlock Road, Millbrook, Southampton | Hampshire | Southampton | SO16 9JD | HP736830 | Freehold | House | 3 | Nil Value | | |
| 61726 | 18, Rowan Drive, Newbury | Berkshire | West Berkshire | RG14 1LY | BK282794 | Freehold | Unknown | | Nil Value | | |
| 61727 | 20, Rowan Drive, Newbury | Berkshire | West Berkshire | RG14 1LY | BK282794 | Freehold | Unknown | | Nil Value | | |
| 61728 | 22, Rowan Drive, Newbury | Berkshire | West Berkshire | RG14 1LY | BK282794 | Freehold | Unknown | | Nil Value | | |
| 61730 | 22A, Rowan Drive, Newbury | Berkshire | West Berkshire | RG14 1LY | BK282794 | Freehold | Unknown | | Nil Value | | |
| 62306 | 5, Ely Court, High Street | Wiltshire | Swindon | SN4 9JP | WT225690 | Freehold | Flat | 2 | Nil Value | | |
| 62309 | 8, Ely Court, High Street | Wiltshire | Swindon | SN4 9JP | WT225690 | Freehold | Flat | 2 | Nil Value | | |
| 62493 | 10, Chapel Orchard, North Road | Gloucestershire | South Gloucester | BS37 7PL | GR284735 | Freehold | Flat | 2 | Nil Value | | |
| 69095 | F4, Melbourne Court, Seabourne Road | Dorset | Bournemouth | BH5 2HT | DT50783 | Freehold | Flat | 1 | Nil Value | | |
| 69098 | F7, Melbourne Court, Seabourne Road | Dorset | Bournemouth | BH5 2HT | DT50783 | Freehold | Flat | 1 | Nil Value | | |
| 69099 | F8, Melbourne Court, Seabourne Road | Dorset | Bournemouth | BH5 2HT | DT50783 | Freehold | Flat | 2 | Nil Value | | |
| 69116 | F3, Overcombe Court, 22 St Johns Road | Dorset | Bournemouth | BH5 1EW | DT77237 | Freehold | Flat | 1 | Nil Value | | |
| 69117 | F4, Overcombe Court, 22 St Johns Road | Dorset | Bournemouth | BH5 1EW | DT77237 | Freehold | Flat | 1 | Nil Value | | |
| 69118 | F5, Overcombe Court, 22 St Johns Road | Dorset | Bournemouth | BH5 1EW | DT77237 | Freehold | Flat | 1 | Nil Value | | |
| 69119 | F6, Overcombe Court, 22 St Johns Road | Dorset | Bournemouth | BH5 1EW | DT77237 | Freehold | Flat | 2 | Nil Value | | |
| 69120 | F7, Overcombe Court, 22 St Johns Road | Dorset | Bournemouth | BH5 1EW | DT77237 | Freehold | Flat | 2 | Nil Value | | |
| 69122 | F9, Overcombe Court, 22 St Johns Road | Dorset | Bournemouth | BH5 1EW | DT77237 | Freehold | Flat | 2 | Nil Value | | |
| 69124 | F11, Overcombe Court, 22 St Johns Road | Dorset | Bournemouth | BH5 1EW | DT77237 | Freehold | Flat | 2 | Nil Value | | |
| 69125 | F12, Overcombe Court, 22 St Johns Road | Dorset | Bournemouth | BH5 1EW | DT77237 | Freehold | Flat | 2 | Nil Value | | |
| 69126 | F13, Overcombe Court, 22 St Johns Road | Dorset | Bournemouth | BH5 1EW | DT77237 | Freehold | Flat | 2 | Nil Value | | |
| 69130 | F17, Overcombe Court, 22 St Johns Road | Dorset | Bournemouth | BH5 1EW | DT77237 | Freehold | Flat | 2 | Nil Value | | |
| 69132 | F19, Overcombe Court, 22 St Johns Road | Dorset | Bournemouth | BH5 1EW | DT77237 | Freehold | Flat | 2 | Nil Value | | |
| 69133 | F20, Overcombe Court, 22 St Johns Road | Dorset | Bournemouth | BH5 1EW | DT77237 | Freehold | Flat | 2 | Nil Value | | |
| 69136 | F23, Overcombe Court, 22 St Johns Road | Dorset | Bournemouth | BH5 1EW | DT77237 | Freehold | Flat | 2 | Nil Value | | |
| 69140 | F27, Overcombe Court, 22 St Johns Road | Dorset | Bournemouth | BH5 1EW | DT77237 | Freehold | Flat | 1 | Nil Value | | |
| 69142 | F29, Overcombe Court, 22 St Johns Road | Dorset | Bournemouth | BH5 1EW | DT77237 | Freehold | Flat | 2 | Nil Value | | |
| 69144 | F31, Overcombe Court, 22 St Johns Road | Dorset | Bournemouth | BH5 1EW | DT77237 | Freehold | Flat | 1 | Nil Value | | |
| 69145 | F32, Overcombe Court, 22 St Johns Road | Dorset | Bournemouth | BH5 1EW | DT77237 | Freehold | Flat | 2 | Nil Value | | |
| 69146 | F33, Overcombe Court, 22 St Johns Road | Dorset | Bournemouth | BH5 1EW | DT77237 | Freehold | Flat | 1 | Nil Value | | |
| 69282 | 2, Underhay Close, Dawlish | Devon | Teignbridge | EX7 OFA | DN626050 | Freehold | House | 2 | Nil Value | | |
| 70370 | 73, Arnolds Way, London Road | Gloucestershire | Cotswold | GL7 1TA | GR50688 | Freehold | Flat | 1 | Nil Value | | |
| 70371 | 74, Arnolds Way, London Road | Gloucestershire | Cotswold | GL7 1TA | GR50688 | Freehold | Flat | 1 | Nil Value | | |
| 72643 | F5, 29 Haden Square, Reading | Berkshire | Reading | RG1 6FE | BK465215 | Freehold | Flat | 1 | Nil Value | | |
| 75979 | 41, Barley Close, Wallingford | Oxfordshire | South Oxfordshire | OX10 9BX | ON261580 | Freehold | Flat | 2 | Nil Value | | |
| 75980 | 42, Barley Close, Wallingford | Oxfordshire | South Oxfordshire | OX10 9BX | ON261580 | Freehold | Flat | 1 | Nil Value | | |
| 77428 | 3, Cydel Court, High Street | Oxfordshire | Cherwell | OX5 2EH | ON261422 | Leasehold | Flat | 1 | Nil Value | | |
| 77430 | 5, Cydel Court, High Street | Oxfordshire | Cherwell | OX5 2EH | ON261422 | Leasehold | Flat | 1 | Nil Value | | |
| 77431 | 6, Cydel Court, High Street | Oxfordshire | Cherwell | OX5 2EH | ON261422 | Leasehold | Flat | 1 | Nil Value | | |
| 77432 | 7, Cydel Court, High Street | Oxfordshire | Cherwell | OX5 2EH | ON261422 | Leasehold | Flat | 1 | Nil Value | | |
| 77433 | 8, Cydel Court, High Street | Oxfordshire | Cherwell | OX5 2EH | ON261422 | Leasehold | Flat | 1 | Nil Value | | |
| 77434 | 9, Cydel Court, High Street | Oxfordshire | Cherwell | OX5 2EH | ON261422 | Leasehold | Flat | 1 | Nil Value | | |
| 83242 | 24, Storksbill Lane, Southmoor | Oxfordshire | Vale Of White Horse | OX13 5FQ | ON310787 | Freehold | Flat | 2 | Nil Value | | |
| 83270 | 1, Strode Court, Kennington | Oxfordshire | Vale Of White Horse | OX1 5NW | ON246586 | Freehold | Flat | 2 | Nil Value | | |
| 83271 | 2, Strode Court, Kennington | Oxfordshire | Vale Of White Horse | OX1 5NW | ON246586 | Freehold | Flat | 2 | Nil Value | | |
| 83272 | 3, Strode Court, Kennington | Oxfordshire | Vale Of White Horse | OX1 5NW | ON246586 | Freehold | Flat | 2 | Nil Value | | |
| 85556 | Flat 21 Bath Place, Winchester | Hampshire | Winchester | SO22 5HH | HP662019 | Freehold | Flat | 1 | Nil Value | | |
| 85561 | Flat 26 Bath Place, Winchester | Hampshire | Winchester | SO22 5HH | HP662019 | Freehold | Flat | 1 | Nil Value | | |
| 85562 | Flat 31 Bath Place, Winchester | Hampshire | Winchester | SO22 5HH | HP662019 | Freehold | Flat | 1 | Nil Value | | |
| 85564 | Flat 33 Bath Place, Winchester | Hampshire | Winchester | SO22 5HH | HP662019 | Freehold | Flat | 1 | Nil Value | | |
| 85566 | Flat 35 Bath Place, Winchester | Hampshire | Winchester | SO22 5HH | HP662019 | Freehold | Flat | 1 | Nil Value | | |
| Unknown | 9 Broadview Close, Kingsworthy | Hampshire | Winchester | SO23 7FL | HP735124 | Freehold | Flat | 2 | Nil Value | | |
| Unknown | 12 Broadview Close, Kingsworthy | Hampshire | Winchester | SO23 7FL | HP735124 | Freehold | Flat | 2 | Nil Value | | |
| 86523 | 16 Claines Street, | Hampshire | East Hampshire | GU34 4DG | SH37144 | Freehold | Flat | 2 | Nil Value | | |
| 86890 | 52 Cutforth Way, | Hampshire | Test Valley | SO51 0BD | HP739780 | Freehold | Flat | 2 | Nil Value | | |
| | | | | | | | | | | | |

| JLL |
|---------------------------------------|
| Sovereign Housing Association Limited |
| Sovereign Housing Capital Plc |
| 31 October 2019 |
| |

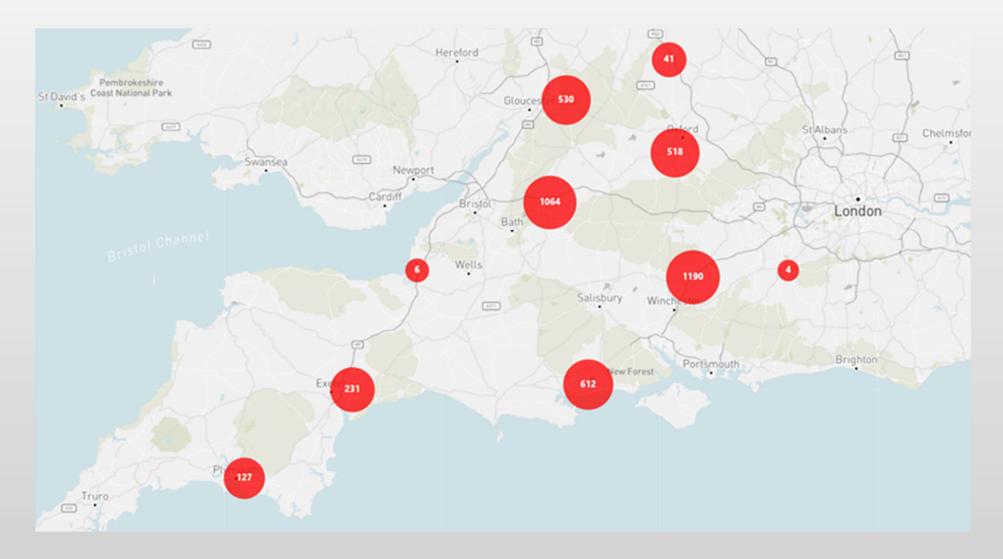
| | | | | | | | | Bedroom | Basis of | | |
|----------------------|--|------------------------|--|----------------------|----------------------|------------------------|---------------|---------|------------------------|--------|--------|
| New ActiveH Asset ID | Address | County | Local Authority | Postcode | Title Number | Freehold or Leasehold? | Asset Type | Numbers | Valuation | EUV-SH | MV-T |
| 86892 | 56 Cutforth Way, | Hampshire | Test Valley | SO51 0BD | HP739780 | Freehold | Flat | 2 | Nil Value | | |
| 88138 | Room 1, 75 Hightown Road, | Hampshire | New Forest | BH24 1NA | HP454107 | Freehold | Flat | 1 | Nil Value | | |
| 88140 | Room 2, 75 Hightown Road, | Hampshire | New Forest | BH24 1NA | HP454107 | Freehold | Flat | 1 | Nil Value | | |
| 88142 | Room 3, 75 Hightown Road, | Hampshire | New Forest | BH24 1NA | HP454107 | Freehold | Flat | 1 | Nil Value | | |
| 88144 | Room 4, 75 Hightown Road, | Hampshire | New Forest | BH24 1NA | HP454107 | Freehold | Flat | 1 | Nil Value | | |
| 88919 | Flat 9, Loyd Lindsay Square, Winchester | Hampshire | Winchester | SO22 5PA | HP659575 | Freehold | Flat | 2 | Nil Value | | |
| 89741 91031 | Flat 5 Pavilion Gardens, | Hampshire | New Forest | SO45 1FE RG21 7BL | HP703346 | Leasehold | Flat | 2 | Nil Value | | |
| 91031 91036 | 4 Skyline Plaza, Alencon Link, | Hampshire | Basingstoke & Deane | RG21 7BL RG21 7BL | HP680764 HP680764 | Leasehold | Flat Flat | 2 | Nil Value Nil Value | | |
| | 9 Skyline Plaza, Alencon Link, | Hampshire | Basingstoke & Deane | | | Leasehold | | - | | | |
| 91039 | 12 Skyline Plaza, Alencon Link, | Hampshire | Basingstoke & Deane | RG21 7BL | HP680764 | Leasehold | Flat | 1 | Nil Value | | |
| 91040 91042 | 13 Skyline Plaza, Alencon Link, 15 Skyline Plaza, Alencon Link, | Hampshire Hampshire | Basingstoke & Deane Basingstoke & Deane | RG21 7BL RG21 7BL | HP680764 HP680764 | Leasehold Leasehold | Flat Flat | 2 1 | Nil Value Nil Value | | |
| 91042 91069 | 15 Skyline Plaza, Alencon Link, 126 Skyline Plaza, Alencon Link, | Hampshire | Basingstoke & Deane Basingstoke & Deane | RG21 7BL | HP680764 | Leasehold | Flat | 2 | Nil Value | | |
| 91069 | | | | | HP680764 | | Flat | 2 | Nil Value | | |
| 91072 | 129 Skyline Plaza, Alencon Link, 130 Skyline Plaza, Alencon Link, | Hampshire | Basingstoke & Deane Basingstoke & Deane | RG21 7AQ RG21 7AQ | HP680764 | Leasehold Leasehold | Flat | 1 | Nil Value | | |
| 91073 | 130 Skyline Plaza, Alencon Link, 132 Skyline Plaza, Alencon Link, | Hampshire Hampshire | Basingstoke & Deane Basingstoke & Deane | RG21 7AQ RG21 7AQ | HP680764 | Leasehold | Flat | 2 | Nil Value | | |
| 91078 | 135 Skyline Plaza, Alencon Link, | Hampshire | Basingstoke & Deane | RG21 7AQ RG21 7AQ | HP680764 | Leasehold | Flat | 2 | Nil Value | | |
| 91095 | 206 Skyline Plaza, Alencon Link, | Hampshire | Basingstoke & Deane | RG21 7AQ | HP680764 | Leasehold | Flat | 2 | Nil Value | | |
| 91095 | 207 Skyline Plaza, Alencon Link, | Hampshire | Basingstoke & Deane | RG21 7AQ | HP680764 | Leasehold | Flat | 2 | Nil Value | | |
| 91099 | 210 Skyline Plaza, Alencon Link, | Hampshire | Basingstoke & Deane | RG21 7AQ | HP680764 | Leasehold | Flat | 0 | Nil Value | | |
| 91116 | 227 Skyline Plaza, Alencon Link, | Hampshire | Basingstoke & Deane | RG21 7AQ | HP680764 | Leasehold | Flat | 2 | Nil Value | | |
| 91119 | 230 Skyline Plaza, Alencon Link, | Hampshire | Basingstoke & Deane | RG21 7AQ | HP680764 | Leasehold | Flat | 1 | Nil Value | | |
| 91123 | 234 Skyline Plaza, Alencon Link, | Hampshire | Basingstoke & Deane | RG21 7AQ | HP680764 | Leasehold | Flat | 1 | Nil Value | | |
| 91127 | 238 Skyline Plaza, Alencon Link, | Hampshire | Basingstoke & Deane | RG21 7AQ | HP680764 | Leasehold | Flat | 0 | Nil Value | | |
| 91129 | 240 Skyline Plaza, Alencon Link, | Hampshire | Basingstoke & Deane | RG21 7AQ | HP680764 | Leasehold | Flat | 2 | Nil Value | | |
| 91133 | 244 Skyline Plaza, Alencon Link, | Hampshire | Basingstoke & Deane | RG21 7AQ | HP680764 | Leasehold | Flat | 1 | Nil Value | | |
| 91134 | 245 Skyline Plaza, Alencon Link, | Hampshire | Basingstoke & Deane | RG21 7AQ | HP680764 | Leasehold | Flat | 2 | Nil Value | | |
| 91141 | 319 Skyline Plaza, Alencon Link, | Hampshire | Basingstoke & Deane | RG21 7AU | HP680764 | Leasehold | Flat | 2 | Nil Value | | |
| 91142 | 320 Skyline Plaza, Alencon Link, | Hampshire | Basingstoke & Deane | RG21 7AU | HP680764 | Leasehold | Flat | 1 | Nil Value | | |
| 91145 | 323 Skyline Plaza, Alencon Link, | Hampshire | Basingstoke & Deane | RG21 7AU | HP680764 | Leasehold | Flat | 2 | Nil Value | | |
| 91149 | 327 Skyline Plaza, Alencon Link, | Hampshire | Basingstoke & Deane | RG21 7AU | HP680764 | Leasehold | Flat | 0 | Nil Value | | |
| 91150 | 329 Skyline Plaza, Alencon Link, | Hampshire | Basingstoke & Deane | RG21 7AU | HP680764 | Leasehold | Flat | 0 | Nil Value | | |
| 91155 | 334 Skyline Plaza, Alencon Link, | Hampshire | Basingstoke & Deane | RG21 7AU | HP680764 | Leasehold | Flat | 1 | Nil Value | | |
| 91156 | 335 Skyline Plaza, Alencon Link, | Hampshire | Basingstoke & Deane | RG21 7AU | HP680764 | Leasehold | Flat | 2 | Nil Value | | |
| 91165 | 517 Skyline Plaza, Alencon Link, | Hampshire | Basingstoke & Deane | RG21 7AX | HP680764 | Leasehold | Flat | 1 | Nil Value | | |
| 91168 | 520 Skyline Plaza, Alencon Link, | Hampshire | Basingstoke & Deane | RG21 7AX | HP680764 | Leasehold | Flat | 1 | Nil Value | | |
| 91169 | 521 Skyline Plaza, Alencon Link, | Hampshire | Basingstoke & Deane | RG21 7AX | HP680764 | Leasehold | Flat | 2 | Nil Value | | |
| 91170 | 522 Skyline Plaza, Alencon Link, | Hampshire | Basingstoke & Deane | RG21 7AX | HP680764 | Leasehold | Flat | 2 | Nil Value | | |
| 91177 | 626 Skyline Plaza, Alencon Link, | Hampshire | Basingstoke & Deane | RG21 7AX | HP680764 | Leasehold | Flat | 2 | Nil Value | | |
| 91593 | 6 St Lucia Lodge, Royal Drive, | Hampshire | East Hampshire | GU35 0PZ | SH15261 | Freehold | Flat | 1 | Nil Value | | |
| 91599 | 12 St Lucia Lodge, Royal Drive, | Hampshire | East Hampshire | GU35 0PZ | SH15261 | Freehold | Flat | 1 | Nil Value | | |
| 91600 | 14 St Lucia Lodge, Royal Drive, | Hampshire | East Hampshire | GU35 0PZ | SH15261 | Freehold | Flat | 1 | Nil Value | | |
| 91602 | 16 St Lucia Lodge, Royal Drive, | Hampshire | East Hampshire | GU35 0PZ | SH15261 | Freehold | Flat | 1 | Nil Value | | |
| 92128 | 2 The Pines, Shroner View, Kings Worthy | Hampshire | Winchester | SO23 7JU | HP630852 | Freehold | Flat | 2 | Nil Value | | |
| 99498 | 63 Shoe Lane Paulton Bristol | Bristol | Bath & Ne Somerset | BS39 7AN | ST337625 | Freehold | Flat | 2 | Nil Value | | |
| 69321 | 116a Carhaix Way | Devon | Teignbridge | EX7 0ER | DN652075 | Freehold | House | 2 | EUV-SH | 93320 | |
| 69322 | 116b Carhaix Way | Devon | Teignbridge | EX7 0ER | DN652075 | Freehold | House | 2 | EUV-SH | 90865 | |
| 71738 | 33 Hayes Square | Devon | Exeter | EX5 7AT | DN636240 | Freehold | House | 3 | MV-T | 70855 | 128908 |
| 71739 | 34 Hayes Square | Devon | Exeter | EX5 7AT | DN636240 | Freehold | House | 3 | MV-T | 70756 | 128729 |
| 71740 | 35 Hayes Square | Devon | Exeter | EX5 7AT | DN636240 | Freehold | House | 3 | MV-T | 70756 | |
| 71741 | 36 Hayes Square | Devon | Exeter | EX5 7AT | DN636240 | Freehold | House | 3 | MV-T | 70759 | |
| 71742 | 37 Hayes Square | Devon | Exeter | EX5 7AT | DN636240 | Freehold | House | 3 | MV-T | 70756 | |
| 71743 | Flat 38 Hayes Square | Devon | Exeter | EX5 7AT | DN636240 | Freehold | Flat | 1 | MV-T | 50362 | 91625 |
| Unknown | 24 Rowan Drive, Newbury | Berkshire | West Berkshire | RG14 1LY | BK282794 | Freehold | Unknown | | Nil Value | | |
| 69104 | F13, Melbourne Court, Seabourne Road | Dorset | Bournemouth | BH5 2HT | DT50783 | Freehold | Flat | 2 | Nil Value | | |
| 69105 | F14, Melbourne Court, Seabourne Road | Dorset | Bournemouth | BH5 2HT | DT50783 | Freehold | Flat | 1 | Nil Value | | |
| | | | | | | | | | | | |
| 69111 94401 | F20, Melbourne Court, Seabourne Road 14, Woolner Road, Tadpole Garden Village | Dorset Wiltshire | Bournemouth Swindon | BH5 2HT SN25 2QU | DT50783 WT424468 | Freehold Freehold | Flat House | 2 | Nil Value EUV-SH | 91574 | |

| Valuer: | JLL |
|--------------------|---------------------------------------|
| Borrower: | Sovereign Housing Association Limited |
| Issuer: | Sovereign Housing Capital Plc |
| Date of Valuation: | 31 October 2019 |
| | |

| | | | | | | | | Bedroom | Basis of | | |
|----------------------|---|-----------------|---------------------|----------|--------------|------------------------|------------|---------|-----------|--------|------|
| lew ActiveH Asset ID | Address | County | Local Authority | Postcode | Title Number | Freehold or Leasehold? | Asset Type | Numbers | Valuation | EUV-SH | MV-T |
| 4402 | 15, Woolner Road, Tadpole Garden Village | Wiltshire | Swindon | SN25 2QU | WT424468 | Freehold | House | 2 | EUV-SH | 91574 | |
| 4403 | 16, Woolner Road, Tadpole Garden Village | Wiltshire | Swindon | SN25 2QU | WT424468 | Freehold | House | 3 | EUV-SH | 112705 | |
| 4404 | 17, Woolner Road, Tadpole Garden Village | Wiltshire | Swindon | SN25 2QU | WT424468 | Freehold | House | 3 | EUV-SH | 112705 | |
| 4405 | 18, Woolner Road, Tadpole Garden Village | Wiltshire | Swindon | SN25 2QU | WT424468 | Freehold | House | 2 | EUV-SH | 92503 | |
| 4406 | 19, Woolner Road, Tadpole Garden Village | Wiltshire | Swindon | SN25 2QU | WT424468 | Freehold | House | 2 | EUV-SH | 92503 | |
| 0323 | 25, Arnolds Way, London Road | Gloucestershire | Cotswold | GL7 1TA | GR50688 | Freehold | | | Nil Value | | |
| 0325 | 27, Arnolds Way, London Road | Gloucestershire | Cotswold | GL7 1TA | GR50688 | Freehold | | | Nil Value | | |
| Jnknown | 9, Millar Close, Benson | Oxfordshire | South Oxfordshire | OX10 6LE | ON271859 | Freehold | | | Nil Value | | |
| Jnknown | 17 Elder House, The Hollies | Hampshire | Basingstoke & Deane | RG24 7NJ | HP657496 | Freehold | | | Nil Value | | |
| Jnknown | 18 Elder House, The Hollies | Hampshire | Basingstoke & Deane | RG24 7NJ | HP657496 | Freehold | | | Nil Value | | |
| Jnknown | 19 Elder House, The Hollies | Hampshire | Basingstoke & Deane | RG24 7NJ | HP657496 | Freehold | | | Nil Value | | |
| Jnknown | 20 Elder House, The Hollies | Hampshire | Basingstoke & Deane | RG24 7NJ | HP657496 | Freehold | | | Nil Value | | |
| Jnknown | 21 Elder House, The Hollies | Hampshire | Basingstoke & Deane | RG24 7NJ | HP657496 | Freehold | | | Nil Value | | |
| Jnknown | 22 Elder House, The Hollies | Hampshire | Basingstoke & Deane | RG24 7NJ | HP657496 | Freehold | | | Nil Value | | |
| Jnknown | 23 Elder House, The Hollies | Hampshire | Basingstoke & Deane | RG24 7NJ | HP657496 | Freehold | | | Nil Value | | |
| Jnknown | 24 Elder House, The Hollies | Hampshire | Basingstoke & Deane | RG24 7NJ | HP657496 | Freehold | | | Nil Value | | |
| Jnknown | 25 Elder House, The Hollies | Hampshire | Basingstoke & Deane | RG24 7NJ | HP657496 | Freehold | | | Nil Value | | |
| Jnknown | 26 Elder House, The Hollies | Hampshire | Basingstoke & Deane | RG24 7NJ | HP657496 | Freehold | | | Nil Value | | |
| Jnknown | 27 Elder House, The Hollies | Hampshire | Basingstoke & Deane | RG24 7NJ | HP657496 | Freehold | | | Nil Value | | |
| Jnknown | 28 Elder House, The Hollies | Hampshire | Basingstoke & Deane | RG24 7NJ | HP657496 | Freehold | | | Nil Value | | |
| Jnknown | 29 Elder House, The Hollies | Hampshire | Basingstoke & Deane | RG24 7NJ | HP657496 | Freehold | | | Nil Value | | |
| Jnknown | 30 Elder House, The Hollies | Hampshire | Basingstoke & Deane | RG24 7NJ | HP657496 | Freehold | | | Nil Value | | |
| Jnknown | 31 Elder House, The Hollies | Hampshire | Basingstoke & Deane | RG24 7NJ | HP657496 | Freehold | | | Nil Value | | |
| Jnknown | 32 Elder House, The Hollies | Hampshire | Basingstoke & Deane | RG24 7NJ | HP657496 | Freehold | | | Nil Value | | |
| Jnknown | Flat 28 Bath Place, Winchester | Hampshire | Winchester | SO22 5HH | HP662019 | Freehold | | | Nil Value | | |
| Jnknown | 69, Victoria Court, Luddesdown Road | Wiltshire | Swindon | SN5 8HL | WT161871 | Freehold | | | Nil Value | | |
| 7733 | 88 Garstons Way, | Hampshire | East Hampshire | GU34 4BQ | SH39807 | Freehold | | | Nil Value | | |
| 8479 | 10 Kingfisher House, Shooters Way, South View | Hampshire | Basingstoke & Deane | RG21 5PN | HP538686 | Freehold | Flat | 1 | MV-T | 51471 | 8103 |
| 0793 | 1 Shroner View, Kings Worthy, Winchester | Hampshire | Winchester | SO23 7JU | HP630852 | Freehold | | | Nil Value | | |
| Jnknown | Land to the north side of St John's Court Grove Wantage | Oxfordshire | Vale Of White Horse | OX12 7EY | ON61487 | Freehold | | | Nil Value | | |
| Jnknown | 1 The Cedars, Shroner View, Kings Worthy | Hampshire | Winchester | SO23 7JU | HP630852 | Freehold | | | Nil Value | | |
| Jnknown | 3 The Cedars, Shroner View, Kings Worthy | Hampshire | Winchester | SO23 7JU | HP630852 | Freehold | | | Nil Value | | |
| Jnknown | 4 The Cedars, Shroner View, Kings Worthy | Hampshire | Winchester | SO23 7JU | HP630852 | Freehold | | | Nil Value | | |
| Jnknown | 1 The Pines, Shroner View, Kings Worthy | Hampshire | Winchester | SO23 7JU | HP630852 | Freehold | | | Nil Value | | |

Appendix 2 Location Plan

Sovereign Bond 2019





Appendix 3 Photographs



EX5 7BH, 4 MEADOW LANE



PL1 5DN, 3 WANTAGE GARDENS



PL1 5DN, 45 WANTAGE GARDENS



PL8 2PL, 26 TAPPERS LANE



BS14 9JY, 16 JOHN HALL CLOSE



BS15 3FG, 91 ROMAN WAY



BS16 4DS, 11 PHOENIX GROVE



BS39 7AP, 18 TWELVE ACRES CLOSE



BH23 3TU, 23 MEREDITH CLOSE



DT10 1FD, 62 NORTH FIELDS



BH10 7HJ, 65 KEEBLE ROAD



BH15 1RE, 12 WALKING FIELD LANE



GL56 0GX, 16 TRUBSHAW WAY



BS36 2FN, 40 WYLINGTON ROAD



OX10 9GL, 1 STUART PLACE



SN7 7DT, 10 EAGLES



RG14 1GE, 1 ACCESS HOUSE, STRAWBERRY HILL



SN25 2QW, 28 MILLAIS CLOSE



GL5 4EN, 64 GRACES FIELD, STRATFORD ROAD



SO21 3BZ, 27 Mill Place, Micheldever, Winchester

Appendix 4 Market Commentary

UK housing market overview

The UK housing market continues to adjust to varying levels of political and legislative change. In August 2018, interest rates increased for the first time since the global financial crash, rising from 0.5% to 0.75%, where they remain today. The UK and EU agreed to push back the Brexit deadline to 31 October 2019. While this has increased the likelihood of a deal, it has not buoyed confidence in the UK economy. The UK housing market remains stable amid all the uncertainty.

Annual housing transaction volumes were slightly lower in the year to June 2019 compared with a year earlier and have also dipped slightly in the three months to June 2019 compared with the previous quarter, according to the HMRC.

National house prices continue to rise and house price growth in the UK for the year to June was 0.9%, down slightly from 1.5% pa three months earlier and down from 2.9% pa a year ago. Average prices increased by 1.4% in Q2 2019, up from a fall of 1.2% in Q1 2019.

Annual house price growth was positive across all regions except Greater London, the South East and the South West for the year ending June 2019. House price growth in London was -2.7% pa, well below the UK average increase. House price growth was highest in Wales at 4.4% pa, followed by the East Midlands at 3.2% pa. House price growth was stronger in northern regions than in southern regions in the year to June 2019.

According to the June 2019 RICS survey, demand increased in seven out of twelve regions. The number of properties on the market in the three months to June 2019 was slightly down from the previous quarter.

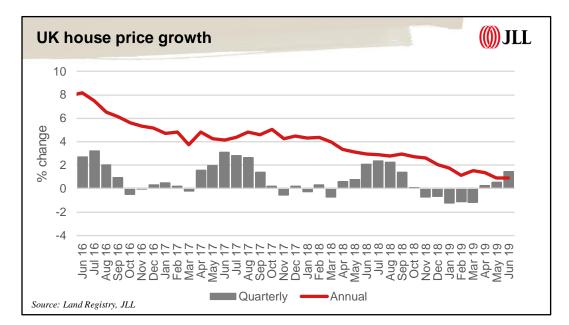
Construction starts in England decreased in the year to Q1 2019, while completions increased over the same period. The number of annual starts now stands at 161,460and the number of completions at 169,450. These are some of the highest levels recorded since 2008, although still well below the delivery target of circa 300,000 new homes pa.

UK housing market analysis

Using a selection of data from Government sources, including Land Registry, HMRC and MHCLG, as well as survey data collected by the RICS (the Royal Institution of Chartered Surveyors), this section provides a detailed analysis of the UK housing market.

House price growth

In the three months to June 2019, house prices increased by 1.4%, above the decrease of 1.2% in the preceding three months. Annual price growth remained positive at 0.9% in the year to June 2019, down slightly from 1.5% in the preceding three months.

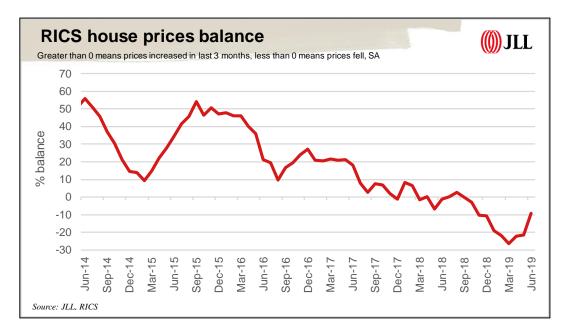


Housing supply and demand

The following section analyses data from the RICS Housing Market Survey, a useful tool when analysing demand, supply and pricing in the UK housing market. The data is sourced from a survey of chartered surveyors across the UK and it includes a range of questions from their future perceptions of the market to how the market has moved in the preceding three months.

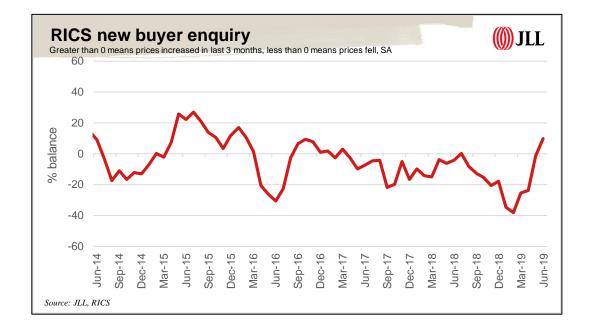
Several results are presented through a balance of surveyor views. Results below zero indicate that demand/supply/price is falling while positive values reveal a rise in demand/supply/price. Each value describes the rate at which demand/supply/price is growing or falling which are useful in analysing the momentum of the market. The findings of the survey are presented below.

The RICS survey reveals that, on a seasonally adjusted basis, the price balance was -9% in June 2019. This is up significantly from March 2019, when the price balance was -24%. This suggests that while surveyors continue to assert that house prices are falling, they are decreasing at a slower rate than in the preceding three months.

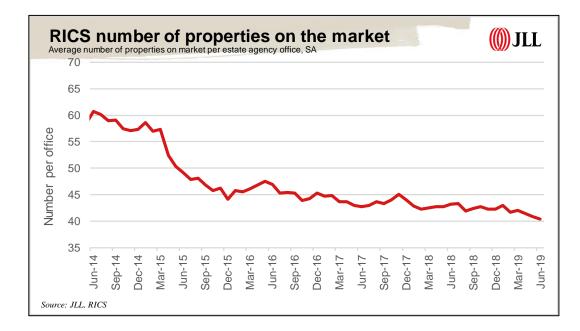


The chart below reveals the difference in the proportion of surveyors who believe that the number of new buyer enquiries, in the last three months, has risen against those who believe that they have fallen. Any figures below zero indicate that more surveyors feel that demand has fallen rather than risen in the last three months. The balance reveals not only the changes in demand but also how quickly levels of demand have moved.

The RICS survey reveals that, on a seasonally adjusted basis, housing demand increased in the three months to June 2019. 9% more surveyors believe that new buyer demand has risen in the three months to June 2019, the first time demand has increased since March 2017.

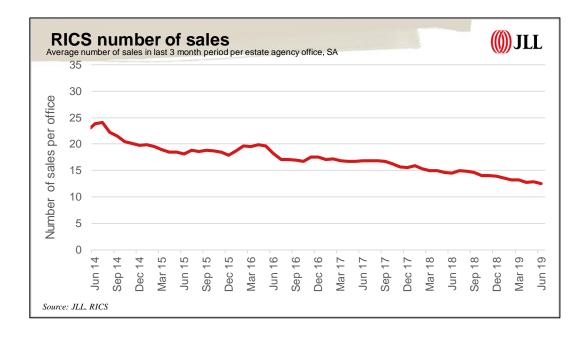


According the RICS survey, the average number of properties on the market has remained steady following a sharp fall between March 2015 and December 2015. In June 2019, the average number of properties on the market per estate agency office fell slightly to 40, down from 42 the previous quarter and 42 in June 2018.

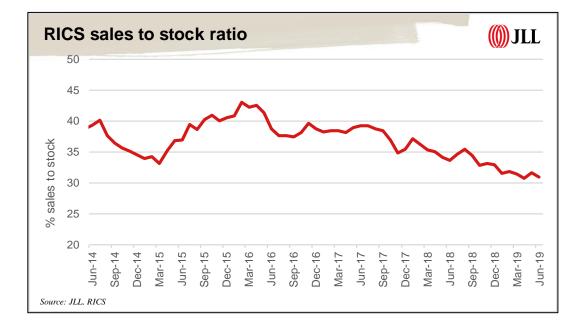


The average number of sales per month per estate agency office fell slightly during the three months to June 2019 and has been slowly decreasing since mid-2014.

As of the end of June 2019, estate agency offices were selling approximately 12 homes on average during the preceding threemonth period, down from 17 homes a year earlier.



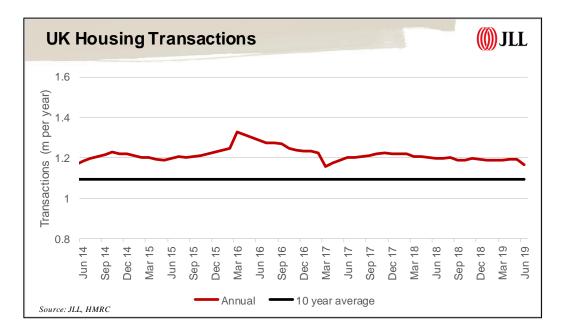
Further data from the RICS survey reveals that the sales to stock ratio has shown no change in June 2019. The sales to stock ratio in June 2019 was 31, in-line with March 2019 and slightly down from 33 in June 2018. This implies a slight easing in housing market conditions on recent quarters.



Housing transactions

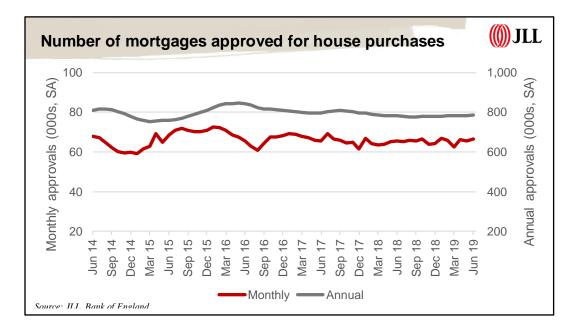
HMRC data reveals that annual transactions dipped slightly in Q2 2019 compared with the previous three months. Transactions have generally been falling since the spike in March 2016 before the introduction of the second home stamp duty tax but have levelled-off in recent months.

In the year to June 2019, there were 1.16 million transactions in the UK, compared to 1.19 million transactions a year earlier. Annual transactions remain above the 10-year average of 1.09 million.



The mortgage market

Data from the Bank of England shows that national house lending has been relatively stable of late on an annual basis.



Housing development

The number of housing starts in England decreased slightly in the year to Q1 2019. There were approximately 161,460 starts in the year to Q1, below the 163,060 starts in Q4 2018, and above the 156,950 in Q1 2018.

Annual completions across England increased by 5.6% in the year to March 2019. There were 169,450 completions, compared with 160,510 a year earlier.

Over the past ten years, housing construction in England has consistently been well below the delivery target of 240,000-300,000 homes per annum.

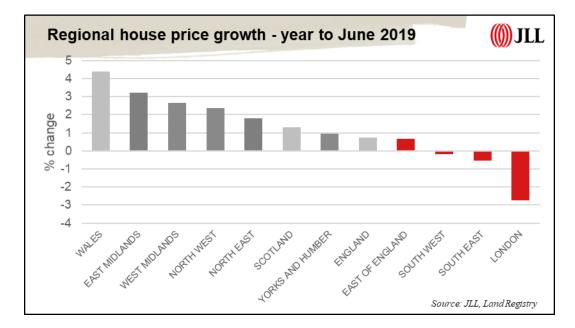


Regional house price growth

Data from Land Registry reveals that house prices have increased in all regions in the year to March 2019 with the exception of London, South West and South East.

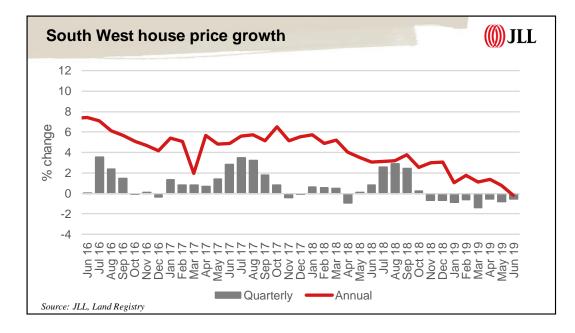
The usual North-South price growth divide has flipped on its head in recent years. Wales, East Midlands and West Midlands saw the highest house price growth, while London and the South East were the slowest of all the UK regions.

Regional house price growth in Wales increased by 4.4% in the year to June 2019. London saw a fall of 2.7% and house prices in the South East decreased by 0.6% in the same period.

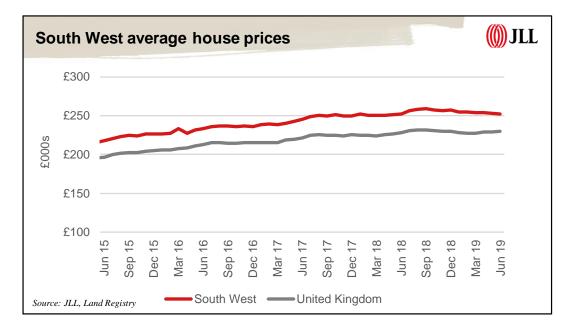


South West housing market

House prices in the South West decreased by 0.5% in the three months to end-June 2019. This is below the average quarterly house price increase of 1.4% across the UK. The 0.5% decrease follows fall of 1.3% in the three months to end-March 2019 and a dip of 0.7% three months earlier. In the year to end-June 2019, house prices in the South West fell by 0.2%, which is below the average annual growth of 0.9% across the UK. (Source: Land Registry).

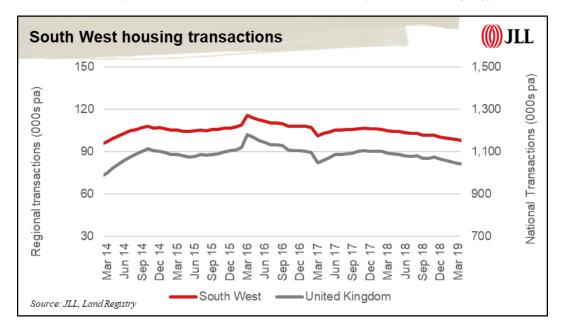


Compared with the UK, average house prices in the South West are slightly higher. The average house price in the South West was £252,122 in June 2019 compared with £230,291 across the UK. (Source: Land Registry).



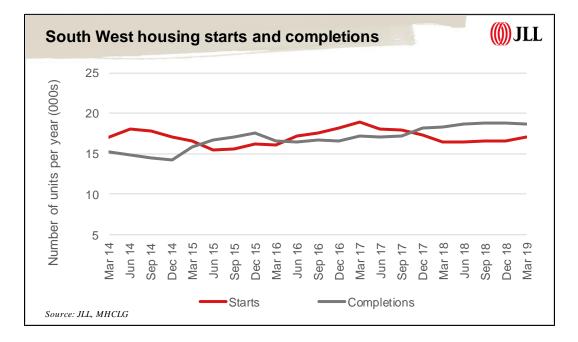
The annual number of property transactions in the South West has decreased during the last year. In the year to March 2019, annual transaction levels in the South West decreased by 6.9% which compares with a decrease of 5.0% across the UK.

The current level of annual transactions in the South West, at 97,624 pa, is 21.5% lower than the 2006 average which compares with 28.3% lower across the UK. The annual number of transactions in the South West has exceeded the 10-year average by 5.3%, below the 10-year outperformance across the UK at 9.0%. (Source: Land Registry).



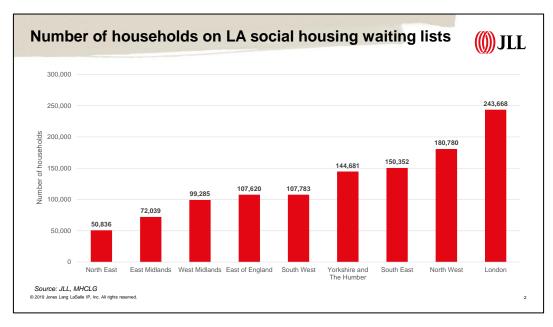
The number of development starts per year in the South West has decreased by 3.7% in Q1 2019 compared with a year earlier. At 17,060, the number of housing unit starts in the past year is 18.1% below 2006-2007 levels, but 13.4% above the 10-year average.

The annual number of completions per annum in the South West increased slightly in Q1 2019. The number of completions in the year to Q1 2019, at 18,640 units, is 2.1% higher than a year earlier, 2.2% below 2006-2007 levels and 17.9% higher than the 10-year average. (Source: MHCLG).

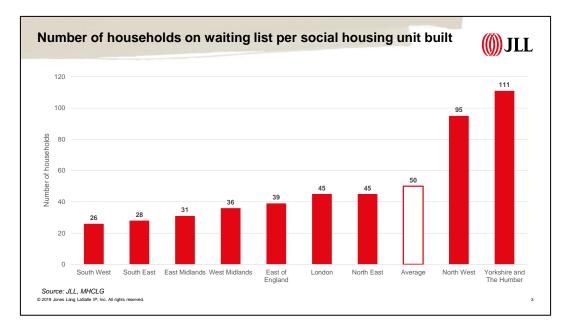


Housing Demand Levels

In order to ascertain the demand levels for social housing, we have looked at the Local Authority affordable housing waiting lists collated by the MHCLG. The latest figures state that there are over 1.16 million households in need of sub-market housing across England. The graph below offers a regional breakdown of this affordable housing demand, highlighting that all regions are in need of more affordable housing.



To put these waiting lists into context and better highlight the depth of demand for social housing units by region, the graph below compares these figures to the number of affordable housing completions. To offer a more accurate reflection of social housing construction rates, and to prevent large-scale regeneration projects skewing figures, a five-year average of the completion rate has been used. For every social housing unit built in the South West, there are currently 26 households in need of housing assistance. In Yorkshire & the Humber, the number of households per unit built climbs to 111. This clearly highlights that there is a significant demand for social housing across all regions in the UK. This is also a static representation of demand levels and not looking at any increase in number of households on the waiting list.





JLL

30 Warwick Street London W1B 5NH +44 (0)20 7493 4933 +44 (0)20 7087 5555

Marc Burns Director – Living Advisory

+44 (0) 207 087 5978 marc.burns@eu.jll.com Richard Petty Lead Director – Living Advisory

+44 (0) 207 087 5971 richard.petty@eu.jll.com James Massey Director – Living Advisory

+44 (0) 207 087 5942 james.massey@eu.jll.com

About JLL

JLL (NYSE: JLL) is a leading professional services firm that specializes in real estate and investment management. A Fortune 500 company, JLL helps real estate owners, occupiers and investors achieve their business ambitions. In 2016, JLL had revenue of \$6.8 billion and fee revenue of \$5.8 billion and, on behalf of clients, managed 4.4 billion square feet, or 409 million square meters, and completed sales acquisitions and finance transactions of approximately \$136 billion. At year-end 2016, JLL had nearly 300 corporate offices, operations in over 80 countries and a global workforce of more than 77,000. As of December 31, 2016, LaSalle Investment Management has \$60.1 billion of real estate under asset management. JLL is the brand name, and a registered trademark, of Jones Lang LaSalle Incorporated.

https://internetadmin.jll.com/united-kingdom/en-gb

Jones Lang LaSalle ©2018 Jones Lang LaSalle IP, Inc. All rights reserved.